KINGSLEY PARK SITE IMPROVEMENTS

PUBLIC MEETING #5 March 28, 2012



Agenda

- Introductions
- Schedule of Activities
- Design Development Plan
- Project Phasing
- Phase 1: Site Improvements
- Discovery Area Opportunities
- Next Steps

Schedule of Activities

- <u>September November 2011</u>: Site Inventory and Survey
- <u>December 2011</u>: Public Meeting #1
- January to April 2012: Schematic Design and Meetings with City Departments
- <u>April 2012</u>: Public Meeting #2
- June 2012: Public Meeting #3
- September 2012: Public Meeting #4 and Site Walk

Schedule of Activities

- October to December 2012: Design Development and Cost Estimate
- <u>December 2012 to February 2013</u>: Meetings with City Staff
- March 28, 2013: Public Meeting #5
- April 1, 2013: Public Site Walk
- <u>Spring/Summer 2013</u>: Permitting and Construction Documents Phase 1

Vision Statement

"...the preservation of water quality, recreational open spaces, natural green spaces, wildlife habitat, and a refuge from hectic urban life..."

> Fresh Pond Master Plan 2000

Site Plan

DRAINAGE IMPROVEMENTS

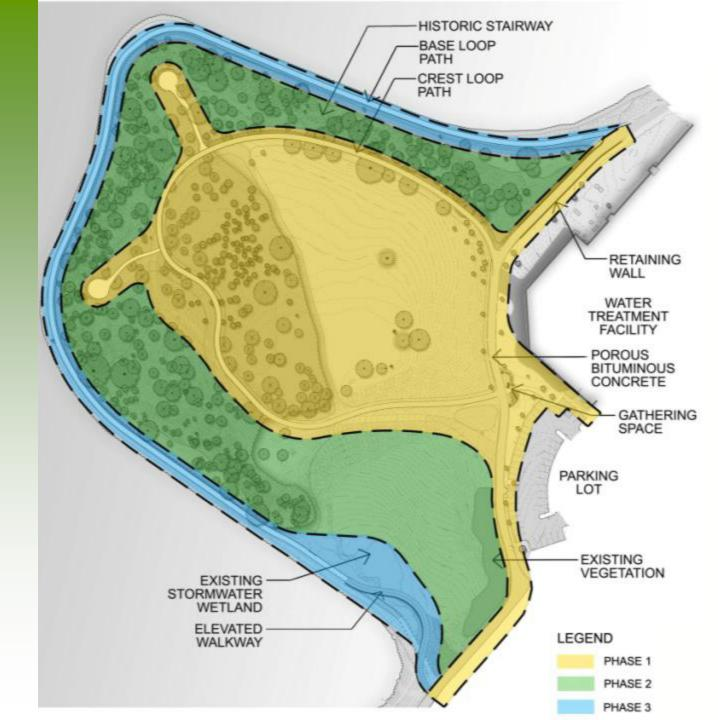
LANDSCAPE RESTORATION

COMPLIANT PATHWAYS

DISCOVERY ZONES

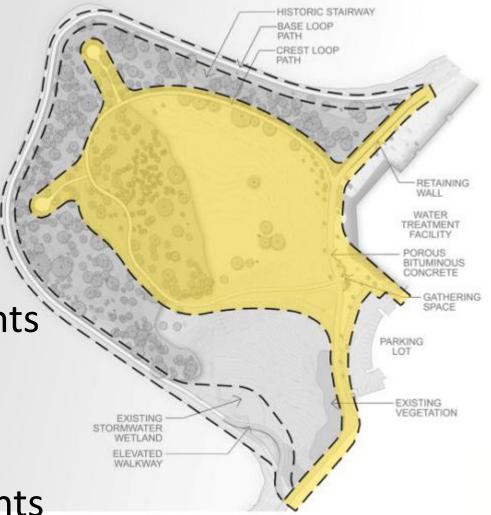


Project Phasing



Phase 1: Pathway Improvements

- Perimeter Road
- Crest Loop Path
- Gathering Space
- Overlook Restoration
- Discovery Zones
- Drainage Improvements
- Restoration Plantings
- Turf Restoration
- Irrigation Improvements



Phase 2: Landscape Restoration

- Invasive Species
 Management
- Slope Restoration
- Restoration Plantings
- Turf Restoration
- Discovery Zones
- Historic Stairway Restoration



Phase 3: Base Loop Path

- Path Resurfacing
- Raised Walkway
- Restoration Plantings
- Drainage
 Improvements



Project Phasing: Anticipated Construction Schedule

- Phase 1: Construction Begins Summer 2014
- Phase 2: 2015 2016
- Phase 3: 2016 2017

Phase 1: Perimeter Road

- ADA Compliance
- Porous Paving
- Drainage
 Improvements



Phase 1: Gathering Space



Phase 1: Gathering Space

- Stabilized
 Aggregate Surface
- Benches
- Boulders
- Ex. Water Fountain
- Signage
- Bike Racks
- Trash Compactor





Phase 1: Crest Loop Path

- 8' wide Asphalt Surface w/ Reinforced Turf Shoulder
- Drainage
 Improvements





Phase 1: Landscape Restoration

- Phased Approach
- Invasive Species
 Removal
 - Norway Maple Dominant
- Remove most Heavily Infested Hemlocks
- Remove Hemlocks that Pose Safety Risk



Phase 1: Landscape Restoration

- Evergreen Grove
 Enhancement Plantings
 - White Pine
 - White or Red Spruce
 - Northern White Cedar
- Maintain Open
 Understory in Grove
- Integrate with Discovery Areas



Discovery Areas

- Enhance Existing Unique Features
- Historic Interpretation
- Education
- Exploration
- Enhance and Improve Views
 - Minimize Vertical Elements
- Gathering Spaces
- Private/Contemplative Spaces

Discovery Areas

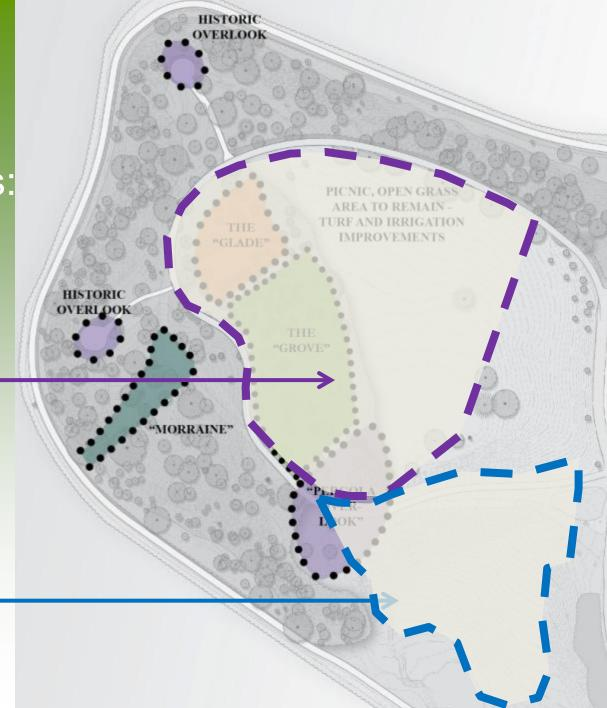


Discovery Areas Shared Use Recommendations: May to November

Dogs on-leash
Walkers
Play area
Picnicking
No bicycles

•Dogs on- or offleash

- •Walkers
- •Others

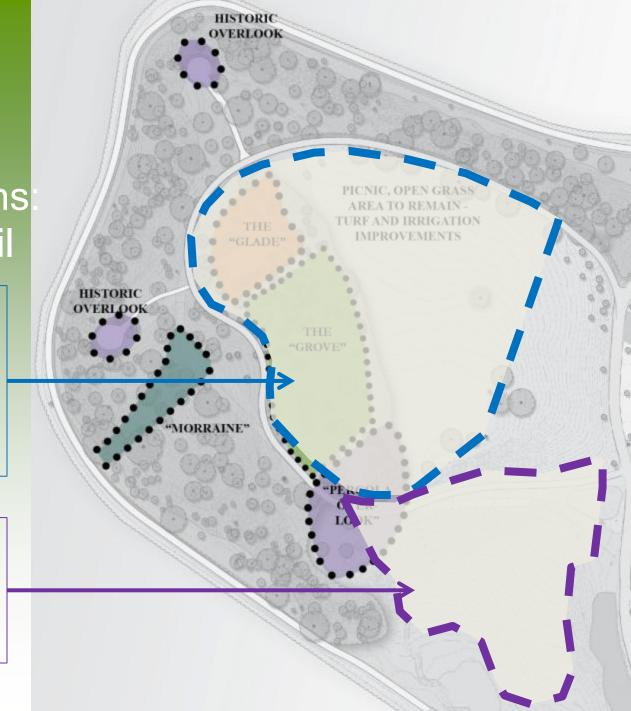


Discovery Areas

Shared Use Recommendations: December to April

Dogs on- or offleash
Walkers, Joggers
Play Area

WalkersSleddersNo-dog zone



Discovery Areas: Historic Overlooks



Discovery Areas: Historic Overlooks

- Historic Interpretation
- Gathering Space
- Stone Pointing
- Accessible Surfacing (Stabilized Aggregate)
- Additional Seating
- Views Enhanced/Retained

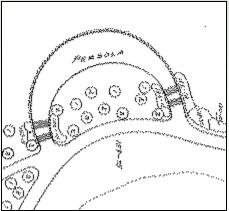


Discovery Areas: "Pergola" Overlook





Fresh Pond Hotel ca. 1796



1904 Pergola Plan

Discovery Areas: "Pergola" Overlook

- Views to Pond and Bowl
- Low Stone Seating Wall
- 4.5% Ramp Access
- Maintain Ex. Memorial Trees
- Accessible Surfacing Reinforced Turf Rings



Bench Reconfiguration



Discovery Areas: "The Grove" A small wood or stand of trees lacking dense undergrowth



Discovery Areas: "The Glade" An open place in a forest



"Grove" and "Glade"



Discovery Areas: "The Glade"

- Enhance Existing Open Place
- Accessible Surfacing: Fibar
- Seating: Log Stools and Benches









Discovery Areas: "The Grove"

- Found Objects
- Education
- Exploration
- Balance









Discovery Areas: "The Moraine"

- Relocated Section of Crest Loop Path
- Compacted Soils and Evidence of Erosion
- Historic Excavation of Glacial Material



"The Moraine"

- Drainage Feature
- Connects Lower and Upper Drainage Features
- Visual Connection (Educational)
- Reinforces New Alignment for Crest Loop Path



Next Steps

- <u>Site Walk</u>
 April 1st @ 5:30 pm at Kingsley Park
- Public Comments Due: May 3 fpr@cambridgema.gov
- <u>Next Public Meeting:</u> Permitting Hearing – Date TBD
- <u>Project Webpage:</u> www.cambridgema.gov/CWD/Kingsley.cfm