**City of Cambridge** 

### **Central Square Redevelopment LLC**

### **Application for Special Permits**

544-550 Massachusetts Avenue, Cambridge, MA 02139

July 20, 2021

### 544-550 Mass Ave - Submittal Index

Volume 1 - Forms - 8.5" x 11"

- 1. Cover Letter
- 2. Forms and Schedules
- 3. Fee Schedule
- 4. Ownership Certificate
- 5. Project Description, Special Permit Narrative, Special Permit Criteria
- 6. Community Meeting Report

Volume 2 - Graphics - 11" x 17"

- EX1.1 Existing Floor Plans 1<sup>st</sup>, 2<sup>nd</sup>, 3<sup>rd</sup> Floors & Roof Plan
- EX1.2 Existing Basement Flr. Plan & Section
- A1.1 Proposed Basement, 1st, 2nd/3rd Floor Plans
- A1.2 Proposed 4th/5th, 6th Floor & Roof Plans
- A2.1 Proposed Front & Rear Elevations
- A3.1 Proposed Open Space Plan & Section
- A4.1 Context Massing Diagrams
- A5.1 Illustrative Elevations

Volume 3 - Notes & Reports to Application - 8.5" x 11"

Notes & Reports to Application - See Table of Contents Pg 2 of section



### CITY OF CAMBRIDGE, MASSACHUSETTS

### PLANNING BOARD

CITY HALL ANNEX, 344 BROADWAY, CAMBRIDGE, MA 02139

#### **SPECIAL PERMIT APPLICATION • COVER SHEET**

In accordance with the requirements of the City of Cambridge Zoning Ordinance, the undersigned hereby petitions the Planning Board for one or more Special Permits for the premises indicated below.

Location of Premises:	544 - 550 Massach	nusetts Avenue	
Zoning District:	Business B Zone/C	CSQ Overlay	
Applicant Name:	Central Square Re	development LLC Attn: Cli	fford Schorer
Applicant Address:	44 Bearfoot Road,	Northborough, MA 01532	
Contact Information:	508-726-5445	cschorer@gmail.com	none
	Telephone #	Email Address	Fax #

List all requested special permit(s) (with reference to zoning section numbers) below. Note that the Applicant is responsible for seeking all necessary special permits for the project. A special permit cannot be granted if it is not specifically requested in the Application.

20.304.6 3. (a) and (b) Parking and Loading Requirements, as applicable
20.304.2 Building Height Limitations
20.304.3 Floor Area Ratio Limitation
Minimum Lot Area per Dwelling Unit (presently before BZA continued pending Planning)
20.304.3.6 FAR Exemption for Rooftop Spaces
Section 2 Exemption of basement GFA from calculation of GFA
20.304.4.1 Setback & 20.304.4.2 Open Space (use C-3 Section 5.28.1.c)

List all submitted materials (include document titles and volume numbers where applicable) below.

Cover Pages, Project Plans, Project Narrative, Summary of Community Meetings and suggestions incorporated. Plans set includes:Cover Sheet, Basement Plan, Ground Floor Plan, Second Floor Plan, Elevations, Dimensional Form, Ownership affidavit, Copy of BZA Application and attachments. BZA-017219-2019

Signature of Applicant:

Chiff Schorer

For the Planning Board, this application has been received by the Community Development Department (CDD) on the date specified below:

544-550 Massachusetts Avenu	ie		July 2021	
Owner: Central Square Redevelop	oment LLC, Atti	n: Clifford Schorer		
Architect: Carr, Lynch and Sande	ll, Inc.			
DIMENSIONAL FORM				
	Existing	Allowed	Proposed	
		Bus B/Res C-3/CSQ		
Lot Area (sf)	4,391 note 1	5,000	No Change	
Lot Width (ft)	49.98 note 1	50	No Change	
Gross Floor Area (sf)	7,879 note 1		20,082	
Residential Base	0	13,173	16,989 note 4	
Non-Residential Base	7,879	12,075	2,153 note 5	
Inclusionary Housing Bonus	N/A	22,833 note 3		
Total Floor Area Ratio	0.56			
Residential Base	0	4.0	3.87 note 6	
Non-Residential Base	0.56	2.75	0.49 note 6	
Inclusionary Housing Bonus			4.57	
Total Dwelling Units	0	20	29	
Base Units	N/A	15		
Inclusionary Bonus Units	N/A	5		
Base Lot Area / Unit (sf)	N/A	300sf/unit	151sf/unit	
Total Lot Area / Unit (sf)	N/A			
Building Height (ft)	± 42	80	69.5	
Front yard setback (ft)	0	0	0	
	0	0	0	
Side yard setback (ft)	5/8	0	0	
Rear yard setback (ft)	0	0	0	
Open Space (% of lot area)	0	None	19	
Private Open Space	0	None	823	
Permeable Open Space	0	None	0	
Other Open Space	0	N/A	503	
Off-Street parking spaces	0	29	0	
Long-Term Bicycle Parking	0	30	30	
Short-Term Bicycle Parking	0	5	5 - OFFSITE COPAY	
Loading Bays	0	N/A	0	
Notes:				
1	From Cambridge	Property Database	· · ·	
2	Lot area X 4.0			
3	Lot area X 4.0 +	30%		
	Gross square for	otage of residential floors bein	g proposed	
5	Gross square for	otage of restaurant space, oth	er retail space not incuded as it is le	ss than
6	the maximum limitation on n proposed FAR	FAR permitted for non-resi on-residential FAR applicat	increase the allowed FAR "provid idential uses on a lot shall not ex ole in the base zoning district and on the lot shall not exceed the pr	ceed the I that the

Control Saucro	Dadavalanm				1	1		1			1	1			1		<u> </u>		A =====1 000
Central Square F																			April 202
544-550 Massaci	husetts Ave	nue, Cambridg	<u>ge - FAR Calc</u>	ulation							-	1			-				
Lot Area:		4,391 s	f																
Exist. Bldg area/Cit	v Database	7,879 s																	
	Datababe	1,010 0																	
<u>Code Ref.</u>	<u>Code Reg.</u>	Calculation	<u>Resultant</u> <u>FAR</u>	<u>Existing</u> <u>FAR</u>															
FAR																			
5.33, Table 3	2.75/3.0			0.56															
20.304.3	4.00 by SP	17,564 st																	
11.203.5	+ 30%	22,833 st																	
20.304.6.3(b)(i)	90%	20,550 st	f 4.68																
Notes:	Lot Area	4,391.00																	
11.203.5	Relaxation of	f Dimensional Re	auirements for	Inclusionary	Housing Pro	piects.													
		s Floor Area perr					y thirty perco	ent (30%),	as long as s	uch additior	hal Gross Fl	loor Area is used	for resid	lential uses					
		4,391sf Lot size	x 4 = 17,564gs	f															
		17,564sf + 30%																	
		ber of dwelling un					for minimu	m lot area p	per dwelling	unit or othe	r applicable	rules may be inc	reased b	by thirty per	cent (30%).				
		4,391sf/300 = 1	5 units (14.64)	30% increase	e = 20 units	(19.5)													
			т																
20.300 - CENTRAL 20.304 3		ERLAY DISTRIC								-									
20.304.3		FAR for Residen	tial Lleas: Llean	iecuanco of	a special pr	armit the D	anning Peo	rd may ince	rease the off	owed EAD /	n anv lot o	r portion of a let l	ocated w	ithin the Pu	l Isinges B /E	B) portion			
		FAR for Residen								oweu FAR (	JII AIIY IOL OI		ocaled W	num the BU	19111692 B (E	portion			
		1 sf Lot size x 4				l			stribiniou,		1	1			1				
	1	ption for Resider	1																
		nption for Rooftop																	
		nption for Ground																	
		Business B district		aces of 1 500	square feet	t or less sha	all he exclur	led from the	e calculation	of floor are	a ratio								
		he existing restau					ant 1st flr: 2		c calculation										
		xisting Teddy's 1		2 1901			st flr: 995gs	-									1 1		
20 304 6 3		rking and Loading					st iii . 990g3i												
20.004.0.0		tal development a			I Iced to nine	ty (90) nero	ent of the m	aximum ne	ermitted on t	he lot:									
		2,833gsf x $0.9 = 2$					oment on th												
Desilation of the indext									Ŭ								1		
Building Height																			
Code Ref.	Code Reg.																		
5.33, Table 3																			
20.304.2.1	55'																1 1		
20.304.2.2(a)	80' by SP																		
Notes:																			
20.304.2.1		eight Limitations.																	
20.304.2.2(a)		n allowable heigh																	
		ty (60) feet are se ny streetline in the								ack from one	e or more ic	orty-live degree (4	45 ) DUIK	control plai	ies beginni	ng sixty (60)			
				ing over one							1	1	T		1		├		
	1		1							1									
Proposed Building	aross sf																		
specca ballang	3. 300 01	1 1	Destaurant	1			1	1		1	1	· · · · · · · · · · · · · · · · · · ·					Tatal	CC5	<b>T</b> 1
	<b>F</b> 1.		Restaurant	Restaurant	Most	C											Total	GSF	Total
	Floor	Retail	(+Kitchen &	(Storage)	Mech.	Circulat.			Un	it GSF				Co	mmunity Sp	bace	Proposed	Excluded	Permitted
			Toilets)				1	2	3	4	5	6 1	Deck	Mtg. & WC	Laundry	Bike	GSF/Floor	from FAR	GSF/Floor
	Basement			1719.39	517.38	537.45								192.00	120.22	691.52	3,777.96	3,120.29	657.6
	First	995.42	2,168.41			551.54											3,715.37	995.42	2,719.9
	Second					635.00	494.00	479.00	529.00	444.00	404.00	456.00					3,441.00	0.00	3,441.0
	Third					635.00	494.00	479.00	529.00	444.00	404.00	456.00					3,441.00	0.00	3,441.0
	Fourth					672.79	479.00	459.00	509.00	448.00	404.00	456.00					3,427.79	0.00	3,427.
	Fourth			1	1	672.70	479.00	459.00	509.00	448.00	404.00	456.00			1	1	3,427.79	0.00	
	Fifth					672.79	475.00	100100	505.00		404.00	430.00					5,427.75		
						672.79	473.00	513.00	505.00	448.00	404.00		85.00				3,251.37	285.00	2,966.3
	Fifth				2,170.79	672.37			303.00			456.00 2	85.00 03.00						
	Fifth Sixth				2,170.79	672.37			505.00			456.00 2					3,251.37	285.00	0.0

DIMENSIONAL FORM							
October 2020	Existing	Alle	owed or Requi	red	Proposed		
		Bus B		CSQ Overlay			
Lot Area (sf)	4,391 note 1	None		None	No Change		
Lot Width (ft)	49.98 note 1	None		None	No Change		
Gross Floor Area (sf)	7,879 note 1				20,129		
Residential Base	0	12,075		17, 564 note 2	17,066 note 4		
Non-Residential Base	7,879	13,173		17, 304 note 2	2,101 note 5		
Inclusionary Housing Bonus	N/A			22,833 note 3			
Total Floor Area Ratio	1.8					4,391 x 1.8=7,903.8	
Residential Base	0	3.0		4.0	3.89 note 6		
Non-Residential Base	1.8	2.75		4.0	0.48 note 6		
Inclusionary Housing Bonus				+ 30%	4.59	3.53076923076923	
Notes:							
	From Cambridge	Property Database					
	Lot area X 4.0	Froperty Database					
		200/					
	Lot area X 4.0 + 3						
4	Gross square foot	age of residential	floors being prop	osed			
5	Gross square foot	age of restaurant s	space, other reta	il space not incude	d as it is less tha	n 1,500sf	
6	permitted for n applicable in th	on-residential us e base zoning di	es on a lot shal strict and that t	se the allowed FA I not exceed the he proposed FAR ntial uses on the	limitation on no of all non-resid	at the maximum FAR n-residential FAR lential uses on the lot	
April 2021	Existing	Alle Bus B	owed or Requi	red CSQ Overlay	Proposed		
Lot Area (sf)	4,391 note 1	None		None	No Change		
Lot Width (ft)	49.98 note 1	None		None	No Change		
Gross Floor Area (sf)	7,879 note 1	10.170			20,082		
Residential Base	0	13,173		17, 564 note 2	16,989 note 4 2,153 note 5		
Non-Residential Base	7,879	12,075		, ·	<b>Z</b> ,133 note 5		
Non-Residential Base Inclusionary Housing Bonus	N/A	12,075		22,833 note 3	2,133 note 5		
Non-Residential Base Inclusionary Housing Bonus Total Floor Area Ratio	<i>,</i>	12,075		, ·		Exist FAR: 4,391/7,879	
Non-Residential Base Inclusionary Housing Bonus Total Floor Area Ratio Residential Base	N/A 0.56 0	3.0		22,833 note 3	3.87 note 6	Prp FAR= Prp rtl gsf/lo	3.869050
Non-Residential Base Inclusionary Housing Bonus Total Floor Area Ratio	N/A 0.56			, ·		Prp FAR= Prp rtl gsf/lo Prp FAR= Prp res gsf/lo	3.869050 0.490321
Non-Residential Base Inclusionary Housing Bonus Total Floor Area Ratio Residential Base Non-Residential Base Inclusionary Housing Bonus	N/A 0.56 0	3.0		22,833 note 3	3.87 note 6	Prp FAR= Prp rtl gsf/lo	3.869050 0.490321
Non-Residential Base Inclusionary Housing Bonus Total Floor Area Ratio Residential Base Non-Residential Base	N/A 0.56 0 1.8 0	3.0		22,833 note 3 - 4.0	3.87 note 6 0.49 note 6	Prp FAR= Prp rtl gsf/lo Prp FAR= Prp res gsf/lo	3.869050 0.490321
Non-Residential Base Inclusionary Housing Bonus Total Floor Area Ratio Residential Base Non-Residential Base Inclusionary Housing Bonus	N/A 0.56 0 1.8	3.0		22,833 note 3 - 4.0 + 30%	3.87 note 6 0.49 note 6 4.57	Prp FAR= Prp rtl gsf/lo Prp FAR= Prp res gsf/lo	3.869050 0.490321
Non-Residential Base Inclusionary Housing Bonus Total Floor Area Ratio Residential Base Non-Residential Base Inclusionary Housing Bonus Total Dwelling Units	N/A 0.56 0 1.8 0	3.0 2.75		22,833 note 3 - 4.0 + 30%	3.87 note 6 0.49 note 6 4.57	Prp FAR= Prp rtl gsf/lo Prp FAR= Prp res gsf/lo	3.869050 0.490321
Non-Residential Base Inclusionary Housing Bonus Total Floor Area Ratio Residential Base Non-Residential Base Inclusionary Housing Bonus Total Dwelling Units Base Units Inclusionary Bonus Units	N/A 0.56 0 1.8 0 N/A	3.0 2.75		22,833 note 3 4.0 + 30% 20	3.87 note 6 0.49 note 6 4.57	Prp FAR= Prp rtl gsf/lo Prp FAR= Prp res gsf/lo	3.869050 0.490321 5
Non-Residential Base Inclusionary Housing Bonus Total Floor Area Ratio Residential Base Non-Residential Base Inclusionary Housing Bonus Total Dwelling Units Base Units Inclusionary Bonus Units Base Lot Area / Unit (sf)	N/A 0.56 0 1.8 0 N/A N/A	3.0 2.75 15		22,833 note 3 4.0 + 30% 20	3.87 note 6 0.49 note 6 4.57 29	Prp FAR= Prp rtl gsf/lo Prp FAR= Prp res gsf/lo prp to FAR= prp tot gsf	0.490321
Non-Residential Base Inclusionary Housing Bonus Total Floor Area Ratio Residential Base Non-Residential Base Inclusionary Housing Bonus Total Dwelling Units Base Units Inclusionary Bonus Units Base Lot Area / Unit (sf) Total Lot Area / Unit (sf)	N/A 0.56 0 1.8 0 N/A N/A N/A	3.0 2.75 15 300sf/unit	owed or Reaui	22,833 note 3 4.0 + 30% 20 5	3.87 note 6 0.49 note 6 4.57 29	Prp FAR= Prp rtl gsf/lo Prp FAR= Prp res gsf/lo prp to FAR= prp tot gsf	3.869050 0.490321 5
Non-Residential Base Inclusionary Housing Bonus Total Floor Area Ratio Residential Base Non-Residential Base Inclusionary Housing Bonus Total Dwelling Units Base Units Inclusionary Bonus Units Base Lot Area / Unit (sf)	N/A 0.56 0 1.8 0 N/A N/A N/A N/A	3.0 2.75 15 300sf/unit	owed or Requi	22,833 note 3 4.0 + 30% 20 5	3.87 note 6 0.49 note 6 4.57 29 151sf/unit	Prp FAR= Prp rtl gsf/lo Prp FAR= Prp res gsf/lo prp to FAR= prp tot gsf	3.869050 0.490321 5
Non-Residential Base Inclusionary Housing Bonus Total Floor Area Ratio Residential Base Non-Residential Base Inclusionary Housing Bonus Total Dwelling Units Base Units Inclusionary Bonus Units Base Lot Area / Unit (sf) Total Lot Area / Unit (sf) July 2021	N/A 0.56 0 1.8 0 N/A N/A N/A N/A Existing	3.0 2.75 15 300sf/unit Alle Bus B	Res C-3	22,833 note 3 4.0 + 30% 20 5 	3.87 note 6 0.49 note 6 4.57 29 151sf/unit Proposed	Prp FAR= Prp rtl gsf/lo Prp FAR= Prp res gsf/lo prp to FAR= prp tot gsf	3.869050 0.490321 5
Non-Residential Base Inclusionary Housing Bonus Total Floor Area Ratio Residential Base Non-Residential Base Inclusionary Housing Bonus Total Dwelling Units Base Units Inclusionary Bonus Units Base Lot Area / Unit (sf) Total Lot Area / Unit (sf) July 2021 Lot Area (sf)	N/A 0.56 0 1.8 0 N/A N/A N/A N/A N/A Existing 4,391 note 1	3.0 2.75 15 300sf/unit Allo Bus B None	Res C-3 5,000	22,833 note 3 4.0 + 30% 20 5 5 red CSQ Overlay None	3.87 note 6 0.49 note 6 4.57 29 151sf/unit Proposed No Change	Prp FAR= Prp rtl gsf/lo Prp FAR= Prp res gsf/lo prp to FAR= prp tot gsf	3.869050 0.490321 5
Non-Residential Base Inclusionary Housing Bonus Total Floor Area Ratio Residential Base Non-Residential Base Inclusionary Housing Bonus Total Dwelling Units Base Units Inclusionary Bonus Units Base Lot Area / Unit (sf) Total Lot Area / Unit (sf) July 2021 Lot Area (sf) Lot Width (ft)	N/A 0.56 0 1.8 0 N/A N/A N/A N/A N/A A A 4,391 note 1 49.98 note 1	3.0 2.75 15 300sf/unit Alle Bus B	Res C-3 5,000 50	22,833 note 3 4.0 + 30% 20 5 	3.87 note 6 0.49 note 6 4.57 29 151sf/unit Proposed No Change No Change	Prp FAR= Prp rtl gsf/lo Prp FAR= Prp res gsf/lo prp to FAR= prp tot gsf	3.869050 0.490321 5
Non-Residential Base Inclusionary Housing Bonus Total Floor Area Ratio Residential Base Non-Residential Base Inclusionary Housing Bonus Total Dwelling Units Base Units Inclusionary Bonus Units Base Lot Area / Unit (sf) Total Lot Area / Unit (sf) July 2021 Lot Area (sf) Lot Width (ft) Gross Floor Area (sf)	N/A 0.56 0 1.8 0 N/A N/A N/A N/A N/A N/A A 4,391 note 1 49.98 note 1 7,879 note 1	3.0 2.75 15 300sf/unit Allo Bus B None None	Res C-3 5,000	22,833 note 3 4.0 + 30% 20 5 5 red CSQ Overlay None	3.87 note 6 0.49 note 6 4.57 29 151sf/unit Proposed No Change No Change 20,082	Prp FAR= Prp rtl gsf/lo Prp FAR= Prp res gsf/lo prp to FAR= prp tot gsf	3.869050 0.490321 5
Non-Residential Base Inclusionary Housing Bonus Total Floor Area Ratio Residential Base Non-Residential Base Inclusionary Housing Bonus Total Dwelling Units Base Units Inclusionary Bonus Units Base Lot Area / Unit (sf) Total Lot Area / Unit (sf) July 2021 Lot Area (sf) Lot Width (ft) Gross Floor Area (sf) Residential Base	N/A 0.56 0 1.8 0 N/A N/A N/A N/A N/A N/A A 4,391 note 1 49.98 note 1 7,879 note 1 0	3.0 2.75 15 300sf/unit Bus B None None 13,173	Res C-3 5,000 50	22,833 note 3 4.0 + 30% 20 5 5 red CSQ Overlay None	3.87 note 6 0.49 note 6 4.57 29 151sf/unit Proposed No Change 20,082 16,989 note 4	Prp FAR= Prp rtl gsf/lo Prp FAR= Prp res gsf/lo prp to FAR= prp tot gsf	3.869050 0.490321
Non-Residential Base Inclusionary Housing Bonus Total Floor Area Ratio Residential Base Non-Residential Base Inclusionary Housing Bonus Total Dwelling Units Base Units Inclusionary Bonus Units Base Lot Area / Unit (sf) Total Lot Area / Unit (sf) July 2021 Lot Area (sf) Lot Width (ft) Gross Floor Area (sf) Residential Base Non-Residential Base	N/A 0.56 0 1.8 0 N/A N/A N/A N/A N/A N/A A N/A N/	3.0 2.75 15 300sf/unit Allo Bus B None None	Res C-3 5,000 50	22,833 note 3 4.0 + 30% 20 5 	3.87 note 6 0.49 note 6 4.57 29 151sf/unit Proposed No Change No Change 20,082	Prp FAR= Prp rtl gsf/lo Prp FAR= Prp res gsf/lo prp to FAR= prp tot gsf	3.869050 0.490321 5
Non-Residential Base Inclusionary Housing Bonus Total Floor Area Ratio Residential Base Non-Residential Base Inclusionary Housing Bonus Total Dwelling Units Base Units Inclusionary Bonus Units Base Lot Area / Unit (sf) Total Lot Area / Unit (sf) July 2021 Lot Area (sf) Lot Area (sf) Residential Base Non-Residential Base Inclusionary Housing Bonus	N/A 0.56 0 1.8 0 N/A N/A N/A N/A N/A A 4,391 note 1 49.98 note 1 7,879 note 1 0 7,879 N/A	3.0 2.75 15 300sf/unit Bus B None None 13,173	Res C-3 5,000 50 13,173	22,833 note 3 4.0 + 30% 20 5 	3.87 note 6 0.49 note 6 4.57 29 151sf/unit Proposed No Change 20,082 16,989 note 4	Prp FAR= Prp rtl gsf/lo Prp FAR= Prp res gsf/lo prp to FAR= prp tot gsf Unit/sf= lot area/prp #	3.869050 0.490321 151.4137
Non-Residential Base Inclusionary Housing Bonus Total Floor Area Ratio Residential Base Non-Residential Base Inclusionary Housing Bonus Total Dwelling Units Base Units Inclusionary Bonus Units Base Lot Area / Unit (sf) Total Lot Area / Unit (sf) July 2021 Lot Area (sf) Lot Width (ft) Gross Floor Area (sf) Residential Base Non-Residential Base Inclusionary Housing Bonus Total Floor Area Ratio	N/A 0.56 0 1.8 0 N/A N/A N/A N/A N/A N/A A 4,391 note 1 49.98 note 1 7,879 note 1 0 7,879 N/A 0.56	3.0 2.75 15 300sf/unit Bus B None None 13,173 12,075	Res C-3 5,000 50	22,833 note 3 4.0 + 30% 20 5 	3.87 note 6 0.49 note 6 4.57 29 151sf/unit Proposed No Change 20,082 16,989 note 4 2,153 note 5	Prp FAR= Prp rtl gsf/lo Prp FAR= Prp res gsf/lo prp to FAR= prp tot gsf Unit/sf= lot area/prp #	3.869050 0.490321 151.4137 0.556033
Non-Residential Base Inclusionary Housing Bonus Total Floor Area Ratio Residential Base Non-Residential Base Inclusionary Housing Bonus Total Dwelling Units Base Units Inclusionary Bonus Units Base Lot Area / Unit (sf) Total Lot Area / Unit (sf) July 2021 Lot Area (sf) Lot Width (ft) Gross Floor Area (sf) Residential Base Non-Residential Base Inclusionary Housing Bonus Total Floor Area Ratio Residential Base	N/A 0.56 0 1.8 0 N/A N/A N/A N/A N/A N/A A 4,391 note 1 49.98 note 1 7,879 note 1 0 7,879 N/A 0.56 0	3.0 2.75 15 300sf/unit Bus B None None 13,173 12,075 3.0	Res C-3 5,000 50 13,173	22,833 note 3 4.0 + 30% 20 5 	3.87 note 6 0.49 note 6 4.57 29 151sf/unit Proposed No Change No Change 20,082 16,989 note 4 2,153 note 5 3.87 note 6	Prp FAR= Prp rtl gsf/lo Prp FAR= Prp res gsf/lo prp to FAR= prp tot gsf Unit/sf= lot area/prp # Exist FAR: 4,391/7,879 Prp FAR= Prp rtl gsf/lo	3.869050 0.490321 151.4137 0.556033 3.869050
Non-Residential Base Inclusionary Housing Bonus Total Floor Area Ratio Residential Base Non-Residential Base Inclusionary Housing Bonus Total Dwelling Units Base Units Inclusionary Bonus Units Base Lot Area / Unit (sf) Total Lot Area / Unit (sf) July 2021 Lot Area (sf) Lot Width (ft) Gross Floor Area (sf) Residential Base Non-Residential Base Inclusionary Housing Bonus Total Floor Area Ratio Residential Base Non-Residential Base	N/A 0.56 0 1.8 0 N/A N/A N/A N/A N/A N/A A 4,391 note 1 49.98 note 1 7,879 note 1 0 7,879 N/A 0.56	3.0 2.75 15 300sf/unit Bus B None None 13,173 12,075	Res C-3 5,000 50 13,173	22,833 note 3 4.0 + 30% 20 5 red CSQ Overlay None 17, 564 note 2 22,833 note 3 4.0	3.87 note 6 0.49 note 6 4.57 29 151sf/unit Proposed No Change No Change 20,082 16,989 note 4 2,153 note 5 3.87 note 6 0.49 note 6	Prp FAR= Prp rtl gsf/lo Prp FAR= Prp res gsf/lo prp to FAR= prp tot gsf Unit/sf= lot area/prp # Exist FAR: 4,391/7,879 Prp FAR= Prp rtl gsf/lo Prp FAR= Prp res gsf/lo	3.869050 0.490321 151.4137 0.556033 3.869050 0.490321
Non-Residential Base Inclusionary Housing Bonus Total Floor Area Ratio Residential Base Non-Residential Base Inclusionary Housing Bonus Total Dwelling Units Base Units Inclusionary Bonus Units Base Lot Area / Unit (sf) Total Lot Area / Unit (sf) July 2021 Lot Area (sf) Lot Width (ft) Gross Floor Area (sf) Residential Base Non-Residential Base Inclusionary Housing Bonus Total Floor Area Ratio Residential Base	N/A 0.56 0 1.8 0 N/A N/A N/A N/A N/A N/A A 4,391 note 1 49.98 note 1 7,879 note 1 0 7,879 N/A 0.56 0	3.0 2.75 15 300sf/unit Bus B None None 13,173 12,075 3.0	Res C-3 5,000 50 13,173	22,833 note 3 4.0 + 30% 20 5 	3.87 note 6 0.49 note 6 4.57 29 151sf/unit Proposed No Change No Change 20,082 16,989 note 4 2,153 note 5 3.87 note 6	Prp FAR= Prp rtl gsf/lo Prp FAR= Prp res gsf/lo prp to FAR= prp tot gsf Unit/sf= lot area/prp # Exist FAR: 4,391/7,879 Prp FAR= Prp rtl gsf/lo	3.869050 0.490321 151.4137 0.556033 3.869050 0.490321
Non-Residential Base Inclusionary Housing Bonus Total Floor Area Ratio Residential Base Non-Residential Base Inclusionary Housing Bonus Total Dwelling Units Base Units Inclusionary Bonus Units Base Lot Area / Unit (sf) Total Lot Area / Unit (sf) July 2021 Lot Area (sf) Lot Width (ft) Gross Floor Area (sf) Residential Base Non-Residential Base Inclusionary Housing Bonus Total Floor Area Ratio Residential Base Non-Residential Base	N/A 0.56 0 1.8 0 N/A N/A N/A N/A N/A N/A A 4,391 note 1 49.98 note 1 7,879 note 1 0 7,879 N/A 0.56 0	3.0 2.75 15 300sf/unit Bus B None None 13,173 12,075 3.0	Res C-3 5,000 50 13,173	22,833 note 3 4.0 + 30% 20 5 red CSQ Overlay None 17, 564 note 2 22,833 note 3 4.0	3.87 note 6 0.49 note 6 4.57 29 151sf/unit Proposed No Change No Change 20,082 16,989 note 4 2,153 note 5 3.87 note 6 0.49 note 6	Prp FAR= Prp rtl gsf/lo Prp FAR= Prp res gsf/lo prp to FAR= prp tot gsf Unit/sf= lot area/prp # Exist FAR: 4,391/7,879 Prp FAR= Prp rtl gsf/lo Prp FAR= Prp res gsf/lo	3.869050 0.490321 151.4137 0.556033 3.869050 0.490321
Non-Residential Base Inclusionary Housing Bonus Total Floor Area Ratio Residential Base Non-Residential Base Inclusionary Housing Bonus Total Dwelling Units Base Units Inclusionary Bonus Units Base Lot Area / Unit (sf) Total Lot Area / Unit (sf) July 2021 Lot Area (sf) Lot Width (ft) Gross Floor Area (sf) Residential Base Non-Residential Base Inclusionary Housing Bonus Total Floor Area Ratio Residential Base Non-Residential Base Inclusionary Housing Bonus	N/A 0.56 0 1.8 0 N/A N/A N/A N/A N/A N/A A 4,391 note 1 49.98 note 1 7,879 note 1 0 7,879 note 1 0 7,879 N/A 0.56 0 1.8 0 1.8 0 1.8 0 0 1.8 0 0 1.8 0 0 0 0 0 0 0 0 0 0 0 0 0	3.0 2.75 15 300sf/unit Bus B None None 13,173 12,075 3.0	Res C-3 5,000 50 13,173 3.0	22,833 note 3 4.0 + 30% 20 5 red CSQ Overlay None None 17, 564 note 2 22,833 note 3 4.0 + 30%	3.87 note 6 0.49 note 6 4.57 29 151sf/unit Proposed No Change 20,082 16,989 note 4 2,153 note 5 3.87 note 6 0.49 note 6 4.57	Prp FAR= Prp rtl gsf/lo Prp FAR= Prp res gsf/lo prp to FAR= prp tot gsf Unit/sf= lot area/prp # Exist FAR: 4,391/7,879 Prp FAR= Prp rtl gsf/lo Prp FAR= Prp res gsf/lo	3.869050 0.490321 151.4137 0.556033 3.869050 0.490321

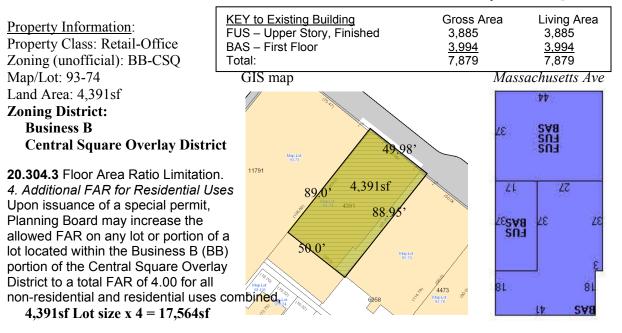
Base Lot Area / Unit (sf)	N/A	300sf/unit			151sf/unit	Unit/sf= lot area/prp ;	151.41379
Total Lot Area / Unit (sf)	N/A						
Building Height (ft)	+/- 42	80	120	55	69.5		
Front Yard Setback (ft)- H+L/5	0	0	22.9	0	No Change	H- 69.5; L@grade- 45	
Side Yard Setback (ft)- H+L/6	0	0	19.08	0	No Change		
Side Yard Setback (ft)- H+L/6	0	0	19.08	0	0		
Rear Yard Setback (ft)- H+L/5	0	0	22.9	0	No Change		
Open Space- clear area open to	o the sky, to b	e used by tenan	its- total				
Private open space to be used	by residents						
6th floor balcony- 288GSF	Tot private-						
Roof Deck- 503GSF	823GSF						
At Grade- open to the sky- 158	GSF						

Existing Req	s - Parking/Loa	ding														
		Car Prkg	Loadin	g	Base Zon Long Term		Base Zonin Short term B		Ctrl Sq Ov Long term						Res C-3 Dis Short term	
Shoe Store	1,412 sf	2 - 2		В	0.1	N4	0.3	N1	0.1	N4	0.3	N1				
Restaurant	82 Patrons 2,321 sf	5 - 8		с	0.4	N3	0.6	N1	0.4	N3	0.6	N1				
Tailor	783 sf	1 - 1		D	0.1	N4	0.22	N2	0.1	N4	0.22	N2				
Studio	1,241 sf	1 - 1		n/a	0.3	N1	0.08	N5	0.3	N1	0.08	N5				
					0.9		1.2		0.9		1.2					
Restaurant					0.4		0.6		0.4		0.6					
Shop					0.1		0.3		0.1		0.3					
Residential	29 units				29	R2	3		29	R2	3		29	R2	2.9	R2
					29.5		3.9		29.5		3.90		29		3	
Residential	Base Zoning-	1 car/du				N1-	.3sp/1,000sf			N1-	.3sp/1,000s	f				
	Ctrl Sq Ovrlay	y- max .75 d	ars/du; mi	n .50	) cars/du	N2-	.22sp/1,000s	f		N222sp/1,000sf						
Retail & Con	sumer Servs					N3-	.2sp/1,000sf			N32sp/1,000sf						
	Ctrl Sq Ovrlay	y- max .50 c	ars/sf; mir	<u>י .50</u>	cars/du	N4-	.1sp/1,000sf			N4-	.1sp/1,000s	f				
							.08sp/1,000s				.08sp/1,000					
							Long Term- 1				Long Term-				Long Term-	
						1.05	or 1st 20 unit for each add			1.05	or 1st 20 un for each ac			1.0	or 1st 20 un for each ac	
						unit	short term-	.1sp		unit	short term	.1sp	/du	unit	short term-	.1sr
										1						

#### CARR, LYNCH AND SANDELL, INC.

#### 544-550 Massachusetts Avenue, Cambridge, MA FAR

15 July 2020 rev. April 2021



#### 7. FAR Exemption for Ground Floor Retail

In the Business B district only, retail spaces of 1,500 square feet or less shall be excluded from the calculation of floor area ratio.

The existing restaurant 1<sup>st</sup> flr: 2,321gsf Existing Teddy's 1<sup>st</sup> flr: 1,412gsf

11.203.5 Relaxation of Dimensional Requirements for Inclusionary Housing Projects.

(a) The Gross Floor Area permitted by the applicable zoning may be increased by thirty percent (30%), as long as such additional Gross Floor Area is used for residential uses

```
4,391sf Lot size x 4 = 17,564gsf 17,564sf + 30% = 22,833gsf
```

 22,833gsf allowed

 Proposed gsf

 Basement
 658

 1st Flr- Restaurant + Circulat:
 2,168

 Flrs 2-3 Floor:
 3,441(each)
 6,882

 Flrs 4-5-Floor:
 3,428(each)
 6,856

 Flrs 6<sup>th</sup> Floor:
 2,966
 20,082

(b) The number of dwelling units permitted by the applicable zoning through rules for minimum lot area per dwelling unit or other applicable rules may be increased by thirty percent (30%).
Table 5-3 Table of Dimensional Requirements – Business Districts: Min. Lot Area for each D.U. in Sq.Ft. - 300 4,391sf/300 = 15 units (14.64) 30% increase = 20 units (19.5)

**20.304.6.3** Waiver of Parking and Loading Requirements. (b).(i) & (iii) The total development authorized on the site is reduced to ninety (90) percent of the maximum permitted on the lot; **22,833gsf x 0.9 = 20,550.** "... an exemption from parking and loading requirements will result in a building design that is more appropriate to its location and the fabric of its neighborhood and that it is in conformance with the objectives and criteria contained in Central Square Development Guidelines."

**20.304.2** Building Height Limitations. Portions of the building in excess of sixty (60) feet high are set back from the street line at least ten feet and are set back from one or more forty-five degree (45°) bulk control planes beginning sixty (60) feet above the street line.

<u>District</u>: BB and CSQ Overlay District Lot Area: 4,391sf

#### VEHICLES

**6.36** Schedule of Parking and Loading Requirements. Off street parking shall be provided as shown in the following table. Where one entry is given in the table, it is the minimum requirement. All square foot measurements refer to gross floor area unless specified otherwise. The abbreviation "d.u." means dwelling unit. The abbreviation n/a means not applicable. In cases where a requirement is expressed in number of seats, twenty (20) square feet of public floor area shall equal one seat if there are no fixed seats. One column of the table contains the loading requirement standard applicable under <u>Section 6.80</u> for each use and two columns refer to the Long-Term Bicycle Parking and Short-Term Bicycle Parking requirements applicable under Section 6.107 for each use.

Land Use Category	Open S Res A- Res	, A-2 3B, Off 3-A,	C- Loading 3, Facility A- Category	Parking	n Short-term Bicycle Parking (6.107.3)	
6.36.1 Residential Use	S					
g. Multi-family dwe	lling n/a	a 1 per d.u.	n/a	R2	R2	
6.36.5 Retail Business	and Consumer Servic	e Establishments				
a. Store for retail sa	ale of merchandise					
1) Establishment	providing convenience	goods <sup>12</sup>	NOT APPLIC	ABLE		
2) Other retail es	tablishments n/a	a 1 per 900s 1 per 600s		N4	N2	
f. Establishments	where alcoholic beverag	es are sold and consur	ned and where	no dancing or	entertainment is prov	ided
1) Lunchroom, re cafeteria	estaurant, n/a	a 1 per 15 sea 1 per 10 sea		N3	N1 .	
Parking Table Footnotes	3					
9 This requirement s	hall not apply to access	orv employee cafeterias				

This requirement shall not apply to accessory employee cafeterias.
 Providing that the establishment is located in a structure also containing nonretail uses, and that no establishment shall exceed two thousand five hundred (2,500) square feet of gross floor area.

#### 6.37 Design of Bicycle Parking spaces. Refer to Section 6.100.

20.304.6 Parking and Loading Requirements.

1. Maximum Parking. Where any of the following listed uses are established in the Central Square Overlay District as of August 1, 2016, the accessory off-street parking for such uses shall be limited by the maximum rates set forth below.

(a) Residential Uses (6.36.1), excluding Hotel and Motel (i-2 and i-3): 0.75 space per dwelling unit

(e) Retail and Consumer Service Establishments (6.36.5): 0.50 space per 1,000 square feet

#### VEHICLES PARKING CALCULATION

Zoning Code Requirement	Proposed Design	Number Prk'g Spaces Req'd
Multi-family dwelling .75 per du <i>(20.304.6.1.a)</i>	29	22
Retail Business, <i>not convenience store</i> Community Room / Marxist Reading Room .5 per 1,000sf (20.304.6.1.e)	1,050gsf <u>150</u> gsf 1,200gsf	1
Establishments where alcoholic beverages ar provided	e sold and consumed a	and where no dancing or entertainment is
Lunchroom, restaurant, cafeteria .5 per 1,000sf (20.304.6.1.e)	1,205gsf	<u>1</u>
Total # Parking Spaces Required		24

is

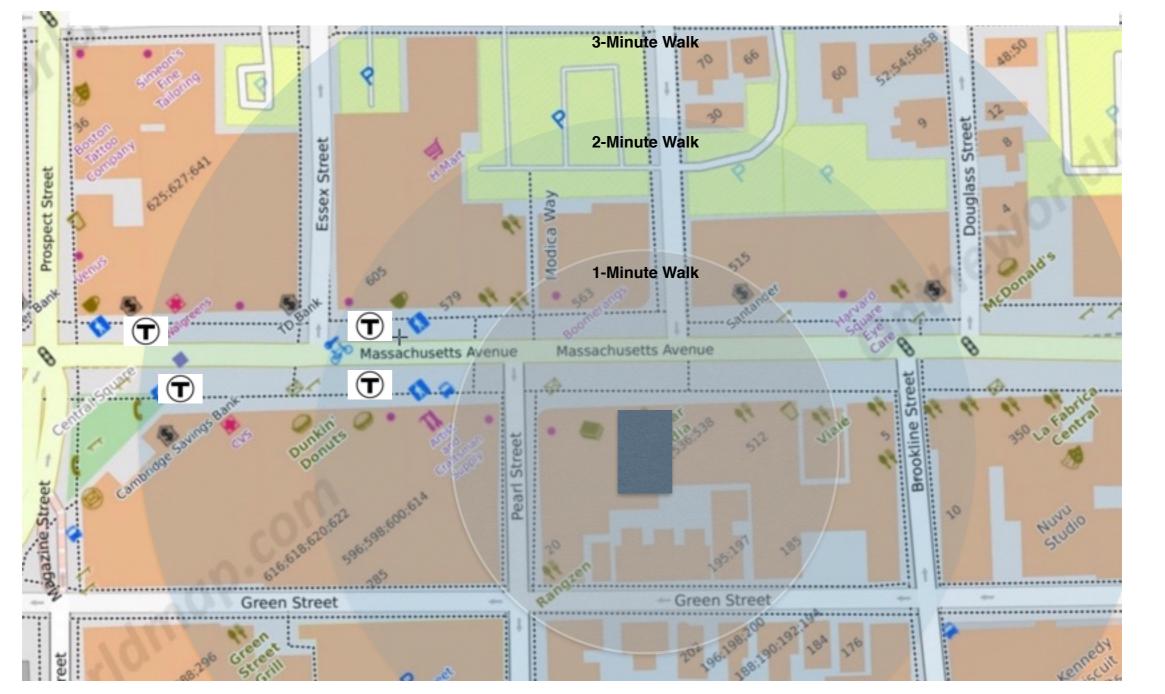
BICYCLES

**6.36** Schedule of Parking and Loading Requirements.

.36 3	Sche	dule of Parking and L	oading Requir	ements.						
and Use	Cate	gory	Open Space Res A-1, A-2 Res B	Ind, B-1, Res C-3, C-3A, C- 3B, Off 3-A, 3, Bus B, Ind A- 2, Ind B, Bus	Loading Facility Category	Long-term Bicycle Parking (6.107.2)	Short-term Bicycle Parking (6.107.3)			
26 4 D				B-1, B-2						
		ential Uses amily dwelling	n/a	1 per d.u.	n/a	R2	R2			
		Business and Consum			100	112				
		or retail sale of merchand		10						
		blishment providing conv					NO			
۷)	) Othe	er retail establishments	n/a	1 per 900sf 1 per 600sf	В	N4	N2			
		shments where alcoholic chroom, restaurant, teria	beverages are n/a		and where no C	o dancing or er N3	ntertainment is provided N1			
		iired Quantities of Bic dule of Long-Term Bi	, ,	Requirements.						
Catego R2	ry	Included Residential User Townhouse dwellings, mult mobile home park		trailer park or	1.00 space pe	spaces per dwe	king Rate or the first twenty (20) units in a lling unit for all units over twenty			
Catego N3	ory	Included Non-Residential Hospitals and clinics; veteri restaurants and eating esta	nary clinics; public	c safety facilities;		rm Bicycle Par er 1,000 square f				
N4		Retail stores, consumer ser Entertainment		ercial recreation and	0.10 space per 1,000 square feet					
.107.3 Catego R2		dule of Short-Term B Included Residential User Townhouse dwellings, mult mobile home park	6			erm Bicycle Par er dwelling unit o				
Catego N1	ry	Included Non-Residential Offices, including: medical, government; radio/televisio	professional, age			erm Bicycle Par er 1,000 square f				
N2		Technical offices, research	facilities		0.22 space pe	er 1,000 square f	eet			
ICYCL	.ES P	ARKING CALCULA								
oning C	Code H	Requirement dwelling		oposed Design 29	<u># Req'd Lo</u>	ong-Term	# Req'd Short-Term			
LT=		er du for 1 <sup>st</sup> 20 units			20					
от <u>–</u>		per du for over 20 ur			<u>9.4</u> 29.45		$20 \times 4 = 2$			
		space per dwelling ur			29.45	= 30	29 x.1 <b>= 3</b>			
		ess, not convenience		1,050gsf						
		Room/ Marxist Readii 1K sf, ST= .22sp/1K s		<u>150</u> gsf 1,200gsf			1			
	-	-		1,200931			I			
		restaurant, cafeteria verages are sold and		2,150gsf						
		1K sf, ST= .3sp/1K sf	CONSUMED	2,100931			<u>1</u>			
		le Parking Spaces Re	quired		30	1	5			
	лоус	ie i aiking opaces Re	yuneu		50	,	5			
OADIN										
		Requirement	Pr	oposed Design		equirements	Loading Required			
		dwelling- N/A ess, not convenience	store	29 Units 1,200gsf	N/. B		0			
		restaurant, cafeteria		1,200951	В		U			
		verages are sold and		2,150sf	С		0			
.83 Min A <i>rea at</i> Load	himur <i>t whic</i> ling F	n Number of Off Stree ch First Bay is Require facility Category B 10, facility Category C 10,	t Loading Bay d 000gsf				-			

544 Massachuse	etts Avenue	- Unit Squa	re Footage	
2nd & 3rd Flrs	Gross SF	Net SF		
201/301	494	453		
202/302	479	439		
203/303	529	483		
204/304	444	416		
205/305	404	376		
206/306	454	418		
4th & 5th Flrs	Gross SF	Net SF		
401/501	479	448		
402/502	459	429		
403/503	509	476		
404/504	444	416		
405/505	404	376		
406/506	454	418		
6th Flr	Gross SF	Net SF		
601	473	438		
602	513	478		
603	N/A	N/A		
604	444	416		
605	404	376		
606	454	418		

### **LOCAL TRANSPORTATION & WALK-ABILITY PLAN**



- The frontage on Mass Ave is 45' 49'
- The Project site is ideally located with easy access to the Redline and multiple bus lines located within one block.
- There are generous sidewalks along Mass Ave. Sidewalks are present on both sides of all surrounding streets.
- Parking is available in the municipal garage directly across Green St.

550 MASS AVE 542

**MARCH 2021** 

Central Square Redevelopment LLC 544-550 Massachusetts Avenue, Cambridge Special Permit Application City of Cambridge Planning Board July 28, 2020 PROJECT NARRATIVE

#### Overview

Central Square Redevelopment LLC, the owner, and developer of 544-550 Massachusetts Avenue, Cambridge, MA, are pleased to submit this proposal for a Special Permit to the City of Cambridge Planning Board for its consideration.

The project involves the complete building renovation and an extension around an existing building's facade and retailers. The present building, of little character, replaced a historic building on the site in the early 20th Century when the original building collapsed. The property owned by the Adelson family for close to a century has long passed dilapidated, without a complete reconstruction. This plan is designed to make the necessary compromises for an infill lot in Central Square to be improved to the 21st Century while still honoring the legacy of the building, and some of the historic uses. There is nothing of merit to preserve, but the presence of the building's original lower facade, and more importantly the street level retail, will be a comforting reminder of the original building.

This property at the center of Central Square achieves the stated goals of the Central Square Overlay, and is viable. The product of over a year of planning, after a year of environmental remediation to remove leaking an underground petrochemical tank, to remediate the soils, to close the DEP files, and to plan a project which will not load-bear in this area due to the disturbed deep soils.

#### Owner and Developer – Central Square Redevelopment LLC

Cliff Schorer is the founder and manager of the 501(c)3 Nantucket Homes for People Inc, which built the first affordable home-ownership opportunities for qualified buyers on Nantucket Island, among the most expensive housing markets in America. The project is a successful model of how to harness good intentions, and the overheated market forces to create ownership opportunities protected forever as affordable housing. Mr. Schorer also turned around The Chester, an affordable housing project on Massachusetts Avenue in Boston. He brought it back from bankruptcy, through prudent management, and ensured over 77 units of excellent quality affordable housing for the next 30 years and continuing. Mr. Schorer has also been involved in a number of historic renovations of buildings by Walter Gropius and McKim, Mead and White. Jim Gaklis is a builder and developer of fine homes and developments, and has projects as diverse as historic mill buildings converted to contemporary use, and new build high-craftsmanship homes in communities including the South End, Charlestown, Nantucket, and the suburbs.

#### **Design Overview**

544-550 Massachusetts Avenue's is best positioned to continue the use as retail shops and has an opportunity to make a more significant contribution to the number of smaller studio residential units in the Square. The stock of SRO and studio apartments in the Square area has fallen well below demand, and from an affordability standpoint, these small units are the best solution to those displaced by the loss of lodging house units and the student demand that has put increased pressure on larger, family units in the square. As there are few incentives to create studio units, and even a penalty in terms of the rents that may be charged on smaller units, very few are being created. There was a 12% drop in permit applications for small units with the introduction of the reduced 25% income threshold for Affordable Studios. The projects' plan retains the existing street level mix of spaces, and adds building height, and setback to create 29 new studio apartments. The new upper facade will approximately align with the height of Dance Building next door and with the front step-back and the setback from the rear of the lot will have minimal shadow impact on the surrounding area. The retention of the brick facade, restoring it to the original window lines, and the extension in muted monochromatic finishes will allow the building to unobtrusively set into its infill location without a disruption of the existing streetscapes. The design is a compromise, to preserve the parts of the building that support the present retail and restaurant uses, and to stay well back from the rear lot line with the height increase to prevent the creation of a cavern in the rear yard of the houses on Green St. the compromise is to increase the height and reduce the upper floor massing. The height variance is one of these compromises to create less impact on the abutters.

The street level facade would be dramatically improved. There is presently a rusted steel beam visible that supports the front facade of the building, and the brick is in disrepair. This will be full repointed and encapsulated and there will be an opportunity for less "after-thought" signage on the facade. The plan will also create a fully ADA compliant building which is not presently the case, and will create a secure entrance for the residential units. With the adjacent T Station and the new underground bicycle parking, the project will knit well into the transportation network and is located in a "Walker's Paradise" with all of the local food, shopping, educational and medical services.

#### The Apartments

The proposed 29-unit apartment building will consist of studio apartments (see attached schedule for sizes of individual units), with built in millwork furniture and optimized for small scale living. The units will be located on the 2-6th floor. There will be a common roof deck and equipment located on roof. Although the units will use passive energy design, efficient HVAC, LED lighting, and water saving appliances to ensure a very low monthly cost and consumption for the future residents.

#### The Retail

Presently located in the building is Teddy's Shoes (approximately 1000 square feet) that has been in this location for nearly 67 years, and Five Spices, a new Asian Restaurant, which occupies the former Shalimar space (approximately 2168 square feet) and the rear out-massing which contains their kitchen. Also in the building is The Center for Marxist Education which has been located on the second floor for over 40 years. There are also two additional tenants at will on the upper floors. The future plan will include spaces for the two ground floor retailers and a new community room/library space accessible by elevator to accommodate the CME, or other programming, and the apartments.

#### The Architect - Carr, Lynch & Sandell

The firm was founded in 1977 as a partnership between the late Kevin Lynch, noted MIT professor of Urban Studies and Planning, and the architect/planner/public space designer Stephen Carr. In 1980 it was incorporated Carr, Lynch Associates. James Sandell joined as a principle in 1987 after nearly 20 years of collaborative efforts. In 1999 Jean Hermann became a principle after 13 years as an architect providing technical coordination and guidance for the firm's built projects. Steven Carr retired from the firm in 2001. Peter Martin re-joined the firm in 1999 and became a principle in 2002, providing leadership as an architect/planner/urban designer and exhibit designer. John Hecker rejoined CLS in 2006 as an associate to build on his specific experience in the restoration, preservation, and reuse of historic buildings.

#### **Zoning - Compliance**

This project is presently seeking a single Zoning Variance for Dwelling Unit per Lot Area from the by-right 20 units to 29 units to allow for smaller units. This Variance must be approved by the BZA based on hardship. The subsurface conditions due to underground soil conditions, the lot size, and small footprint of the building limit the individual unit sizes to very small sizes. The application for this relief is presently before the BZA, but the applicant has been advised by the BZA to continue that meeting until the Planning Board has the opportunity to fully review the application and then we may return to the BZA with the PB decision and they will consider the application.

#### Zoning - Compliance - Continued

We have made a presentation to the BZA and the hearing is presently continued. If there are any modifications made during the Planning review and process, it would require a new Variance, so in order to properly sequence the process, the application will proceed first with the Planning Board and then return to the BZA in the future. It is the applicant's hope that necessary consultation between the Boards could be facilitated as the application progresses.

In all other regards, this project conforms to the applicable Cambridge Zoning Ordinance requirements for this Business B District within the Central Square Overlay District, with certain Planning Board special permit relief and other reviews as follows:

1 Planning Board Special Permit relief is requested pursuant to Central Square Overlay District provisions set forth in CZO Section 20.304 as follows:

A Project requires special permit relief pursuant to Sec. 20.304.3.4 to allow for a total FAR of 4.0 for non-residential and residential uses combined, and meets all of the requirements of this provision, as further described below.

Note: In order to grant the Special Permit, this Project requires the Planning Board in accordance with the following sections and to exclude them from floor area calculations:

(i) ground-floor retail spaces equal to or less than 1,500 square feet – under Sec. 20.304.3.7. Existing Teddy's Shoes, Ground Floor, 1059 square feet.

(ii) balconies -- exempt under Sec. 20.304.3.5.

(ii) rooftop spaces – exempt under Sec. 20.304.3.6.

B The project requires special permit relief pursuant to Sec. 20.304.2.2.a to increase the height of the building to 69'6".

C Project requires special permit waiver of parking and loading requirements pursuant to Sec. 20.304.6.3. With no on-site parking, the project will seek special permit waivers based on:

(i) exemption for parking and loading for uses proposed within the existing building (constructed prior to 1940), and the total development authorized on the site is reduced to ninety (90) percent of the maximum permitted on the lot.

D Project requires special permit 20.304.3.6 FAR Exemption for RooftopSpaces.

E Project also requires a Section 2 Exemption of basement GFA from calculation of GFA, and 20.304.4.1 Setback, 20.304.4.2 Open Space (use C-3 Section 5.28.1.c).

#### COMPLIANCE - GENERAL SPECIAL PERMIT CRITERIA (SEC. 10.43):

Granting of the Planning Board special permit for the project at 544-550 Massachusetts Avenue will not be to the detriment of the public interest for the reasons described here:

(a) The requirements of the Ordinance can and will be met. This project conforms with the Ordinance requirements in all respects except as to those elements that are eligible for special permit relief or are subject to a requirement for a BZA variance as Dwelling Unit per Lot Area, described above.

(b) Traffic generated or patterns of access or egress will not cause congestion, hazard, or substantial change in established neighborhood character. This project, located one block from the MBTA Central Square train station and bus stops, will generate very minimal increases in traffic or changes to patterns of access or egress to the site. Further, the renovation of the existing building will result the replacement of a dilapidated building in a prominent location in Central Square and bring it up to the standards of the surrounding buildings while retaining the local character of the building and the neighborhood.

(c) The project will not adversely effect the neighbors or neighborhood and will bring a small number of residents to this block to help sustain the retailers and foodservice in the immediate neighborhood without creating additional vehicular traffic.

(d) There will be no nuisance nor hazard created to the detriment of the health, safety and/or welfare of the occupant of the proposed use or the citizens of the City. For reasons already described, the project will not be cause for nuisance or hazard detrimental to the neighborhood or the community.

(e) The proposed use will not impair the integrity of the district or adjoining district, or otherwise derogate from the intent and purpose of this Ordinance. The project will create improved ground-floor retail opportunities within the existing building, improved, extremely desirable and rare small apartments, including 5 new inclusionary units within the district. Such uses will be a benefit to the Central Square business district and the residents and visitors to the City of Cambridge. The project achieves a number of the stated goals of the Central Square Overlay District, and given the complexity and cost of renovating a building around existing retailers and in a tight urban infill location with previous sub-surface petrochemical contamination, the compromises here are thoughtful, creative and are otherwise impossible without this relief.

(f) The new and building construction is also consistent with the Urban Design Objectives set forth in Section 19.30, as well as consistent with the Central Square Development Guidelines published by the Development Department in 2013.

#### COMPLIANCE - CENTRAL SQUARE OVERLAY (SEC. 20.305(1) - (5)

The Project meets the following standards for issuance of special permits being sought pursuant to the Central Square Overlay District set forth in Sec. 20.305(1) through (5):

1. The proposed development is consistent with the goals and objectives of the Central Square Action Plan:

• "Encourage responsible and orderly development": This Project will constitute a responsible development consistent with long-terms goals of the Central Square community.

• "Strengthen the retail base to more completely serve the needs of the neighborhoods": The entire building will be ADA compliant and attractive and inviting. This will help the retailers to attract larger and more diverse clientele.

• "Preserve the Square's cultural diversity" Our building has always been culturally diverse and with the addition of a residential component that continue.

• "Create active people-oriented spaces": In addition to the residential unit, this project creates a new community space with library for the CME and other community groups to host meetings and discussions. The building will continue, as it has been for 40 years, a place for dynamic ideas.

• "Improve the physical, and visual environment": The project will renovate a dilapidated and obsolete building to provide useful ADA compliant spaces. The addition of an elevator will remove the present barriers and 544-550 Mass Ave will be ready and beautified for its next century.

• "Provide retail establishments that serve people of diverse economic and social groups who live in the surrounding neighborhoods": The building has always served small retailers and restaurateurs who serve the diverse local communities, and with this improvement it will also be ADA compliant to enhance the tradition.

• "Encourage the development of new mixed income housing": This project will create 29 new residential units, 5 inclusionary units, which rent at 25% of the applicant's income, the least expensive option. This project will make a significant contribution of smaller units, so rare, yet desperately needed in the Square.

• "Promote compatible retail adjacent to residential uses": The Project will renovate the ground floor retail near residential uses in Central Square.

#### COMPLIANCE WITH CRITERIA SPECIFIC TO SPECIAL PERMIT BEING SOUGHT

The Project complies in all respects with the specific criteria to the special permits being sought from the Planning Board, including as follows:

1. Special Permit for Additional FAR for Residential Uses Pursuant to Sec. 20.304.3.4: "Upon issuance of a special permit, the Planning Board may increase the allowed FAR on any lot or portion of a lot located within the Business B (BB) portion of the Central Square Overlay District to a total FAR of 4.00 for all non-residential and residential uses combined, notwithstanding the Rules for Calculation of Permitted Gross Floor Area on a Lot as set forth in Section 5.30.12, provided that the maximum FAR permitted for nonresidential uses on a lot shall not exceed the limitation on non-residential FAR applicable in the base zoning district and that the proposed FAR of all non-residential uses on the lot."

The project FAR calculations meet the above requirements. Please see attached worksheet from Carr, Lynch & Sandell and Dimensional Sheet.

2. Special Permit for Additional Height of 80 feet Pursuant to Sec. 20.304.2.2.a: "The maximum allowable height in the Central Square Overlay District may be increased up to eighty (80) feet upon issuance of a Special Permit by the Planning Board provided that those portions in excess of sixty (60) feet are set back from the street line at least ten (10) feet and that those portions are also set back from one or more forty-five degree (45°) bulk control planes beginning sixty (60) feet above any streetline in the district and rising over one or more lots at a forty-five degree (45°) angle."

The project plans show that the building meets the requirements and conditions, including 69'6" feet height, 10 feet setback (above 60 feet), and the bulk control planes described above.

3. Special Permit for Waiver of Parking and Loading Requirements Pursuant to Sec. 20.304.6.3: "Uses contained within the existing structure in existence before 1940 shall be exempt from parking and loading requirements of Section 6.36 of the Ordinance." With respect to uses in the new addition to be constructed, special permit requirements and criteria, as follows, are or will be met by this project:

(a) "The subject lot is sufficiently small in size as to contribute to a development pattern of diverse, small scale, new structures and the retention of existing structures". The lot size of 4,391 is below half of the 10,000 threshold, and the existing, historic structure covers all of the buildable lot. The only land available is an easement 5' wide whose soils may not be structural due to prior environmental remediation.

(b) "The Planning Board shall specifically find that an exemption from parking and loading requirements will result in a building design that is more appropriate to its location and the fabric of its neighborhood and that it is in conformance with the objectives and criteria contained in Central Square Development Guidelines"; This project meets the requirement for an exemption as a requirement for onsite parking or loading facilities is inappropriate to this location and the fabric of this block of Mass Ave which has no curb cuts, nor onsite visible parking. It would also render this project unfeasible, due to the existing building and limited land on which to construct the foundation to the new addition.

(c) 20.304.3.6 FAR Exemption for Rooftop, and section 2 Exemption of basement GFA: In the Business B district rooftop GFA shall be exempted from Gross Floor Area and FAR limitations upon the granting of a special permit by the Planning Board. The proposed rooftop spaces have been located and designed to minimize impacts on neighboring uses.

(d) Section 2 Exemption of GFA from basement spaces: the Gross Floor Area of any basement space directly accessed through and serving a ground floor establishment of any mixed use building facing Massachusetts Avenue shall be exempt from the calculation of FAR.

(e) 20.304.4.1 and 20.304.4.2 (Use C-3 Section 5.28.1.c): A special permit may be granted in this case as the lot abuts a developed lot to the rear and the Planning Board shall take into account the sidewalk width in considering front yard setbacks. As existing there is no opportunity for setback taking into account applicable City standards and expected pedestrian traffic on the street. The Planning Board may allow, by Special Permit, the reduction of required Open Space, and permit such Open Space to be located at levels other than at grade if the applicant can demonstrate that the urban design objectives as set forth in the Central Square Overlay District can be met. This project meets those criteria and has no other available ground level opportunity for open space.

(c) "No National Register or contributing building is demolished or so altered as to terminate or preclude its designation as a National Register or contributing building"; The existing building is not on the National Registry, is not eligible for membership, nor does it represent an important historical asset for the Square. The esthetic improvements contemplated by this Permit will improve the contribution of the building to the streetscapes and the utility of the building for the local area.

(d) "No National Register or contributing building has been demolished or altered so as to terminate or preclude its designation within the five (5) years preceding the application." No building has been demolished on this site since 1906. In conclusion, the project fully meets the specific special permit criteria set forth in Sec. 20.305.


#### **Community Outreach**

A preliminary community meeting was held at the Cambridgeport Community Association meeting at the LBJ Apartments on January 28, 2020 at 6:00PM, and a second meeting will be held via Zoom on July 28th at 4:00PM. In light of the feedback received during the first meeting and the presentation to the Central Square Advisory Committee, we have added a community room, and have offered assistance to the dance studio, presently a tenant-at-will, which will be displaced by the project.

[ADDITIONAL DETAILS ADDED AFTER SECOND MEETING]

544-550 Mass Ave

## Central Square Redevelopment



# Project Elements


- Renovation of existing retail spaces Teddy's Shoes and Five Spices (Shalimar)
- Conversion of office/commercial space to residential
- \* 29 studio apartments (5 inclusionary units for 20% of the residential floor area)
- Elevator Building with all areas ADA complaint
- Community room with library shelving for CME

## Project Compromises

- Narrow small floor plans
- Environmental remediation poor soil conditions
- Existing retailers workaround
- Extremely high construction costs per square foot
- \* Increased unit count achieve sustainable rental income
- \* Low existing revenue unsustainable long term leases
- Original building obsolescence

# New Apartments

- \* The project converts 8,000 square feet of obsolete office space; when completed, there will be approximately 15,000 square feet of newly built apartments.
- The design creates (29) 280-450 square foot studio apartments with built in features to allow for small scale living
- The project will create 5 units that are Inclusionary and Affordable, and will cost only 25% of the applicant's income in rent
- The remaining units will rent for the lowest rents among all the new developments in Central Square
  - \* Average Rents in Cambridge are \$3,147 per month and have been over \$3,000 since 2016.
  - Average rents per foot are \$44 per foot in Cambridge (for all old and new housing stock based on 840 square feet)
  - Quoted Rents at 544-550 Mass Ave will be \$1,000 1,400 per month, depending on size, among the most affordable options for a small household in the City



### **Exterior Features**

Retain original façade lower three floors Brick and keystone design Retain original window lines Retain original retail entry lines Repair and replace residential entrance Emergency Egress to left to remain Upper addition in natural finishes 10' balcony setback at 60' Roof deck and equipment housing Emergency stairwell setback on left Mosaic stone finish on upper terrace Brushed Aluminum trim on upper floors Terracotta finish on recessed stairwell All windows repaired and replaced Modern safety, sprinkler and enunciator

## Interior Features

- Extensive millwork built-ins
- Comfortable small scale
- Basement bicycle storage
- Unobstructed Studio
- \* Galley kitchen
- \* Elevator and ADA access
- LEED Standards

Ref.	

# **Project Benefits**


- Renovation of existing building
- Creation of much needed housing and inclusionary housing
- ADA accessibility and elevator
- \* Repair of dilapidated building
- \* preservation of small local retail spaces
- Attractive urban infill project which is sustainable and build-able
- Meets the goals of all of the Central Square Plans from the recent decades
- New Community meeting room with library for CME




# Special Permits Required

- Increasing the VAR to 4.0 as permitted within the Central Square Overlay with residential
- Increase of building height to 69'6" 80' is permitted with Special Permit in Central Square Overlay
- No onsite parking Permitted with less than 90% of allowable build out, no existing parking or curb cut, building originally pre-1940
- Increase in number of units from 20 to 29 to allow for small studios. Under 30,000 feet no requirement for 3-bedrooms

# Thank You! Q&A





**Central Square Redevelopment** 550 Mass Ave Cambridge, MA 02139 (508)726-5445



Dear Neighbor,

We are holding a "virtual" Community Meeting to share the proposed development at 550 Mass Ave (544-550) for a mixed use development on Tuesday July 28th at 4:00 - 4:30PM EST. As part of the development plan the project is seeking two Special Permits, both of which require the approval of the Planning Board to move forward. We are seeking a Special Permit to increase the height of the building by 24 feet to 69'6"; 80' is permitted with a Special Permit, and a waiver of the parking requirements.

Due to Covid-19 safety concerns, the City of Cambridge has instructed applicants to hold all Community Meetings virtually. We will host a 30 minute Zoom virtual meeting and login instructions are included below. Please call or email us if you have any trouble with joining the meeting.

This Virtual Meeting will provide an opportunity for us to share our plan and hear feedback from the neighborhood. We will the make modifications to the plan and submit the final application to the Planning Board in the next few weeks. This is a second meeting to follow up on our presentation at the Cambridgeport Community Association meeting at the LBJ Apartments on January 28, 2020 at 6:00PM. There have been a few modifications to the plans based on feedback from that meeting. First we have created a community meeting room to accommodate the needs of the Marxist Bookstore, and have assisted, and will continue to assist the Dance Studio to find a solution to its long-term space needs.

If you would prefer to share your thoughts directly, please feel free to call me on my mobile 508-726-5445 and I will be happy to discuss. We are very enthusiastic about the reconstruction of this building and look forward to making this presentation.

#### 550 Mass Ave is inviting you to a scheduled Zoom meeting:

Time: Jul 28, 2020 04:00 PM Eastern Time (US and Canada)

Join Zoom Meeting Meeting ID: One tap mobile https://us02web.zoom.us/j/89597161129 895 9716 1129 +16465588656,,89597161129# US (New York) +13017158592,.89597161129# US (Germantown)

Meeting ID: 895 9716 1129

Sincerely,

'lifford Schorer

Cliff Schorer **Central Square Redevelopment** 550 Mass Ave Cambridge, MA (508)726-5445