

Welcome!Remote Participation Instructions

Working Group Members

- Participants may speak and show webcam video
- Use "Raise Hand" button during discussion
- Mute your microphone when others are speaking

Members of the Public

- Attendees are muted and cannot show video
- Can write questions and ask for assistance in the Q&A window
- Questions can be submitted at any time and will be addressed, as time allows, after working group member discussion, as well as during public comment

Welcome Working Group Members!

As you join, please test your mic/video and say hello.



Meeting Goals

- Reflect on what we accomplished in 2022
- Preview 2023 planned schedule and milestones
- Gather input on proposed community outreach plans for Harvard Street construction and shared street designs





Working Group Members

Tabatha Danyow

Kessen Green

Rev. Dr. Ellis Washington

Marian Darlington-Hope

Ming-Tai Huh

Paul Weaver

Troy Ellerbee

Raghu Krishnan

Divya Errabelli

Idony Lisle

Colin Fleming

Jack O'Hearn

Randa Ghattas

James Pierre





Project Team

City of Cambridge

- Jerry Friedman
 Project Manager/Supervising Engineer
- Kristen Kelleher
 Community Relations Manager
- Gary Chan
 Neighborhood Planner
- Matt Nelson
 Assistant to the City Manager
- **Lillian Hsu,** Director of Public Art
- Hilary Zelson, Public Art Administrator
- Cambridge Community Corps

Consultant Team

- Kleinfelder, Inc. Project lead and engineering
- Consensus Building Institute (CBI) -Facilitation and community engagement
- Stantec Landscape architecture



Agenda

- 1:00 Welcome
- 1:10 City of Cambridge Updates
 - Neighborhood Energy Port Microgrid Project from Climable
- 1:20 Recap of 2022
- 1:40 Clement Morgan Park & Sanitary Tank Updates
- 2:00 Preview of 2023 Work
- 2:20 Upcoming Public Outreach
- 2:45 Public Comment
- 2:55 Next Steps
- 3:00 Adjourn





City of Cambridge Updates

- New City Manager, Yi-An Huang
- Kathy Watkins is now Commissioner of DPW
- Jim Wilcox is Acting City Engineer





Neighborhood Energy: Jen Stevenson Zepeda, Climable

• Neighborhood Energy is the City's new initiative to support climate resiliency through clean, local energy sources.







2022 Project Milestones

- Advanced street surface designs based on community input
- Advanced stormwater and utility designs to approx. 60% complete
- Kicked off engagement for improvements to Clement Morgan Park and Tot Lot
- Harvard Street water main construction
- Secured location for sanitary tank (more on that in just a minute)
- Collected traffic counts to inform traffic-calming elements
- Internal coordination meetings with multiple city agencies
- Upcoming internal coordination meeting on lighting



2022 Community Engagement Highlights

- Virtual Public Meeting, Mar. 2022
- Community pop ups and presentations at community meetings, Spring 2022
- Arts in the Park, June 2022
- Port Community Pride Day, Sept. 2022
- Design Open House, Oct. 2022
- Community Meeting with CHA Residents, Dec. 2022
- Mailings to residents and signs posted around the neighborhood
- **3 WG meetings** (and resources created to support you in your role)





October 2022 Streets Design Open House

General street design themes

Safety:

- Vehicles drive too fast in certain areas
- Some crosswalks feel unsafe to use

Accessibility:

Sidewalks are very narrow/hard to use in certain areas

Trees:

Some streets are very hot in summer; could use more trees

Park/Tot Lot topics of discussion

- Site furnishings
- Programmatic uses
- Design





Feedback on 2022

- What worked well from your perspective?
- What suggestions do you have for us going into 2023?







Clement Morgan Park

Public Workshop – October 2022

















What Park Activities are Most Important?

Park Program/Activity Voting



Instructions:

Place <u>one</u> orange sticker on each park activity/program you think is <u>most</u> important. Think carefully about what activities you really like, or would like to see in the future. You have <u>six</u> total stickers to vote with.

Place Stickers on Your Top 6 Park Activities ▼







Markets/Social Events



Picnic Areas



Flexible Seating







Outdoor Fitness



Passive Lawn Areas



Nature Play





Movable Seating Passive Walking Publice

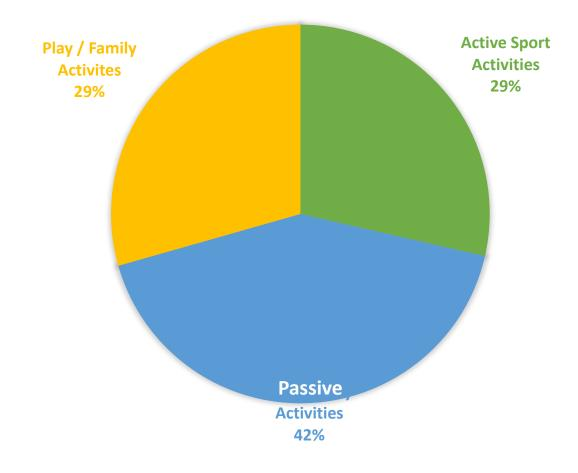






Sport Activities

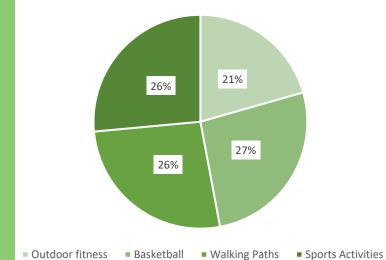
PARK ACTIVITY PREFERENCES



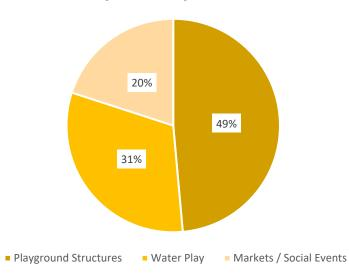




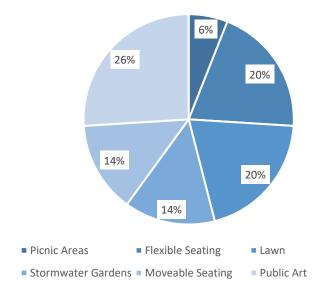
Active/Sport Exercise



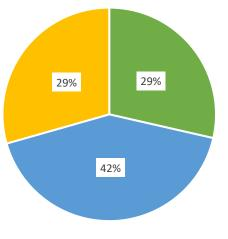
Play / Famility Activities



Passive Activities/Community Building



Park Activity Preferences





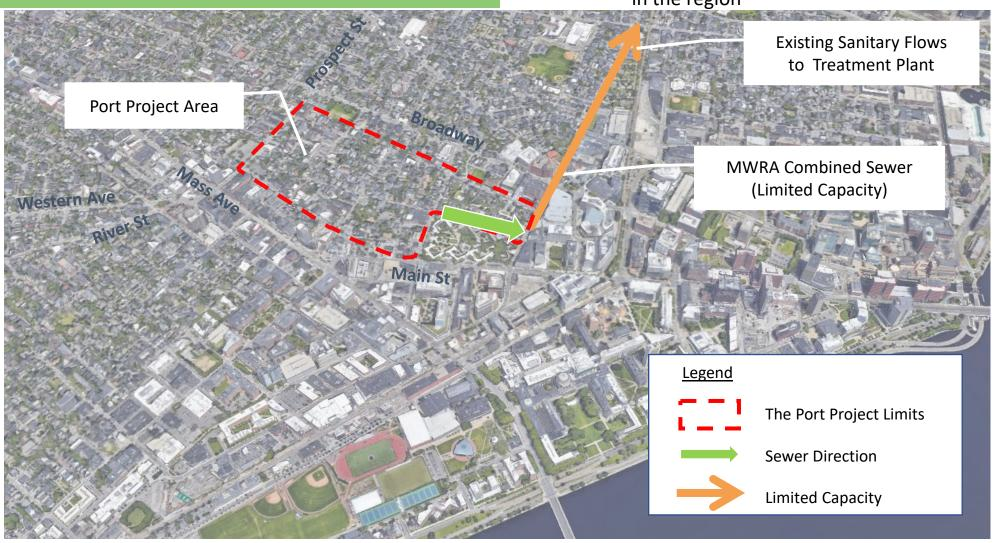






Why is a tank needed?

MWRA = Massachusetts Water Resources Authority; a state agency that ultimately receives and treats wastewater from Cambridge, Boston and other cities in the region

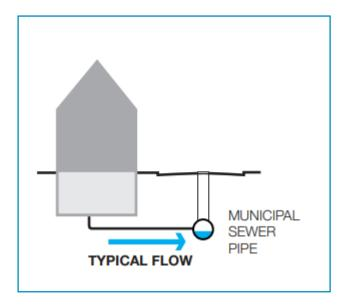


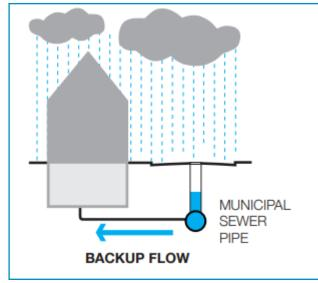
Future Port Sanitary Flow

Why is a tank needed?

- MWRA sewer is not large enough to handle sanitary flows during large storms. Therefore, sewage sometimes backs up into Port streets and basements
- A sanitary storage tank will help prevent these sewage backups

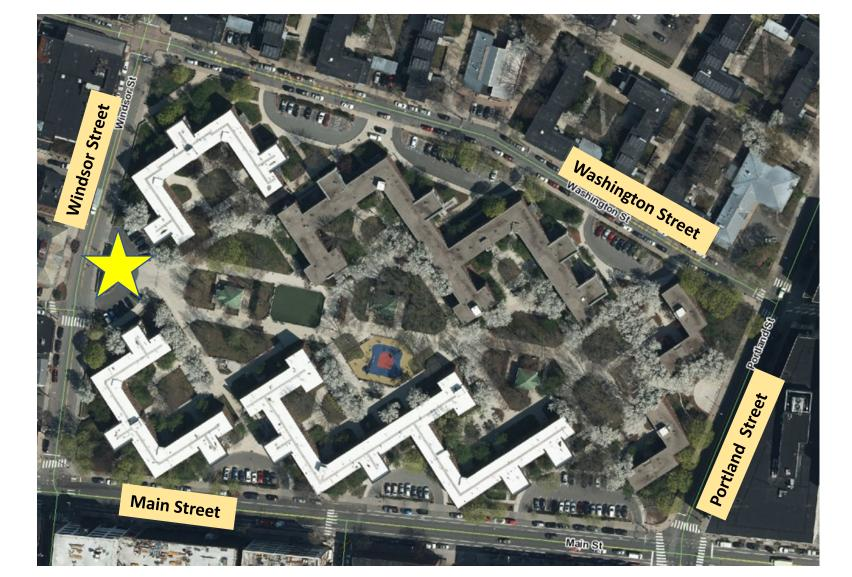








Location for Underground Sanitary Storage Tank







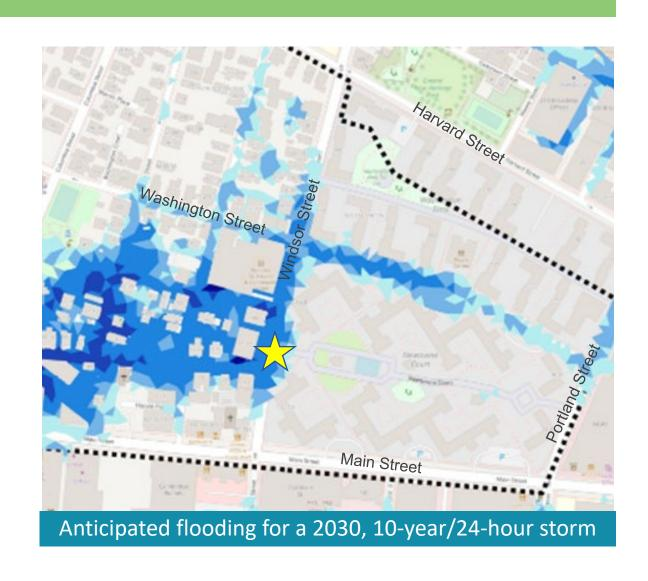
Location for Underground Sanitary Storage Tank



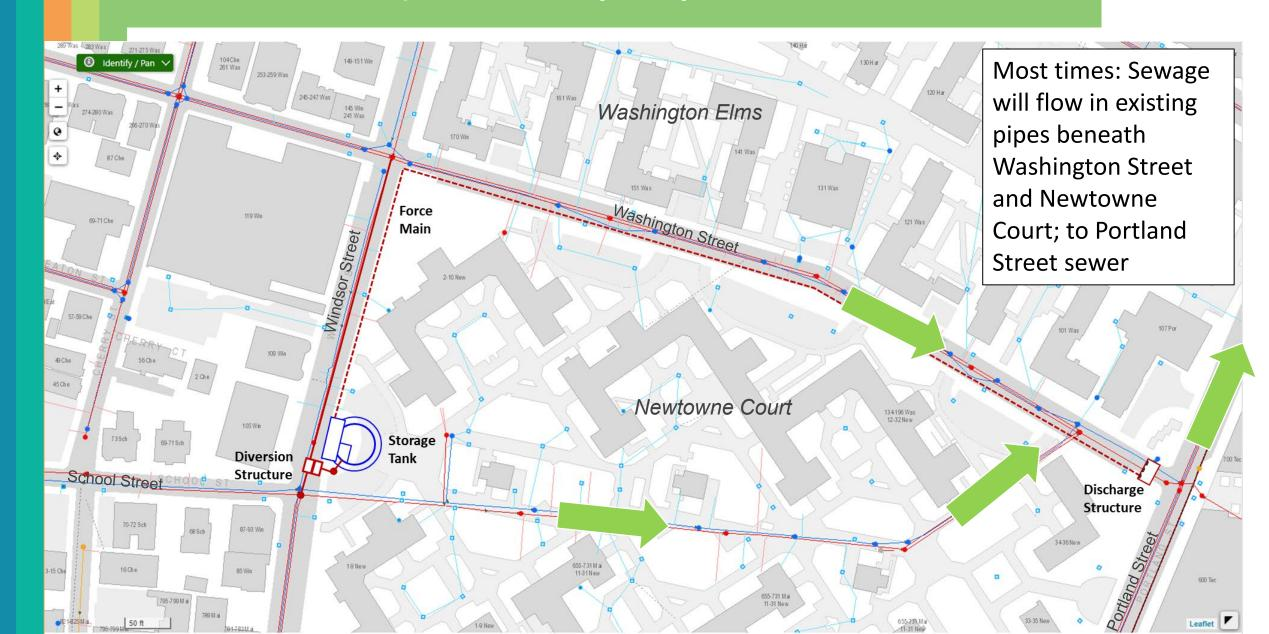


Why was this location selected for the tank?

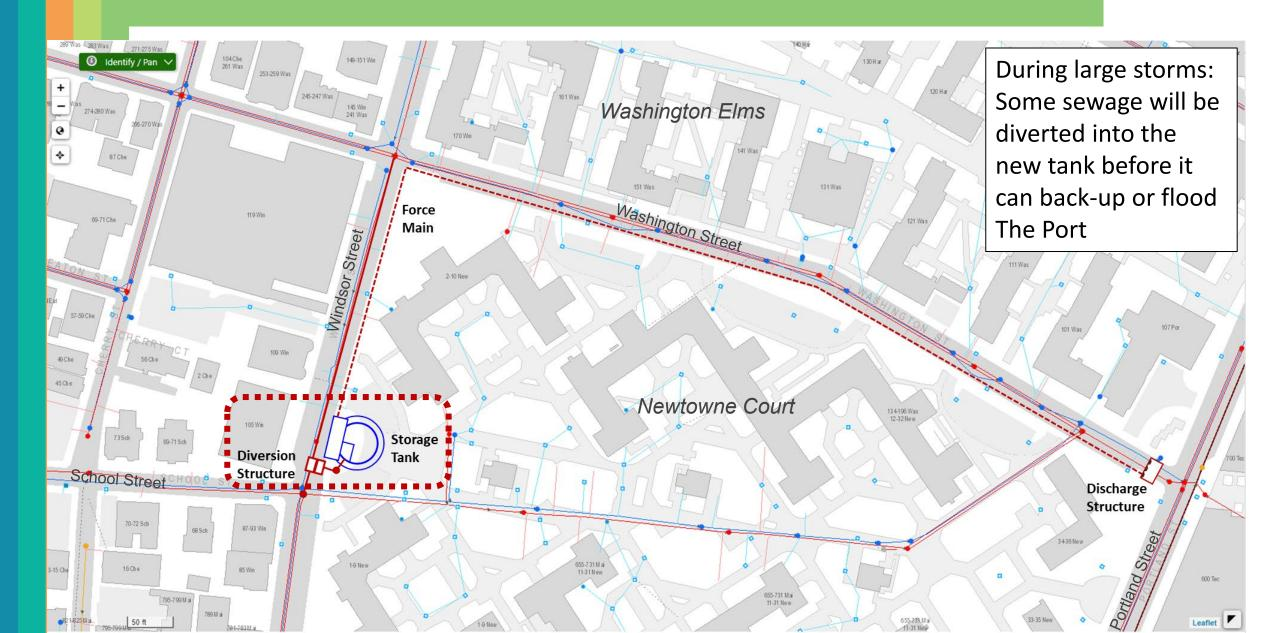
- Close to areas with the worst flooding
- Tank size requires large area
- Few underground utilities
- Near Portland Street connection to MWRA sewer
- Near the lowest part of The Port



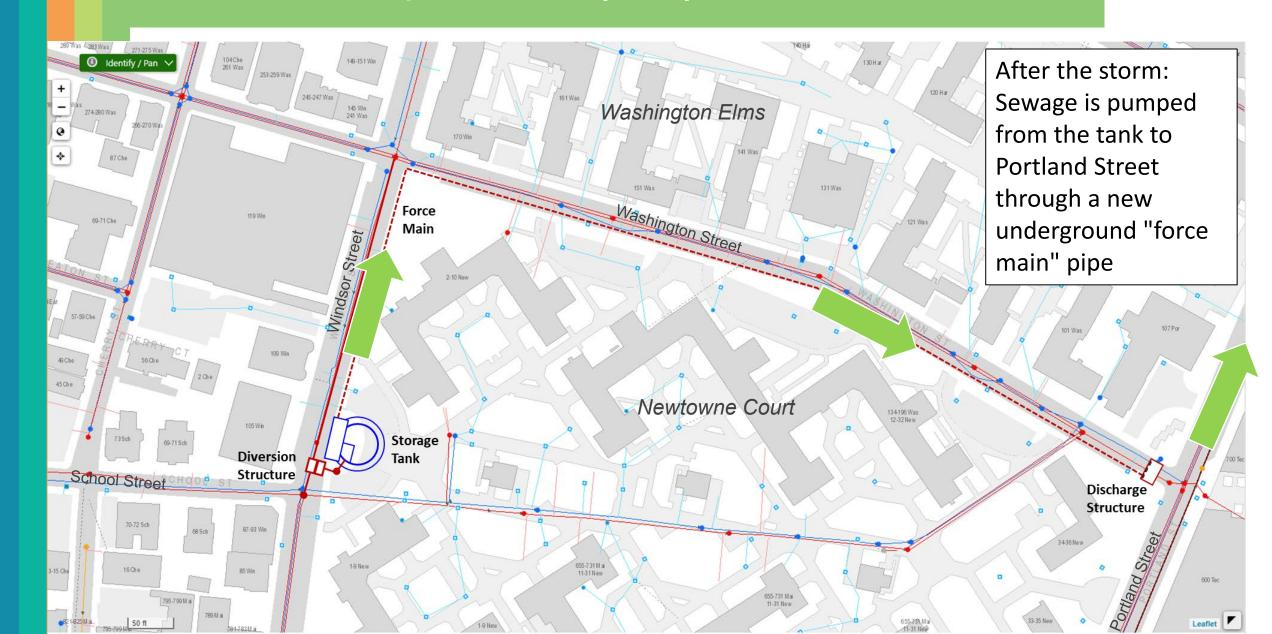
How the sanitary tank and pump station will work - 1



How the sanitary tank and pump station will work - 2



How the sanitary tank and pump station will work - 3



Underground Storage Tank After Completion

- 50 feet underground
- Expected to run 6 times a year
- Odor control system will run while in use
- Automatically rinsed and flushed after each use
- New manhole covers and utility access on sidewalk and Newtowne Court driveway
- New access hatches in grassy area for pumps

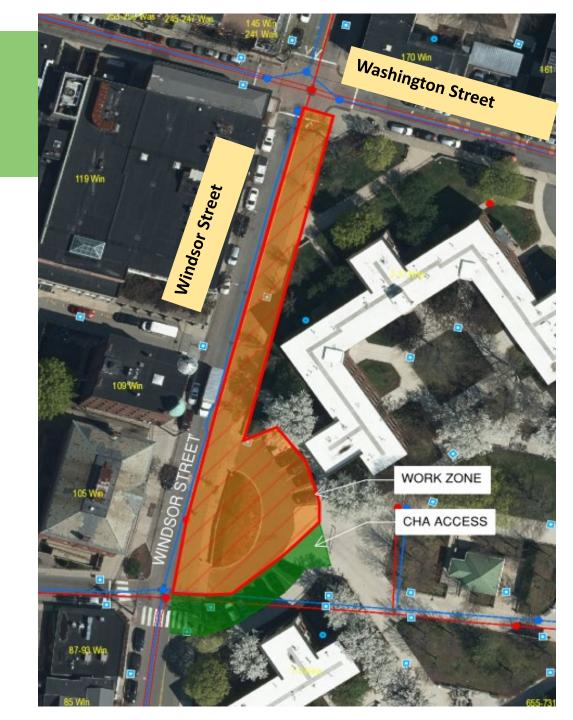








Construction and Potential Work Zone

- We expect tank construction to begin in 2027
- Related pipe construction in streets and sidewalks could begin in 2024
- Key services will remain
 - ✓ Emergency access
 - ✓ Pedestrian access
 - ✓ Trash pick up

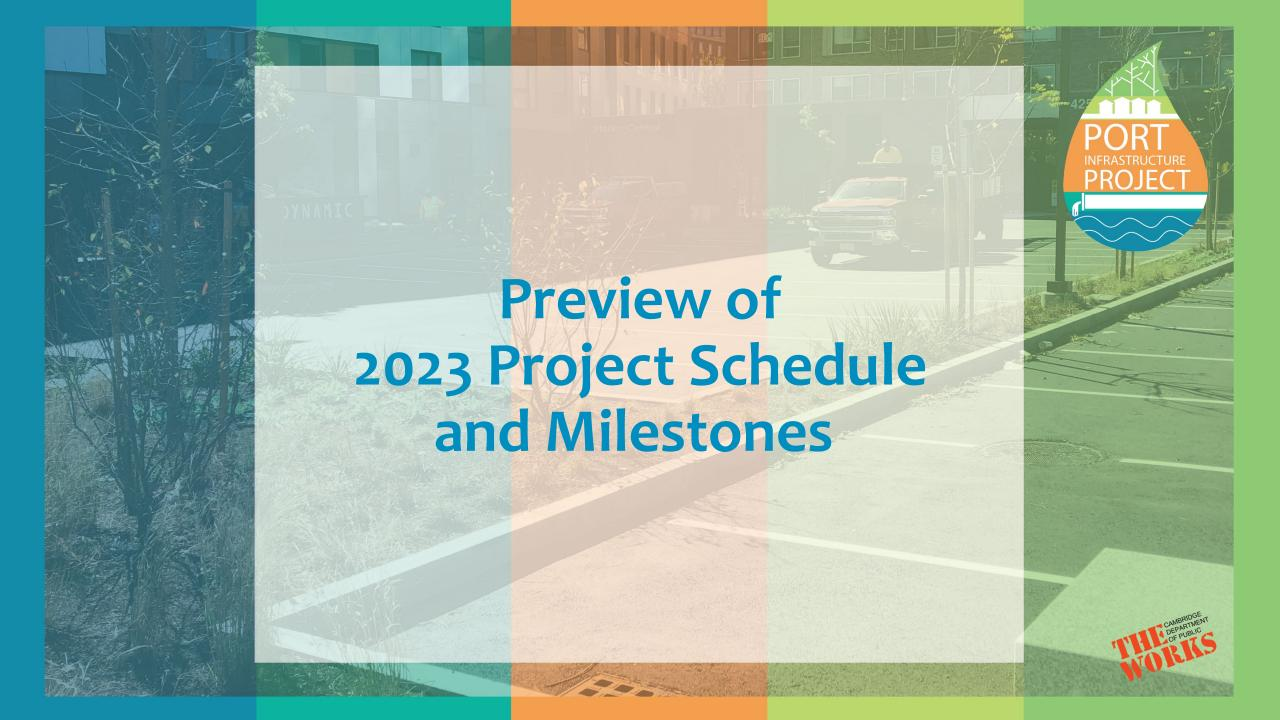


Phase 2 Sequence of Work









Subsurface Designs

Where We Are Now

Advancing from a 60% design to a 90% design

What is Planned for 2023

- Identify and advance green infrastructure designs
- Identify final locations for new catch basins
- Confirm locations for future lead water services replacements
- Complete design by Fall 2023



Surface Designs

Where We Are Now

- Developing shared streets preliminary design for resident and abutter feedback
- Advancing traditional design streets from a 60% to a 90% design

What is Planned for 2023

- Confirm streets that will be designed as shared streets
- Develop grading design to direct stormwater to catch basins
- Finalize location of new trees
- Finalize location of traffic-calming elements
- Study street lighting
- Complete design by Fall 2023



Clement Morgan Park

Where We Are Now

Reviewing feedback from open house

What is Planned for 2023

• Develop and share high-level concepts based on community feedback



Public Art Process







 Marlon had a good Fall session working with Jack and with the public art program students at the Community Art Center

What is Planned for 2023

Develop concepts using the students' ideas



Utility Construction

- Harvard Street
 - Water Main Windsor to Portland DONE
 - Water Main Prospect to Windsor April 2023 to Nov 2023
 - Sewer/Drain Rehab Prospect to Portland Nov 2022 to Nov 2023
- Eversource Electric New Electrical Conduit
 - Harvard Street (Prospect to Portland) Fall 2022/Winter 2023
- Eversource Gas Main Replacement
 - Columbia Street DONE
 - Windsor Street Winter/Spring 2023
- Suffolk Street new
 - Replace water main in 2023 to coordinate with CHA 116 Norfolk project



Questions about the work happening in 2023?





Harvard Street Construction Outreach Goals

- Inform neighbors about construction activities, impacts, and ways to share feedback
- Use as a pilot for future construction outreach

Considerations:

- We want residents to be aware of impacts and equipped with all the available resources and information
- So far, seems like existing channels for raising issues are not being used that much
 - O What would help make this as easy as possible for residents?

Harvard Street Construction Outreach

- Mailers and door-hangers + fridge magnet
 - What to expect, benefits of the work, specific examples of types of issues we want residents to flag (rodents, rideshare pick up, road closures, pedestrian access, etc.) and who to contact
- Construction-specific signs and sandwich boards posted on and nearby Harvard Street
- Neighborhood pop ups in April
- Other ideas:
 - "Leave a voicemail" and/or Construction feedback form
 - Office hours
 - Regular newsletter & poster update on activities and celebrate milestones

Working Group Discussion: Harvard Street Construction Outreach

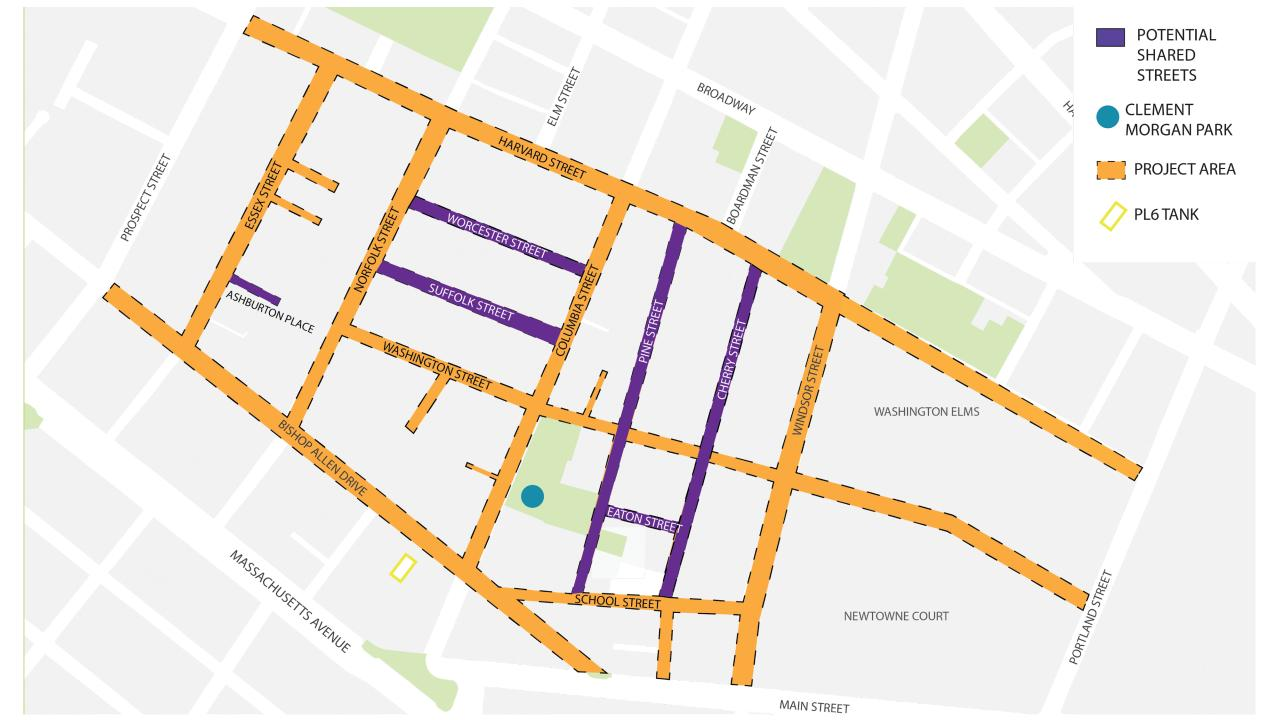
 What would be the most effective ways to reach residents impacted by construction and encourage them to raise issues as they occur?

Shared Streets Outreach Goals

- Propose future shared streets and share street-specific designs
- Gather preferences and concerns from abutters about proposed design options & elements

Considerations:

- We have heard mostly positive feedback from residents so far
- We want residents, especially abutters, to be aware of the proposed changes and benefits as well as opportunities to provide input



Shared Streets Outreach

- Laminated posters, mailers, door-hangers
 - o Image of shared street, design plan, public meeting, survey link
- Virtual public meeting in late March
 - Overview, walking through roll plans, plus discussion of each street (in breakouts?)
- Follow up conversations with shared street residents
 - Informal conversations on Zoom or on the street, organized by Block Captains?
- Walk each shared street with residents in April
- Online survey
 - Inform via images and text about shared streets
 - "If you live in The Port Neighborhood, what street do you live on?"
 - Opportunity to provide input on specific street
 - "What do you like about this? What if any concerns do you have about this?"

Working Group Discussion: Shared Streets Outreach

- What would be most effective to reach residents and abutters of the proposed shared streets?
- Would you be interested in becoming a Block Captain to help organize the residents of one of these streets?
 - Ashburton Place
 - Cherry Street
 - Eaton Street
 - Pine Street
 - Suffolk Street
 - Worcester Street

Shared Streets Roll Plan Example: Suffolk Street

LEGEND DOUBLE YELLOW PROPOSED TREE CENTER LINE EXISTING TREE TRAVEL DIRECTION GREENERY/ GRASS AREA BRICK SIDEWALK STOP SIGN ROADWAY PAVEMENT CONCRETE SIDEWALK PROPOSED SIDEWALK IMPROVEMENTS BUILDING PROPOSED ROADWAY IMPROVEMENTS PARKING AREA DRIVEWAY RAISED CROSSWALK RESTRICTED PARKING AREA 25 SUFFOLK 13-23 SUFFOLK COLUMBIA SUFFOLK SUFFOLK SUFFOLK SUFFOLK NORFOLK SUFFOLK STREET -SUFFOLK SUFFOLK SUFFOLK SUFFOLK SUFFOLK SUFFOLK SUFFOLK SUFFOLK SUFFOLK

Shared Streets Rendering Example: Suffolk Street



Outreach Events and Activities

January

WG Meeting

February

Door hangers + signs for Harvard St. Construction Kick Off

Door hangers + signs for shared streets

March

Shared Streets
Virtual Open
House

April

Shared Streets Walk

WG Meeting

Pop-ups for construction on Harvard Street

Questions? Concerns? Suggestions?





Next Steps

January

WG Meeting

February

Door hangers + signs for Harvard St. Construction Kick Off

Door hangers + signs for shared streets

March

Shared Streets
Virtual Open
House

April

Shared Streets Walk

WG Meeting

Pop-ups for construction on Harvard Street





Kristen Kelleher, Community Relations Manager kkelleher@cambridgema.gov | 617.349.4825

COMMENTS & QUESTIONS?

