MEMORANDUM

TO: INTERESTED PARTIES

FROM: CLIFF COOK, CAMBRIDGE COMMUNITY DEVELOPMENT DEPARTMENT

SUBJECT: 1990 AND 2000 CENSUS JOURNEY TO WORK MODE SPLITS FOR CAMBRIDGE

CENSUS TRACTS

DATE: JULY 16, 2012

About the Census Transportation Planning Package

The data in the attached tables derives from two sources.

The 1990 data comes from Journey to Work data supplied to the Massachusetts Central Transportation Planning Staff by the Census Bureau. The 1990 data includes counts for all modes to and from all towns where Cambridge residents work or in which Cambridge workers reside.

The 2000 data was developed using Parts 1, 2 and 3 of the Census Transportation Planning Package (CTPP), a special tabulation of Census 2000 data that summarizes information by place of residence, by place of work, and by worker-flows between home and work. Part 1 if the CTPP includes data complied by residence location, either by census tract or another area of geography. Part 2 includes data by place or work. The Part 3 tables include the Journey to Work flow tables, which link home and work locations.

In the case of Part 3 of the CTPP the Census Bureau took steps that make comparison to 1990 Census results problematic. The Bureau suppressed a large proportion of data found in Part 3 tables to protect confidentiality, and much of the data made available is rounded. This affects the user's ability to separate bicyclers, walkers, and several other "minor" modes of commuting into individual categories. While, there exists no straightforward means to generate Journey to Work tables directly analogous to those from the 1990 Census, such figured can be approximated using a series of calculations. Such is the case here.

Comments on Proportion of Commuters Assigned to Walking Mode

The 2000 decennial census derives mode data from the question:

How did this person usually get to work last week? If this person used more than one method of transportation during the trip mark the box for the one used for most of the distance.

Responses should account for the majority of distance traveled, rather than time taken. Mistaken answers based on time rather than distance might help account for the seemingly large proportion of commuters who either 1) report walking from Cambridge to work in distant towns or 2) walking from distant towns to work in Cambridge. Another source for such commuters comprises persons commuting to work during Census week from hotels or another person's private residence. Whatever the source for these long distance walkers, similarly high figures were reported by 1990 U. S. Census.

-								
Census Tract:		Year: 1990						
Destination	Total	Drive Alone	Rideshare	Public Transit	Bike	Walk	Other Modes	Work at Home
Cambridge	100.0%	31.6%	3.2%	11.4%	8.8%	42.3%	1.2%	1.5%
Adjacent Town	100.0%	37.4%	8.2%	43.1%	4.8%	6.1%	0.0%	0.0%
Other Town	100.0%	89.4%	6.2%	0.0%	0.0%	4.4%	0.0%	0.0%
Year 1990 Total	100.0%	45.8%	5.9%	22.7%	5.3%	19.1%	0.4%	0.5%
Census Tract:	3521	Year: 2000						
Destination	Total	Drive Alone	Rideshare	Public Transit	Bike	Walk	Other Modes	Work at Home
Cambridge	100.0%	19.5%	7.6%	8.6%	2.5%	49.2%	2.3%	10.3%
Adjacent Town	100.0%	25.4%	8.8%	53.5%	1.8%	8.2%	2.3%	0.0%
Other Town	100.0%	77.6%	4.1%	8.5%	0.9%	6.5%	2.4%	0.0%
Year 2000 Total	100.0%	39.4%	7.0%	25.3%	1.7%	20.9%	2.3%	3.3%
Census Tract:	3522	Year: 1990						
Destination	Total	Drive Alone	Rideshare	Public Transit	Bike	Walk	Other Modes	Work at Home
Cambridge	100.0%	35.9%	9.3%	22.8%	3.9%	21.7%	0.0%	6.4%
Adjacent Town	100.0%	32.1%	10.9%	43.6%	2.0%	8.9%	2.0%	0.0%
Other Town	100.0%	60.3%	20.5%	0.0%	0.0%	19.2%	0.0%	0.0%
Year 1990 Total	100.0%	36.7%	11.3%	30.7%	2.5%	15.1%	1.0%	2.5%
Census Tract:	3522	Year: 2000						
Destination	Total	Drive Alone	Rideshare	Public Transit	Bike	Walk	Other Modes	Work at Home
Cambridge	100.0%	22.3%	10.4%	10.2%	2.5%	53.3%	0.2%	1.0%
Adjacent Town	100.0%	23.8%	2.2%	57.8%	2.5%	13.0%	0.6%	0.0%
Other Town	100.0%	80.4%	6.9%	3.2%	1.1%	7.9%	0.5%	0.0%
Year 2000 Total	100.0%	35.0%	6.8%	25.2%	2.2%	29.9%	0.4%	0.4%
Census Tract:	3523	Year: 1990						
Destination	Total	Drive Alone	Rideshare	Public Transit	Bike	Walk	Other Modes	Work at Home
Cambridge	100.0%	23.6%	9.5%	14.4%	5.7%	44.4%	0.0%	2.4%
Adjacent Town	100.0%	31.1%	2.5%	64.4%	1.9%	0.0%	0.0%	0.0%
Other Town	100.0%	72.6%	4.7%	20.2%	0.0%	2.5%	0.0%	0.0%
Year 1990 Total	100.0%	36.2%	6.7%	28.2%	3.5%	24.1%	0.0%	1.3%
Census Tract:	3523	Year: 2000						
Destination	Total	Drive Alone	Rideshare	Public Transit	Bike	Walk	Other Modes	Work at Home
Cambridge	100.0%	26.2%	12.2%	3.6%	3.6%	45.8%	1.7%	6.9%
Adjacent Town	100.0%	25.6%	2.2%	54.2%	3.9%	11.5%	2.7%	0.0%
Other Town	100.0%	79.7%	3.8%	4.5%	1.7%	7.9%	2.4%	0.0%
Year 2000 Total	100.0%	37.4%	6.8%	22.0%	3.3%	25.4%	2.2%	2.9%

Census Tract:		Year: 1990	Dideshare	Dodalia Tananak	D.11	14 7-11-	Other Medee	Manta di Hana
Destination	Total	Drive Alone	Rideshare	Public Transit	Bike	Walk	Other Modes	Work at Home
Cambridge	100.0%	24.5%	1.5%	20.2%	3.9%	49.8%	0.0%	0.0%
Adjacent Town	100.0%	24.7%	4.3%	62.4%	8.6%	0.0%	0.0%	0.0%
Other Town	100.0%	61.9%	6.3%	31.8%	0.0%	0.0%	0.0%	0.0%
Year 1990 Total	100.0%	34.1%	3.5%	34.5%	4.2%	23.8%	0.0%	0.0%
Census Tract:	3524	Year: 2000						
Destination	Total	Drive Alone	Rideshare	Public Transit	Bike	Walk	Other Modes	Work at Home
Cambridge	100.0%	21.2%	8.8%	14.6%	2.5%	43.0%	4.3%	5.6%
Adjacent Town	100.0%	16.9%	13.4%	58.7%	1.4%	5.7%	3.8%	0.0%
Other Town	100.0%	39.7%	8.6%	24.5%	2.0%	13.9%	11.3%	0.0%
Year 2000 Total	100.0%	22.5%	10.5%	33.0%	2.0%	24.2%	5.2%	2.6%
Census Tract:	3525	Year: 1990						
Destination	Total	Drive Alone	Rideshare	Public Transit	Bike	Walk	Other Modes	Work at Home
Cambridge	100.0%	33.9%	4.3%	15.1%	4.5%	37.3%	1.8%	3.1%
Adjacent Town	100.0%	37.6%	11.4%	44.8%	2.6%	1.3%	1.8%	0.0%
Other Town	100.0%	62.9%	0.0%	23.8%	8.6%	4.7%	0.0%	0.0%
Year 1990 Total	100.0%	40.5%	5.9%	26.5%	4.6%	19.4%	1.4%	1.5%
Census Tract:	3525	Year: 2000						
Destination	Total	Drive Alone	Rideshare	Public Transit	Bike	Walk	Other Modes	Work at Home
Cambridge	100.0%	18.9%	4.3%	19.8%	9.5%	32.7%	1.6%	13.2%
Adjacent Town	100.0%	24.3%	3.7%	56.6%	7.5%	6.0%	1.8%	0.0%
Other Town	100.0%	53.4%	2.8%	28.8%	5.1%	7.1%	2.8%	0.0%
Year 2000 Total	100.0%	28.0%	3.7%	37.2%	7.8%	16.4%	1.9%	5.0%
Census Tract:	3526	Year: 1990						
Destination	Total	Drive Alone	Rideshare	Public Transit	Bike	Walk	Other Modes	Work at Home
Cambridge	100.0%	27.9%	16.0%	13.3%	3.4%	39.3%	0.0%	0.0%
Adjacent Town	100.0%	50.3%	19.8%	23.1%	1.0%	5.7%	0.0%	0.0%
Other Town	100.0%	61.7%	21.8%	14.3%	0.0%	2.3%	0.0%	0.0%
Year 1990 Total	100.0%	42.8%	18.5%	16.9%	1.9%	19.9%	0.0%	0.0%
Census Tract:	3526	Year: 2000						
Destination	Total	Drive Alone	Rideshare	Public Transit	Bike	Walk	Other Modes	Work at Home
Cambridge	100.0%	31.5%	9.2%	12.4%	2.5%	40.3%	1.0%	3.2%
Adjacent Town	100.0%	42.6%	14.4%	30.7%	2.2%	8.7%	1.5%	0.0%
Other Town	100.0%	67.8%	9.3%	9.3%	1.6%	10.0%	1.9%	0.0%

Census Tract:	3527	Year: 1990						
Destination	Total	Drive Alone	Rideshare	Public Transit	Bike	Walk	Other Modes	Work at Home
Cambridge	100.0%	41.3%	13.1%	20.3%	1.6%	20.1%	1.4%	2.2%
Adjacent Town	100.0%	35.8%	10.2%	31.1%	1.4%	12.2%	9.3%	0.0%
Other Town	100.0%	76.7%	18.8%	4.5%	0.0%	0.0%	0.0%	0.0%
Year 1990 Total	100.0%	44.5%	12.9%	22.0%	1.3%	14.1%	4.2%	1.0%
Census Tract:	3527	Year: 2000						
Destination	Total	Drive Alone	Rideshare	Public Transit	Bike	Walk	Other Modes	Work at Home
Cambridge	100.0%	20.9%	7.8%	16.3%	5.6%	41.6%	2.2%	5.6%
Adjacent Town	100.0%	36.6%	10.0%	35.2%	5.3%	9.6%	3.3%	0.0%
Other Town	100.0%	53.6%	17.9%	18.8%	1.8%	5.4%	2.7%	0.0%
Year 2000 Total	100.0%	33.6%	10.7%	24.0%	4.7%	21.9%	2.7%	2.3%
Census Tract:	3528	Year: 1990						
Destination	Total	Drive Alone	Rideshare	Public Transit	Bike	Walk	Other Modes	Work at Home
Cambridge	100.0%	37.9%	14.8%	12.2%	1.4%	29.0%	0.0%	4.7%
Adjacent Town	100.0%	36.5%	23.8%	37.5%	0.0%	1.2%	0.0%	0.0%
Other Town	100.0%	55.3%	19.3%	19.3%	2.7%	3.4%	0.0%	0.0%
Year 1990 Total	100.0%	41.1%	18.7%	21.9%	1.2%	14.6%	0.0%	2.2%
Census Tract:	3528	Year: 2000						
Destination	Total	Drive Alone	Rideshare	Public Transit	Bike	Walk	Other Modes	Work at Home
Cambridge	100.0%	29.7%	13.3%	9.9%	5.5%	35.9%	0.0%	5.7%
Adjacent Town	100.0%	42.5%	3.4%	38.4%	6.2%	9.6%	0.0%	0.0%
Other Town	100.0%	61.4%	10.7%	10.7%	4.7%	12.5%	0.0%	0.0%
Year 2000 Total	100.0%	43.7%	9.7%	18.1%	5.4%	20.9%	0.0%	2.2%
Census Tract:	3529	Year: 1990						
Destination	Total	Drive Alone	Rideshare	Public Transit	Bike	Walk	Other Modes	Work at Home
Cambridge	100.0%	25.6%	1.8%	3.2%	5.5%	50.8%	0.0%	13.1%
Adjacent Town	100.0%	30.0%	10.3%	59.7%	0.0%	0.0%	0.0%	0.0%
Other Town	100.0%	74.8%	0.0%	18.3%	0.0%	7.0%	0.0%	0.0%
Year 1990 Total	100.0%	36.0%	4.3%	25.1%	2.7%	25.6%	0.0%	6.3%
Census Tract:	3529	Year: 2000						
Destination	Total	Drive Alone	Rideshare	Public Transit	Bike	Walk	Other Modes	Work at Home
Cambridge	100.0%	23.6%	5.7%	10.1%	7.9%	41.4%	1.1%	10.1%
Adjacent Town	100.0%	35.8%	2.1%	51.2%	4.5%	5.5%	1.0%	0.0%
Other Town	100.0%	81.5%	0.0%	6.5%	3.4%	7.1%	1.4%	0.0%
Year 2000 Total	100.0%	39.5%	3.3%	23.3%	5.8%	22.3%	1.2%	4.6%

Census Tract: Destination	3530 Total	Year: 1990 Drive Alone	Rideshare	Public Transit	Bike	Walk	Other Modes	Work at Home
Cambridge	100.0%	15.6%	9.3%	10.9%	7.3%	47.4%	0.0%	9.4%
Adjacent Town	100.0%	32.2%	7.1%	58.8%	0.6%	1.0%	0.0%	0.0%
Other Town	100.0%	62.5%	3.2%	25.8%	0.0%	8.6%	0.0%	0.0%
Year 1990 Total		31.1%	7.3%	33.7%	3.2%	20.9%	0.0%	3.8%
Census Tract: Destination	3530 Total	Year: 2000 Drive Alone	Rideshare	Public Transit	Bike	Walk	Other Modes	Work at Home
Cambridge	100.0%	15.7%	4.0%	32.3%	2.6%	37.1%	0.2%	8.1%
Adjacent Town	100.0%	27.8%	5.2%	60.5%	1.6%	4.9%	0.1%	0.0%
•								
Other Town	100.0%	61.9%	5.2%	25.1%	1.0%	6.5%	0.3%	0.0%
Year 2000 Total	100.0%	29.0%	4.7%	42.2%	1.9%	18.6%	0.2%	3.4%
Census Tract:		Year: 1990	5	.	5			W 1 (1)
Destination	Total	Drive Alone	Rideshare	Public Transit	Bike	Walk	Other Modes	Work at Home
Cambridge	100.0%	4.0%	1.9%	4.2%	4.8%	77.1%	0.5%	7.5%
Adjacent Town	100.0%	21.7%	9.9%	44.3%	2.1%	17.6%	3.7%	0.0%
Other Town	100.0%	72.5%	14.2%	7.3%	2.0%	4.0%	0.0%	0.0%
Year 1990 Total	100.0%	13.3%	4.5%	12.3%	4.0%	59.3%	1.1%	5.4%
Census Tract:	3531	Year: 2000						
Destination	Total	Drive Alone	Rideshare	Public Transit	Bike	Walk	Other Modes	Work at Home
Cambridge	100.0%	2.7%	0.3%	5.8%	5.1%	76.4%	2.2%	7.5%
Adjacent Town	100.0%	17.8%	3.4%	64.3%	2.9%	9.9%	1.8%	0.0%
Other Town	100.0%	40.5%	5.1%	19.2%	4.3%	25.2%	5.8%	0.0%
Year 2000 Total	100.0%	8.7%	1.2%	13.7%	4.8%	63.3%	2.5%	5.8%
Census Tract:	3532	Year: 1990						
Destination	Total	Drive Alone	Rideshare	Public Transit	Bike	Walk	Other Modes	Work at Home
Cambridge	100.0%	35.4%	14.6%	13.5%	6.0%	22.7%	4.3%	3.4%
Adjacent Town	100.0%	33.0%	5.5%	46.4%	6.8%	7.0%	1.5%	0.0%
Other Town	100.0%	66.9%	14.0%	14.8%	0.0%	3.1%	1.3%	0.0%
Year 1990 Total	100.0%	42.4%	10.9%	26.8%	4.8%	11.6%	2.4%	1.2%
Census Tract:	3532	Year: 2000						
Destination	Total	Drive Alone	Rideshare	Public Transit	Bike	Walk	Other Modes	Work at Home
Cambridge	100.0%	34.4%	4.1%	19.9%	5.3%	24.9%	0.3%	11.1%
Adjacent Town	100.0%	44.5%	1.9%	41.2%	5.6%	6.2%	0.6%	0.0%
Other Town	100.0%	75.7%	8.9%	10.3%	1.6%	3.0%	0.5%	0.0%
			4.5%	25.6%	4.5%	12.5%	0.4%	4.2%

Census Tract:	3533	Year: 1990						
Destination	Total	Drive Alone	Rideshare	Public Transit	Bike	Walk	Other Modes	Work at Home
Cambridge	100.0%	35.5%	12.4%	16.2%	5.3%	25.0%	1.0%	4.5%
Adjacent Town	100.0%	30.1%	10.2%	50.7%	6.0%	3.0%	0.0%	0.0%
Other Town	100.0%	61.7%	13.2%	19.3%	2.3%	0.0%	3.5%	0.0%
Year 1990 Total	100.0%	38.2%	11.6%	33.0%	5.0%	9.7%	1.0%	1.5%
Census Tract:	3533	Year: 2000						
Destination	Total	Drive Alone	Rideshare	Public Transit	Bike	Walk	Other Modes	Work at Home
Cambridge	100.0%	23.1%	4.0%	9.6%	8.7%	36.8%	0.0%	17.8%
Adjacent Town	100.0%	36.5%	3.1%	43.5%	8.5%	8.4%	0.0%	0.0%
Other Town	100.0%	82.5%	7.3%	4.6%	2.1%	3.5%	0.0%	0.0%
Year 2000 Total	100.0%	42.7%	4.5%	21.1%	7.0%	18.0%	0.0%	6.7%
Census Tract:	3534	Year: 1990						
Destination	Total	Drive Alone	Rideshare	Public Transit	Bike	Walk	Other Modes	Work at Home
Cambridge	100.0%	40.2%	3.9%	18.3%	2.3%	35.3%	0.0%	0.0%
Adjacent Town	100.0%	24.4%	6.0%	53.8%	8.2%	7.2%	0.4%	0.0%
Other Town	100.0%	57.0%	21.5%	6.3%	4.5%	2.7%	8.1%	0.0%
Year 1990 Total	100.0%	37.0%	7.9%	30.2%	5.1%	18.2%	1.6%	0.0%
Census Tract:	3534	Year: 2000						
Destination	Total	Drive Alone	Rideshare	Public Transit	Bike	Walk	Other Modes	Work at Home
Cambridge	100.0%	32.2%	4.1%	26.5%	5.9%	18.3%	2.2%	10.9%
Adjacent Town	100.0%	42.5%	6.4%	43.6%	3.2%	2.4%	1.9%	0.0%
Other Town	100.0%	80.8%	3.4%	5.5%	2.7%	3.8%	3.8%	0.0%
Year 2000 Total	100.0%	47.7%	4.8%	28.1%	4.1%	8.7%	2.5%	4.1%
Census Tract:	3535	Year: 1990						
Destination	Total	Drive Alone	Rideshare	Public Transit	Bike	Walk	Other Modes	Work at Home
Cambridge	100.0%	21.2%	7.0%	19.2%	4.4%	44.6%	0.8%	2.8%
Adjacent Town	100.0%	25.2%	8.9%	55.6%	1.2%	9.3%	0.0%	0.0%
Other Town	100.0%	72.5%	8.8%	15.8%	2.9%	0.0%	0.0%	0.0%
Year 1990 Total	100.0%	31.6%	8.0%	31.8%	3.0%	24.0%	0.4%	1.3%
Census Tract:	3535	Year: 2000						
Destination	Total	Drive Alone	Rideshare	Public Transit	Bike	Walk	Other Modes	Work at Home
Cambridge	100.0%	20.0%	8.3%	13.6%	7.2%	36.8%	1.7%	12.4%
Adjacent Town	100.0%	26.7%	1.5%	65.0%	2.8%	3.3%	0.8%	0.0%
Other Town	100.0%	69.0%	2.1%	19.2%	2.6%	5.2%	1.8%	0.0%
Year 2000 Total	100.0%	35.4%	3.9%	36.4%	4.2%	14.7%	1.4%	4.1%

Census Tract: Destination		Year: 1990 Drive Alone	Rideshare	Public Transit	Bike	Walk	Other Modes	Work at Home
	Total 100.0%	20.8%	6.4%	10.3%	2.8%	52.2%	0.0%	7.5%
Cambridge								
Adjacent Town	100.0%	33.6%	10.4%	49.7%	4.9%	1.4%	0.0%	0.0%
Other Town	100.0%	60.3%	10.1%	11.5%	0.0%	15.5%	2.7%	0.0%
Year 1990 Total	100.0%	30.6%	8.1%	21.1%	2.9%	32.6%	0.4%	4.3%
Census Tract:		Year: 2000						
Destination	Total	Drive Alone		Public Transit	Bike	Walk	Other Modes	Work at Home
Cambridge	100.0%	15.5%	2.8%	7.3%	1.6%	60.2%	1.2%	11.4%
Adjacent Town	100.0%	31.0%	2.7%	57.5%	0.8%	7.1%	0.9%	0.0%
Other Town	100.0%	75.9%	4.2%	10.0%	0.5%	8.1%	1.4%	0.0%
Year 2000 Total	100.0%	30.3%	3.0%	21.0%	1.2%	37.0%	1.2%	6.4%
Census Tract:	3537	Year: 1990						
Destination	Total	Drive Alone	Rideshare	Public Transit	Bike	Walk	Other Modes	Work at Home
Cambridge	100.0%	7.8%	3.7%	7.0%	1.1%	72.7%	0.4%	7.3%
Adjacent Town	100.0%	29.1%	5.4%	56.5%	1.5%	7.8%	0.0%	0.0%
Other Town	100.0%	67.2%	14.5%	11.3%	0.0%	4.4%	2.5%	0.0%
Year 1990 Total	100.0%	21.7%	5.7%	20.9%	1.1%	45.9%	0.6%	4.3%
Census Tract:	3537	Year: 2000						
Destination	Total	Drive Alone	Rideshare	Public Transit	Bike	Walk	Other Modes	Work at Home
Cambridge	100.0%	10.4%	1.3%	6.3%	3.7%	65.6%	0.4%	12.3%
Adjacent Town	100.0%	24.9%	1.6%	62.6%	2.0%	8.6%	0.3%	0.0%
Other Town	100.0%	63.2%	11.7%	12.8%	1.6%	10.3%	0.4%	0.0%
Year 2000 Total	100.0%	23.3%	3.2%	22.3%	2.9%	41.0%	0.4%	6.9%
Census Tract:	3538	Year: 1990						
Destination	Total	Drive Alone	Rideshare	Public Transit	Bike	Walk	Other Modes	Work at Home
Cambridge	100.0%	18.8%	3.9%	14.0%	7.8%	45.7%	2.0%	7.8%
Adjacent Town	100.0%	37.5%	4.4%	45.5%	2.9%	9.4%	0.5%	0.0%
Other Town	100.0%	84.8%	0.0%	12.2%	0.0%	3.0%	0.0%	0.0%
Year 1990 Total	100.0%	34.5%	3.6%	26.8%	4.8%	25.5%	1.1%	3.6%
Census Tract:	3538	Year: 2000						
Destination	Total	Drive Alone	Rideshare	Public Transit	Bike	Walk	Other Modes	Work at Home
Cambridge	100.0%	17.2%	2.7%	14.7%	9.6%	41.8%	1.3%	12.9%
Adjacent Town	100.0%	23.4%	5.5%	63.1%	3.5%	3.6%	0.7%	0.0%
Other Town	100.0%	70.7%	5.7%	15.3%	2.6%	4.6%	1.1%	0.0%

Census Tract: Destination		Year: 1990 Drive Alone	Rideshare	Public Transit	Bike	Walk	Other Modes	Work at Home
	Total	3.7%	3.1%	4.1%	3.6%	81.2%	0.2%	4.1%
Cambridge	100.0%							
Adjacent Town	100.0%	28.8%	8.5%	46.2%	2.4%	14.4%	0.0%	0.0%
Other Town	100.0%	48.7%	3.5%	31.7%	2.2%	10.9%	3.0%	0.0%
Year 1990 Total	100.0%	12.4%	4.2%	14.5%	3.3%	62.3%	0.4%	3.0%
Census Tract:		Year: 2000						
Destination	Total	Drive Alone		Public Transit	Bike	Walk	Other Modes	Work at Home
Cambridge	100.0%	2.3%	1.0%	4.9%	5.6%	78.0%	1.4%	6.8%
Adjacent Town	100.0%	16.4%	4.0%	57.3%	4.9%	15.6%	1.8%	0.0%
Other Town	100.0%	44.5%	10.2%	15.7%	3.9%	22.4%	3.1%	0.0%
Year 2000 Total	100.0%	8.7%	2.4%	15.3%	5.4%	61.8%	1.6%	5.0%
Census Tract:	3540	Year: 1990						
Destination	Total	Drive Alone	Rideshare	Public Transit	Bike	Walk	Other Modes	Work at Home
Cambridge	100.0%	17.8%	3.1%	7.5%	3.4%	60.9%	0.0%	7.3%
Adjacent Town	100.0%	34.8%	6.8%	48.6%	1.1%	7.3%	1.3%	0.0%
Other Town	100.0%	80.8%	4.0%	9.0%	1.7%	4.5%	0.0%	0.0%
Year 1990 Total	100.0%	36.1%	4.4%	19.7%	2.4%	33.4%	0.4%	3.6%
Census Tract:	3540	Year: 2000						
Destination	Total	Drive Alone	Rideshare	Public Transit	Bike	Walk	Other Modes	Work at Home
Cambridge	100.0%	9.8%	3.7%	12.9%	5.9%	50.1%	2.4%	15.3%
Adjacent Town	100.0%	39.0%	1.4%	47.4%	3.4%	6.8%	2.2%	0.0%
Other Town	100.0%	73.7%	2.8%	15.2%	1.4%	5.0%	1.9%	0.0%
Year 2000 Total	100.0%	26.7%	2.9%	22.9%	4.6%	31.8%	2.3%	8.9%
Census Tract:	3541	Year: 1990						
Destination	Total	Drive Alone	Rideshare	Public Transit	Bike	Walk	Other Modes	Work at Home
Cambridge	100.0%	20.9%	4.3%	3.5%	2.1%	50.9%	1.6%	16.6%
Adjacent Town	100.0%	50.2%	1.0%	37.5%	2.8%	7.5%	1.2%	0.0%
Other Town	100.0%	66.5%	1.7%	16.3%	2.0%	8.9%	4.6%	0.0%
Year 1990 Total	100.0%	38.9%	2.7%	16.9%	2.3%	29.1%	2.0%	8.2%
Census Tract:	3541	Year: 2000						
Destination	Total	Drive Alone	Rideshare	Public Transit	Bike	Walk	Other Modes	Work at Home
Cambridge	100.0%	11.0%	0.0%	15.3%	2.1%	47.6%	1.6%	22.2%
Adjacent Town	100.0%	48.9%	9.4%	36.3%	0.8%	3.8%	0.9%	0.0%
Other Town	100.0%	79.7%	1.6%	7.6%	0.8%	7.9%	2.4%	0.0%

Census Tract:		Year: 1990						
Destination	Total	Drive Alone	Rideshare	Public Transit	Bike	Walk	Other Modes	Work at Home
Cambridge	100.0%	40.2%	5.9%	7.0%	5.7%	15.8%	1.1%	24.2%
Adjacent Town	100.0%	47.6%	8.0%	36.1%	4.7%	2.0%	1.2%	0.0%
Other Town	100.0%	79.0%	1.7%	11.3%	2.1%	5.8%	0.0%	0.0%
Year 1990 Total	100.0%	48.6%	5.9%	16.0%	4.9%	10.3%	0.9%	13.4%
Census Tract:	3542	Year: 2000						
Destination	Total	Drive Alone	Rideshare	Public Transit	Bike	Walk	Other Modes	Work at Home
Cambridge	100.0%	39.0%	5.8%	8.0%	2.6%	14.5%	0.3%	29.9%
Adjacent Town	100.0%	54.2%	4.6%	30.2%	4.3%	6.0%	0.6%	0.0%
Other Town	100.0%	82.1%	6.4%	1.9%	2.7%	6.1%	0.8%	0.0%
Year 2000 Total	100.0%	54.0%	5.5%	15.0%	3.2%	9.5%	0.5%	12.2%
Census Tract:	3543	Year: 1990						
Destination	Total	Drive Alone	Rideshare	Public Transit	Bike	Walk	Other Modes	Work at Home
Cambridge	100.0%	61.0%	5.6%	15.2%	0.7%	9.5%	0.0%	8.1%
Adjacent Town	100.0%	59.1%	9.4%	20.6%	2.8%	6.2%	1.4%	0.0%
Other Town	100.0%	84.7%	7.1%	4.9%	0.0%	0.0%	3.3%	0.0%
Year 1990 Total	100.0%	65.6%	7.2%	14.8%	1.3%	6.3%	1.2%	3.5%
Census Tract:	3543	Year: 2000						
Destination	Total	Drive Alone	Rideshare	Public Transit	Bike	Walk	Other Modes	Work at Home
Cambridge	100.0%	42.6%	13.8%	13.0%	2.1%	9.4%	0.0%	19.1%
Adjacent Town	100.0%	51.2%	8.6%	34.2%	2.9%	3.1%	0.0%	0.0%
Other Town	100.0%	75.5%	13.1%	10.4%	0.3%	0.7%	0.0%	0.0%
Year 2000 Total	100.0%	56.5%	12.1%	18.2%	1.7%	4.6%	0.0%	7.0%
Census Tract:	3544	Year: 1990						
Destination	Total	Drive Alone	Rideshare	Public Transit	Bike	Walk	Other Modes	Work at Home
Cambridge	100.0%	42.7%	17.4%	7.2%	3.1%	12.4%	0.0%	17.2%
Adjacent Town	100.0%	58.4%	2.6%	38.2%	0.0%	1.1%	0.0%	0.0%
Other Town	100.0%	77.0%	2.9%	6.7%	0.0%	9.6%	3.8%	0.0%
Year 1990 Total	100.0%	55.2%	9.3%	17.8%	1.4%	7.9%	0.8%	7.8%
Census Tract:	3544	Year: 2000						
Destination	Total	Drive Alone	Rideshare	Public Transit	Bike	Walk	Other Modes	Work at Home
Cambridge	100.0%	36.9%	9.1%	19.8%	2.7%	14.6%	0.0%	16.9%
Adjacent Town	100.0%	55.2%	4.7%	40.1%	0.0%	0.0%	0.0%	0.0%
Other Town	100.0%	75.9%	3.8%	13.0%	2.2%	5.1%	0.0%	0.0%
Year 2000 Total	100.0%	53.2%	6.4%	23.1%	1.9%	8.0%	0.0%	7.5%

Census Tract:	3545	Year: 1990						
Destination	Total	Drive Alone	Rideshare	Public Transit	Bike	Walk	Other Modes	Work at Home
Cambridge	100.0%	31.7%	7.0%	13.0%	6.4%	30.0%	0.0%	11.8%
Adjacent Town	100.0%	40.1%	7.3%	46.9%	1.4%	2.7%	1.2%	0.0%
Other Town	100.0%	77.4%	6.2%	9.7%	0.0%	6.7%	0.0%	0.0%
Year 1990 Total	100.0%	41.3%	7.0%	26.3%	3.5%	15.8%	0.5%	5.4%
Census Tract:	3545	Year: 2000						
Destination	Total	Drive Alone	Rideshare	Public Transit	Bike	Walk	Other Modes	Work at Home
Cambridge	100.0%	26.1%	3.4%	9.2%	7.5%	36.6%	0.8%	16.4%
Adjacent Town	100.0%	38.5%	6.0%	39.6%	7.0%	7.8%	1.1%	0.0%
Other Town	100.0%	77.0%	6.5%	10.8%	1.6%	3.5%	0.5%	0.0%
Year 2000 Total	100.0%	42.7%	5.1%	21.3%	5.9%	17.8%	0.9%	6.3%
Census Tract:	3546	Year: 1990						
Destination	Total	Drive Alone	Rideshare	Public Transit	Bike	Walk	Other Modes	Work at Home
Cambridge	100.0%	39.8%	8.9%	24.3%	4.0%	16.6%	1.3%	5.1%
Adjacent Town	100.0%	53.9%	13.3%	28.3%	0.7%	2.2%	1.2%	0.0%
Other Town	100.0%	84.6%	8.8%	4.2%	0.0%	0.0%	2.4%	0.0%
Year 1990 Total	100.0%	57.8%	10.5%	20.0%	1.7%	6.6%	1.6%	1.7%
Census Tract:	3546	Year: 2000						
Destination	Total	Drive Alone	Rideshare	Public Transit	Bike	Walk	Other Modes	Work at Home
Cambridge	100.0%	33.6%	6.9%	18.0%	7.1%	21.7%	0.9%	11.8%
Adjacent Town	100.0%	42.8%	15.0%	38.2%	2.1%	1.5%	0.4%	0.0%
Other Town	100.0%	75.5%	11.4%	8.4%	1.7%	2.2%	0.8%	0.0%
Year 2000 Total	100.0%	48.7%	11.0%	22.5%	3.8%	9.0%	0.7%	4.3%
Census Tract:	3547	Year: 1990						
Destination	Total	Drive Alone	Rideshare	Public Transit	Bike	Walk	Other Modes	Work at Home
Cambridge	100.0%	39.8%	10.0%	30.8%	1.9%	10.6%	0.0%	6.9%
Adjacent Town	100.0%	36.7%	12.2%	47.7%	1.1%	1.3%	1.1%	0.0%
Other Town	100.0%	75.7%	2.6%	13.8%	3.9%	2.0%	2.0%	0.0%
Year 1990 Total	100.0%	46.6%	9.2%	33.6%	2.1%	5.0%	0.9%	2.7%
Census Tract:	3547	Year: 2000						
Destination	Total	Drive Alone	Rideshare	Public Transit	Bike	Walk	Other Modes	Work at Home
Cambridge	100.0%	25.5%	7.4%	27.8%	3.6%	15.7%	1.0%	18.9%
Adjacent Town	100.0%	24.9%	7.5%	58.4%	3.8%	3.8%	1.6%	0.0%
Other Town	100.0%	74.1%	6.5%	9.5%	2.7%	4.7%	2.5%	0.0%
Year 2000 Total	100.0%	37.8%	7.2%	33.9%	3.5%	8.7%	1.6%	7.4%

Census Tract:		Year: 1990						
Destination	Total	Drive Alone	Rideshare	Public Transit	Bike	Walk	Other Modes	Work at Home
Cambridge	100.0%	38.0%	8.2%	27.2%	6.2%	10.4%	3.7%	6.2%
Adjacent Town	100.0%	45.7%	4.1%	50.4%	0.0%	0.0%	0.0%	0.0%
Other Town	100.0%	83.1%	2.9%	11.2%	0.0%	2.9%	0.0%	0.0%
Year 1990 Total	100.0%	49.5%	5.6%	33.1%	2.7%	5.0%	1.6%	2.7%
Census Tract:	3548	Year: 2000						
Destination	Total	Drive Alone	Rideshare	Public Transit	Bike	Walk	Other Modes	Work at Home
Cambridge	100.0%	37.3%	2.4%	30.9%	5.4%	11.6%	0.2%	12.0%
Adjacent Town	100.0%	34.7%	2.8%	57.7%	3.0%	1.5%	0.2%	0.0%
Other Town	100.0%	72.1%	3.5%	14.7%	4.8%	4.2%	0.6%	0.0%
Year 2000 Total	100.0%	44.9%	2.8%	36.7%	4.4%	6.1%	0.3%	4.7%
Census Tract:	3549	Year: 1990						
Destination	Total	Drive Alone	Rideshare	Public Transit	Bike	Walk	Other Modes	Work at Home
Cambridge	100.0%	42.8%	12.4%	21.0%	1.8%	17.2%	1.0%	3.8%
Adjacent Town	100.0%	48.3%	9.8%	39.9%	0.7%	1.2%	0.0%	0.0%
Other Town	100.0%	70.7%	3.4%	23.5%	0.0%	1.6%	0.8%	0.0%
Year 1990 Total	100.0%	52.8%	8.9%	27.3%	0.9%	7.9%	0.6%	1.5%
Census Tract:	3549	Year: 2000						
Destination	Total	Drive Alone	Rideshare	Public Transit	Bike	Walk	Other Modes	Work at Home
Cambridge	100.0%	27.6%	8.3%	36.8%	3.7%	17.7%	0.9%	5.0%
Adjacent Town	100.0%	40.4%	3.6%	53.2%	1.2%	1.3%	0.4%	0.0%
Other Town	100.0%	62.3%	15.1%	12.6%	2.7%	5.3%	2.0%	0.0%
Year 2000 Total	100.0%	42.4%	8.3%	36.8%	2.4%	7.6%	1.0%	1.6%
Census Tract:	3550	Year: 1990						
Destination	Total	Drive Alone	Rideshare	Public Transit	Bike	Walk	Other Modes	Work at Home
Cambridge	100.0%	39.8%	12.5%	39.4%	0.0%	7.4%	0.9%	0.0%
Adjacent Town	100.0%	41.5%	11.5%	39.8%	1.8%	5.0%	0.0%	0.0%
Other Town	100.0%	92.2%	6.1%	1.7%	0.0%	0.0%	0.0%	0.0%
Year 1990 Total	100.0%	53.0%	10.6%	30.4%	0.6%	4.8%	0.4%	0.0%
Census Tract:	3550	Year: 2000						
Destination	Total	Drive Alone	Rideshare	Public Transit	Bike	Walk	Other Modes	Work at Home
Cambridge	100.0%	39.9%	8.4%	25.6%	2.0%	11.7%	0.2%	12.3%
Adjacent Town	100.0%	36.9%	8.5%	51.1%	1.5%	1.9%	0.2%	0.0%
Other Town	100.0%	81.2%	0.0%	12.1%	1.9%	4.3%	0.5%	0.0%
Year 2000 Total	100.0%	51.4%	5.9%	30.2%	1.8%	6.1%	0.3%	4.3%

Citywide Figu	res							
Year: 1990								
Destination	Total	Drive Alone	Rideshare	Public Transit	Bike	Walk	Other Modes	Work at Home
Cambridge	100.0%	24.8%	6.6%	12.3%	4.0%	44.5%	0.7%	7.1%
Adjacent Town	100.0%	37.5%	8.7%	45.0%	2.5%	5.3%	0.9%	0.0%
Other Town	100.0%	72.2%	7.7%	13.7%	1.1%	4.0%	1.3%	0.0%
All Destinations	100.0%	37.7%	7.5%	23.4%	2.9%	24.2%	0.9%	3.4%
Year: 2000								
Destination	Total	Drive Alone	Rideshare	Public Transit	Bike	Walk	Other Modes	Work at Home
Cambridge	100.0%	19.0%	4.6%	13.3%	5.4%	45.2%	1.1%	11.4%
Adjacent Town	100.0%	34.5%	5.2%	50.0%	3.2%	6.1%	1.0%	0.0%
Other Town	100.0%	72.2%	6.5%	12.1%	1.8%	6.1%	1.2%	0.0%
All Destinations	100.0%	35.3%	5.2%	24.9%	3.9%	24.3%	1.1%	5.3%

1990 Data Source: All 1990 census figures derive from data provided by the Central Transportation Planning Staff.

2000 Data Source: All Census 2000 figures are from Census Transportation Planning Package (CTPP) 2000 Part 3, which cross tabulates place of work by place of residence. All census tract level figures are from State-County-Tract summary level 140. The citywide figures are from State-County-County Subdivision summary level 060.

Destination Categories: Cambridge includes all locations within Cambridge regardless of the point of origin. Adjacent Towns include Arlington, Belmont, Boston, Brookline, Somerville and Watertown. Other Towns include all other locations, including those in other states and countries.

2000 Data Suppression and Effect on Mode Split: Compilation methods for Census 2000 Journey to Work data complicate assignment of commuters to the modes "biking", "walking", and "other means" (i. e., motorcycle, taxicab, miscellaneous other modes). In addition, the Census Bureau suppressed a substantial amount of data altogether, impeding the effort to apportion commuters between all modes. While the figures found in this table derive from Census Transportation Planning Package 2000 Part 3, various techniques apportion the suppressed data and assign commuters to the "biking", "walking", and "other means" modes. To resolve some of the statistical uncertainty introduced by these necessary steps, we provide mode split figures in percentage form only. Note that small differences exist between the figures found here and both the citywide mode split for all commuters found in Census 2000 Summary File 3 and the citywide and census tract mode splits found in the CTPP 2000 Part 1 tabulation.

Census Question: The 2000 decennial census derives mode data from the question "How did this person usually get to work last week? If this person used more than one method of transportation during the trip mark the box for the one used for most of the distance." The wording of the question on place of work was substantially the same in Census 2000 and the 1990 census. Responses should account for the majority of distance traveled, rather than time taken. Mistaken answers based on time rather than distance might help account for the seemingly large proportion of commuters from Cambridge who report walking to work in distant towns. Another source for commuters who reside in Cambridge yet walk to work in distant towns comprises Cambridge residents visiting hotels or another person's private residence during Census week. Whatever the source for these long distance walkers, similarly high figures were reported by both the 1990 and 2000 U. S. Census.

		-						
Census Tract:		Year: 1990						
Place of Origin	Total	Drive Alone	Rideshare	Public Transit	Bike	Walk	Other Modes	Work at Home
Cambridge	100.0%	48.7%	10.9%	21.8%	2.2%	15.7%	0.3%	0.5%
Adjacent Town	100.0%	49.3%	8.2%	37.8%	0.7%	3.9%	0.0%	0.0%
Other Town	100.0%	71.4%	13.1%	14.9%	0.1%	0.2%	0.2%	0.0%
Year 1990 Total	100.0%	59.8%	11.0%	24.2%	0.6%	4.0%	0.2%	0.1%
Census Tract:	3521	Year: 2000						
Place of Origin	Total	Drive Alone	Rideshare	Public Transit	Bike	Walk	Other Modes	Work at Home
Cambridge	100.0%	27.5%	6.6%	21.8%	3.7%	33.6%	2.3%	4.7%
Adjacent Town	100.0%	39.1%	12.0%	41.5%	1.8%	4.4%	1.2%	0.0%
Other Town	100.0%	67.0%	11.4%	19.8%	0.2%	0.5%	1.1%	0.0%
Year 2000 Total	100.0%	52.1%	11.1%	28.0%	1.2%	5.7%	1.3%	0.5%
Census Tract:	3522	Year: 1990						
Place of Origin	Total	Drive Alone	Rideshare	Public Transit	Bike	Walk	Other Modes	Work at Home
Cambridge	100.0%	33.7%	5.6%	0.0%	0.0%	40.4%	0.0%	20.2%
Adjacent Town	100.0%	74.1%	15.3%	10.6%	0.0%	0.0%	0.0%	0.0%
Other Town	100.0%	82.5%	17.5%	0.0%	0.0%	0.0%	0.0%	0.0%
Year 1990 Total	100.0%	63.8%	12.9%	3.3%	0.0%	13.3%	0.0%	6.6%
Census Tract:	3522	Year: 2000						
Place of Origin	Total	Drive Alone	Rideshare	Public Transit	Bike	Walk	Other Modes	Work at Home
Cambridge	100.0%	32.5%	9.6%	7.5%	4.8%	43.0%	0.9%	1.8%
Adjacent Town	100.0%	56.3%	13.0%	7.5%	5.9%	14.6%	2.8%	0.0%
Other Town	100.0%	65.7%	21.7%	4.9%	1.0%	3.1%	3.5%	0.0%
Year 2000 Total	100.0%	52.7%	15.2%	6.5%	3.8%	18.8%	2.5%	0.5%
Census Tract:	3523	Year: 1990						
Place of Origin	Total	Drive Alone	Rideshare	Public Transit	Bike	Walk	Other Modes	Work at Home
Cambridge	100.0%	42.6%	14.5%	21.8%	3.2%	15.6%	0.9%	1.4%
Adjacent Town	100.0%	46.1%	11.6%	35.6%	1.4%	2.6%	2.6%	0.0%
Other Town	100.0%	69.2%	15.0%	14.5%	0.3%	0.0%	1.1%	0.0%
Year 1990 Total	100.0%	56.2%	13.7%	23.5%	1.2%	3.6%	1.6%	0.2%
Census Tract:	3523	Year: 2000						
	Total	Drive Alone	Rideshare	Public Transit	Bike	Walk	Other Modes	Work at Home
Place of Origin						00.00/		7 70/
Place of Origin Cambridge	100.0%	20.5%	5.2%	32.6%	3.8%	29.9%	0.4%	7.7%
_		20.5% 41.9%	5.2% 11.3%	32.6% 38.0%	3.8% 2.8%	29.9% 5.6%	0.4%	0.0%
Cambridge	100.0%							

Census Tract:	3524	Year: 1990						
Place of Origin	Total	Drive Alone	Rideshare	Public Transit	Bike	Walk	Other Modes	Work at Home
Cambridge	100.0%	45.1%	8.2%	13.4%	4.4%	28.0%	0.8%	0.0%
Adjacent Town	100.0%	49.0%	10.3%	34.6%	2.1%	3.8%	0.2%	0.0%
Other Town	100.0%	72.3%	12.4%	14.4%	0.1%	0.5%	0.3%	0.0%
Year 1990 Total	100.0%	62.0%	11.2%	20.4%	1.3%	4.8%	0.3%	0.0%
Census Tract:	3524	Year: 2000						
Place of Origin	Total	Drive Alone	Rideshare	Public Transit	Bike	Walk	Other Modes	Work at Home
Cambridge	100.0%	23.9%	6.6%	19.9%	6.5%	40.0%	1.4%	1.6%
Adjacent Town	100.0%	41.1%	5.2%	45.1%	3.1%	4.8%	0.7%	0.0%
Other Town	100.0%	68.2%	10.4%	19.2%	0.4%	0.8%	1.0%	0.0%
Year 2000 Total	100.0%	55.1%	8.4%	26.7%	1.9%	6.7%	1.0%	0.2%
Census Tract:	3525	Year: 1990						
Place of Origin	Total	Drive Alone	Rideshare	Public Transit	Bike	Walk	Other Modes	Work at Home
Cambridge	100.0%	14.8%	2.1%	0.0%	4.7%	64.4%	5.1%	8.9%
Adjacent Town	100.0%	79.6%	13.3%	7.1%	0.0%	0.0%	0.0%	0.0%
Other Town	100.0%	78.9%	10.2%	5.5%	5.5%	0.0%	0.0%	0.0%
Year 1990 Total	100.0%	46.3%	6.7%	3.0%	3.9%	32.9%	2.6%	4.5%
Census Tract:	3525	Year: 2000						
Place of Origin	Total	Drive Alone	Rideshare	Public Transit	Bike	Walk	Other Modes	Work at Home
Cambridge	100.0%	14.4%	4.0%	3.5%	0.0%	33.7%	0.0%	44.6%
Adjacent Town	100.0%	30.0%	6.0%	59.0%	0.0%	5.0%	0.0%	0.0%
Other Town	100.0%	62.0%	4.7%	12.0%	0.0%	14.7%	6.7%	0.0%
Year 2000 Total	100.0%	33.6%	4.6%	18.6%	0.0%	21.0%	2.2%	19.9%
Census Tract:	3526	Year: 1990						
Place of Origin	Total	Drive Alone	Rideshare	Public Transit	Bike	Walk	Other Modes	Work at Home
Cambridge	100.0%	14.2%	19.6%	3.1%	0.0%	63.1%	0.0%	0.0%
Adjacent Town	100.0%	65.6%	7.4%	9.8%	0.0%	17.2%	0.0%	0.0%
Other Town	100.0%	86.3%	5.5%	3.7%	0.0%	4.6%	0.0%	0.0%
Year 1990 Total	100.0%	54.0%	11.2%	5.1%	0.0%	29.7%	0.0%	0.0%
Census Tract:	3526	Year: 2000						
Place of Origin	Total	Drive Alone	Rideshare	Public Transit	Bike	Walk	Other Modes	Work at Home
Cambridge	100.0%	31.1%	22.7%	3.4%	0.0%	26.1%	0.0%	16.8%
Adjacent Town	100.0%	60.9%	18.8%	20.3%	0.0%	0.0%	0.0%	0.0%
Other Town	100.0%	82.6%	0.0%	14.6%	0.0%	2.8%	0.0%	0.0%
Year 2000 Total	100.0%	59.8%	13.1%	13.1%	0.0%	8.8%	0.0%	5.1%

								
Census Tract:	3527	Year: 1990						
Place of Origin	Total	Drive Alone	Rideshare	Public Transit	Bike	Walk	Other Modes	Work at Home
Cambridge	100.0%	30.8%	10.1%	4.2%	9.1%	37.1%	4.5%	4.2%
Adjacent Town	100.0%	61.9%	7.6%	20.3%	4.8%	5.4%	0.0%	0.0%
Other Town	100.0%	69.2%	14.6%	16.3%	0.0%	0.0%	0.0%	0.0%
Year 1990 Total	100.0%	53.4%	10.5%	13.7%	4.9%	14.6%	1.5%	1.4%
Census Tract:	3527	Year: 2000						
Place of Origin	Total	Drive Alone	Rideshare	Public Transit	Bike	Walk	Other Modes	Work at Home
Cambridge	100.0%	39.1%	0.0%	2.3%	4.6%	39.7%	0.0%	14.4%
Adjacent Town	100.0%	62.2%	8.0%	18.3%	3.2%	7.1%	1.2%	0.0%
Other Town	100.0%	79.9%	13.7%	6.4%	0.0%	0.0%	0.0%	0.0%
Year 2000 Total	100.0%	66.4%	9.2%	9.8%	2.0%	9.6%	0.4%	2.6%
Census Tract:	3528	Year: 1990						
Place of Origin	Total	Drive Alone	Rideshare	Public Transit	Bike	Walk	Other Modes	Work at Home
Cambridge	100.0%	29.8%	2.9%	0.0%	0.0%	56.2%	0.0%	11.2%
Adjacent Town	100.0%	62.3%	7.8%	29.9%	0.0%	0.0%	0.0%	0.0%
Other Town	100.0%	75.3%	8.6%	16.0%	0.0%	0.0%	0.0%	0.0%
Year 1990 Total	100.0%	45.3%	5.0%	9.0%	0.0%	34.0%	0.0%	6.8%
Census Tract:	3528	Year: 2000						
Place of Origin	Total	Drive Alone	Rideshare	Public Transit	Bike	Walk	Other Modes	Work at Home
Cambridge	100.0%	21.4%	6.6%	3.6%	0.0%	48.0%	2.6%	17.9%
Adjacent Town	100.0%	64.0%	11.0%	12.5%	0.0%	8.8%	3.7%	0.0%
Other Town	100.0%	75.2%	16.8%	8.0%	0.0%	0.0%	0.0%	0.0%
Year 2000 Total	100.0%	60.5%	13.4%	7.7%	0.0%	12.9%	1.2%	4.3%
Census Tract:	3529	Year: 1990						
Place of Origin	Total	Drive Alone	Rideshare	Public Transit	Bike	Walk	Other Modes	Work at Home
Cambridge	100.0%	17.0%	7.2%	17.4%	0.0%	32.1%	2.7%	23.5%
Adjacent Town	100.0%	66.0%	7.5%	18.9%	2.7%	5.0%	0.0%	0.0%
Other Town	100.0%	80.4%	12.1%	7.5%	0.0%	0.0%	0.0%	0.0%
Year 1990 Total	100.0%	56.7%	9.0%	14.6%	1.0%	11.2%	0.8%	6.8%
Census Tract:	3529	Year: 2000						
Place of Origin	Total	Drive Alone	Rideshare	Public Transit	Bike	Walk	Other Modes	Work at Home
Cambridge	100.0%	36.7%	4.6%	12.3%	4.6%	25.6%	0.4%	15.9%
	400.00/	59.1%	17.2%	15.4%	3.1%	4.8%	0.4%	0.0%
Adjacent Town	100.0%	00.170						
Adjacent Town Other Town	100.0%	81.9%	8.2%	9.4%	0.1%	0.2%	0.1%	0.0%

		-						
Census Tract:		Year: 1990						
Place of Origin	Total	Drive Alone	Rideshare	Public Transit	Bike	Walk	Other Modes	Work at Home
Cambridge	100.0%	24.0%	4.9%	8.9%	4.1%	49.3%	1.4%	7.5%
Adjacent Town	100.0%	44.3%	9.6%	39.5%	3.2%	2.3%	1.1%	0.0%
Other Town	100.0%	67.3%	11.8%	19.5%	0.0%	0.9%	0.5%	0.0%
Year 1990 Total	100.0%	46.3%	9.0%	23.9%	2.4%	15.3%	1.0%	2.1%
Census Tract:	3530	Year: 2000						
Place of Origin	Total	Drive Alone	Rideshare	Public Transit	Bike	Walk	Other Modes	Work at Home
Cambridge	100.0%	24.6%	7.8%	15.9%	4.2%	39.5%	1.3%	6.7%
Adjacent Town	100.0%	47.8%	4.6%	38.9%	2.4%	5.5%	0.7%	0.0%
Other Town	100.0%	71.9%	9.2%	16.5%	0.4%	0.9%	1.2%	0.0%
Year 2000 Total	100.0%	52.9%	7.4%	23.4%	1.9%	11.6%	1.1%	1.6%
Census Tract:	3531	Year: 1990						
Place of Origin	Total	Drive Alone	Rideshare	Public Transit	Bike	Walk	Other Modes	Work at Home
Cambridge	100.0%	21.3%	6.9%	11.7%	6.1%	49.8%	0.2%	3.9%
Adjacent Town	100.0%	39.7%	11.5%	36.6%	4.0%	7.5%	0.8%	0.0%
Other Town	100.0%	72.5%	14.6%	11.2%	0.4%	1.2%	0.1%	0.0%
Year 1990 Total	100.0%	48.6%	11.6%	20.0%	3.1%	15.3%	0.4%	1.0%
Census Tract:	3531	Year: 2000						
Place of Origin	Total	Drive Alone	Rideshare	Public Transit	Bike	Walk	Other Modes	Work at Home
Cambridge	100.0%	11.0%	3.2%	16.1%	8.1%	55.5%	1.7%	4.4%
Adjacent Town	100.0%	34.2%	9.6%	43.2%	4.5%	7.6%	0.9%	0.0%
Other Town	100.0%	68.1%	9.6%	19.1%	0.6%	1.3%	1.2%	0.0%
Year 2000 Total	100.0%	41.9%	7.9%	26.1%	3.8%	17.8%	1.2%	1.2%
Census Tract:	3532	Year: 1990						
Place of Origin	Total	Drive Alone	Rideshare	Public Transit	Bike	Walk	Other Modes	Work at Home
Cambridge	100.0%	41.5%	13.4%	10.8%	6.5%	22.4%	0.0%	5.4%
Adjacent Town	100.0%	55.6%	18.8%	16.5%	2.7%	6.3%	0.0%	0.0%
Other Town	100.0%	80.6%	10.0%	8.3%	0.0%	1.1%	0.0%	0.0%
Year 1990 Total	100.0%	65.6%	13.3%	11.2%	2.1%	6.7%	0.0%	1.0%
Census Tract:	3532	Year: 2000						
Place of Origin	Total	Drive Alone	Rideshare	Public Transit	Bike	Walk	Other Modes	Work at Home
Cambridge	100.0%	37.6%	12.9%	11.8%	2.3%	18.4%	0.0%	17.0%
				00.00/	0.00/	6.6%	1.00/	0.0%
Adjacent Town	100.0%	50.2%	15.5%	23.9%	2.9%	0.070	1.0%	0.070
Ü	100.0% 100.0%	50.2% 73.5%	15.5% 7.9%	23.9% 16.9%	0.2%	0.7%	0.8%	0.0%

		-						
Census Tract:		Year: 1990						
Place of Origin	Total	Drive Alone	Rideshare	Public Transit	Bike	Walk	Other Modes	Work at Home
Cambridge	100.0%	28.4%	5.4%	4.1%	0.0%	40.5%	0.0%	21.6%
Adjacent Town	100.0%	47.8%	16.4%	15.7%	0.0%	20.1%	0.0%	0.0%
Other Town	100.0%	72.4%	9.3%	13.3%	0.0%	4.9%	0.0%	0.0%
Year 1990 Total	100.0%	52.8%	10.3%	11.5%	0.0%	19.4%	0.0%	6.0%
Census Tract:	3533	Year: 2000						
Place of Origin	Total	Drive Alone	Rideshare	Public Transit	Bike	Walk	Other Modes	Work at Home
Cambridge	100.0%	13.3%	4.8%	8.5%	2.9%	29.3%	0.0%	41.2%
Adjacent Town	100.0%	43.9%	13.1%	30.8%	3.7%	8.4%	0.0%	0.0%
Other Town	100.0%	95.7%	4.3%	0.0%	0.0%	0.0%	0.0%	0.0%
Year 2000 Total	100.0%	46.1%	5.8%	8.8%	2.0%	16.1%	0.0%	21.0%
Census Tract:	3534	Year: 1990						
Place of Origin	Total	Drive Alone	Rideshare	Public Transit	Bike	Walk	Other Modes	Work at Home
Cambridge	100.0%	38.2%	0.0%	0.0%	0.0%	61.8%	0.0%	0.0%
Adjacent Town	100.0%	62.0%	11.0%	17.9%	0.0%	9.1%	0.0%	0.0%
Other Town	100.0%	86.1%	7.5%	5.5%	0.0%	0.0%	0.8%	0.0%
Year 1990 Total	100.0%	73.4%	7.5%	8.1%	0.0%	10.6%	0.5%	0.0%
Census Tract:	3534	Year: 2000						
Place of Origin	Total	Drive Alone	Rideshare	Public Transit	Bike	Walk	Other Modes	Work at Home
Cambridge	100.0%	52.1%	0.0%	3.2%	3.2%	18.7%	0.0%	22.8%
Adjacent Town	100.0%	59.5%	9.1%	23.0%	3.0%	5.3%	0.0%	0.0%
Other Town	100.0%	86.2%	9.4%	3.7%	0.2%	0.5%	0.0%	0.0%
Year 2000 Total	100.0%	71.0%	7.6%	10.0%	1.7%	5.5%	0.0%	4.2%
Census Tract:	3535	Year: 1990						
Place of Origin	Total	Drive Alone	Rideshare	Public Transit	Bike	Walk	Other Modes	Work at Home
Cambridge	100.0%	33.5%	8.2%	10.2%	0.0%	40.8%	0.0%	7.3%
Adjacent Town	100.0%	68.1%	15.5%	16.4%	0.0%	0.0%	0.0%	0.0%
Other Town	100.0%	100.0%	0.0%	0.0%	0.0%	0.0%	0.0%	0.0%
Year 1990 Total	100.0%	55.8%	8.4%	9.7%	0.0%	22.1%	0.0%	4.0%
Census Tract:	3535	Year: 2000						
Place of Origin	Total	Drive Alone	Rideshare	Public Transit	Bike	Walk	Other Modes	Work at Home
		45.00/	2.2%	11.8%	1.1%	17.6%	0.0%	22.1%
Cambridge	100.0%	45.2%	,					
Cambridge Adjacent Town	100.0% 100.0%	45.2% 48.1%	11.1%	40.7%	0.0%	0.0%	0.0%	0.0%
· ·				40.7% 0.0%	0.0% 0.3%	0.0% 0.9%	0.0% 1.2%	0.0% 0.0%

Census Tract:	3536	Year: 1990						
Place of Origin	Total	Drive Alone	Rideshare	Public Transit	Bike	Walk	Other Modes	Work at Home
Cambridge	100.0%	9.5%	3.1%	3.9%	6.7%	69.7%	0.6%	6.5%
Adjacent Town	100.0%	40.0%	9.1%	26.1%	4.9%	19.9%	0.0%	0.0%
Other Town	100.0%	74.4%	12.2%	8.5%	0.0%	3.9%	0.9%	0.0%
Year 1990 Total	100.0%	39.3%	7.8%	12.7%	4.1%	33.2%	0.5%	2.4%
Census Tract:	3536	Year: 2000						
Place of Origin	Total	Drive Alone	Rideshare	Public Transit	Bike	Walk	Other Modes	Work at Home
Cambridge	100.0%	12.7%	2.7%	3.4%	6.5%	67.1%	0.3%	7.3%
Adjacent Town	100.0%	33.7%	11.0%	33.3%	6.1%	15.7%	0.3%	0.0%
Other Town	100.0%	65.1%	9.0%	21.4%	0.9%	3.1%	0.5%	0.0%
Year 2000 Total	100.0%	35.0%	7.2%	18.0%	4.7%	32.0%	0.4%	2.8%
Census Tract:	3537	Year: 1990						
Place of Origin	Total	Drive Alone	Rideshare	Public Transit	Bike	Walk	Other Modes	Work at Home
Cambridge	100.0%	13.2%	3.6%	13.1%	2.0%	63.0%	0.6%	4.5%
Adjacent Town	100.0%	34.6%	9.7%	41.4%	4.0%	10.3%	0.0%	0.0%
Other Town	100.0%	60.4%	11.4%	23.7%	0.9%	3.7%	0.0%	0.0%
Year 1990 Total	100.0%	34.9%	8.1%	26.2%	2.4%	26.7%	0.2%	1.6%
Census Tract:	3537	Year: 2000						
Place of Origin	Total	Drive Alone	Rideshare	Public Transit	Bike	Walk	Other Modes	Work at Home
Cambridge	100.0%	10.1%	5.6%	12.0%	4.8%	58.8%	0.2%	8.5%
Adjacent Town	100.0%	34.7%	9.1%	44.4%	2.8%	8.9%	0.1%	0.0%
Other Town	100.0%	70.4%	10.7%	18.1%	0.1%	0.5%	0.1%	0.0%
Year 2000 Total	100.0%	39.7%	8.6%	24.6%	2.5%	21.9%	0.2%	2.7%
Census Tract:	3538	Year: 1990						
Place of Origin	Total	Drive Alone	Rideshare	Public Transit	Bike	Walk	Other Modes	Work at Home
Cambridge	100.0%	22.8%	3.3%	5.2%	2.3%	47.6%	0.0%	18.8%
Adjacent Town	100.0%	48.2%	15.4%	29.2%	2.3%	4.9%	0.0%	0.0%
Other Town	100.0%	52.4%	16.5%	23.1%	0.0%	6.3%	1.7%	0.0%
Year 1990 Total	100.0%	41.0%	11.7%	19.3%	1.6%	19.6%	0.5%	6.3%
Census Tract:	3538	Year: 2000						
Place of Origin	Total	Drive Alone	Rideshare	Public Transit	Bike	Walk	Other Modes	Work at Home
Cambridge	100.0%	14.4%	3.8%	9.2%	6.2%	56.3%	1.2%	8.9%
Adjacent Town	100.0%	35.5%	7.6%	39.7%	5.0%	11.2%	1.1%	0.0%
Other Town	100.0%	72.2%	6.4%	20.4%	0.2%	0.5%	0.3%	0.0%
Year 2000 Total	100.0%	41.3%	5.9%	22.3%	3.7%	22.9%	0.8%	3.1%

Census Tract:	3539	Year: 1990						
Place of Origin	Total	Drive Alone	Rideshare	Public Transit	Bike	Walk	Other Modes	Work at Home
Cambridge	100.0%	8.7%	2.0%	7.5%	5.1%	64.5%	0.0%	12.1%
Adjacent Town	100.0%	34.0%	7.4%	36.7%	0.0%	19.9%	2.0%	0.0%
Other Town	100.0%	59.9%	9.0%	24.6%	0.0%	5.5%	1.0%	0.0%
Year 1990 Total	100.0%	32.5%	5.9%	22.5%	1.9%	31.9%	1.0%	4.4%
Census Tract:	3539	Year: 2000						
Place of Origin	Total	Drive Alone	Rideshare	Public Transit	Bike	Walk	Other Modes	Work at Home
Cambridge	100.0%	8.9%	2.2%	8.2%	3.1%	59.5%	0.0%	18.1%
Adjacent Town	100.0%	39.0%	7.0%	41.4%	2.1%	10.4%	0.0%	0.0%
Other Town	100.0%	61.3%	7.7%	30.8%	0.0%	0.2%	0.0%	0.0%
Year 2000 Total	100.0%	32.6%	5.1%	23.7%	1.9%	28.8%	0.0%	7.9%
Census Tract:	3540	Year: 1990						
Place of Origin	Total	Drive Alone	Rideshare	Public Transit	Bike	Walk	Other Modes	Work at Home
Cambridge	100.0%	11.5%	4.4%	12.6%	3.9%	62.6%	0.9%	4.2%
Adjacent Town	100.0%	35.4%	8.4%	44.5%	3.5%	7.3%	0.9%	0.0%
Other Town	100.0%	58.1%	13.2%	20.2%	0.7%	7.0%	0.8%	0.0%
Year 1990 Total	100.0%	34.3%	8.5%	26.4%	2.8%	25.7%	0.9%	1.4%
Census Tract:	3540	Year: 2000						
Place of Origin	Total	Drive Alone	Rideshare	Public Transit	Bike	Walk	Other Modes	Work at Home
Cambridge	100.0%	9.2%	4.0%	14.7%	2.9%	45.9%	0.7%	22.7%
Adjacent Town	100.0%	30.2%	9.7%	48.3%	2.4%	9.0%	0.5%	0.0%
Other Town	100.0%	55.9%	10.4%	31.2%	0.3%	1.5%	0.7%	0.0%
Year 2000 Total	100.0%	31.8%	8.0%	31.2%	1.9%	18.9%	0.6%	7.7%
Census Tract:	3541	Year: 1990						
Place of Origin	Total	Drive Alone	Rideshare	Public Transit	Bike	Walk	Other Modes	Work at Home
Cambridge	100.0%	16.7%	6.6%	14.0%	5.9%	45.9%	0.7%	10.1%
Adjacent Town	100.0%	32.3%	10.9%	47.2%	3.5%	4.7%	1.5%	0.0%
Other Town	100.0%	65.8%	10.0%	21.8%	0.3%	2.2%	0.0%	0.0%
Year 1990 Total	100.0%	40.2%	9.4%	28.8%	3.0%	15.1%	0.7%	2.8%
Census Tract:	3541	Year: 2000						
Place of Origin	Total	Drive Alone	Rideshare	Public Transit	Bike	Walk	Other Modes	Work at Home
Cambridge	100.0%	9.4%	2.8%	14.0%	5.9%	58.2%	1.4%	8.3%
Adjacent Town	100.0%	25.2%	5.9%	59.7%	2.5%	6.2%	0.6%	0.0%
Other Town	100.0%	54.7%	11.1%	27.9%	0.8%	3.1%	2.5%	0.0%
Year 2000 Total	100.0%	31.9%	7.0%	36.4%	2.8%	18.3%	1.5%	2.1%

								
Census Tract:	3542	Year: 1990						
Place of Origin	Total	Drive Alone	Rideshare	Public Transit	Bike	Walk	Other Modes	Work at Home
Cambridge	100.0%	27.3%	7.8%	7.5%	2.4%	20.4%	1.9%	32.7%
Adjacent Town	100.0%	53.7%	13.6%	17.7%	3.9%	8.6%	2.4%	0.0%
Other Town	100.0%	73.3%	13.2%	12.4%	0.0%	1.1%	0.0%	0.0%
Year 1990 Total	100.0%	52.5%	11.8%	12.9%	2.2%	9.6%	1.5%	9.6%
Census Tract:	3542	Year: 2000						
Place of Origin	Total	Drive Alone	Rideshare	Public Transit	Bike	Walk	Other Modes	Work at Home
Cambridge	100.0%	39.1%	3.0%	7.2%	0.4%	12.7%	0.0%	37.6%
Adjacent Town	100.0%	59.7%	17.3%	23.0%	0.0%	0.0%	0.0%	0.0%
Other Town	100.0%	82.3%	6.8%	7.0%	0.1%	1.5%	2.3%	0.0%
Year 2000 Total	100.0%	67.5%	9.1%	11.6%	0.1%	3.2%	1.2%	7.2%
Census Tract:	3543	Year: 1990						
Place of Origin	Total	Drive Alone	Rideshare	Public Transit	Bike	Walk	Other Modes	Work at Home
Cambridge	100.0%	54.9%	2.0%	13.5%	1.7%	7.5%	3.7%	16.7%
Adjacent Town	100.0%	57.1%	8.7%	23.7%	1.4%	7.0%	2.2%	0.0%
Other Town	100.0%	74.3%	12.1%	13.4%	0.0%	0.0%	0.2%	0.0%
Year 1990 Total	100.0%	64.9%	9.2%	17.2%	0.8%	3.8%	1.5%	2.7%
Census Tract:	3543	Year: 2000						
Place of Origin	Total	Drive Alone	Rideshare	Public Transit	Bike	Walk	Other Modes	Work at Home
Cambridge	100.0%	40.1%	9.2%	1.7%	0.7%	7.5%	0.0%	40.8%
Adjacent Town	100.0%	70.3%	9.1%	17.8%	0.6%	2.3%	0.0%	0.0%
Other Town	100.0%	85.8%	10.0%	2.2%	0.0%	0.6%	1.5%	0.0%
Year 2000 Total	100.0%	71.6%	9.6%	6.2%	0.3%	2.5%	0.7%	9.0%
Census Tract:	3544	Year: 1990						
Place of Origin	Total	Drive Alone	Rideshare	Public Transit	Bike	Walk	Other Modes	Work at Home
Cambridge	100.0%	25.7%	8.1%	9.0%	0.0%	21.6%	0.0%	35.6%
Adjacent Town	100.0%	71.4%	28.6%	0.0%	0.0%	0.0%	0.0%	0.0%
Other Town	100.0%	89.9%	0.0%	0.0%	0.0%	10.1%	0.0%	0.0%
Year 1990 Total	100.0%	45.0%	7.9%	6.1%	0.0%	17.0%	0.0%	24.0%
Census Tract:	3544	Year: 2000						
Place of Origin	Total	Drive Alone	Rideshare	Public Transit	Bike	Walk	Other Modes	Work at Home
Cambridge	100.0%	44.4%	0.0%	2.1%	10.0%	10.0%	0.0%	33.5%
Adjacent Town	100.0%	71.6%	3.2%	25.3%	0.0%	0.0%	0.0%	0.0%
•								
Other Town	100.0%	81.1%	6.3%	12.6%	0.0%	0.0%	0.0%	0.0%

								
Census Tract:	3545	Year: 1990						
Place of Origin	Total	Drive Alone	Rideshare	Public Transit	Bike	Walk	Other Modes	Work at Home
Cambridge	100.0%	26.0%	4.5%	11.6%	2.0%	34.1%	1.8%	19.9%
Adjacent Town	100.0%	46.4%	11.0%	26.9%	0.0%	14.5%	1.2%	0.0%
Other Town	100.0%	73.1%	16.3%	9.4%	1.2%	0.0%	0.0%	0.0%
Year 1990 Total	100.0%	45.1%	10.0%	18.4%	0.9%	18.0%	1.2%	6.5%
Census Tract:	3545	Year: 2000						
Place of Origin	Total	Drive Alone	Rideshare	Public Transit	Bike	Walk	Other Modes	Work at Home
Cambridge	100.0%	11.1%	5.3%	5.3%	8.2%	45.4%	0.7%	24.0%
Adjacent Town	100.0%	28.2%	10.8%	28.0%	12.9%	19.0%	1.1%	0.0%
Other Town	100.0%	71.1%	10.9%	13.8%	1.2%	2.0%	0.9%	0.0%
Year 2000 Total	100.0%	40.9%	9.4%	16.6%	7.1%	19.0%	0.9%	6.1%
Census Tract:	3546	Year: 1990						
Place of Origin	Total	Drive Alone	Rideshare	Public Transit	Bike	Walk	Other Modes	Work at Home
Cambridge	100.0%	50.9%	8.2%	13.8%	5.2%	17.2%	0.0%	4.7%
Adjacent Town	100.0%	57.3%	14.7%	25.6%	1.6%	0.6%	0.2%	0.0%
Other Town	100.0%	79.7%	12.0%	6.9%	0.0%	0.9%	0.5%	0.0%
Year 1990 Total	100.0%	67.8%	12.6%	14.8%	1.2%	2.7%	0.3%	0.6%
Census Tract:	3546	Year: 2000						
Place of Origin	Total	Drive Alone	Rideshare	Public Transit	Bike	Walk	Other Modes	Work at Home
Cambridge	100.0%	46.3%	6.8%	19.1%	3.4%	12.7%	0.3%	11.3%
Adjacent Town	100.0%	62.3%	12.2%	19.4%	2.9%	3.0%	0.3%	0.0%
Other Town	100.0%	87.6%	5.9%	5.4%	0.4%	0.5%	0.3%	0.0%
Year 2000 Total	100.0%	74.8%	7.9%	11.3%	1.5%	2.7%	0.3%	1.4%
Census Tract:	3547	Year: 1990						
Place of Origin	Total	Drive Alone	Rideshare	Public Transit	Bike	Walk	Other Modes	Work at Home
Cambridge	100.0%	26.3%	12.2%	21.5%	1.3%	27.9%	1.3%	9.5%
Adjacent Town	100.0%	48.5%	6.4%	30.5%	3.4%	11.2%	0.0%	0.0%
Other Town	100.0%	80.6%	3.6%	15.0%	0.8%	0.0%	0.0%	0.0%
Year 1990 Total	100.0%	53.7%	6.9%	22.9%	2.0%	11.7%	0.3%	2.5%
Census Tract:	3547	Year: 2000						
Place of Origin	Total	Drive Alone	Rideshare	Public Transit	Bike	Walk	Other Modes	Work at Home
Cambridge	100.0%	21.2%	9.5%	14.5%	3.5%	24.7%	0.0%	26.6%
		26 70/	15.6%	35.8%	4.3%	7.6%	0.0%	0.0%
Adjacent Town	100.0%	36.7%	10.070					
Adjacent Town Other Town	100.0% 100.0%	67.4%	17.9%	13.0%	0.7%	1.1%	0.0%	0.0%

Census Tract:	3548	Year: 1990						
Place of Origin	Total	Drive Alone	Rideshare	Public Transit	Bike	Walk	Other Modes	Work at Home
Cambridge	100.0%	25.8%	16.9%	7.0%	0.0%	34.3%	0.0%	16.0%
Adjacent Town	100.0%	55.3%	9.2%	20.3%	2.8%	12.4%	0.0%	0.0%
Other Town	100.0%	77.0%	6.3%	12.6%	4.0%	0.0%	0.0%	0.0%
Year 1990 Total	100.0%	51.2%	11.1%	13.4%	2.2%	16.6%	0.0%	5.6%
Census Tract:	3548	Year: 2000						
Place of Origin	Total	Drive Alone	Rideshare	Public Transit	Bike	Walk	Other Modes	Work at Home
Cambridge	100.0%	49.2%	2.7%	2.7%	0.0%	12.6%	0.0%	32.8%
Adjacent Town	100.0%	58.4%	10.0%	26.0%	0.0%	4.8%	0.9%	0.0%
Other Town	100.0%	78.4%	9.6%	7.2%	0.0%	1.6%	3.2%	0.0%
Year 2000 Total	100.0%	63.4%	7.8%	12.5%	0.0%	5.7%	1.5%	9.0%
Census Tract:	3549	Year: 1990						
Place of Origin	Total	Drive Alone	Rideshare	Public Transit	Bike	Walk	Other Modes	Work at Home
Cambridge	100.0%	42.2%	3.5%	23.8%	0.7%	23.4%	0.0%	6.4%
Adjacent Town	100.0%	48.7%	12.7%	32.5%	2.0%	3.1%	0.9%	0.0%
Other Town	100.0%	62.9%	12.2%	24.2%	0.0%	0.4%	0.4%	0.0%
Year 1990 Total	100.0%	56.2%	11.6%	27.0%	0.8%	3.4%	0.5%	0.6%
Census Tract:	3549	Year: 2000						
Place of Origin	Total	Drive Alone	Rideshare	Public Transit	Bike	Walk	Other Modes	Work at Home
Cambridge	100.0%	36.7%	8.5%	23.7%	2.1%	20.1%	0.4%	8.5%
Adjacent Town	100.0%	58.5%	10.1%	26.7%	1.4%	3.0%	0.2%	0.0%
Other Town	100.0%	82.9%	6.2%	9.2%	0.2%	0.6%	0.8%	0.0%
Year 2000 Total	100.0%	70.4%	7.7%	16.4%	0.8%	3.3%	0.6%	0.8%
Census Tract:	3550	Year: 1990						
Place of Origin	Total	Drive Alone	Rideshare	Public Transit	Bike	Walk	Other Modes	Work at Home
Cambridge	100.0%	20.4%	17.0%	35.4%	2.4%	24.8%	0.0%	0.0%
Adjacent Town	100.0%	53.2%	10.6%	24.3%	1.5%	8.1%	2.3%	0.0%
Other Town	100.0%	83.5%	11.2%	2.1%	0.0%	3.2%	0.0%	0.0%
Year 1990 Total	100.0%	62.6%	11.9%	15.4%	0.9%	8.3%	0.8%	0.0%
Census Tract:	3550	Year: 2000						
Place of Origin	Total	Drive Alone	Rideshare	Public Transit	Bike	Walk	Other Modes	Work at Home
r lace of Origin	i Otai							
Cambridge	100.0%	29.1%	0.0%	36.8%	0.8%	10.1%	0.0%	23.3%
		29.1% 49.6%	0.0% 14.9%	36.8% 24.1%	0.8% 1.9%	10.1% 9.3%	0.0% 0.3%	23.3%
Cambridge	100.0%							

Citywide Figu	res							
Year: 1990								
Destination	Total	Drive Alone	Rideshare	Public Transit	Bike	Walk	Other Modes	Work at Home
Cambridge	100.0%	24.8%	6.6%	12.3%	4.0%	44.5%	0.7%	7.1%
Adjacent Town	100.0%	45.2%	10.8%	34.0%	2.7%	6.5%	0.8%	0.0%
Other Town	100.0%	70.8%	12.5%	14.7%	0.3%	1.4%	0.3%	0.0%
All Destinations	100.0%	51.2%	10.6%	20.8%	2.0%	13.2%	0.6%	1.7%
Year: 2000								
Destination	Total	Drive Alone	Rideshare	Public Transit	Bike	Walk	Other Modes	Work at Home
Cambridge	100.0%	19.0%	4.6%	13.3%	5.4%	45.2%	1.1%	11.4%
Adjacent Town	100.0%	41.3%	9.7%	38.2%	3.3%	6.8%	0.6%	0.0%
Other Town	100.0%	72.4%	9.6%	16.4%	0.3%	0.7%	0.5%	0.0%
All Destinations	100.0%	50.6%	8.5%	22.7%	2.4%	12.6%	0.7%	2.5%

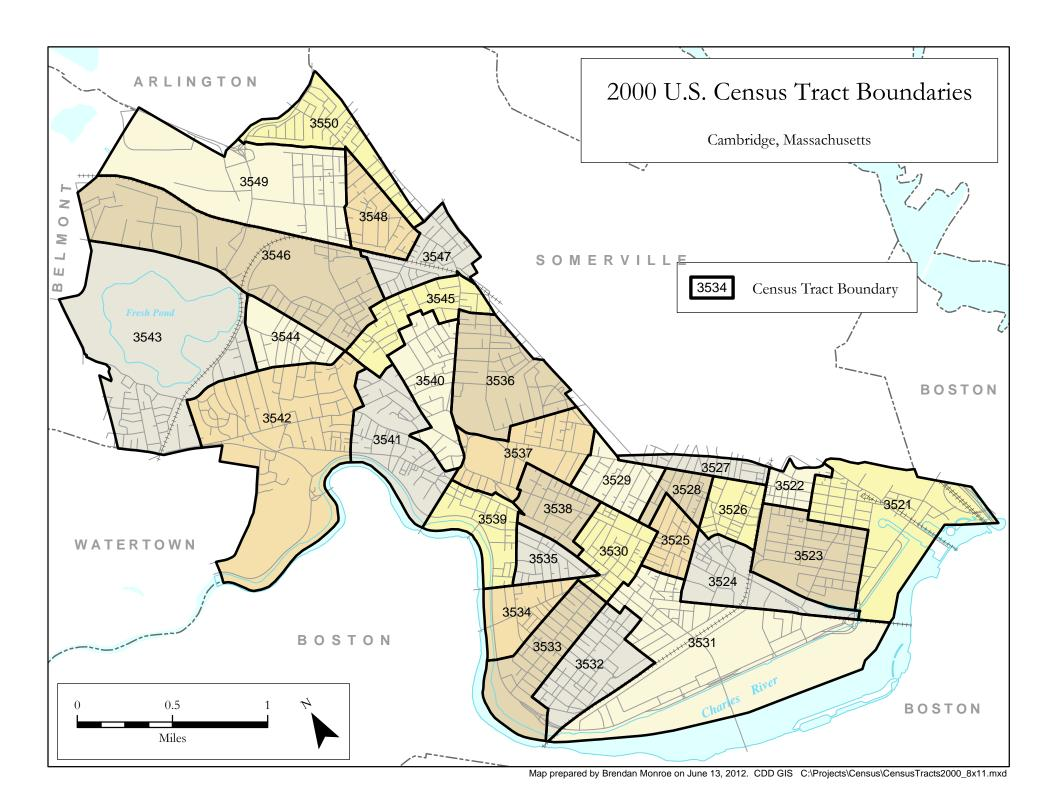
1990 Data Source: All 1990 census figures derive from data provided by the Central Transportation Planning Staff.

2000 Data Source: All Census 2000 figures are from Census Transportation Planning Package (CTPP) 2000 Part 3, which cross tabulates place of work by place of residence. All census tract level figures are from State-County-Tract summary level 140. The citywide figures are from State-County-County Subdivision summary level 060.

Destination Categories: Cambridge includes all locations within Cambridge regardless of the point of origin. Adjacent Towns include Arlington, Belmont, Boston, Brookline, Somerville and Watertown. Other Towns include all other locations, including those in other states and countries.

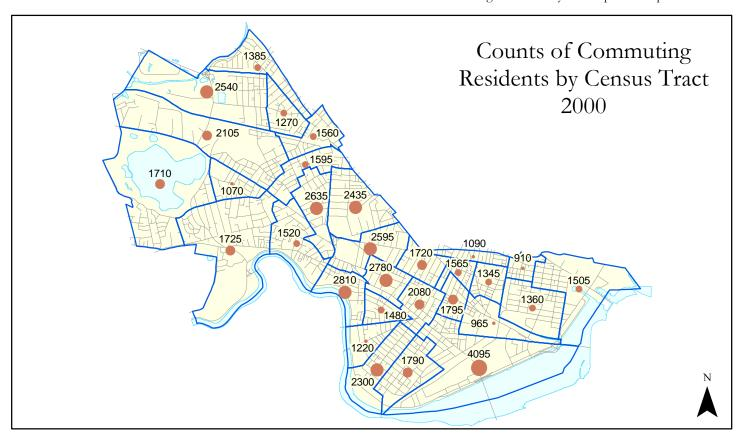
2000 Data Suppression and Effect on Mode Split: Compilation methods for Census 2000 Journey to Work data complicate assignment of commuters to the modes "biking", "walking", and "other means" (i. e., motorcycle, taxicab, miscellaneous other modes). In addition, the Census Bureau suppressed a substantial amount of data altogether, impeding the effort to apportion commuters between all modes. While the figures found in this table derive from Census Transportation Planning Package 2000 Part 3, various techniques apportion the suppressed data and assign commuters to the "biking", "walking", and "other means" modes. To resolve some of the statistical uncertainty introduced by these necessary steps, we provide mode split figures in percentage form only. Note that small differences exist between the figures found here and both the citywide mode split for all commuters found in Census 2000 Summary File 3 and the citywide and census tract mode splits found in the CTPP 2000 Part 1 tabulation.

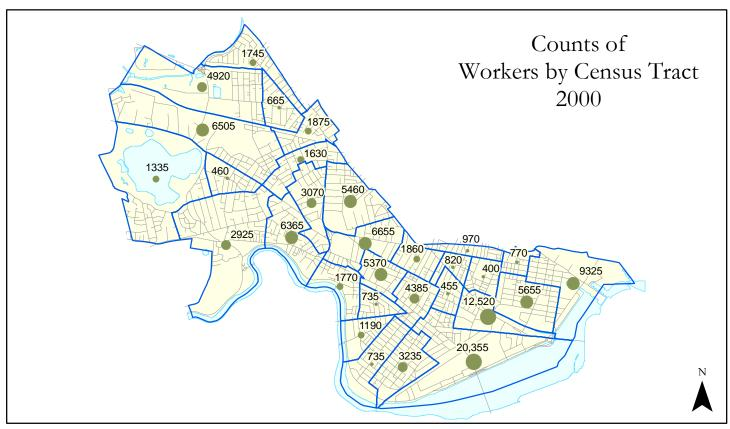
Census Question: The 2000 decennial census derives mode data from the question "How did this person usually get to work last week? If this person used more than one method of transportation during the trip mark the box for the one used for most of the distance." The wording of the question on place of work was substantially the same in Census 2000 and the 1990 census. Responses should account for the majority of distance traveled, rather than time taken. Mistaken answers based on time rather than distance might help account for the seemingly large proportion of commuters from Cambridge who report walking to work in distant towns. Another source for commuters who reside in Cambridge yet walk to work in distant towns comprises Cambridge residents visiting hotels or another person's private residence during Census week. Whatever the source for these long distance walkers, similarly high figures were reported by both the 1990 and 2000 U. S. Census.

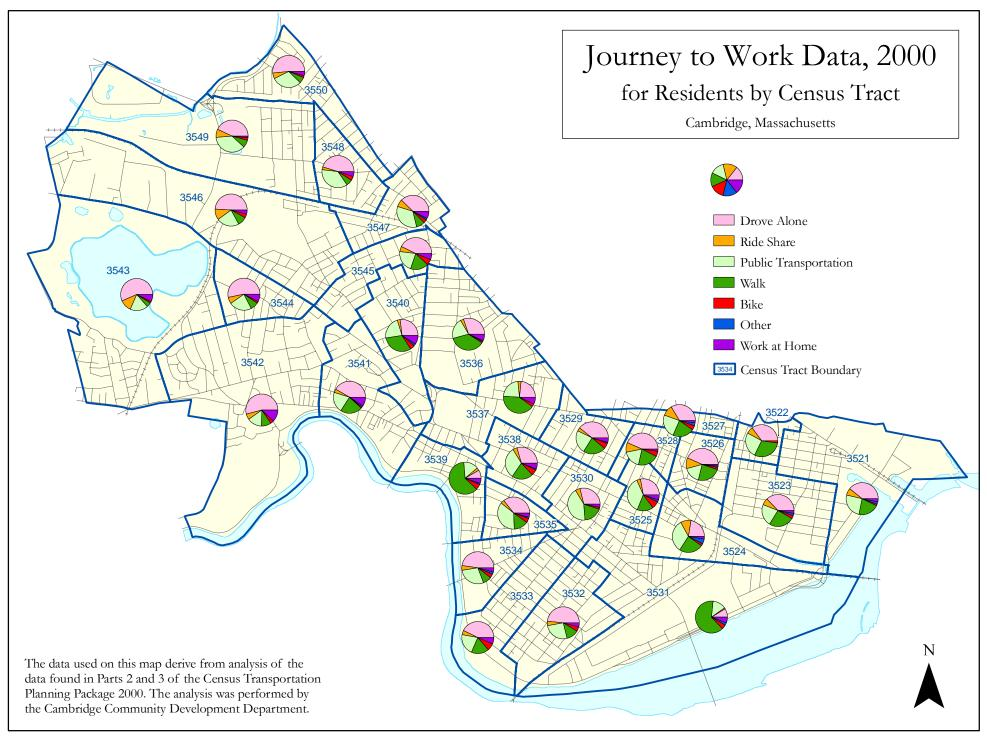


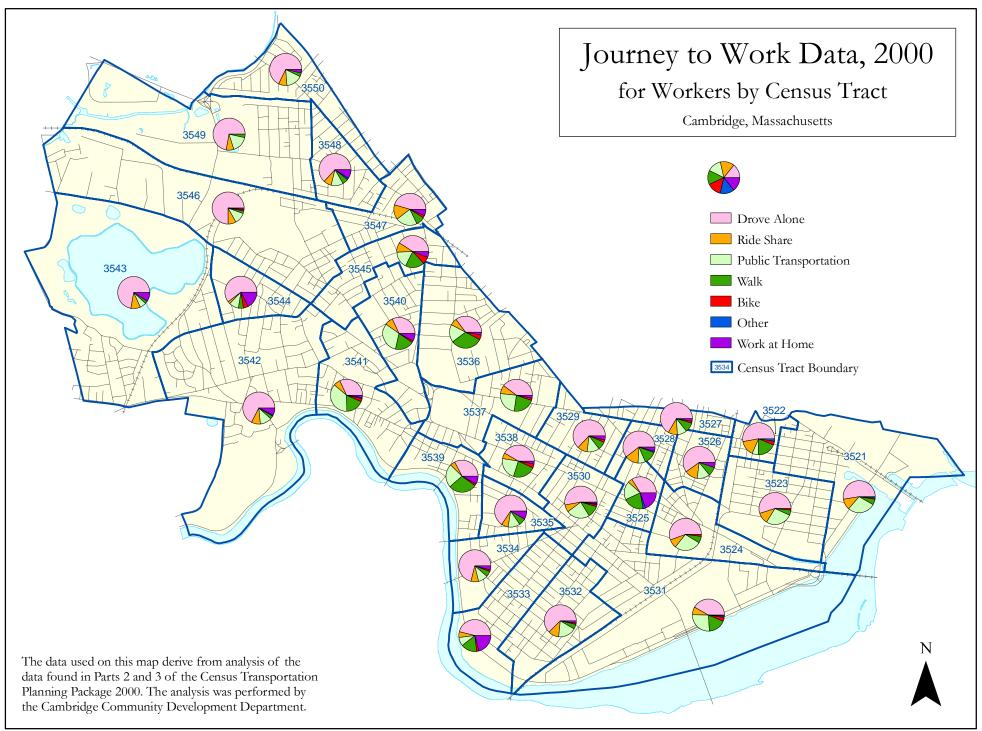
Journey to Work, 2000 Cambridge, Massachusetts

The data used on this map derive from analysis of the data found in Parts 2 and 3 of the Census Transportation Planning Package 2000. The analysis was performed by the Cambridge Community Development Department.









Journey to Work Data Cambridge, Massachusetts

The data used on this map derive from analysis of the data found in Parts 2 and 3 of the Census Transportation Planning Package 2000. The analysis was performed by the Cambridge Community Development Department.

