
City of Cambridge Open Space System









Eastern Cambridge/Kendall Square Open Space Committee 2013

Open Space – How is it planned?

Open SpaceCommittee

Park planning public meetings

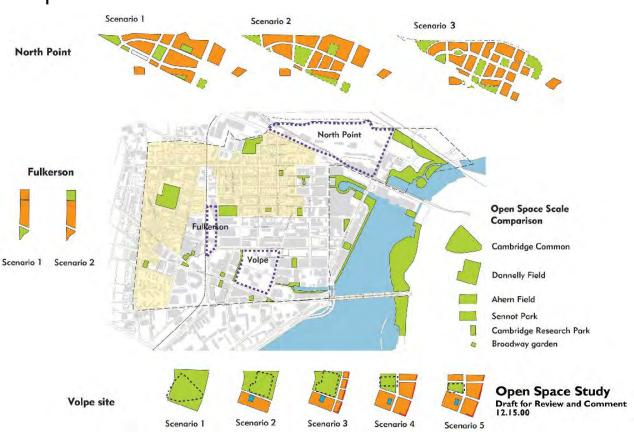
•Neighborhood Studies

•Area Studies (e.g. ECaPS)

•Green Ribbon Report

all feed into the

•Open Space Plan



For All Ages









Under a Park

Barcelona

or up on the roof





Forest and pond





Functional Design/Details

Barcelona bench

Portland, OR – Bike Rack








Pathways through





For groups to gather – chat or play

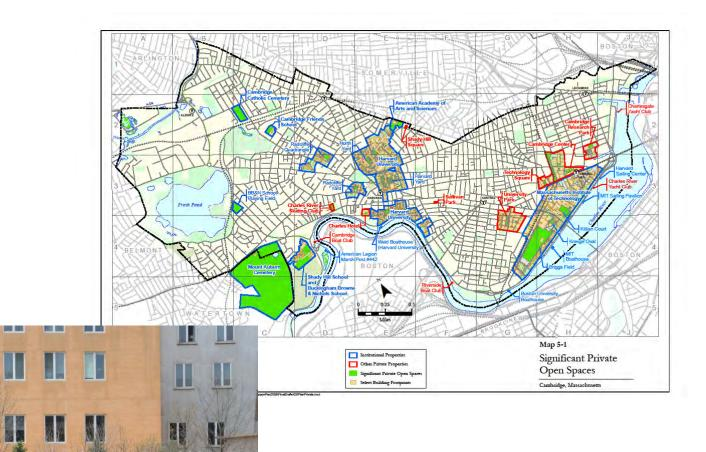




New pathways, new vistas



Open Space Plan



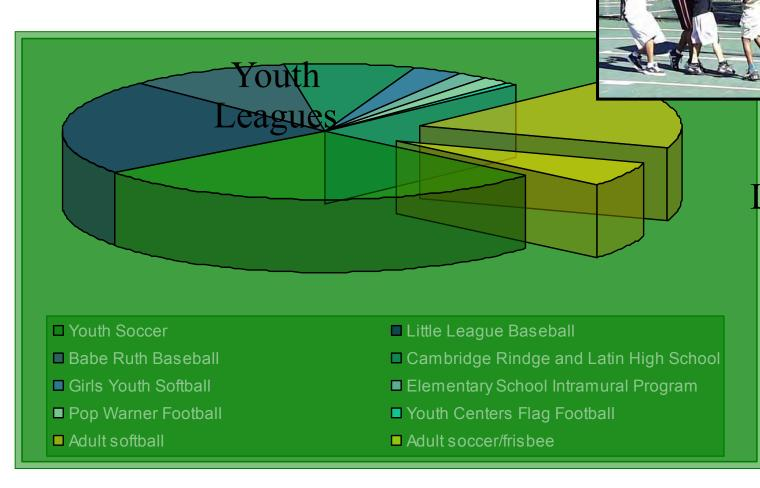
•Green Ribbon Report Park Categorization

- National Park and Recreation Association (NRPA) standards
 - Park Types
 - Park Uses
- Committee used NRPA standards as a starting point, adjusted for Cambridge

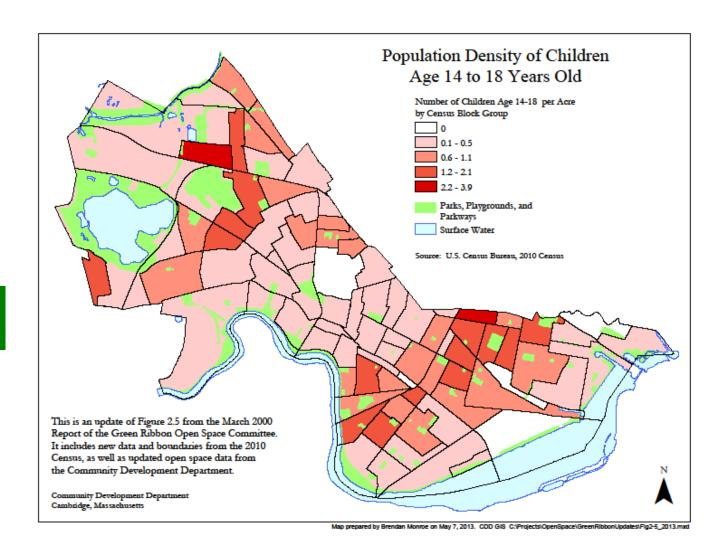


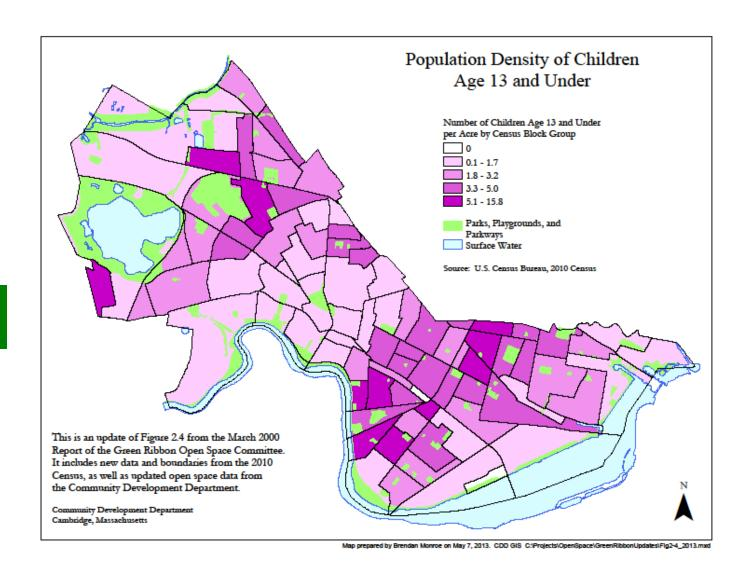
Sennott Park

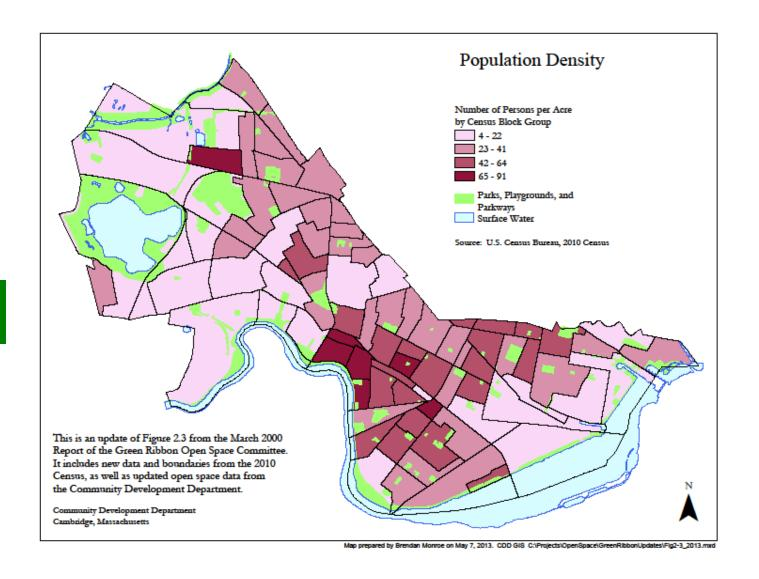
Active Recreation Programming

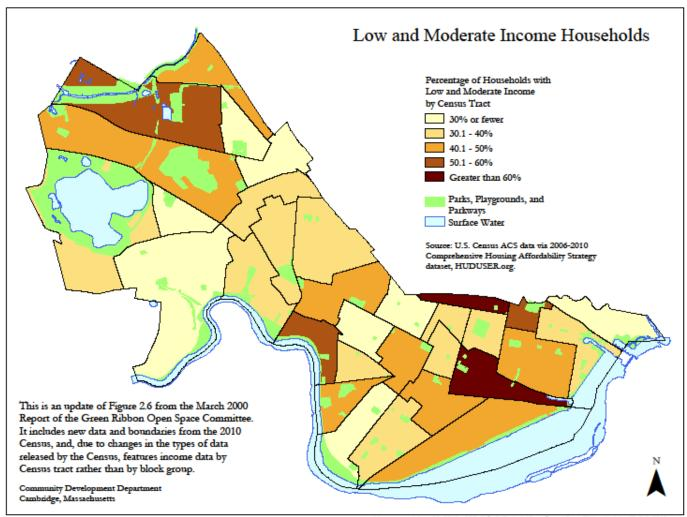


Adult Leagues

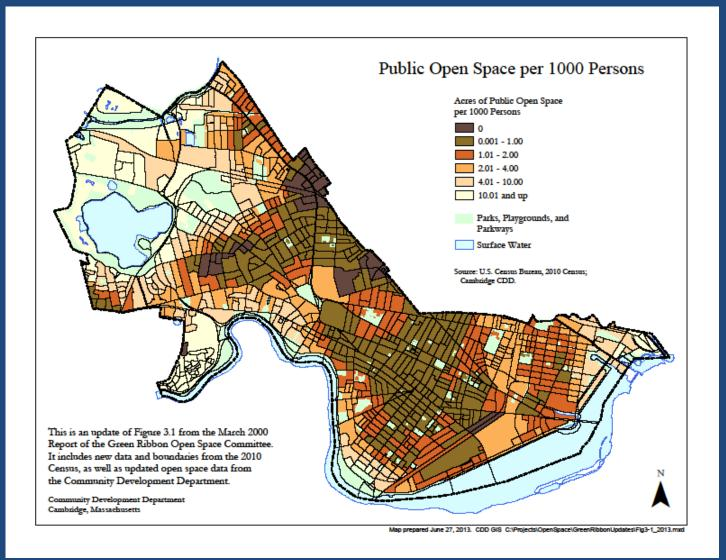








Open Space per 1000 Persons Map



Open Space Needs Analysis

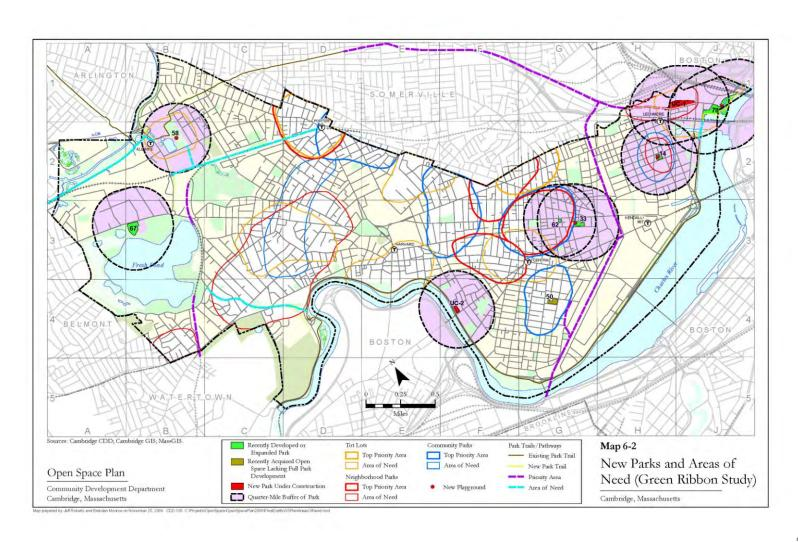
- Located <u>Areas of Need</u> for various park types
- Determined <u>Top Priorities</u> among these areas
- Reviewed which uses were increasing in popularity and would need additional facilities

Criteria

Top priority were identified for areas with:

- Higher population density
- Higher density of children
- High density of low and moderate-income households
- Higher population density per open space

Top Priorities Map



Top Priorities

Park Uses

- The creation of 3 to 4 multipurpose fields that would accommodate soccer, field hockey and lacrosse equally is a priority. If possible, these fields should be located in the eastern half of Cambridge.
- One additional full-sized high school baseball field.
- More emphasis on passive uses in the city.

Implementation – Acquisition Greene-Rose Heritage Park



Implementation — Public Park through Development Agreement

Harvard University – New Riverside Park



Implementation – Publically accessible:

Cambridge Research Park →
University Park





Implementation – Protection Fresh Pond Reservation



Implementation –
Improvements
Community Gardens &
Edges



New Directions: Healthy Parks & Playgrounds: Movement/Access



New Directions: Healthy Parks & Playgrounds: Creativity/Free Play/Water



New Directions: Riverfront Planning





New Directions: Riverfront as Destination – Food Trucks on Riverbend Park



New Directions – Placemaking/ Programming



New Directions: Network Planning

