THE

CITYWIDE REZONING BULLETIN

Cambridge Community Development working jointly with the Citywide Growth Management Advisory Committee

Volume II

Cambridge What Kind of City? Bringing the Image of the City into Focus

In the past year, several zoning petitions have been filed suggesting changes to the zoning ordinance to advance visions for how the physical environment of Cambridge should evolve. Would these proposed changes, and others being discussed, help to make Cambridge a better city in the future? How do these changes relate to recent and historical patterns of development? The Community Development Department (CDD), working with the Citywide Growth Management Advisory Committee (CGMAC), will be bringing these important questions before the broader Cambridge community over the next several months.

Questions will range from the broad level of "What should the city become in the coming decades?" to a more detailed focus on how the zoning ordinance might be changed to promote specific goals such as reducing traffic impacts due to development.



Existing residences along Cardinal Medeiros Avenue are in a C1 district with a 35 foot height limit; across the street is an IB district, which allows heights up to 120 feet.

Over the next year, the Committee will take up issues such as the appropriate density in commercial areas using the Cambridge Growth Policy Document: Towards a Sustainable Future as a starting point. Public outreach is a critical aspect of this effort, and the Committee will continue to work towards the fullest possible involvement of

TRANSITIONS
See Inside!

Fall Update on the Growth Management Process

In 1997, a group of citizens petitioned the City Council to make substantial changes to the Cambridge Zoning Ordinance to guide future development in the city. The City Council adopted many of these proposed changes. The Planning Board recommended further study of several issues and, with the Community Development Department, proposed a two to three-year process to study and act on them. At the Council's request, the City Manager appointed a Citywide Growth Management Advisory Committee (see page four for membership) composed of community residents, business people, and representatives of the city's major institutions to advise the Department on the appropriate community outreach process and information needed for the rezoning study. This Citywide Rezoning Bulletin - Volume II provides a progress report on the Committee's work with particular focus on height transitions between zoning districts. The major issues to be addressed in the Citywide Growth Management Process are:

- (1) Inclusionary zoning to create affordable housing. This provision, which requires residential developers to include 15% affordable units in their projects, was adopted by City Council in March 1998.
- (2) Limits on infill development and loss of open space in residential areas. A rezoning proposal on this issue, which was illustrated in a previous Bulletin, was introduced to the Council in September and is currently under consideration by the Planning Board and City Council.
- (3) Transition "buffers" where high-density zones meet residential areas. This issue, which is discussed in this bulletin, is currently being studied and will be considered by the Planning Board with the intention to forward a formal zoning proposal to the City Council this winter.
- (4) Modifications in allowed density and uses in commercial districts to promote mixed use and control growth of traffic and other impacts. The Committee will begin to discuss this issue in 1999.
- (5) Following the discussion of appropriate commercial area density, the Committee will take up a number of other items identified for further study.



The zoning district at the Bay Square project required that a transition be made by either lower scale housing or open space along the Green Street frontage. Here, townhouse-scale housing relates to existing buildings across the street.



1000 Mass Ave is in the same zoning district as Bay Square. Here, a park was created along Green Street to meet the requirement for transitions.

Height Transitions Between Zoning Districts

At several locations in the city, current zoning allows the construction of tall buildings overlooking and overshadowing neighboring buildings. While existing buildings in a commercial or residential zoning district may be no taller than a neighboring low scale residence, zoning may allow a significantly taller building to be built in the future, upon redevelopment of a site. Such redevelopment,

if not mitigated by appropriate modulations in height, may introduce a building which starkly overshadows a small scale (e.g. 35' tall) residence.

Progress has been made recently in height control. Up until a few months ago, there were portions of the city with no height limits whatsoever. In September 1997, upon the Planning Board's recommendation, the City Council adopted a 120 foot maximum height for these areas. However, there are areas where this height is still inappropriate.

The CGMAC has worked to identify those areas in the City which present the most likely locations for such transitional conflicts. The Committee has also discussed locations where existing regulation makes such conflicts unlikely.

Use Transitions

Extreme height contrasts are not the only conflicts which can occur where residential districts abut non-residential districts. Commercial properties can sometimes introduce impacts due to noisy equipment, floodlights, dumpsters, or unsightly outdoor storage. Apart from these "mechanical" impacts, there may be issues around hours of operation, traffic, or the behavior of visitors or patrons.

The possible conflicts described above and perhaps others are "use" conflicts. Zoning changes might help deal with some of these issues; working with city staff, the Committee intends to address these during the study process. Reforms in other city regulations (the noise ordinance, health code, etc.) might also be appropriate.

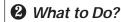
Criteria for Identifying Areas Needing Better Height Transition Rules

In its deliberations regarding transitions, the Committee first asked which areas are most important to address. It then identified areas where small scale residential development is adjacent to any potentially tall building, whether commercial, industrial, or institutional.

The Committee also identified areas of lesser concern. First, there are portions of the city in which the height differences between adjoining districts are relatively small, with only 2 or 3 stories (20 or 30 feet) of difference. Second, there are many areas in which existing regulations provide sufficient protection. Such areas may have special height and setback regulations addressing non-residential uses next to residential uses. There are other cases where strict controls are imposed by historic districts, such as Neighborhood Conservation Districts. Third, there is less concern about height differences between two commercial districts. In this case, impacts would not generally affect residential uses.

In summary, the following criteria are suggested: Consider new regulations at smallscale residential district boundaries if there are substantial height differences with adjoining zoning districts unless

- The difference is mitigated by existing regulations.
- · There is stable common ownership.
- Redevelopment is unlikely.



The Committee hopes to ensure that any new regulations affect only those areas needing more controls, and do not unduly affect areas where there are no significant problems.

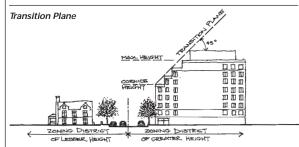


In general, when the requirements of a zoning district are changed, everything within that district is subject to the same rules. To affect only targeted areas within a district, transition overlay districts can be introduced. This tool allows the underlying zoning to remain, while modifying only the area needing attention. For instance, two blocks of a large C3 district could have transition requirements superimposed, while leaving the rest of the district unchanged. Such an overlay district could contain any of the techniques discussed on the facing page: setbacks, transition planes, buffers, transition zoning districts, and overlay zoning districts.

Understanding Zoning Options for Transitions




When lots which allow taller and larger buildings adjoin lots which only allow smaller ones, establishing yard setbacks is often effective in providing a reasonable transition between them. Setbacks can be useful between buildings of differing height both within a zoning district or between differing zoning districts. Often, in the Cambridge Zoning Ordinance, the larger the building, the greater its required setback from its property line. Also illustrated is a landscaped buffer which may be required in a setback.



Where a zoning district which allows taller buildings adjoins another district which allows shorter ones, a sloping transition plane can be an effective tool to limit the impacts of those taller buildings on the adjoining smaller ones. The adjacent diagram illustrates a 45 degree sloping plane, starting at an established cornice height, which sets back the height of the upper floors of the taller building so as to minimize its impacts on its neighbors. This transition plane technique is currently used, for example, in the Harvard Square Overlay District and Parkway Overlay District.

Transition Zoning Districts



A Transition Zoning District is another technique to provide a gentle, rather than abrupt, transition between a zoning district which allows only small-scale homes and an adjacent one which allows significantly taller buildings. To accomplish this transition, a new zoning district is established between the two districts.

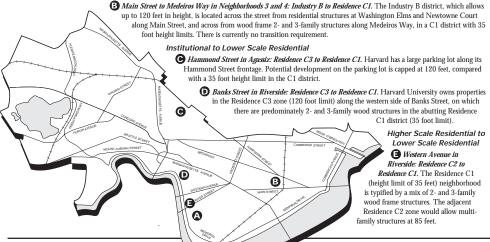
Priority Areas These are the Committee's ideas . . . What are yours?

Transition Locations:

The Committee initially identified the following priority transition locations. Each of these locations is an area where low density districts abut zoning districts which allow significantly taller buildings.

Commercial to Lower Scale Residential

② Putnam Avenue and Pleasant Street in Riverside and Cambridgeport: Office 3 to Residence C. This residential area is characterized by a mix of 2- and 3-family wood frame structures with a few masonry multi-family buildings; the Residence C height limit is 35 feet. The Office 3 district includes the Polaroid property, which has a very large development potential. Heights have recently been capped at 120 feet, but there is no transition requirement that heights be lower near the residential district boundary.





П

COMMITTEE MEETINGS

All meetings of the CGMAC are open to the public. Meetings are held at 57 Inman Street from 5-7 p.m. on the first Wednesday and third Thursday of each month.

E-MAIL

Send comments via e-mail to sdash@ci.cambridge.ma.us

WEB PAGE

The CGMAC web page is accessible through the CDD web site on the City of Cambridge home page at www.ci.cambridge.ma.us

FAX

Please send us your thoughts at fax number 349-4669

PHONE

Contact Stuart Dash at 349-4640

CABLE T.V.

See us on Channel 3

Public Meetings

PLEASE COME! **Public Meeting** on Transition Zoning

Wednesday, December 2nd, 1998 at 7pm

Cambridge Senior Center 806 Mass Avenue

PLEASE COME! **Public Meeting** on The Big Picture

Wednesday, February 3rd, 1999

at 7pm Cambridge Senior Center 806 Mass Avenue



FRANCIS H. DUEHAY

Vice Mayor Anthony G Alluccio

City Councillors
KATHLEEN B ORN

HENRIETTA D AVIS KENNETH E. REEVES SHEILA T. RUSSELL MICHAEL S ULLIVAN TIMOTHY TOOMEY, JR. KATHERINE T RIANTAFILLOU

> City Manager ROBERT W. HEALY

Deputy City Manager RICHARD C. ROSSI

Citywide Growth Management Advisory Committee BLAKE ALLISON, 159 Mt. AUBURN St. DALE BLANK, GENETICS I NSTITUTE

LARISSA BROWN, 42 MADISON AVE.

PHILIP DOWDS, 48 BANKS ST. ALERED DUSSI ART ASSOCIATES FRED FANTINI, 4 CANAL PARK ALIAN JONES, ATHENAEUM GROUP TANYA IATRIDIS, HARVARD PLANNING AND REAL ESTATE GENEVA MALENFANT, 75 HENRY ST. Brendan Noonan III, CAMBRIDGE CHAMBER OF COMMERCE JOHN PITKIN, 18 FAYETTE ST. TERRANCE REGAN, 327 PEARL ST. SUSAN SCHLESINGER, CITY OF CAMBRIDGE COMMUNITY DEVELOPMENT ROBERT SIMHA, MIT PLANNING OFFICE SILVIA URRUTIA, 287 HARVARD ST.

41 Orchard St. Rear **CDD Project Staff**

PAMELA WINTERS

Susan S Chlesinger,
ASSISTANT C ITY M ANAGER
R C OMMUNITY D EVELOPMENT BETH R UBENSTEIN,
ACTING ASSISTANT CITY MANAGER
FOR COMMUNITY DEVELOPMENT LESTER BARBER,
DIRECTOR OF LAND USE & ZONING

ROGER BOOTHE, DIRECTOR OF URBAN DESIGN CLIFFORD COOK PLANNING INFORMATION MANAGER

STUART DASH, DIRECTOR OF COMMUNITY PLANNING

ROBIN SHORE, GRAPHICS DIRECTOR ELAINE THORNE, ASSOCIATE PLANNER

Project Consultants

LARRY B LUESTONE,
BLUESTONE G ROUP CHRIS C HADBOURNE 131 Mt. Auburn Street PHILIP B. HERR, 447 CENTRE STREET, NEWTON

Next Steps

PLANNING BOARD/CITY COUNCIL

Beginning in January 1999, the Planning Board will hold hearings on any proposed transition zoning changes. A Planning Board recommendation will go to City Council for a hearing in late spring 1999.

Cambridge - What Kind of City: Continued from page 1 residents, civic organizations, businesses, and institutions. A meeting on December 2, 1998, will give an update of where the Committee has been and where it is going, with an emphasis on its recent work on height transitions between zoning districts. A meeting on February 3, 1999, will focus on a "visioning" session to look at the broader question of what the overall image of the city should be.

1

What's in the Backyard Rezoning Proposal?

Now under consideration by the Planning Board and City Council, the proposed backyard zoning changes include:

- · reduced densities in the city's low-scale residential districts
- enhanced open space requirement, including a new provision that some portion be unpaved
- increased rear yard setbacks while allowing for modest additions to existing residences.

It's your turn!

The Community Development Department and Citywide Growth Management Advisory Committee would like to know your thoughts on the issues discussed in this publication. Please send us your comments on issues and your concerns regarding the future growth of our city. Write your response here (feel free to attach additional pages if you need to) and mail it to: Stuart Dash, Community Development Department, 57 Inman Street, Cambridge, MA 02139 Telephone 349-4640, Fax 349-4669, E-Mail: sdash@ci.cambridge.ma.us