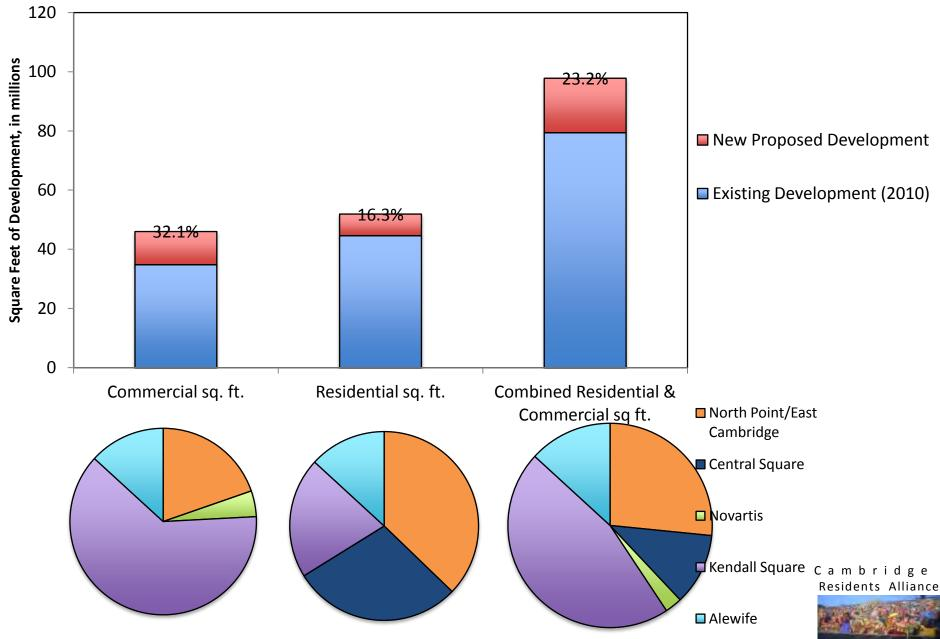
The Burdens of Increased Traffic in Cambridge Streets and Transit Lines

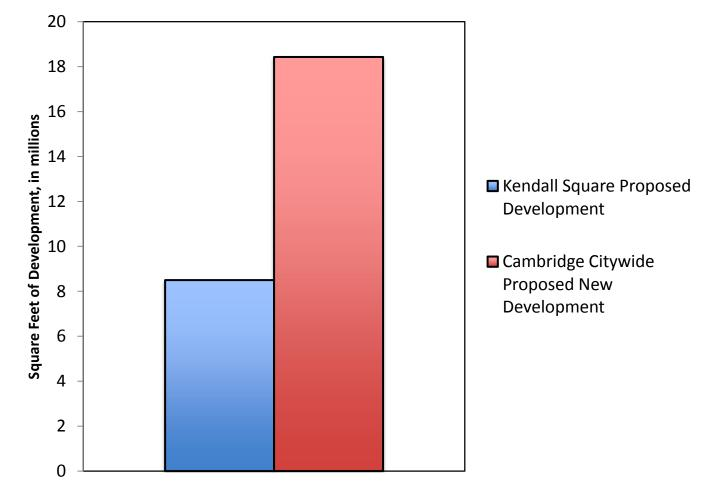
- The economic health of many companies, universities and hospitals depends on the ability of staff to get to and from work efficiently.
- The quality of life of residents depends on their ability to travel through and across the city efficiently to do their routine tasks, including childcare drop-off and pick-up, shopping, attending meetings, and other affairs.
- The dangers to school-age children going to and from school, as well as to and from after school sports and programs, will increase.
- The health burden on residents due to air pollution from idling cars, buses, and trucks will increase.
- The noise levels in our streets will increase.
- The quality of riding the T will sharply decline with increasing frequency of having to stand in packed trains and wait on crowded platforms.



New Development Over Existing Development, with Percent Increase (Top), and New Development Location Breakdown (Bottom)

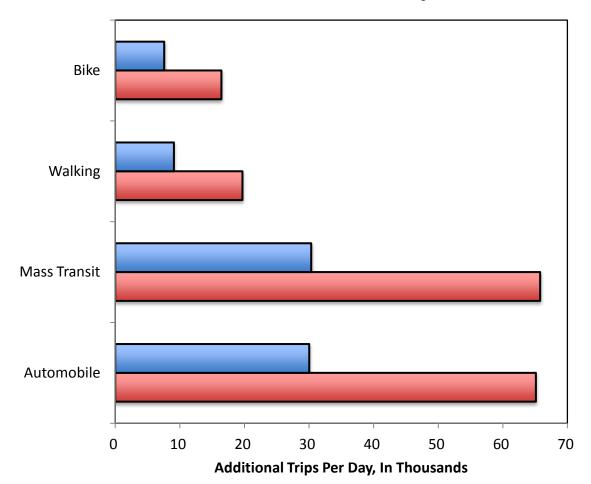


Kendall Square Proposed Development Compared to Total Citywide Plans





Transportation Impact From Proposed Cambridge Development Plan



New Daily Trips Into Cambridge Due To Kendall Square Proposed Development

New Daily Trips Into Cambridge Due To Citywide Proposed Development, Scaled By Kendall Square Estimates (by 2.168)

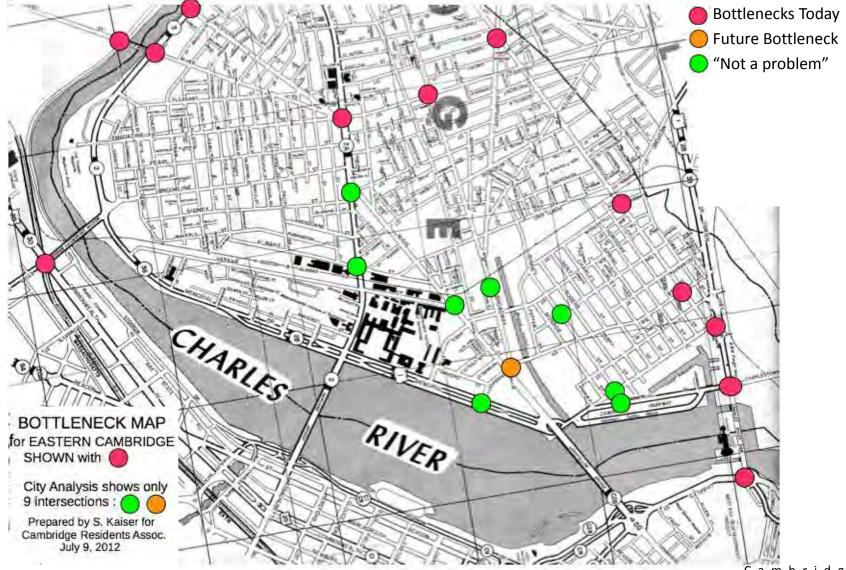


Intersections Studied by City Consultants for the Kendall Square and Main Street Area

K2C2 Study Area Intersections Total of nine intersections examined New development considered is from Kendall and Main Street Only No new development is included at Central Square No traffic bottlenecks are considered KEND BLL MIT Charles



Expanded View of Cambridge Traffic Problems



C a m b r i d g e Residents Alliance



Most Congested Cities In North America

Rank	Previous year	City	Delay in minutes per hour driven in peak period	Rank	Previous year	City	Delay in minutes per hour driven in peak period
1	1	Los Angeles	40	14	19	Chicago	21
2	2	Vancouver	34	15	10	New York City	22
3	5	Miami	29	16	13	Calgary	11
4	12	Seattle	35	17	16	Philadelphia	20
5	6	Tampa	28	18	20	Dallas-Fort Worth	22
6	9	San Francisco	33	19	14	Boston	19
7	4	Washington	30	20	25	Baltimore	20
8	18	Houston	32	21	22	Riverside	19
9	3	Toronto	31	22	24	Phoenix	18
10	15	Ottawa	39	23	8	Edmonton	13
11	11	Atlanta	27	24	26	St. Louis	15
12	7	Montreal	30	25	23	Detroit	14
13	17	San Diego	24	26	21	Minneapolis	16

MOST CONGESTED CITIES IN NORTH AMERICA

SOURCE: TomTom

ROBERT S. DAVIS/GLOBE STAFF

C a m b r i d g e Residents Alliance

