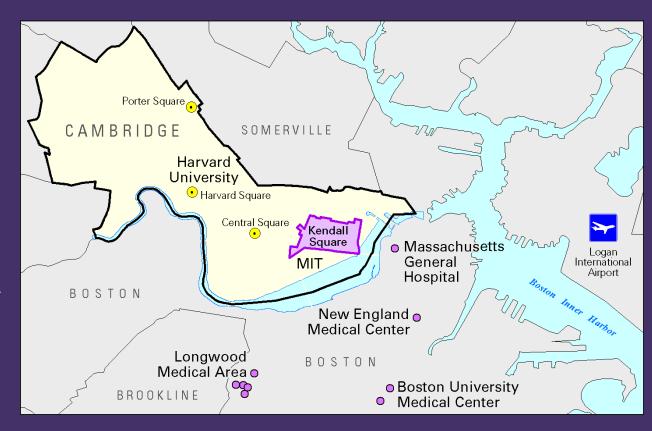
Kendall Square Advisory Committee Planning and Development Background

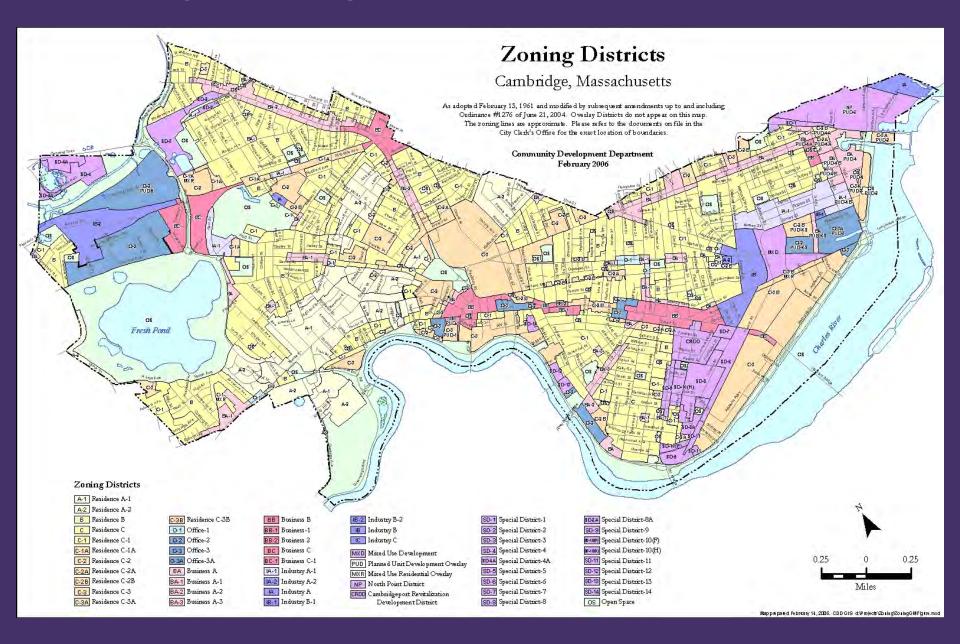


Cambridge Basics

- •6.25 sq mi
- •100,000 residents, 150,000 workers
- •Harvard and MIT, 100 other institutions
- •6,700 subsidized living units, One house just sold for \$10 million
- •1 million sq ft of development every year for the last 20 years




Cambridge Zoning Map



Cambridge Strategy

Create flexible, multi-purpose plans for formerly industrial areas

- •Diverse population in good housing
- •Reduce auto dependency
- •System of accessible parklands
- •Healthy economic base with vital and distinctive retail



E Cambridge 1975-1990

(East of Kendall Sq)



University Park 2004

(West of Kendall Sq)

