KENDALL SQUARE PLAN THIRD ST/BROADWAY/MAIN ST

City of Cambridge – TP&T, DPW, CDD

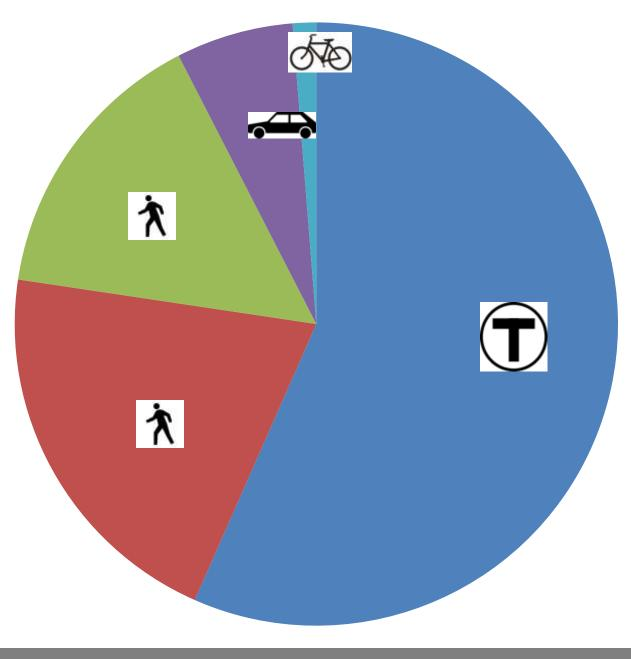
Planning Board Meeting

Sep 11, 2012



All plans for Kendall Square call for an active and vibrant Point Park and Main Street





Goal: Active, vibrant, multi-modal street

- High quality experience for pedestrians & cyclists.
- Transit accommodation.
- Third St to Main St connection.

Transit -- Bus, MBTA, Primary Shuttles (4,500)

Pedestrians Along Main (1,650)

Pedestrians Across Main (1,200)

Vehicles on Main (500)

Cyclists on Main (100)

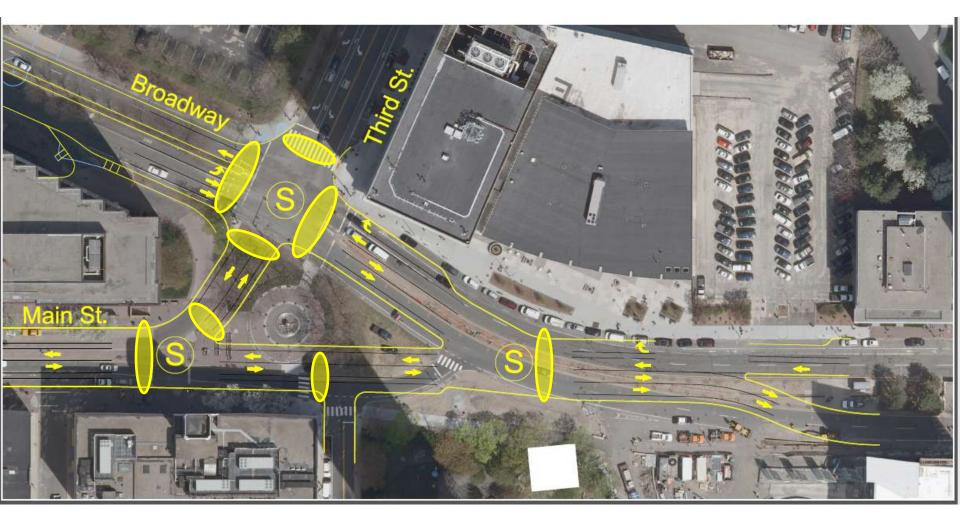
Main Street Users

PM Peak Hour

KENDALL SQUARE







Crosswalks

Rough Layout of cbt Plan



Lose planted median

Intersection would likely require 3 traffic signals.

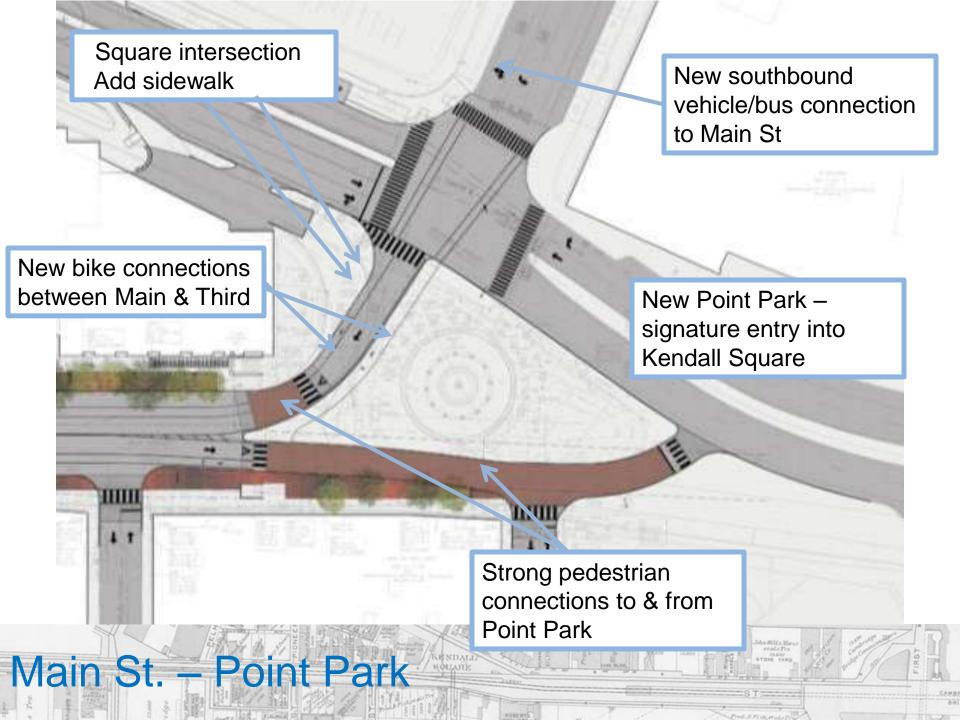
Point Park would be reduced by nearly 1/3 (15,000 sq ft to 10,700 sq ft) & would be surrounded by 2-way traffic and traffic signals on all 3 sides.

Corner would need to be pulled back to accommodate turning movements

H

H

j





Wide sidewalks & bike lanes, enhanced transit, improved connections to Point Park & Third St



2010 Vehicular LOS – C 2030 Enhanced TDM LOS - D

option 1B

2010 Vehicular LOS - D 2030 Enhanced TDM LOS - D Add Longfellow to Main Left Turn LOS - F



option 2

2010 Vehicular LOS – D 2030 Enhanced TDM LOS - F option 3

2010 Vehicular LOS - F 2030 Enhanced TDM LOS - F





