

COMPREHENSIVE PLANNING FOR TROLLEY SQUARE AND SHERIDAN SQUARE



North Cambridge Stabilization Committee Cambridge Community Development Department June 1995

<u>PRESENTED TO:</u> Cambridge City Manager Robert W. Healy

Cambridge City Council Mayor Sheila Russell Kathleen Born. Vice-Mayor Councillor Henrietta Davis Councillor Francis Duehay Councillor Anthony D. Galluccio Councillor Kenneth E. Reeves Councillor Michael Sullivan Councillor Timothy Toomey, Jr. Councillor Katherine Triantafillou

Cambridge Planning Board Paul Dietrich, Chair Carolyn Mieth, Vice Chair Alfred Coho Scott Lewis Hugh Russell Hugo Salemme William Tibbs

CREDITS:

North Cambridge Stabilization Committee Subcommittee for the Comprehensive Planning for Trolley Square and Sheridan Square Kathy Leman, Chair Norman Boucher Michael Brandon Joe Joseph Carolyn Mieth

Community Development Department Project Staff Stuart Dash, Project Manager, Director of Community Planning Susan Schlesinger, Assistant City Manager for Community Development

Additional Participating Staff Lester Barber, Land Use and Zoning Director *I*. Roger Boothe, Urban Design Director Richard EasIer, Transportation Director Ieanne Strain, Economic Development Director Lauren Preston, Deputy Director for Traffic, Parking & Transportation Sue Clippinger, Director of Traffic, Parking & Transportation

For a full list of those who participated in the workshops or meetings held during the study process, see Appendix I.

Comprehensive Planning of Trolley and Sheridan Square November 25, 1996

TABLE OF CONTENTS

INTRODUCTION
TROLLEY SQUARE -ISSUES AND PERSPECTIVES
I. TROLLEY SQUARE -TRAFFIC, PARKING AND TRANSPORTATION
II. TROLLEY SQUARE -TROLLEY YARD SITE -RESIDENTIAL USE
III. TROLLEY SQUARE -COMMERCIAL USE
IV. TROLLEY SQUARE -URBAN DESIGN, OPEN SPACE AND ZONING15
V. HISTORIC ENHANCEMENTS IN TROLLEY SQUARE
SHERMAN SQUARE -ISSUES AND PERSPECTIVES
I. SHERMAN SQUARE -TRAFFIC, PARKING AND TRANSPORTATION
I. SHERMAN SQUARE -TRAFFIC, PARKING AND TRANSPORTATION
II. SHERMAN SQUARE -RESIDENTIAL USE
II. SHERMAN SQUARE -RESIDENTIAL USE

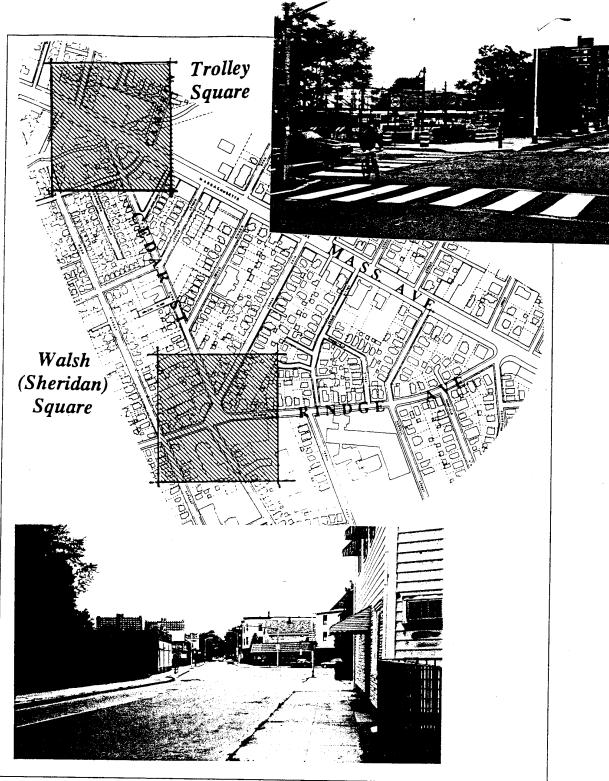
Comprehensive Planning of Trolley and Sheridan Square November 25, 1996

Introduction

Though seemingly lacking in visual prominence, Trolley and Sheridan Square are in fact key areas with respect to the future development of North Cambridge. Their location puts them at the corners of the old 18th century ox pasture formed originally by Massachusetts Avenue, Rindge Avenue and Cedar Street While neither square is presently the site of enormous activity, this study will explore the important roles that each square should play in the area's future. These squares are also wholly within the neighborhood, unlike Porter Square, which is shared by other neighborhoods in Cambridge and Somerville. Planning for these squares presents a unique opportunity for North Cambridge residents to address not only concerns related to these locations, but also an opportunity to influence the future character of these neighborhoods.

The comprehensive planning of Trolley and Sheridan Square was a recommendation of the 1991 North Cambridge Neighborhood Study and was later requested by the North Cambridge Stabilization Committee (NCSC) in 1992. In 1986, the Trolley Square area was included as part of the <u>North Massachusetts Avenue</u> <u>Urban Design/Land Use Study</u> by Wallace, Floyd, Associates in 1986. This study led to the establishment of the North Massachusetts A venue Overlay District in the City of Cambridge Zoning Ordinance, and to the rezoning of much of North Massachusetts A venue. The recommendation of the Neighborhood Study and the NCSC to look at both Trolley and Sheridan Square in greater depth was in effect the next logical step with regard to these earlier efforts. In the winter of 1993, the Community Development Department (CDD) and (NCSC) initiated a comprehensive planning process.

After a series of initial meetings and the creation of the Subcommittee for the Comprehensive Planning of Trolley Square and Sheridan Square (the Subcommittee), a public meeting was held to solicit community comment, ideas and a vision for the squares. During 1993 and the spring of 1994 the Sub-committee and CDD, working with the participation of numerous residents and businesspeople, met to discuss the issues concerning each square and to make recommendations addressing areas of concern. This report will discuss those issues and recommendations which resulted from that process.



Trolley Square and Sheridan Square - Study Areas


Trolley Square -Issues and Perspectives

The Trolley Square area is defined in the North Massachusetts Avenue Urban Design/Land Use Study as extending along Massachusetts Avenue from Shea Road to Washburn Avenue. It is still best known as the site of the trolley barns that formerly provided space for storage and repair of the areas earliest streetcars. Originally dominated by cattle related industries, the area along Massachusetts Avenue extending in either direction from the trolley barns has seen a variety of uses over time. Nevertheless it has rarely established a strong commercial or residential identity. Possible transfer of the furthermost triangular parcel (see map- Trolley Site) from the MBTA to the City of Cambridge presents the North Cambridge community with an opportunity , however, to make recommendations as to the ultimate disposition of this parcel with an eye towards a range of benefits to the neighborhood.


Unfortunately, the potential development of the Trolley site is impaired due to unknown levels of hazardous waste in the soil. Although the MBT A had arranged to sell the land for a nominal amount to the City of Cambridge in exchange for land taken during the Alewife T station construction, the City , finding itself unable to ascertain the level of hazardous waste on the site, was unwilling to assume ownership. As was discussed early and often in the meetings for this process, the possibility of developing this site must be preceded by the resolution of the hazardous waste/ownership issues still outstanding. The uses discussed for this site in this report are intended to encourage the ultimate cleanup and full utilization of the site.

Against this backdrop of uncertainty concerning the ultimate disposition of ownership the Subcommittee solicited recommendations for the square.

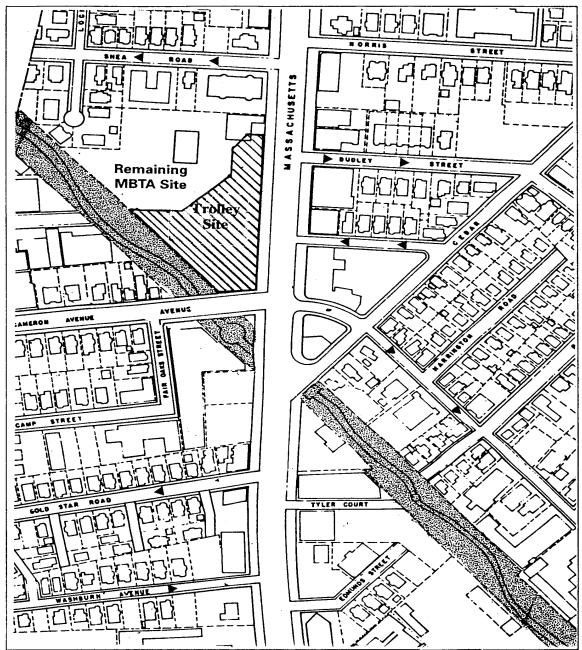
5



Open area of the Square



Downtown image of some of the square.



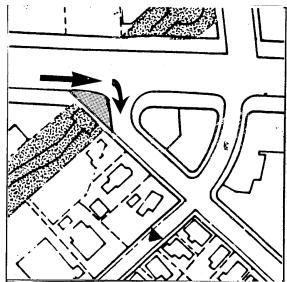
Trolley Square - Study Area

I. Trolley square -Traffic, Parking and Transportation -The most important goal identified by participants was to make Trolley Square more pedestrian-oriented, with supporting private and public uses. The following recommendations were made (see map following page, for "Traffic, Parking & Transportation Issues" A & B):

- A. Improve Pedestrian safety The number of allowed vehicular turns at the intersections affecting
 - Trolley Square combined with the normal difficulty of crossing four lanes of traffic creates particular difficulty for pedestrians.
 - 1. Improve an crosswalks (e.g. "zebra" striping);
 - 2. Improve the crosswalk at Dudley St and Massachusetts Avenue;
 - 3. Improve Linear Park crossing signs;
 - 4. Improve sidewalk lighting;
 - 5. Repair sidewalks around Trolley Yard site;
 - 6. Add warning signs for bicyclists to be alert for pedestrians, esp. elderly and children.
- B. Improve the Connection to Linear Park -While this park is an outstanding
 - amenity to the area, it is easy to miss as one travels through Trolley Square
 - 1. Increase the visibility of the Linear Park crossing of Massachusetts Avenue <u>without</u> encouraging inappropriate and random pedestrian crossing (e.g. stripes that delineate where the park crosses but are clearly not pedestrian crossing markings).
 - 2. encourage more intergroup participation (e.g. bikes and pedestrians) to plan for more efficient multiple uses.
- C. <u>Improve Traffic Safety</u>-Numerous traffic and safety issues were discussed during these meetings.

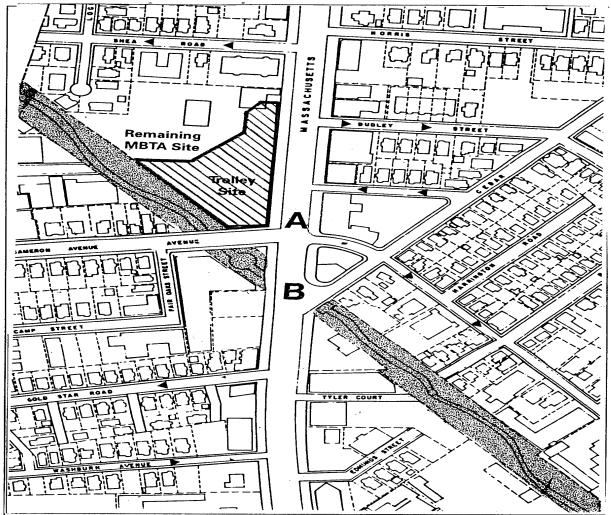
Observations:

- Drivers proceeding north on Massachusetts Avenue have their vision blocked by overgrowth when turning onto Cameron Avenue;
- 2. The left turn onto Cameron Avenue from Massachusetts Avenue is difficult;
- 3. The right turn from Cedar onto Massachusetts Avenue is difficult;
- 4. Traffic safety while entering or exiting driveways between Trolley Square and Clarendon Street is Impaired.
- 5. The volume of through traffic onto Goldstar Road is excessive.



Right turn from Mass. Ave. to Cedar Street


6. Vehicles making right turns onto Cedar from Massachusetts Avenue are hazardous to pedestrian/bicycle traffic at this intersection.



Traffic, Parking & Transportation Issues

Recommendations

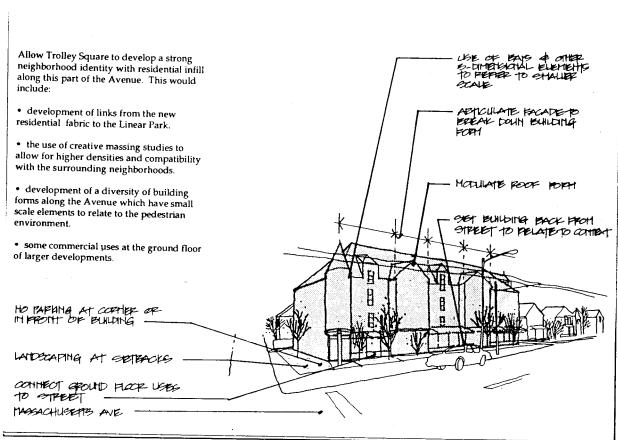
- 1. Make the left turn from Massachusetts Avenue onto Cameron Ave. easier, by increasing the green arrow interval.
- 2. Make the right turn onto Massachusetts Avenue from Cedar Street easier; consider using public land at the corner to improve the angle of this turn.
- 3. Reduce through traffic onto Goldstar Road.
- 4. Increase the enforcement of the "No Right Turn on Red" regulation at this intersection, and increase the difficulty for making fast right turns onto Cedar from Massachusetts Avenue by changing the configuration of the turn (see detail. This will also improve pedestrian crossing safety at this intersection.
- 5. Increase enforcement of No Parking areas to improve visibility at all side streets exiting and entering onto Mass. Ave.
- D. <u>Include Public Review in Roadway Changes</u> -Changes in neighborhood roadways most often have impacts on a variety of neighborhood activities and are more likely to be well considered if informed by neighborhood comment. Any substantial changes made by the City to the layout of the roadways in these areas, (such as changes in lane number, Linear Park crossing, turning lanes or new signals) which are not safety related should be subject to community review. Particular concern should be paid to the concern of abutters.



9

II. Trolley Square. Trolley Yard Site. Residential Use -The Trolley Yard site will, because of its prominent location, establish an important housing segment in North Cambridge, and therefore will be important for its example beyond its size. Any housing on this site will also be important to the success of small retail in the square.

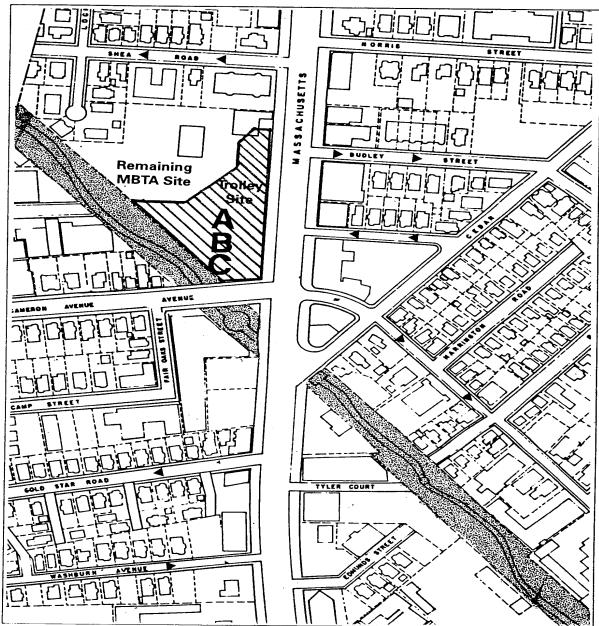
The following recommendations are made :



Development Strategy - Trolley Square Site

- A. <u>Housing types.</u> The trolley square site is large enough to allow for a variety or mix of housing types, some of which may not be practical on smaller sites. These include:
 - 1. mixed income;
 - 2. age grouping;
 - 3. alternative living arrangements:
 - a. congregate housing;
 - b. co-housing;
 - 4. variety of tenures:
 - a. rental; c. co-operative
 - b. ownership; d. rent-to-own

Comprehensive Planning of Trolley and Sheridan Square 10 June 14, 1995

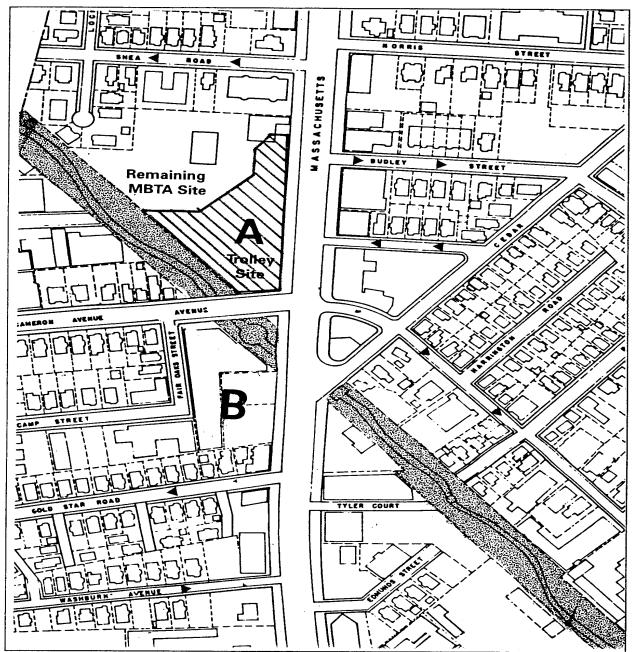


Residential Use Issues - Trolley Square

- B. <u>Hazardous waste remediation</u>. The Trolley Yard site may require substantial hazardous waste remediation for residential use. While full utilization of the site is a critical element for the development of Trolley Square, the Committee recognizes that a range of uses may be more appropriate given the potential for hazardous waste. The Committee recommends that discussions be initiated with the MBTA to determine hazardous waste remediation requirements.
- C. <u>Community Meeting Room</u> The North Cambridge neighborhood would benefit appreciably from a medium sized community building similar to the Newtowne Club of decades past. While space is available at locations elsewhere in North Cambridge (Gately Shelter, Senior Center), there is no prominent location dedicated specifically for community use on Massachusetts Avenue. Recommendation: Set aside a portion of any new building for use as a mid-size community meeting room. This might be accomplished by creating a community space as an amenity to a residential or mixed use.
- D. <u>Interim Actions</u>-While the Subcommittee recommends immediate steps be taken to resolve the hazardous waste issues on the site, there are a number of interim actions which would represent significant improvement for those who live and work in this area, including:
 - 1. Regular clean up of rubbish and debris which accumulates in this lot;
 - 2. Do not allow unauthorized parking of passenger or construction vehicles;
 - 3. Improve the appearance of the lot through basic landscaping along the edges of the lot, and with a new fence.

- III. Trolley Square -Commercial Use -The commercial strength of Northern Mass. Ave. has waned since its transition from cattle related business to streetcar suburb. Trolley Square, however, as the longstanding site of the trolley car barns, has played an important role in the public life of North Cambridge. As the crossing point of the railroad line (now Linear Park) on Massachusetts Avenue, this location can be seen as having the potential to become a commercially vibrant location.
- A. <u>Complementary commercial.</u> Since commercial development at Trolley Square is not well established, it is important to recognize the critical role that any development of the Trolley site will play in determining the quality of commercial activity in the square. While the committee does not foresee or encourage the establishment of a major commercial area at Trolley Square, commercial uses which will complement existing businesses would be a valuable addition to the area. This Committee therefore makes the following recommendations:
 - 1. The trolley square site should complement <u>existing commercial space in the area</u> rather than adding significant commercial space to the square;
 - 2. Discourage late night activities. Ensure that safety and residential compatibility issues are addressed <u>before</u> development occurs;
 - 3. Allow only low-impact early evening activities, e.g. ice cream parlor, neighborhood restaurant; not bars or night clubs.
 - 4. Establish a more consistent commercial area along Massachusetts Avenue with space for edge activities on the street;
 - 5. Consider a portion of any commercial building for a community use, such as a mid-size meeting room. This might be accomplished by:
 - a. creating an evening community space which also functions daily as a commercial use area; or,
 - b. an outdoor plaza which also could function as an outdoor meeting area.
 - 6. During any development planning, specifically identify existing parking capacity as well as projected needs.
 - 7. Require any open or public space component of a private development to be linked to the Linear Park.
 - 8. A police service center (currently under consideration) would support both the community and commercial strengthening of the square.
- B. Consider the site at 2431 Mass. Ave. (former Middlesex Building) as an important potential development site in the square

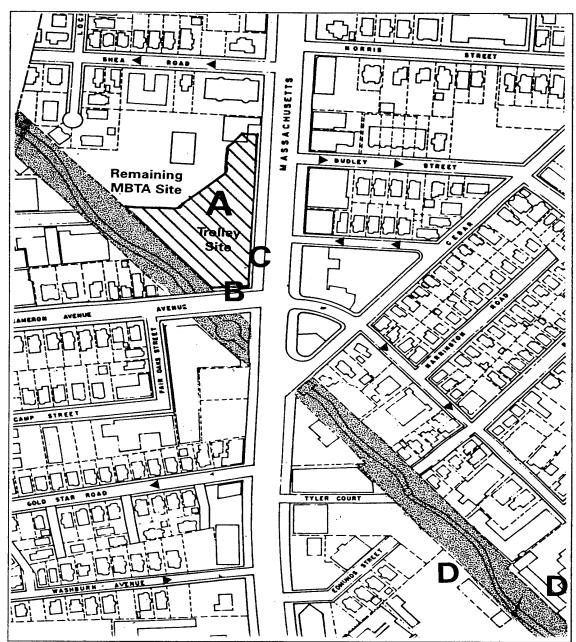
Comprehensive Planning of Trolley and Sheridan Square 13 July 12, 1995



Trolley Square - Commercial Area

- IV. Urban Design, Open Space and Zoning Presently Trolley Square is an automobile dominated area which creates incompatibilities with other transportation modes, such as bicycles and pedestrians. Although Linear Park crosses Massachusetts Ave. here, no clear urban design exists to improve the use and enjoyment of the square for any of these users. The development of the Trolley Yard Site has the potential to either increase the existing automobile oriented character or to redirect its character toward a more pedestrian oriented community area, through the improvement of bicycle access, and the establishment of a complementary urban design direction for public and private facilities. Development should be consistent with the North Massachusetts Avenue Guidelines (as incorporated into the City of Cambridge Zoning Ordinance). This Committee therefore makes the following recommendations:
 - A. <u>Provide a Mix of Uses</u> A mix of commercial, residential and institutional uses at this location would serve the community as a lively central focus, and support commercial establishments which could strengthen the square's pedestrian aspect
 - B. <u>Integrate Linear Park</u> For any development of the Trolley Yard site, make the edge along Massachusetts A venue and the comer of Massachusetts A venue and Cameron a continuation/complement to Linear Park, with trees, sitting areas, etc. Improve the connection of Linear Park to Massachusetts Avenue with:
 - 1. better visual linkages (such as brick surfacing) and;
 - 2. better pedestrian and bicycle access.
 - C. <u>Support Pedestrian Activity</u> The primary advantages of increasing pedestrian activity include greater safety, ability to support neighborhood businesses and support for an improved residential/commercial balance. Increase the pedestrian "friendliness "of the square, by:
 - 1. adding street trees and flowers to the streetscape;
 - 2. adding benches at specific locations around the square.
 - 3. encouraging the use of awnings on stores;
 - D. <u>Rezone the Industrial A-1 zoning district</u> which extends from Massachusetts Avenue to Clifton St. on both sides of the park to be consistent with surrounding uses.

Comprehensive Planning of Trolley and Sheridan Square 15 July 12, 1995



Trolley Square - Urban Design, Open Space & Zoning

V. **Historic Enhancements to Trolley Square** -Northern Massachusetts Avenue, as a portion of the famous route for William Dawes' warning to the colonists of the British Army's advance, and the site (now Pemberton Market) of the 1st Colonial Army Field Hospital, is certainly a strong candidate for historic enhancement The local history of Cambridge and North Cambridge should be better represented at Trolley Square.

A. <u>Use the Trolley Yard Development for historic enhancement</u> There are many ways a development at the Trolley Yard site may be used as a vehicle to convey the history of the square, integrating, where possible, into public and private development, for example: historic panels/friezes on building exteriors depicting its former use as the areas most fertile farmland, tanneries and carriage factories, blacksmith shops and civil war encampment

B. Encourage the adoption of historical motifs in the design of retail or residential development


C. Connect Trolley Square to the rest of North Cambridge by developing a walking tour system of historical markers connected to the rest of the neighborhood and the city as a whole.

1. The existing markers in North Cambridge along Massachusetts Avenue which could be used for such a foot trail include:

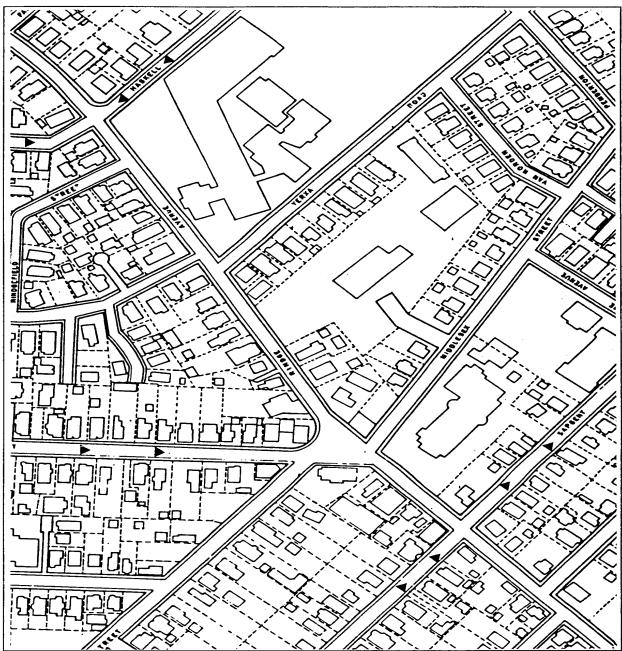
- a. Cooper-Davenport Tavern, 1991 Massachusetts Avenue
- b. Porter's Cattle Market Hotel, 1974 Massachusetts Avenue (lost, replacement scheduled)
- c. Porter Square History Station at Porter Station Plaza
- d. Battle Road granite marker installed about 1880 at 2156 Massachusetts Avenue
- 2. The markers which are planned for installation by the Historical Commission in the Trolley Square area include:
 - a. Cambridge Poor Farm, 45 Matignon Avenue
 - b. Camp Cameron, Massachusetts and Cameron Avenue
 - c. Second Town Poorhouse, Harvey Street at Cedar Street
 - d. Streetcar Barns, 2369 Massachusetts Avenue
 - e. Newtowne Club, 5 Davenport Street
 - f. Tannery Brook, Churchill Street and Muller Avenue
 - g. Walden Street Cattle Tunnel, Walden Street at B&M Railroad.
 - h. Watson's Corner, Massachusetts Avenue and Russell Street
 - i. Trotting Park, corner Dudley Street and Cedar Street
 - j. Rand Estate, Massachusetts Avenue at Porter Square Shopping Center

Sheridan Square -Issues and Perspectives

Sheridan Square (also known as Walsh Square) is the neighborhood square of North Cambridge, immortalized as Barry's Corner by the late U.S. House Speaker Thomas P. (Tip) O'Neill. While not on Massachusetts Avenue, it has become the second most heavily traversed area of North Cambridge. Despite this fact, its commercial viability has remained impaired. Sheridan Square is contained within the largest residential area of North Cambridge, and has, over the years, been the site of small neighborhood stores and gathering places. Most recently, however, Sheridan Square finds itself perched somewhat uncomfortably as a neighborhood square with "big time" traffic. Along with a marked increase in institutional use it is this conflict and the desire to see it function more safely for neighborhood residents and for pedestrians and automobiles travelling through the square which drew it to the Subcommittee's attention. In short, its character as a neighborhood square needs to be enhanced.



Comprehensive Planning of Trolley and Sheridan Square June 14, 1995



Sheridan Square - Study Area

I. Sheridan Square -Traffic, Parking and Transportation Sheridan Square presents a consistent picture of speeding cars, undefined traffic patterns and increasing traffic volumes from small institutions in the neighborhood, including the M.E. Fitzgerald School, the Muscular Therapy Institute (leasing from St. Johns), St. John's School and the Notre Dame Church and school (presently serving as the temporary home of the Haggerty School). Additionally, truck traffic going to and from Portland Stoneware adds heavily laden eighteen wheeled trucks to the traffic mix 24 hours per day. Parking, as elsewhere in much of Cambridge, is in short supply. The net result of these problems are diminished pedestrian and auto safety; parking shortage conflicts; noise; and, gridlock at rush hour. The Sub-committee therefore makes the following recommendations:

A. <u>Reduce cut-through traffic</u> during the a.m. and p.m. rush hour. Re-time the light at Sherman Street to reduce the length of the green interval on Rindge Ave.

B. Increase pedestrian safety:

1. Install a full traffic signal with pedestrian walk signals in Sheridan Square, which would:

a. reduce the attractiveness of cutting through Sheridan Square for auto traffic; and,

b. add to pedestrian safety .

2. Install crosswalk stanchions or signs that read "State Law- Yield to Pedestrians in Crosswalk".

3. Increase police enforcement and improve visibility entering and driving through the square;

4. Use a change in surface (texture, stripes) to alert traffic entering/exiting the square.

C. Reduce traffic on Cedar Street and Harvey Street:

1. Make the turn onto Cedar and Harvey Street from Massachusetts Avenue less attractive:

2. Consider reducing the traffic on Harvey Street during rush hours, by limiting access during rush hours;

3. Increase the enforcement of the "No Right Turn on Red" regulation at this intersection, and increase the difficulty for making fast right turns on to Cedar from Massachusetts Avenue by changing the configuration of the turn.

D. Reduce speeding on Rindge Avenue and Cedar Street:

1. Increase police enforcement of speed limits;

2. reduce the speed limit on Cedar Street from 30 to 25 mph;

3. Increase the length along Rindge Ave. which is designated as a school zone, and reduce the speed limit during school hours.

E. Assist Portland Stoneware in the relocation of their business, and:

- 1. Enforce all traffic regulations currently in effect for trucks;
- 2. Establish limits on truck travel during the time period from 11 p.m. to 7 a.m.

Comprehensive Planning of Trolley and Sheridan Square 20 July 12, 1995

- F. <u>Improve Sheridan Square Configuration</u> The Committee further submits the following criteria for Sheridan Square Reconfiguration. Any change in the roadway should:
 - 1. Strengthen Rindge Ave. residential quality, by:
 - a. increasing pedestrian crossing safety;
 - b. reducing the volume of traffic;
 - c. reducing the speed of traffic;
 - d. increasing the utilization of public transportation.
 - 2. Support neighborhood business, by:
 - a. accounting for business parking needs;
 - b. increasing pedestrian safety throughout the square;
 - 3. Rationalize school and church related traffic, including morning and afternoon bus/parent traffic;
 - 4. Increase the parking if consistent with existing City Ordinances, and consider the relative impact on parking for existing areas of business
 - 5. Develop a more workable plan for snow plowing and removal.

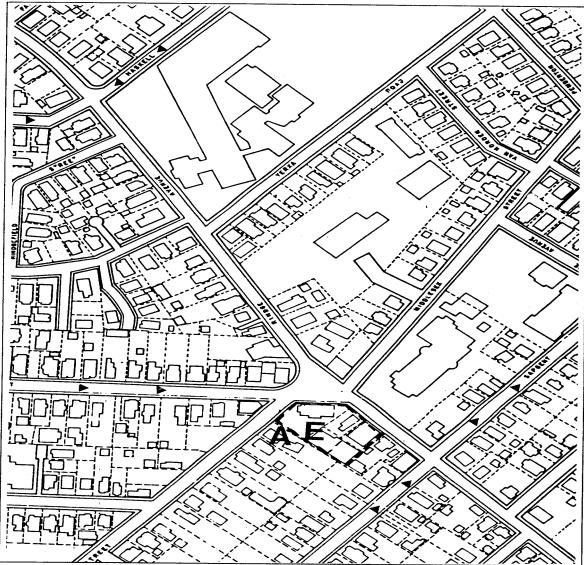


Intersection Diagram - Sheridan Square

- II. Sheridan Square -Residential Use The Sheridan Square area really is surrounded by a well established residential neighborhood, whose residents brought much of the interest for improving the square to this comprehensive study. There was one notably unique issue for residential use during the work of this Sub-committee -a pair of seriously dilapidated buildings at 63-63R Cedar Street These buildings had been eyesores for years, and they became a public health hazard due to raccoon infestation. With the building now demolished, the importance of the use and design of any development on this lot to the image of Sheridan Square compels the Sub-committee to make special recommendations regarding this relatively small lot The 63-63R Cedar St. site should be considered a significant site for residential development for the following reasons:
 - the parcel, deep with narrow street frontage, resembling the typical 18th century farm lot shape, is the same as many of the lots in the area. This has prompted many concerns about separate development of the rear portion. Therefore;
 - such development, since it affects a significant visual open space of the • rear of these lots, may set an important precedent
 - as this lot is adjacent to the commercial area of Sheridan Square, it will affect the visual and residential feel of the square.
- the history of the lot and the subsequent demolition of the deteriorating buildings, makes this a development of wider concern to the neighborhood.

This Committee therefore makes the following recommendations:

- A. Support High Quality development. In the development of the 63-63R Cedar Street lot encourage a high quality design to promote long-term ownership;
- B. Give preference to North Cambridge families in need of affordable housing;
- C. Balance the need for cost effectiveness with the issues noted above, in particular the potential value of developing the rear of the lot against the potential amenity of spacious backyards throughout the wider neighborhood;
- D. Consider architectural configurations that enhance and blend historically with adjoining structures.



Sheridan Square - Residential & Commercial Recommendations

III. Sheridan Square - Commercial Use Sheridan Square is presently a mixed use area with a weak commercial component, traffic and pedestrian safety problems, and little parking. Sheridan Square could have a stronger <u>neighborhood</u> commercial presence, with proper attention given to improved parking, traffic and pedestrian use. This Committee therefore makes the following recommendations:

- A. <u>Support Small Businesses</u> Work with the Community Development Department to assist property owners to support appropriate neighborhood business (e.g. small bakery, convenience store) location into this area. e.g. develop an RFP for business location in Sheridan Square.
- B. <u>Maintain Restriction on Fast Food</u> Do not allow "fast food" restaurants, e.g. "luncheonette" -yes, "McDonalds" -no.
- C. <u>Restrict Automobile Oriented Businesses</u>-Given the very significant vehicular limitations and the already busy intersection of Sheridan Square, auto-oriented businesses or other businesses which increase destination traffic should be discouraged.
- D. <u>Do not allow uses which have significant late ni1!ht activity</u>-The proximity of residences surrounding Sheridan Square make it likely that businesses requiring . late night operation would cause unwelcome disturbances to many residents.
- E. <u>Maintain the current Business A-1 and Residential B zoning districts.</u> -The Sub-Committee considered the idea of expanding the Business A-1 to surrounding parcels in the square. While this would be consistent with some of the present uses (which are now non-conforming), the committee did not want to establish additional commercial area here which might add to traffic and safety problems.

Comprehensive Planning of Trolley and Sheridan Square July 12, 1995 IV. **Sheridan Square - Urban Design, Open Space and Zoning** Sheridan Square has succumbed partially, over the years, to the pressures of increasing traffic and random commercial development. The qualities which make a neighborhood square still visible, however, may yet be lost through inattention to urban design, and by not capitalizing on open space and zoning changes that can still be made. To direct those changes so that Sheridan Square may develop favorably as more of a neighborhood square rather than a traffic thoroughfare, the Sub-committee recommends the following considerations:

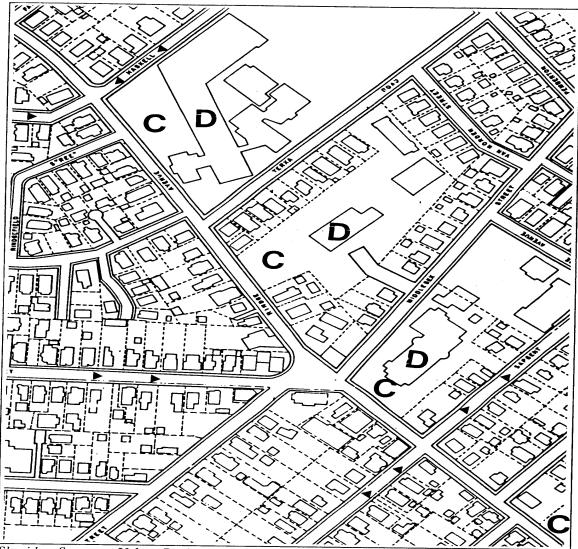
A. <u>Increase the pedestrian "friendliness" of the square.</u> Though mostly pedestrian in character, Sheridan Square has become dominated by through traffic of automobiles and trucks, making the area confusing and somewhat hazardous to pedestrians and automobiles alike. Therefore:

1. Encourage the use of awnings on stores;

2. Add street trees and flowers to the streetscape without compromising the visual safety of the square for automobiles.

- 3. Do not add seating areas.
- B. <u>Reconfiguration</u> Changes to the configuration of the intersection, and the addition of commercial space have the potential of supporting the existing character of the square or redirecting its character toward a more pedestrian friendly neighborhood area. Therefore:
 - 1. Change the texture of the street in the square to make drivers aware that they are entering a pedestrian zone.
 - 2. Make changes to the configuration of the square as previously noted in Section I.F. -Transportation.
- C. <u>Maintain Open Space Around Square</u>-Sheridan Square currently is at the center of an unusual urban design configuration of private and public open spaces resulting from the front yards of numerous institutional uses along Rindge Avenue, including the M.E. Fitzgerald School, the Muscular Therapy Institute, the Notre Dame Church, and the Cemetery. These uses are not currently protected as open space, yet they represent an open space amenity to the community .Provide for the continuation of the open spaces along Rindge Avenue through zoning or incentives to secure the benefit of the open space in the Sheridan Square area.
- D. <u>Conduct a Public Works Survey</u> The sidewalk and feeder street system should be reassessed. Visual amenities such as the Fitzgerald School and the Cemetery should be maintained.
- E. <u>Improve Institutional Coordination</u>-Increase the involvement and coordination of the many institutions which surround Sheridan Square with neighborhoods groups to create a. common vision.

Comprehensive Planning of Trolley and Sheridan Square July 12, 1995



Sheridan Square - Urban Design, Open Space & Zoning

Comprehensive Planning of Trolley and Sheridan Square June 14, 1995

V. Sheridan Square -Historic Enhancements The many layers of North Cambridge's rich history should be revealed and utilized to complement any revitalization. The square itself had been the point of intersection of several significant access ways for over three centuries. During those years Sheridan Square had been the touch point for the area's oldest cemetery, the City's only trotting track, common pasturage for the City's draught animals and the gathering place for a former U.S. House Speaker's boyhood acquaintances. It has always hosted a variety of unique activities ancillary to the development of the City of Cambridge.

Recently, the City's Historical Commission, with the funding of the North Cambridge Stabilization Committee, has approved the manufacture of a number of "blue markers," the collective purpose of which is to lay the basis for a local historical foot trail. With its historical identity as a crossroads for a variety of activities over a period of time, Sheridan Square would make an excellent secondary orientation point for the proposed foot trail. Such a designation would aid small businesses as well as reinforce the pedestrian environment.

The existing markers in Sheridan Square which could be used for such a foot trail include:

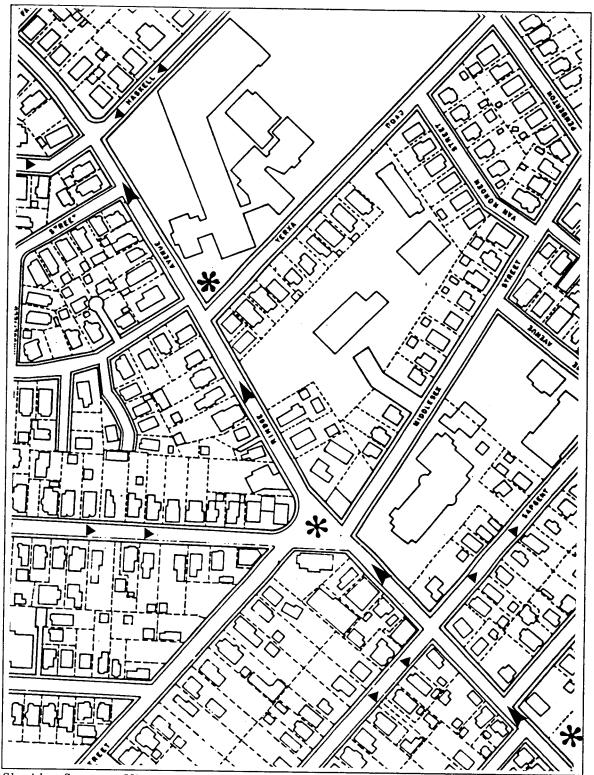
- 1. Abraham Watson House, 181 Sherman Street
- 2. Barry's Comer, Rindge Avenue at Rice Street
- 3. Kidder-Sargent House, 146 Rindge Avenue
- 4. Brick Manufacturing, Rindge Avenue at Jefferson Park

The markers which are planned for installation by the Historical Commission in the Sheridan Square area include:

1. Brick Manufacturing, Jerry's Pit at Russell Field

Comprehensive Planning of Trolley and Sheridan Square July 12, 1995





Sheridan Square - Historic Enhancements

NP\SD-11\T2FINAL4.NC5

Appendix I -Additional Participants

Kate & Andy Andres Themis Borretos Lawrence Burke Peter & Serafina Cignetti **Richard Clarey** Carol & Joe Costello Katie Cusack Ed & Nancy Cyr John Danehy Susan Dillard & Josiah Hoffman Frank Duehay Ricardo Dumont Jean Gibtz Flynn Frameworks/K. Swaim Dottie Giacobbe Joe Grassi Sarah Gruppe Linda Guerrier Marie Guzell Rebecca Hall Alice Harrington Rene Herman Laura Hudet Jerry Howard Michael Impastato Harry Johnston Steve Kaiser Len Katz Malcolm Kaufman Patricia Kinsman Carole Lee **Thomas Lingner** Jed Lowry Ed Macaskill Janet & Gavin Malenfant Berj Manoushagian Richard Marino Joan Martin Kate Mattes Margaret McCaffrey George McCray **Christine McEly** Jim McGrail Shirley & Frank McGrail Don & Dorothy McMath

Jim McSWeeney James Matory G. Moree **Bill Moriarity Robert Morse** Harold Nahigian Martha Older Bill O'Hearn Charles Pave Eran Ranch K. Randel/M. Dunn-Estey Sheila Russell Mary Russell James F. Simpson Mallory Slate Esther & John Splaine Susan Sullivan Vema's Donuts Tom Weed Leonard Whaley Garret Wohl John Yearwood Kevin Yearwood **Dick Yorke**