For more information http://cambridgema.gov/grandjunction

THE
GRANDPROJECT OVERVIEWJUNCTION
PATH1. WHAT IS THE GJ PATH?2. WHY IS IT IMPORTANT?3. NEXT STEPS?

Cambridge Community Development Department

Rendering courtesy of the Friends of the Grand Junction Path

CAMBRIDGE CDD@344

COMMUNITY DEVELOPMENT DEPARTMENT 344 Broodway City of Cambridge Community Development Department

June 11, 2014

For more information, visit: cambridgema.gov/grandjunction

Contact: Jeff Rosenblum jrosenblum@cambridgema.gov

617-349-4615

THE FIRST AND 1. FWHAT IS THE GJ PATH? JUNCTION 2. WHY IS IT IMPORTANT? PATH 3. NEXT STEPS?

Cambridge Community Development Department

Rendering courtesy of the Friends of the Grand Junction Path




344 Broadway

City of Cambridge Community Development Department For more information, visit: cambridgema.gov/grandjunction Contact: Jeff Rosenblum jrosenblum@cambridgema.gov 617-349-4615

June 11, 2014




Graphic courtesy of the Friends of the Grand Junction Path



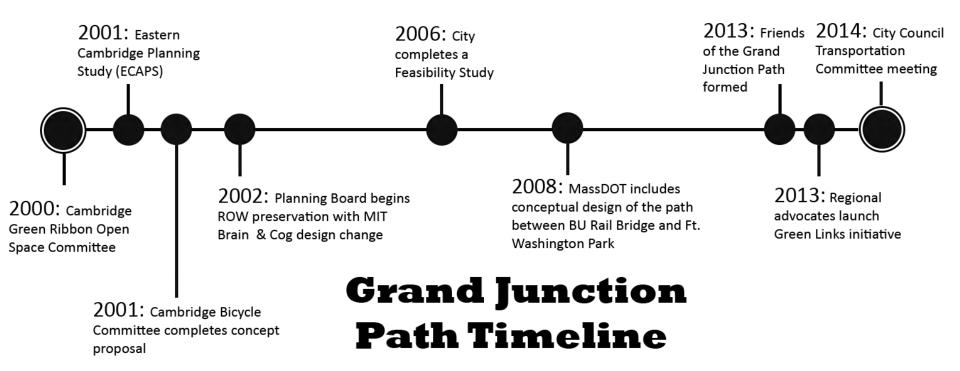
Grand Junction Path and Surrounding Area





Rail with Trail Examples (British Columbia, Seattle WA, Burlington VT)

COMMUNITY DEVELOPMENT DEPARTMENT 344 Broadway






CAMBRIDGE CDD@344 COMMUNITY DEVELOPMENT DEPARTMENT 344 Broadway


Grand Junction Path Aerial and Sections





Section 1: Charles River Crossing






Section 2: Charles River – 250 Feet West of Pacific Street







Section 2 Midpoint Looking Northeast








344 Broadway

Section 3: Near Pacific Street to Main Street MIT Feasibility Study Section

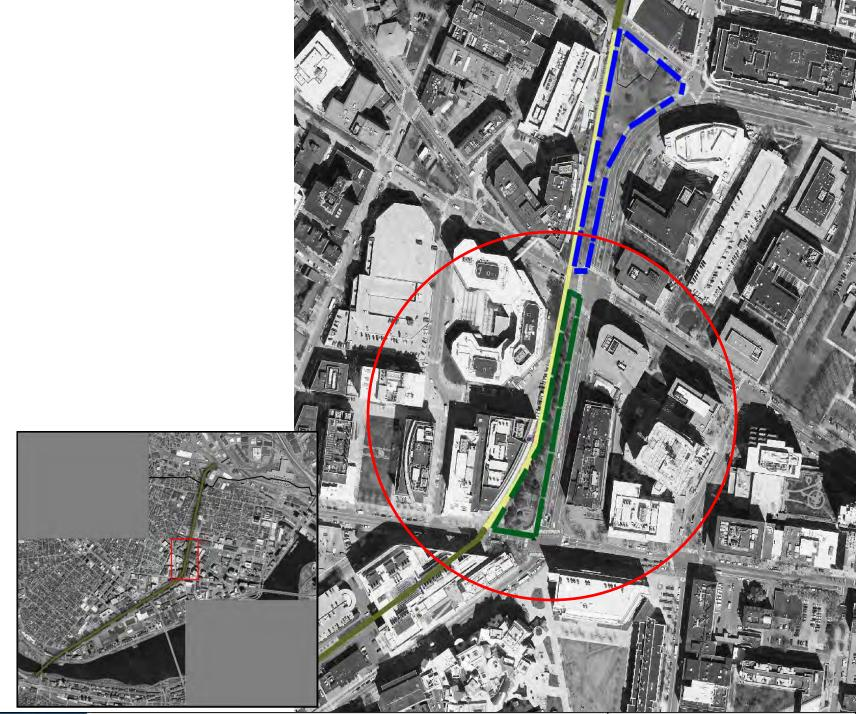







View Looking Northeast from Mass Ave. Toward Main Street








Section 4: Main Street to Binney Street CRA : Galileo Galilei from Main to Broadway

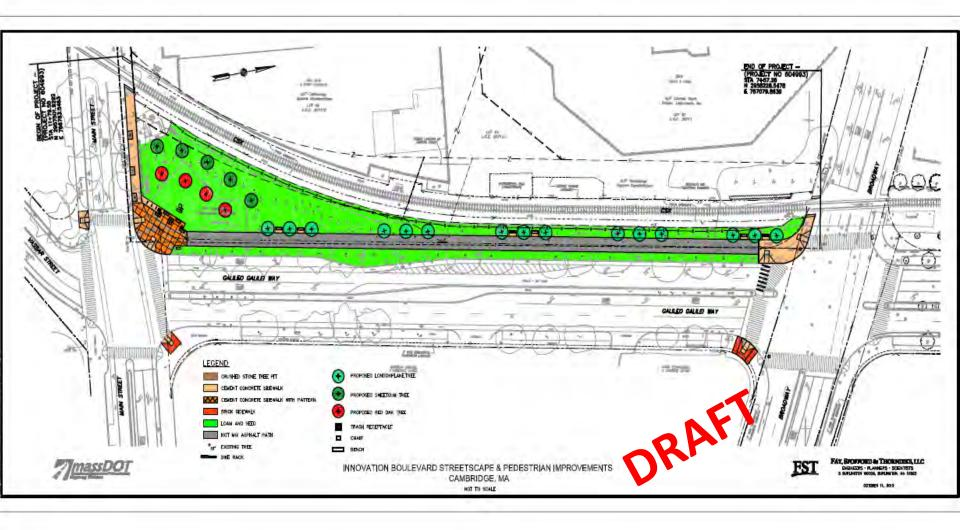






View Looking North from Main St





CRA Open Space Main – Broadway: Construction to begin Fall 2014


CAMBRII

COMMUNITY DEVELOPMENT DEPARTMENT 344 Broadway

Æ

 \mathbf{x}






Section 5: North of Binney Street







View Looking South from Gore St.



THEImage: Constant of the stateGRANDImage: Constant of the stateGRANDImage: Constant of the stateJUNCTIONImage: Constant of the stateJUNCTIONImage: Constant of the stateDateImage: Constant of the stateJunctionImage: Const

Cambridge Community Development Department

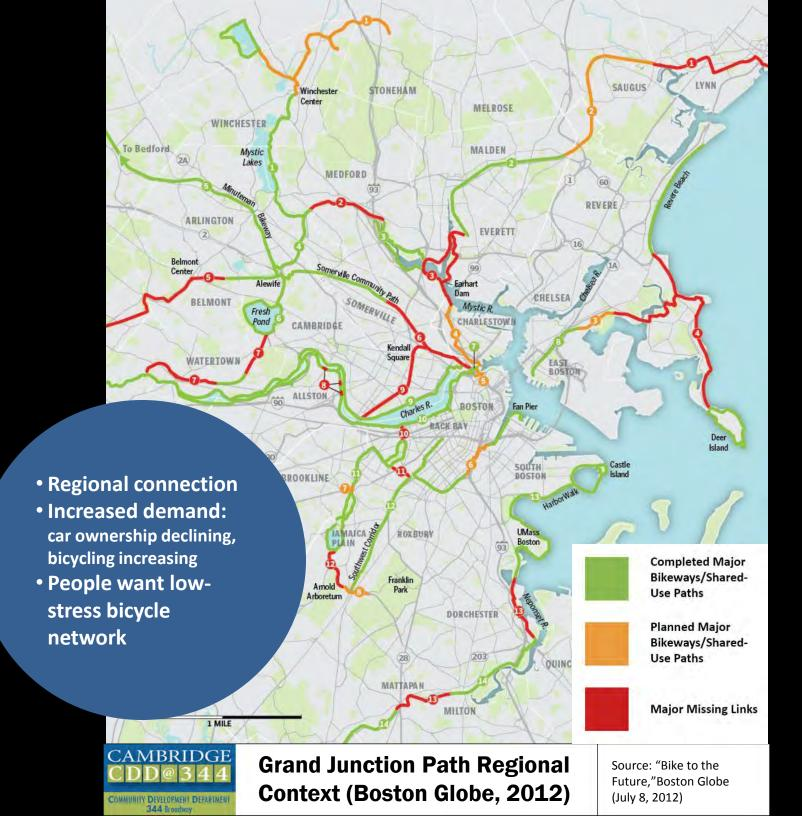
Rendering courtesy of the Friends of the Grand Junction Path

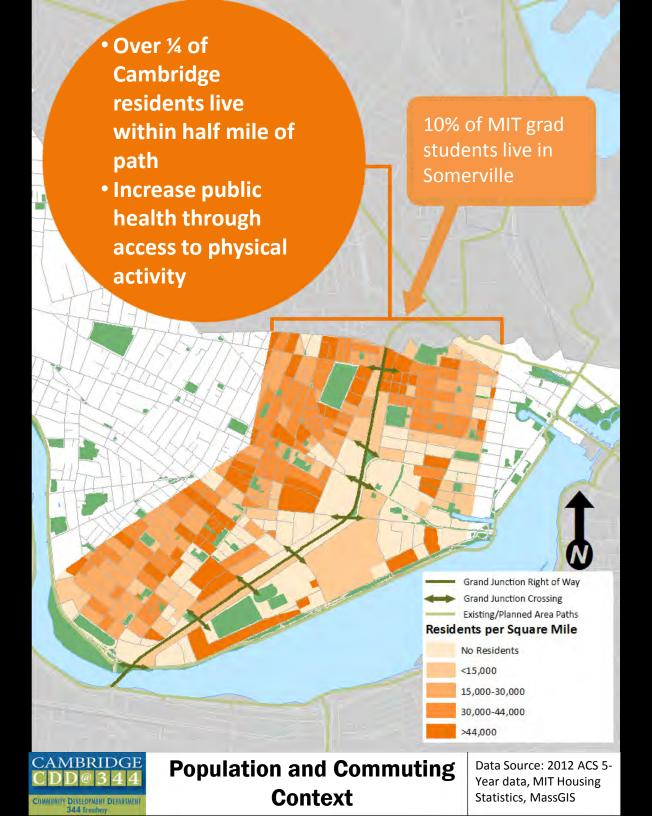
CAMBRIDGE CDD@344

344 Broadway

City of Cambridge Community Development Department For more information, visit: cambridgema.gov/grandjunction Contact: Jeff Rosenblum jrosenblum@cambridgema.gov 617-349-4615

June 11, 2014







THEStoreGRANDI PRWHAT IS THE GJ PATH?JUNCTION2. WHY IS IT IMPORTANT?PATH3. NEXT STEPS?

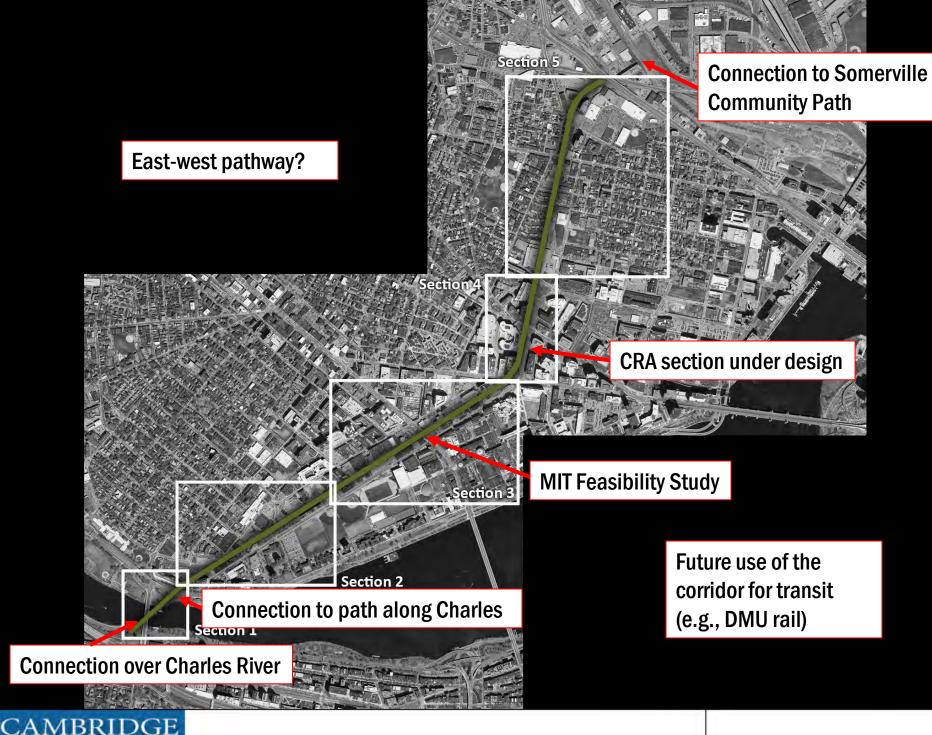
Cambridge Community Development Department

Rendering courtesy of the Friends of the Grand Junction Path

CAMBRIDGE CDD@344

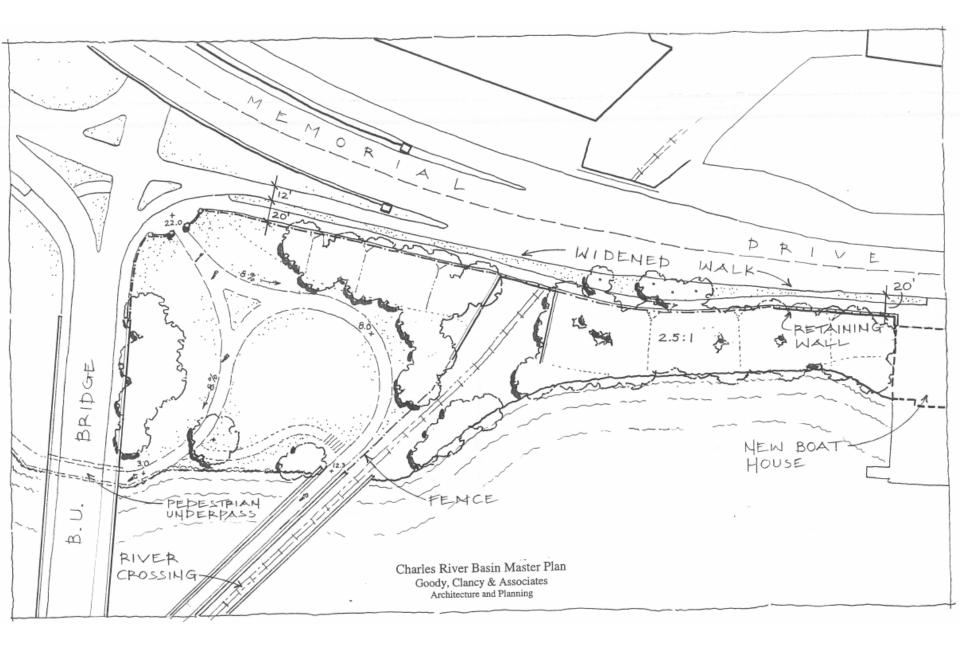
COMMUNITY DEVELOPMENT DEPARTMENT 344 Broodway City of Cambridge Community Development Department For more information, visit: cambridgema.gov/grandjunction Contact: Jeff Rosenblum jrosenblum@cambridgema.gov 617-349-4615

June 11, 2014




CDD@344 COMMUNITY DEVELOPMENT DEPARIMENT 344 Broadway Grand Junction Path Next Steps for Planning

Imagery Source: Mass DOT

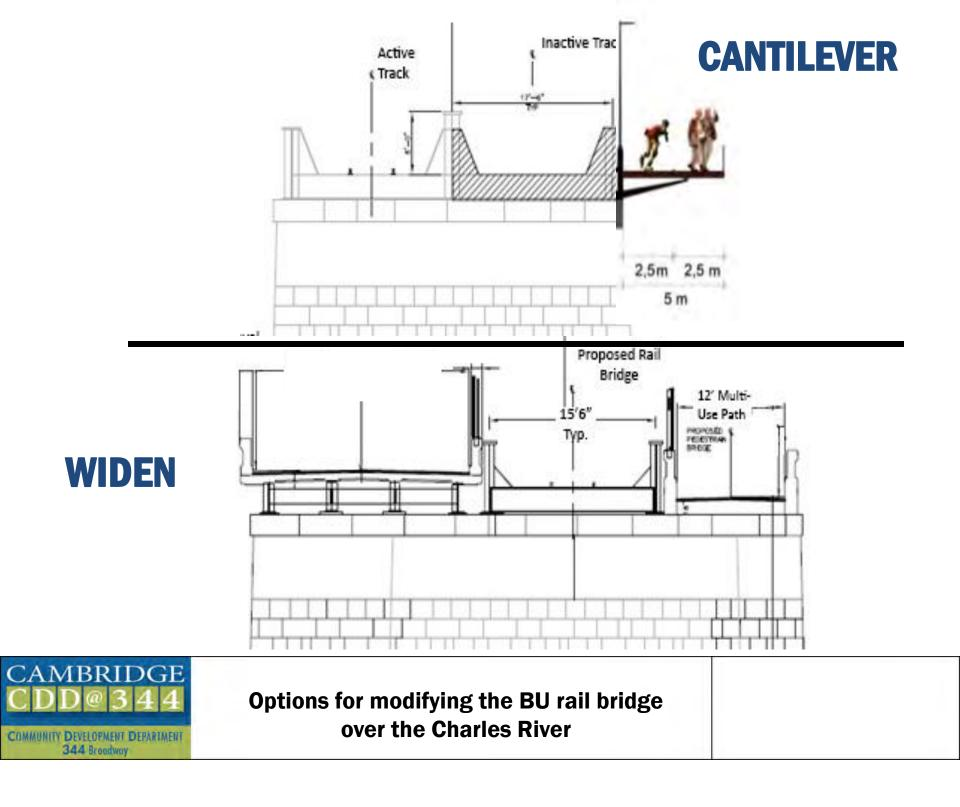


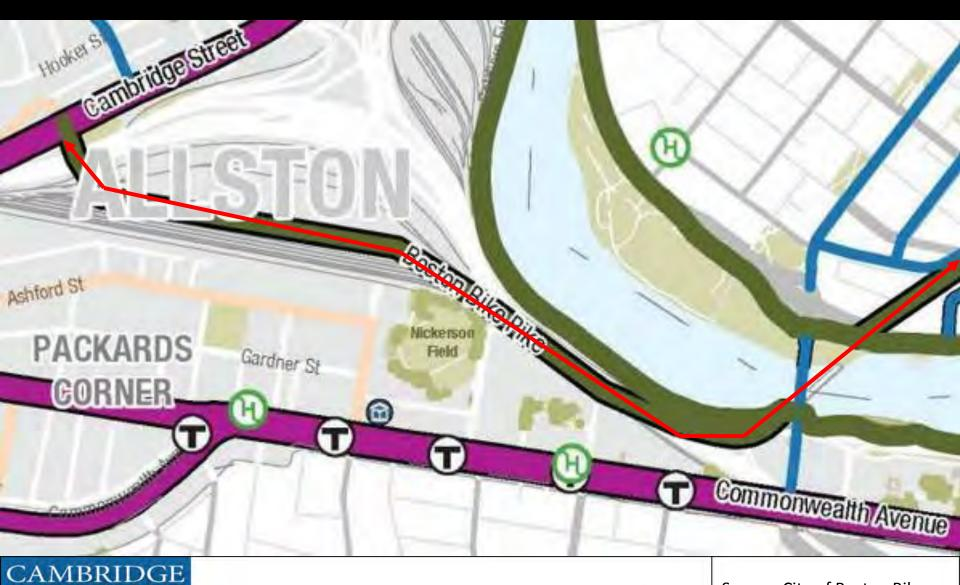






BU Rail Bridge crossing over Charles





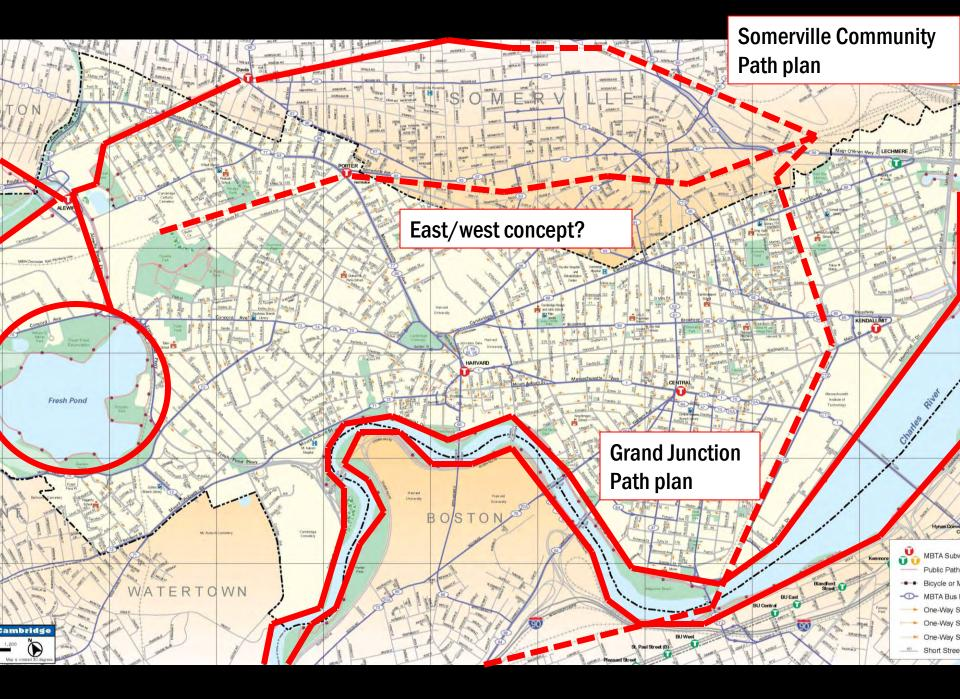
Connection to "Boston Bike Pike"


COMMUNITY DEVELOPMENT DEPARTMENT 344 Broadway Source: City of Boston Bike Network 2030 Plan, People's Pike



CAMBRIDGE CDD@344 COMMUNITY DEVELOPMENT DEPARTMENT 344 Broadway

Connection to Somerville Community Path





East-west Path from Danehy Park to the Grand Junction Path?



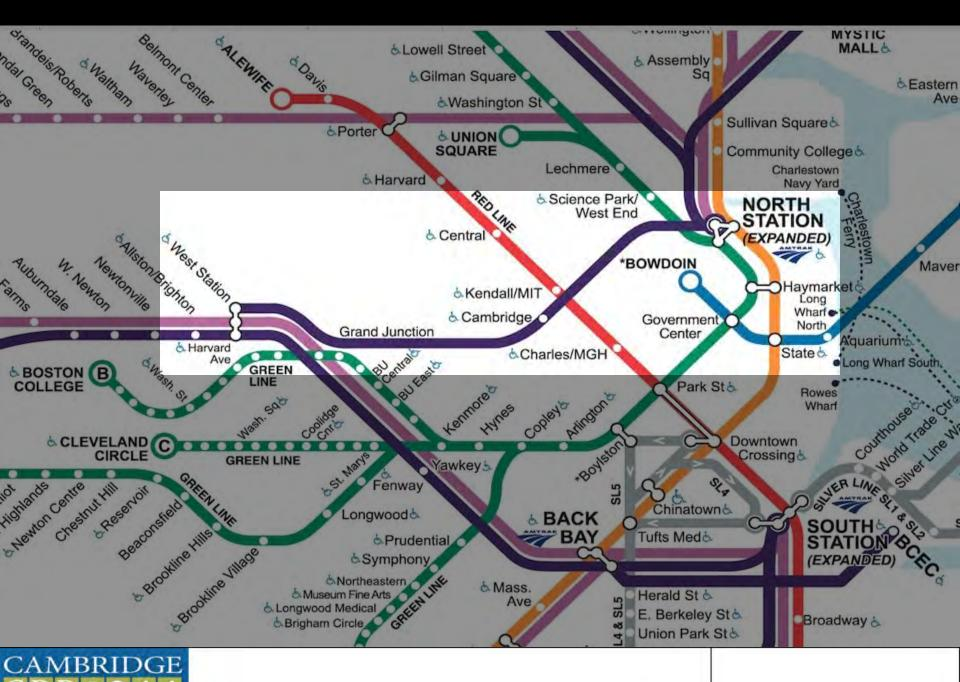
COMMUNITY DEVELOPMENT DEPARTMENT 344 Broadway East/West corridor: Alewife Bike/Ped Study (MAPC, 2009) Shared use path EXISTING CONCEPTUAL



CAMBRIDGE

COMMUNITY DEVELOPMENT DEPARTMENT 344 Broadway **MBTA 2024 Vision System Map**

Source: MBTA FY 2014-2018 Transportation Capital Investment Plan

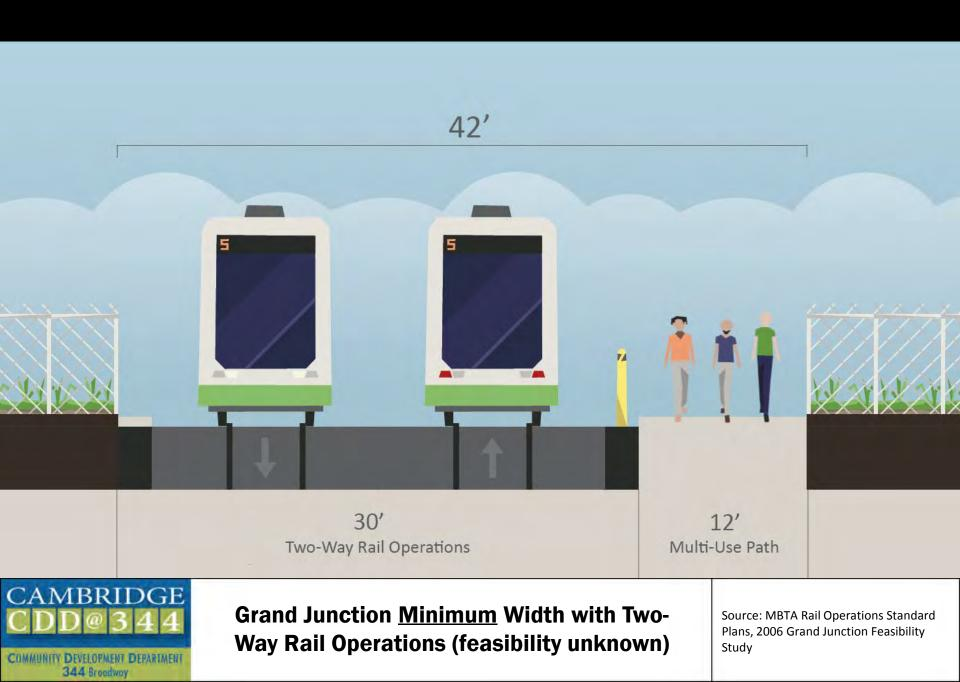


MassDOT DMU transit along Grand Junction

Source: MBTA FY 2014-2018 Transportation Capital Investment Plan

COMMUNITY DEVELOPMENT DEPARTMENT 344 Broadway





For more information http://cambridgema.gov/grandjunction

THE GRAND JUNCTION PATH

Cambridge Community Development Department

Rendering courtesy of the Friends of the Grand Junction Path



344 Broadway

Questions?

E PPO

June 11, 2014

For more information, visit: cambridgema.gov/grandjunction Contact: Jeff Rosenblum jrosenblum@cambridgema.gov 617-349-4615