# Grand Junction Shared Use Path Update and Next Steps

Cambridge City Council, Transportation and Public Utilities Committee Presentation March 25, 2015

### Agenda

- Overview of the Grand Junction Path
- Updates since June 2014
- Next Steps

# Overview of Grand Junction Path

#### Overview of the Grand Junction Path

- Shared use path alongside rail right-of-way, aka Rail with Trail
  - Community path shared by pedestrians and bicyclists
  - Supports bicycling for all ages and abilities












Rail with Trail examples: Seattle (WA), British Columbia, Burlington (VT)

#### Overview of the Grand Junction Path

Regional Context: Connects dense population and key employment centers in Cambridge, Boston, Somerville and beyond via regional pathway system



Graphic courtesy of the Friends of the Grand Junction Path



#### Overview of the Grand Junction Path

#### Regional Connections

- Path network: Community Path, Minuteman, Paul Dudley White river paths, within a mile of the Emerald Necklace
- Connects Green Line, Red, and Orange Line
- Future connection to the new West Station in Allston

#### Local Connections

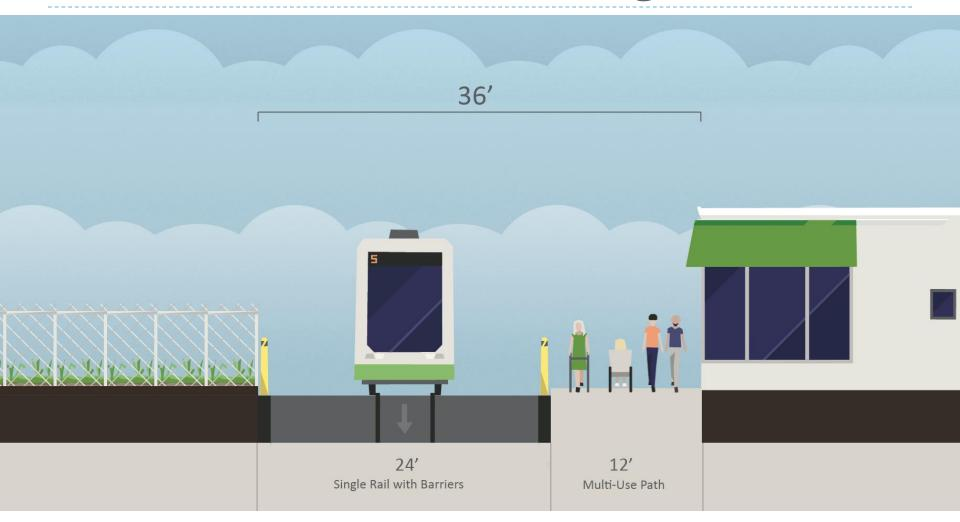
- Recreational areas: for example, Charles River Basin, Magazine Beach, Gold Star Mother's Park, possible direct connection to North Point parkland through the Community Path
- Schools: Kennedy Longfellow School, Morse School
- Local shopping areas: Cambridge Street, Mass Avenue
- MIT
- Kendall Square
- Makes vital connection to Charles River for people in East Cambridge, Area 4, Cambridgeport
- ▶ Over ¼ of Cambridge residents live within half mile



# Segments



# Desirable Dimensions – Single Track

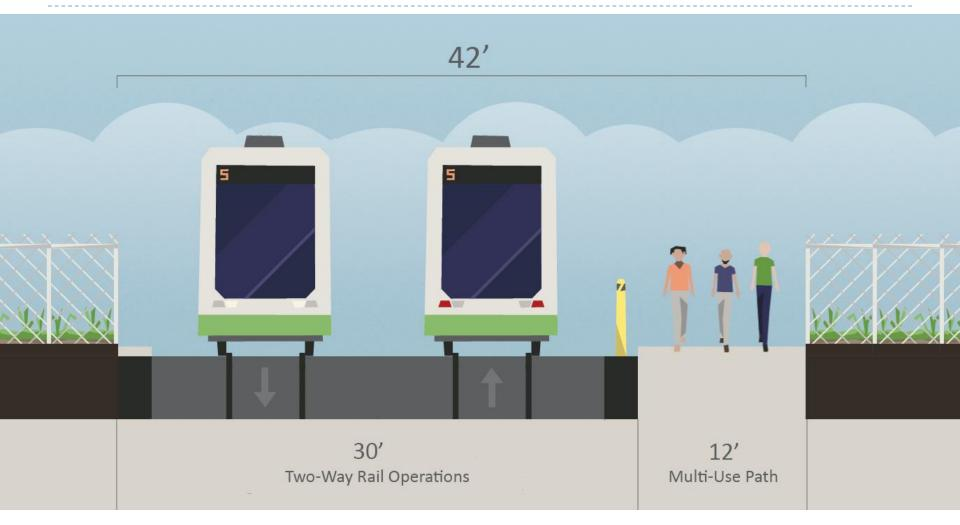


Source: MBTA Rail Operations Standard Plans, 2006 Grand Junction Feasibility Study





#### Minimum Width – Two Tracks

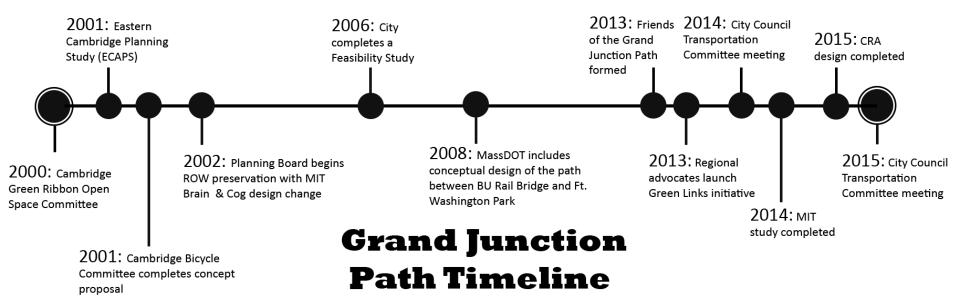


Source: MBTA Rail Operations Standard Plans, 2006 Grand Junction Feasibility Study





### Updated Timeline



# Updates Since June 2014

#### Overview

- North Point / Orange Line (6)
- GLX / Somerville Community Path Connection (6)
- Somerville to Little Binney (5)
- "Pork Chop" (Little Binney to Broadway) (4)
- CRA portion (Broadway to Main) (4)
- MIT portion (3, 2)
- Boston / I-90 Connection (I)
- Zoning Overlay District

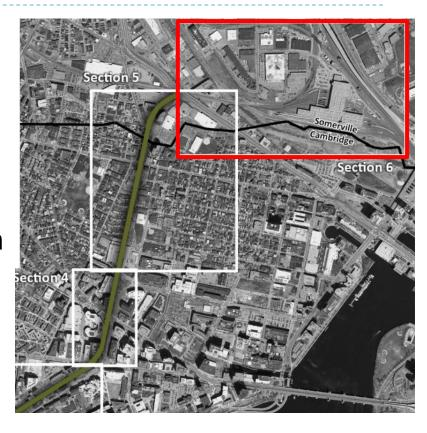
Section 2

Section 1



# North Point / Orange Line

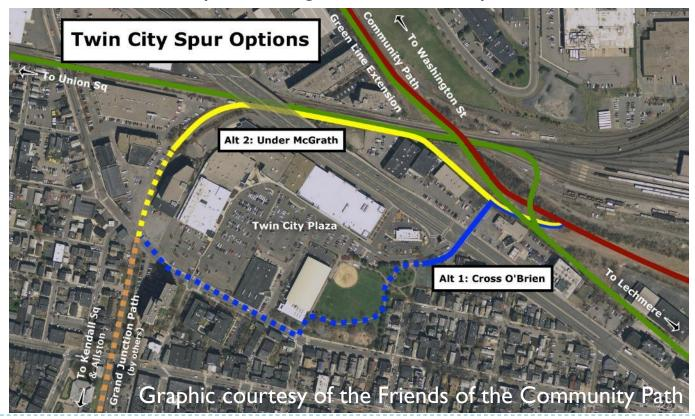
- Commented on EF (3) ENF that project needs to build path at DCR site
- HYM continues construction of Twenty 20 bicycle/ pedestrian connection to Orange Line





# GLX / Somerville Community Path

- Recent coordination with GLX team, Friends of the Community Path, Friends of the Grand Junction Path, municipalities, HYM
- Discussion of not precluding various draft options for connections

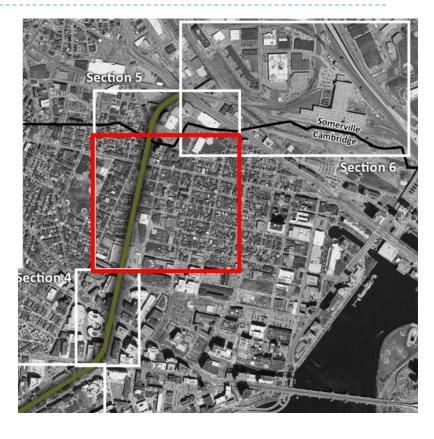




# Somerville Line to Little Binney

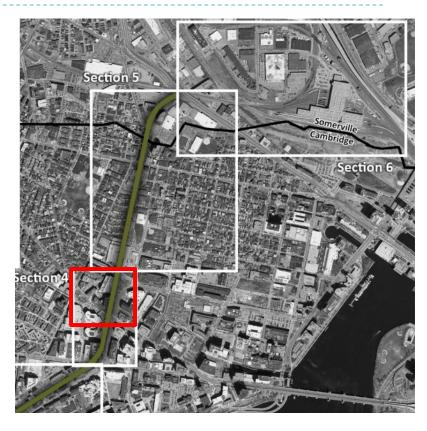
#### CRA Role


 Exploring mitigation to further development in Kendall Square Urban Renewal Area



# "Pork Chop" (Little Binney to Broadway)

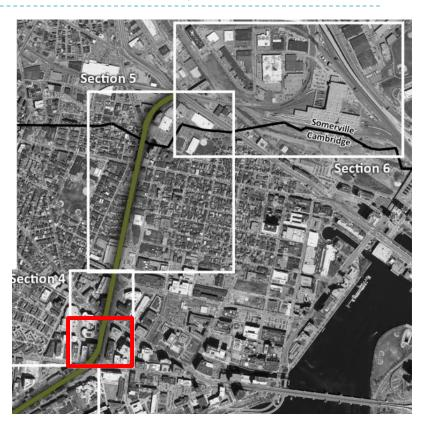
- Connect Kendall Square competition (ECKOS) contains various proposals for use of this space and other open space, incorporating the path
- Funds have been allocated for the design though a contribution from Boston Properties, pending appropriation





# CRA Portion (Broadway to Main)

- Final Design approved at March CRA Board Meeting
  - ▶ 14' shared use path
  - Does not affect potential future DMU rail service
- Construction scheduled for Summer 2015
  - ~8 weeks
  - Possible steam utility work by Veolia
  - DPW will serve as on-site construction project manager on behalf of CRA



Worked with Traffic & Parking, CDD & DPW on design



# GJ Path by CRA (Main to Broadway)





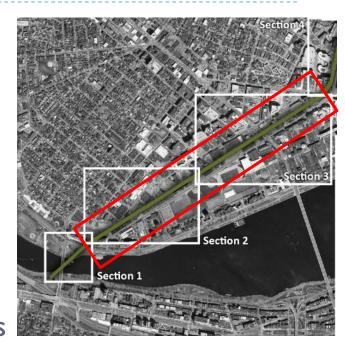






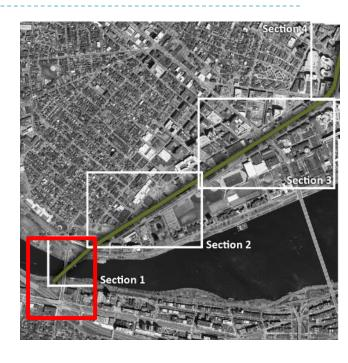
#### MIT Portion

- MIT Report released Oct 2014
  - Examined feasibility on MIT portion
  - Key conclusions:
    - ☐ The path is feasible with some pinch points
    - □ Doesn't preclude two-track service if path is built on north side
  - Will need to coordinate on path access as MIT constructs planned buildings



### Boston / I-90 Connection

- I-90/Allston Interchange project by MassDOT
  - Includes "People's Path" connection to Grand Junction railroad bridge
- ENF completed
  - Included preliminary studies about possible connections on the Cambridge side of the river
- Additional details to be included in the EIR



# Zoning Overlay District

- CDD is developing a zoning proposal with the following purposes:
  - Protect the right of way needed for the path along an active rail line (may depend on whether one-track or two-track)
  - Anticipate opportunities where portions of the path could be created if sites are redeveloped
  - Provide incentives to property owners to dedicate land needed for the pathway

#### North Point

 Continue to work with HYM on possibility of designing connections from Community Path to Grand Junction into E. Cambridge

#### GLX / Somerville Community Path Connection

 Coordinate with Somerville to not preclude and to provide incentives for future connections through current zoning update

#### CRA portion

Construction expected in 2015



#### MIT portion

- Ongoing coordination
- Review upcoming construction projects to identify opportunities to build portions of the path

#### **190**

Additional details to be include in the EIR

#### Zoning Overlay District

 Outreach to property owners and residents to gather feedback and discuss possible concerns before finalizing a proposal



#### Kendall Square Mobility Study

- One-year study to identify transportation projects and policy initiatives in support of the continued success of Kendall
  - □ Projects should be technically and financially achievable over the short-, medium- and long-term horizons
- Integrated multi-modal approach that services multiple user groups (e.g., employees, residents, visitors, institutions)
- Involves all major stakeholders, public and private to plan for anticipated growth in commercial, institutional, tourist, and residential development

Thank You! Questions?