



CITY OF CAMBRIDGE

GRAND JUNCTION MULTI-USE PATH DESIGN PROJECT WORKING GROUP #2 - JULY 22, 2019



MEETING AGENDA

Welcome!

- Introductions and welcome (10 min)
- Recap meetings held to date (20 min)
 - Working Group Meeting #1
 - Public Meeting #1
 - Other updates
- Group input session: Visual photo tour (55 min)
- Group feedback and homework (15 min)
 - Stakeholder outreach through Working Group
 - Members visit Grand Junction Park before next meeting
- Public comment (10 min)
- Upcoming meetings schedule (5 min)
- Next steps (5 min)

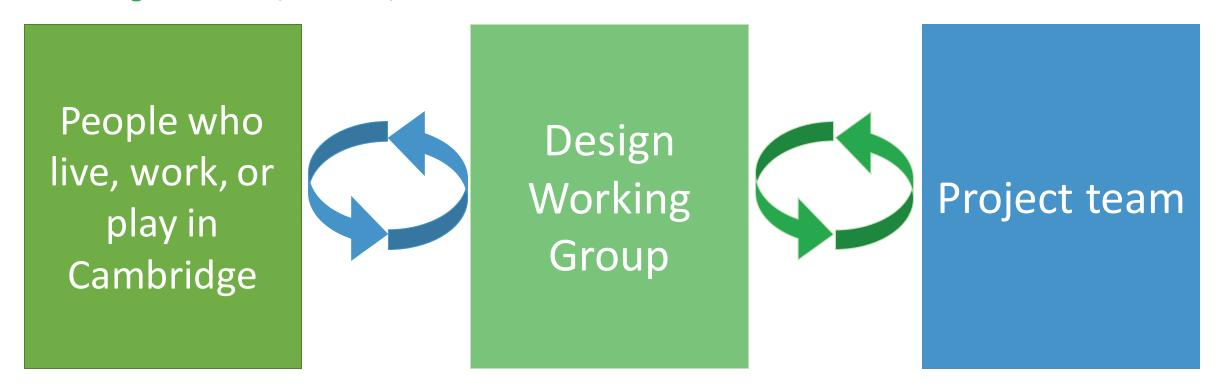




INTRODUCTIONS AND WFLCOME

REFRESHER: WHAT IS A WORKING GROUP?

Working groups assist the City and project teams to understand the sentiment of Cambridge residents, workers, and visitors.



Note: members of the public will have opportunities at the end of each working group meeting to raise issues and comment on the discussion.

MEETING GUIDELINES & GROUND RULES

General working group meeting guidelines:

- Prepare before each meeting: read agenda and materials
- Start meeting on time & end on time
- Help us stay on schedule

Working Group "Ground Rules":

- Have only one person speak at a time
- Members should not repeat topics (an "air knock" was suggested to signal agreement with comments said)
- Be aware of your air time
- If you want to speak, turn your tent card on its end (a version of hand raise)
- Limit use of cell phones/distraction Silencing phones is ideal, however if members need to take a phone call or text/email, that is OK with the members.
- Use restroom as needed (don't have to ask)



Working Group Overview

MEETING GUIDELINES & GROUND RULES

Working Group "Ground Rules" (cont.):

- Respect others
- Assume good intentions
- Have an expectation that everyone speaks
- Step up to be heard and step back if talking to much
- Don't criticize other members listen even if you don't agree
- What ways can be created to have everyone be more comfortable to speak within group? Perhaps use map tools to put comments (WIKIMAPS)
- Send out notes to the members
- If members have comments after the meeting, staff send comments out to everyone and add into notes before posting



NOTE: Members of the public are welcome to listen and comment. As a rule, we ask members of the public that your comments be related to topics on the agenda and be made during the public comment period, so that the focus of the meeting is on facilitating input from working group members.

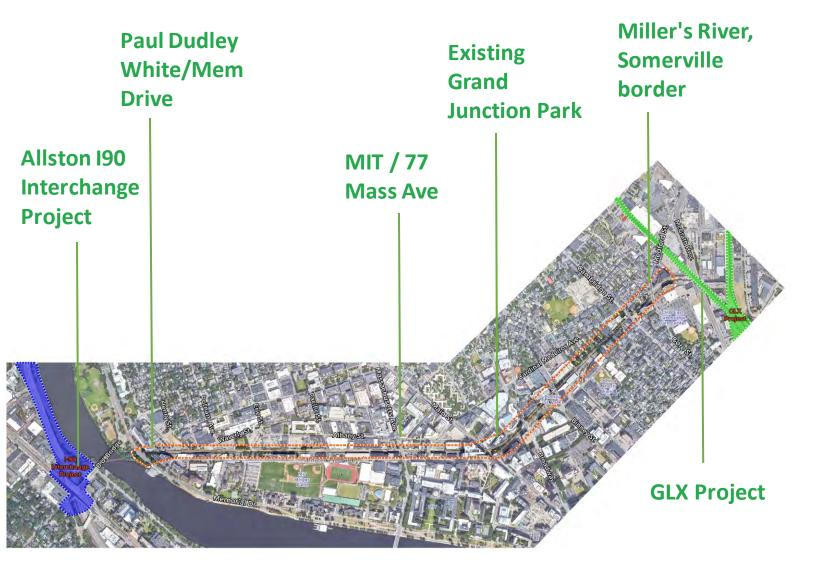
NOTE: If a Design Working Group member cannot attend, they are welcome to ask someone to attend as a member of the public and report back. Working group members cannot be substituted and alternates are not allowed.



RECAP OF MEETINGS HELD TO DATE

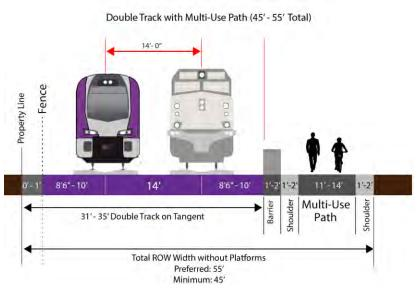


REVIEW OF APRIL 30 WORKING GROUP MEETING



Project Purpose

Fully design and create construction documents for a multi-use path adjacent to the existing rail tracks in the Grand Junction corridor from the Boston University Bridge to Somerville






REVIEW OF APRIL 30 WORKING GROUP MEETING

Visions for Grand Junction Path

- Commuting corridor
- Recreational/exercise resource for students, residents, and families
- Infrastructure to support Vision Zero policy
- Active transportation connection between neighborhoods







REVIEW OF APRIL 30 WORKING GROUP MEETING

Likes and Dislikes from Urban "Rail with Trail" Case Studies

Case Studies that Received the Most Comments:

- Duwamish, Waterfront, Burke-Gilman Trails (Washington State)
- Burlington Greenway (Vermont)
- Springwater on the Willamette Trail (Oregon)
- Libba Cotton Bikepath (North Carolina)
- East Boston Greenway (Massachusetts)

Liked Element of the Case Studies: Wayfinding/Signage; Separation of railroad from trail/path with mid-height fencing; separation of bicycles and pedestrians on paved path

Disliked Elements of the Case Studies: Poor lighting under highway overpasses and bridges (feels unsafe); path crossings over railroad tracks; no barrier between path and rail





JUNE 4 PUBLIC MEETING







G

Public Input Exercise - Visual Preference Survey

EXAMPLE FEATURES OF RAIL WITH TRAIL MULTI-USE PATHS

Thoughts on what you see?
Place a sticker on the
corresponding picture.



Likes: Barrier/Separation from Rail and Trail, Wayfinding signage not like roadway signage, well designed path crossings over railroad tracks, using landscaping to create destinations (parklets), well designed lighting

Dislikes: Overuse of public art; high chain link fencing, rubberized railroad crossings; path paving differ from road

Needs: Benches, trash bins and water stations



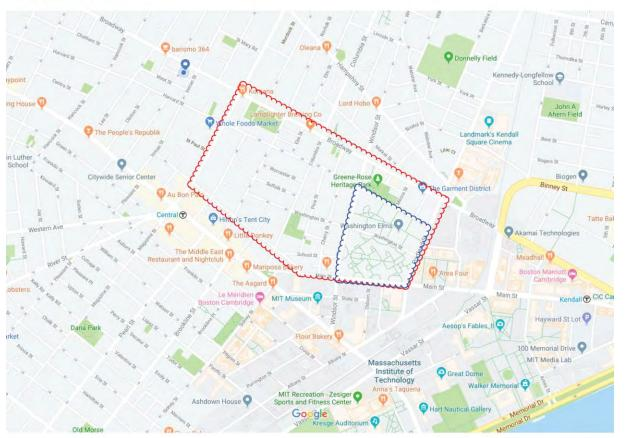




OUTREACH WITH MAYOR'S SUMMER YOUTH WORKERS

Door-to-door Flyering

Google Maps





CITY OF CAMBRIDGE

GRAND JUNCTION MULTI-USE PATH DESIGN PROJECT



PROJECT DESCRIPTION

This project involves the design of a multi-use path along the existing Grand Junction railroad tracks. The path is proposed to be 14' wide, connecting from Memorial Drive at the Boston University Bridge, traveling through MIT, crossing Massachusetts Ave, Main Street, Broadway and Cambridge Street, and joining the proposed extension of the Somerville Community Path. It will provide a continuous pathway for residents, workers and visitors to stroll, jog, or bike between neighborhoods, commercial areas, and the Charles River. The path will maintain current rail operations while not precluding potential future use of the corridor for passenger service, and providing a safe active transportation corridor.



Overview Map of the existing Grand Junction corridor

HOW DO I LEARN MORE?

Tegin Teich, Transportation Planner
Cambridge Community Development Department



Treich@cambridgema.com

www.cambridgema.gov/grandjunction

COMMUNITY PROCESS: GET INVOLVED!

Upcoming Events:

- . Working Group Meeting July 2019
- Grand Junction (Self-Guided Bingo) Summer 2019
- Community Meeting #2 Fall 2019
- Working Group Meeting #3 Fall 2019



Other Updates

ONGOING COORDINATION

- Continuing coordination with MassDOT, MBTA and MIT
- Completed MAPC Pathway Benefits study summary to be shared soon
- Kendall Square Association distribution of Transport Kendall report distribution (advocating for Grand Junction multi-use path and future passenger transit)
- RailVision in process of analyzing alternatives
- Cambridge Bike Plan Update in community outreach stage
- GLX team working with advocates to not preclude a future regional path connection
- Allston 190 Interchange Project MEPA process updates:
 - Final Notice of Project Change (NPC) in late 2020
 - Final EIR in 2021

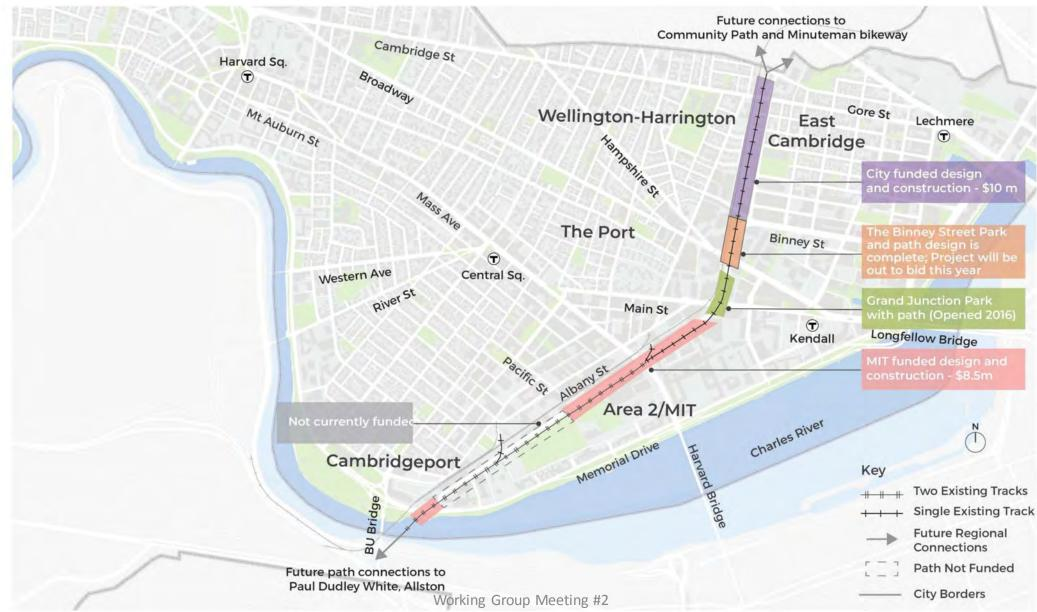




GROUP INPUL SESSION

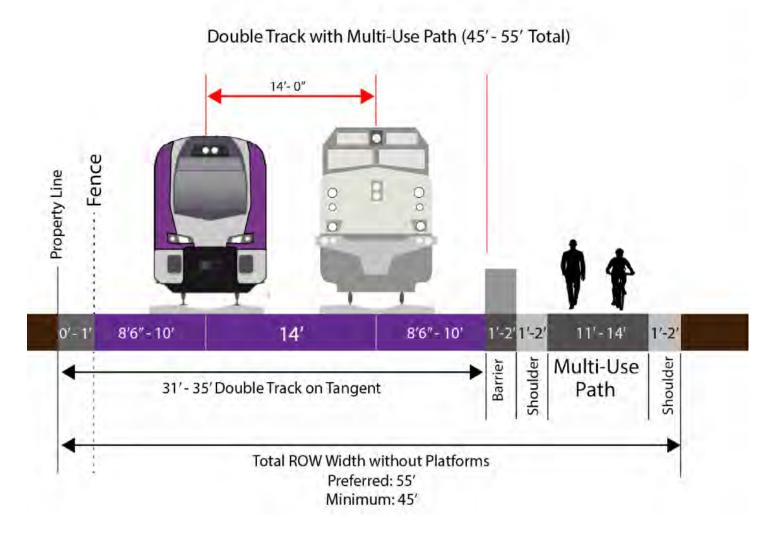


VISUAL PHOTO TOUR OF CORRIDOR



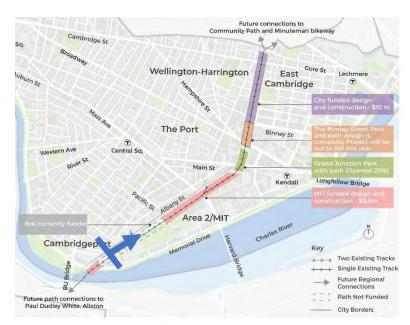



IDEAL CROSS-SECTION DESIGN OF GRAND JUNCTION MULTI-USE PATH





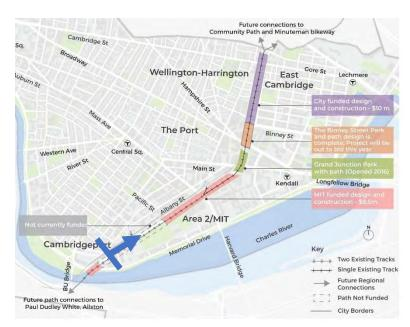
- Near Henry and Waverly
- Likely furthest west possible terminus in near-term







- Near Henry and Waverly
- Likely furthest west possible terminus in near-term







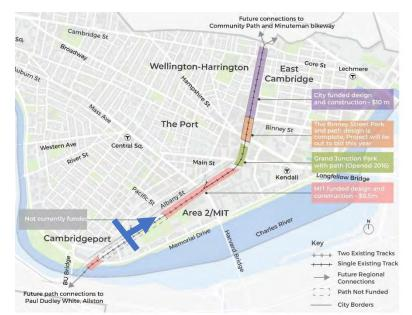
Near Fort Washington Park







Near Fort Washington Park







Near Fort Washington Park




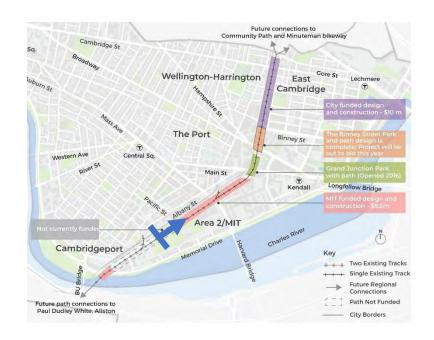




PHOTO TOUR - APPROACHING MIT-OWNED SECTION

- Approximate boundary of MassDOT and MIT sections
- Pacific Street crossing is another access point



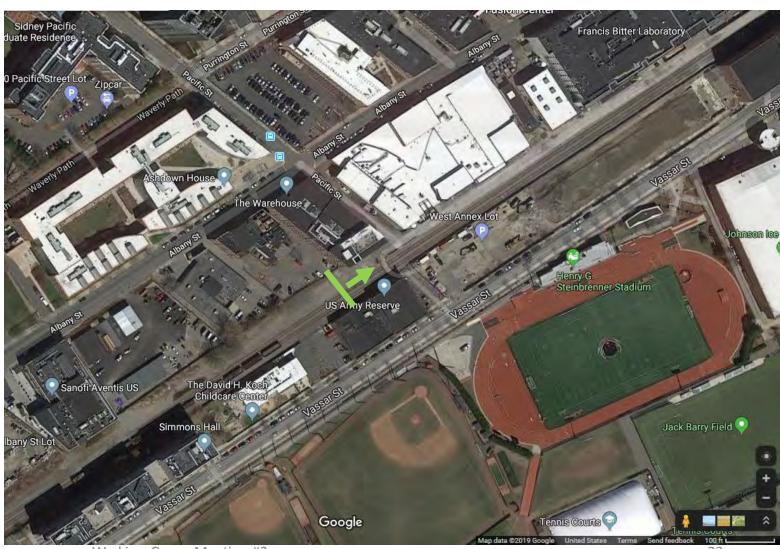
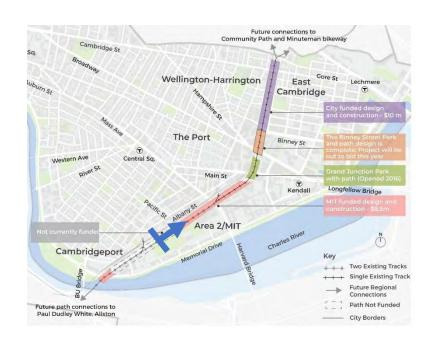




PHOTO TOUR - APPROACHING MIT-OWNED SECTION

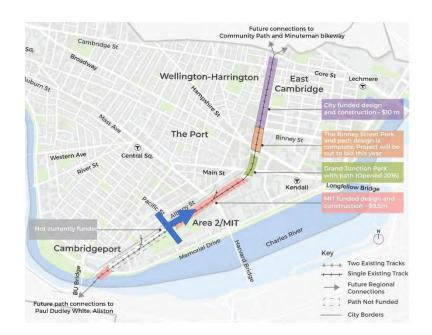
- Approximate boundary of MassDOT and MIT sections
- Pacific Street crossing is another access point








Pacific Street crossing





Working Group Meeting #2



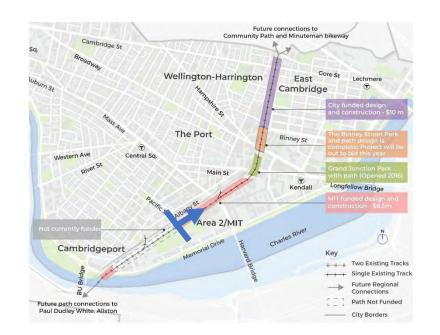
Pacific Street crossing







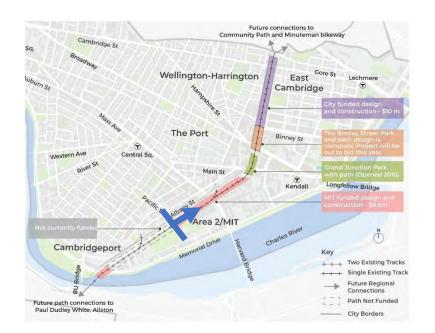
Between Pacific Street crossing and Mass Ave








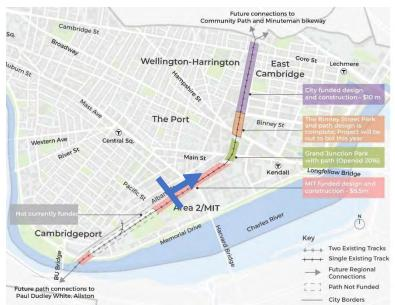
Between Pacific Street crossing and Mass Ave

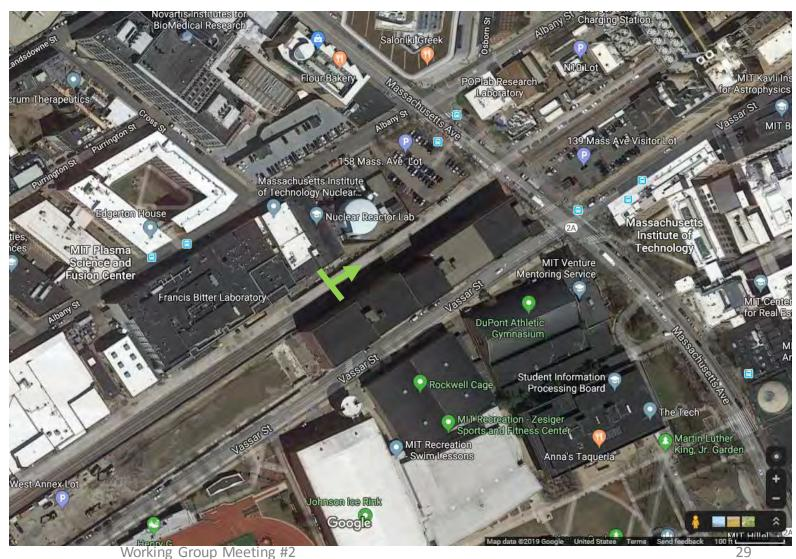






 Approaching Mass Ave, adjacent to NW12 and Metropolitan Storage Warehouse







 Approaching Mass Ave, adjacent to NW12 and Metropolitan Storage Warehouse







Crossing the Massachusetts Avenue intersection

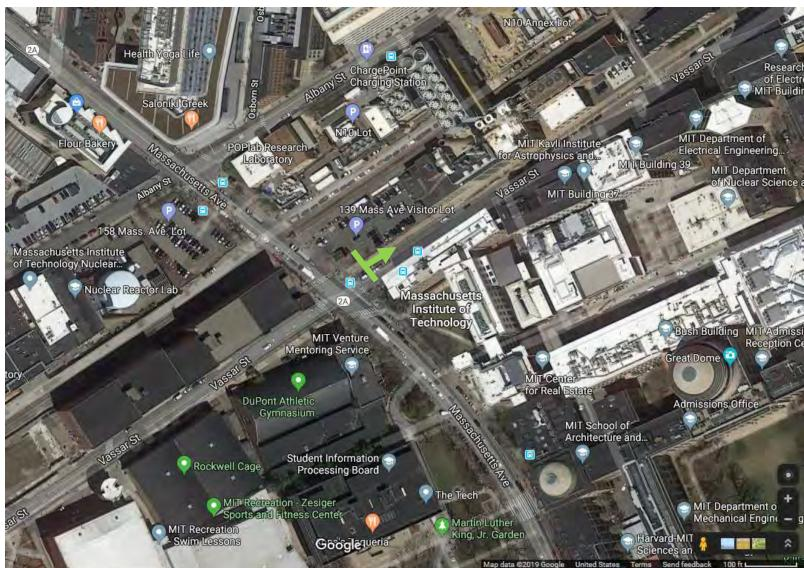






Between Mass Ave and Main Street







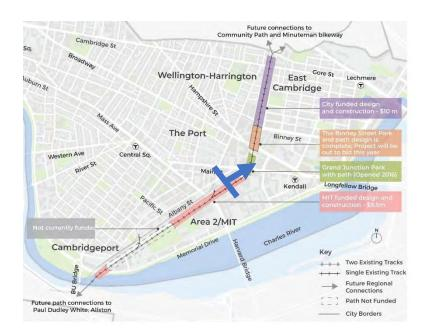
Between Mass Ave and Main Street

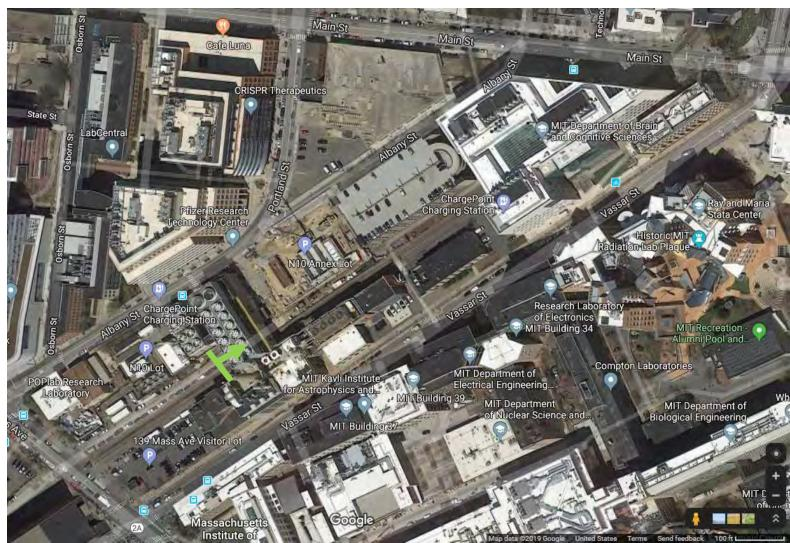






 Adjacent to N16 Cogeneration Plant, viewing Co-gen Plant Addition







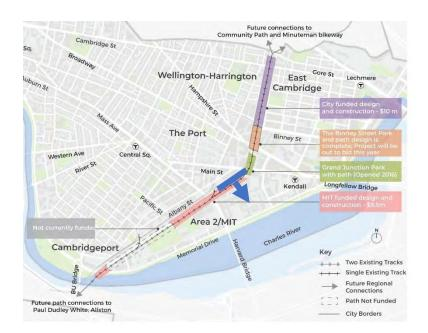
 Adjacent to N16 Cogeneration Plant, viewing Co-gen Plant Addition

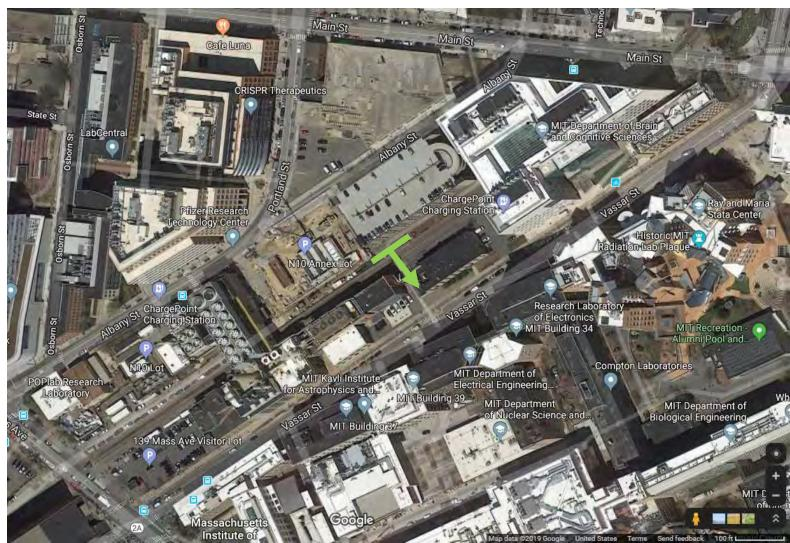






Albany/Vassar Street crossing








Albany/Vassar Street crossing



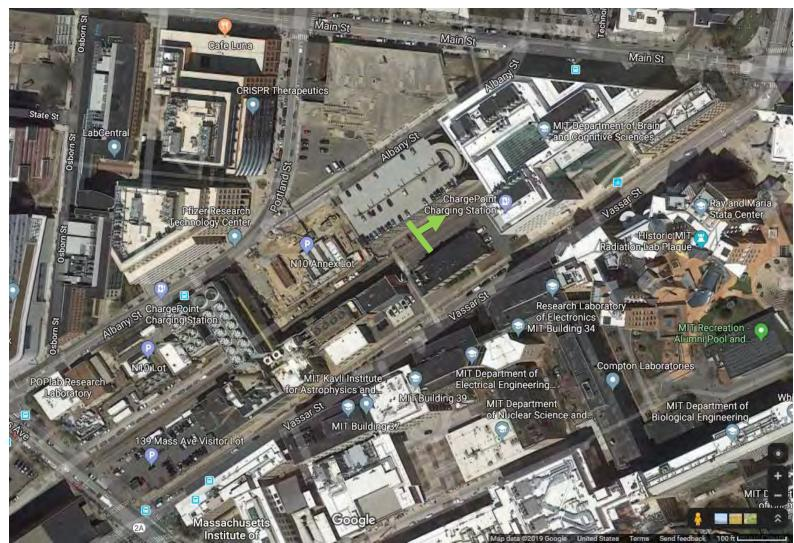


Working Group Meeting #2



Approaching Brain and Cognitive Sciences Complex








Approaching Brain and Cognitive Sciences Complex



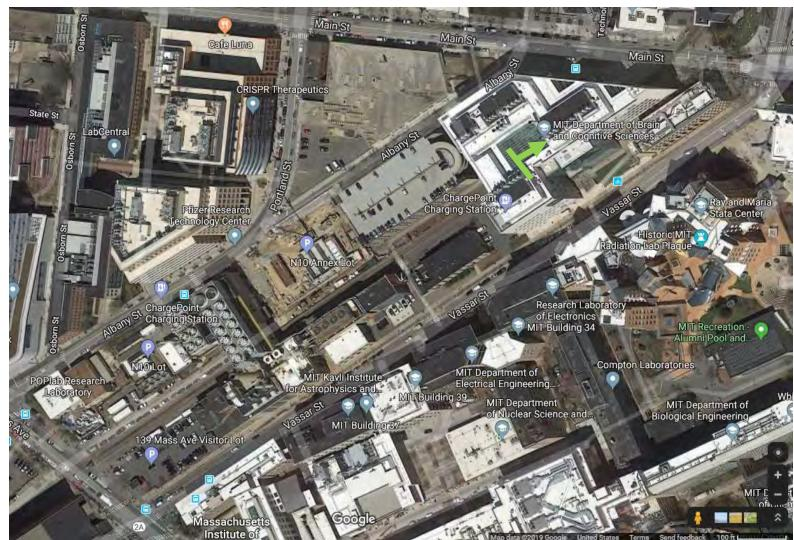


Working Group Meeting #2



Underneath Brain and Cognitive Sciences Complex








Underneath Brain and Cognitive Sciences Complex







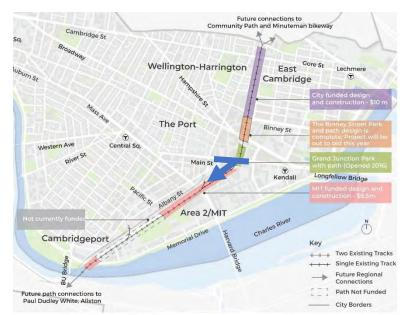
Underneath Brain and Cognitive Sciences Complex








Intersection at Main Street








Intersection at Main Street







Intersection at Main Street







PHOTO TOUR - GRAND JUNCTION PARK SECTION

 At Main Street facing North, where multi-use path constructed adjacent to roadway



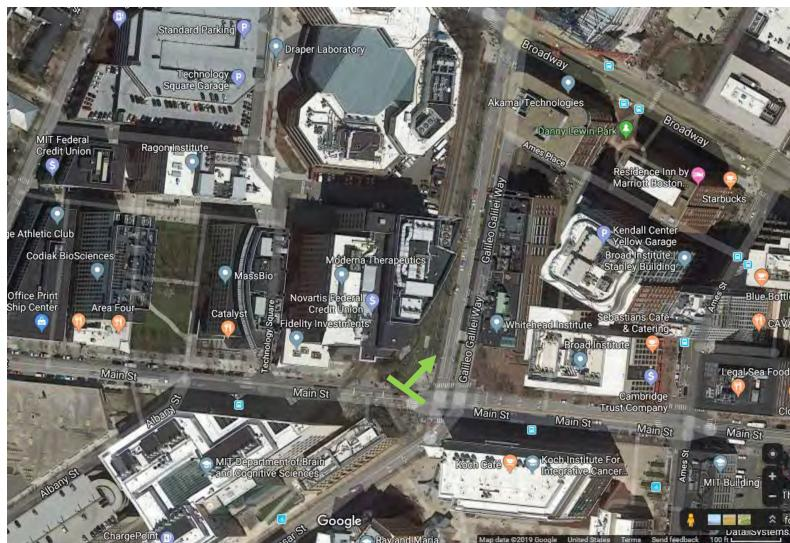




PHOTO TOUR - GRAND JUNCTION PARK SECTION

 At Main Street facing North, where multi-use path constructed adjacent to roadway




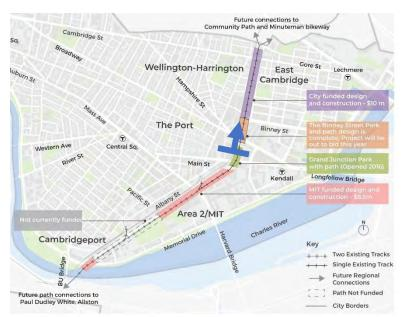




PHOTO TOUR - GRAND JUNCTION PARK SECTION

 At Main Street facing North, where multi-use path has been constructed adjacent to roadway








PHOTO TOUR - BINNEY STREET PARK SECTION

- Just north of Broadway
- Will be new Binney Park



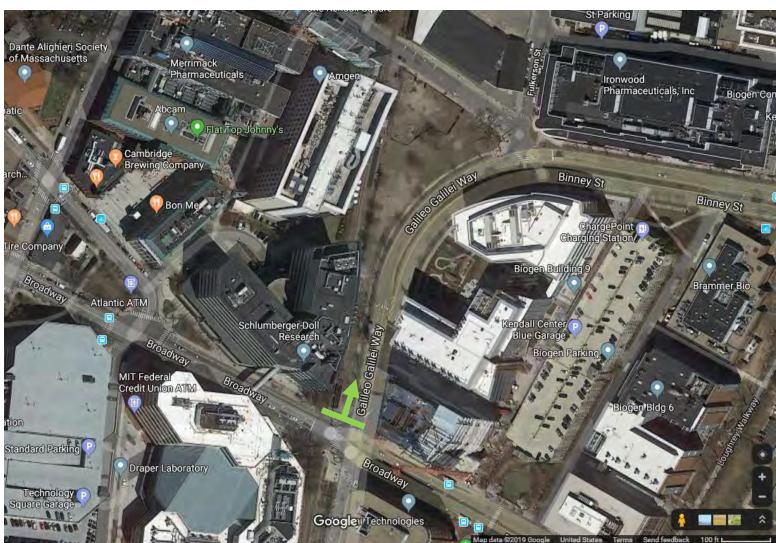




PHOTO TOUR - BINNEY STREET PARK SECTION

- Just north of Broadway
- Will be new Binney Park

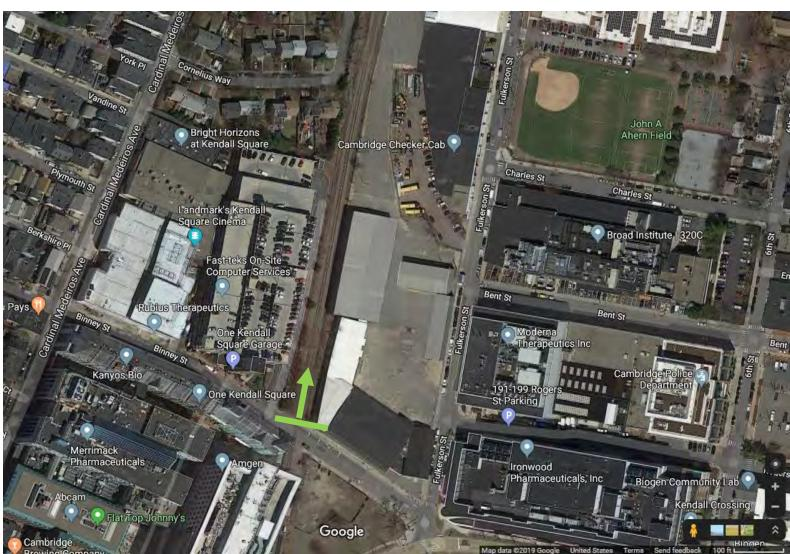






Crossing "Little" Binney







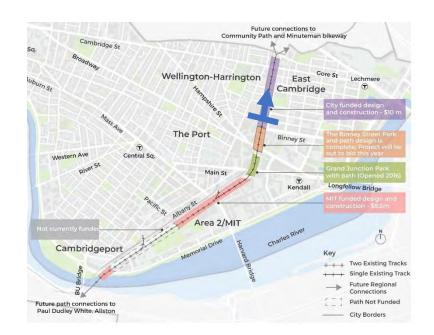
Crossing "Little" Binney







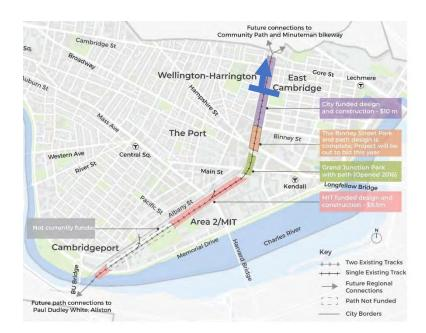
 North of "Little" Binney, adjacent to 399
 Broadway/garage and "Met Pipe" site

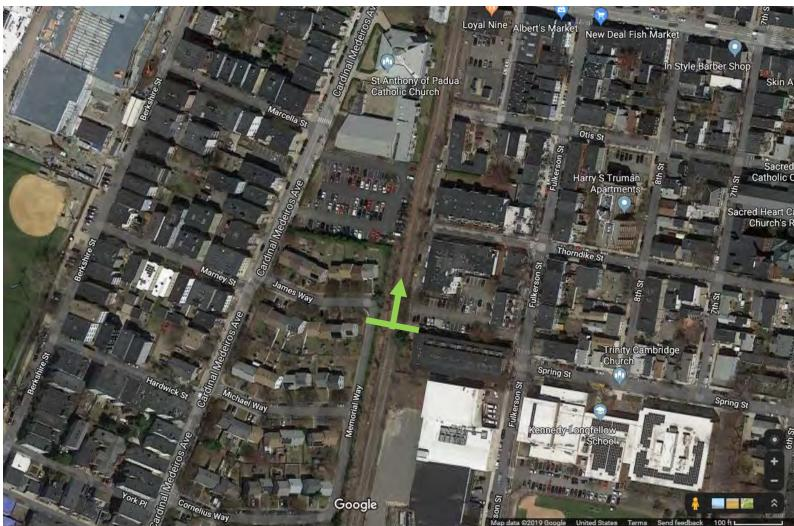






 Between Wellington-Harrington and East Cambridge neighborhoods





Working Group Meeting #2



 Between Wellington-Harrington and East Cambridge neighborhoods

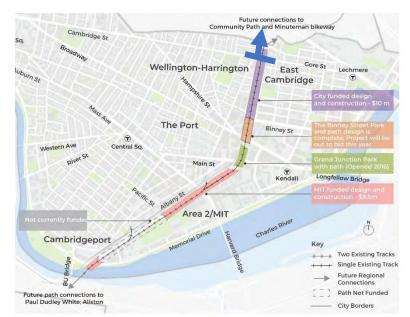


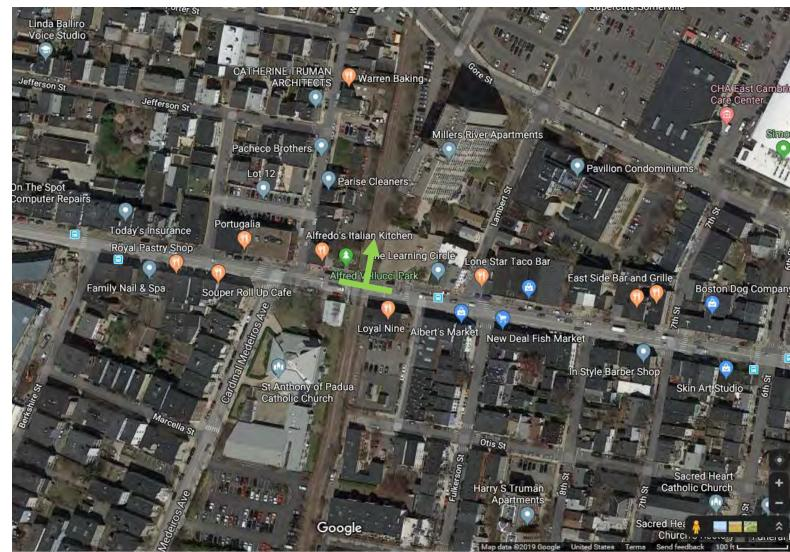


Working Group Meeting #2



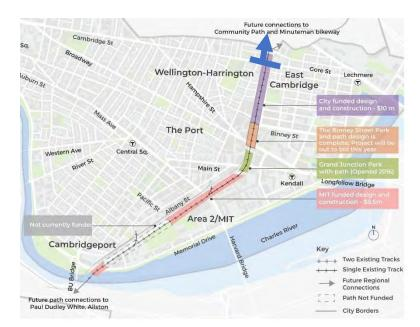
 Crossing Cambridge St, facing Miller's River
 Property







 Crossing Cambridge St, facing Miller's River
 Property





Working Group Meeting #2



PHOTO TOUR - CHA TO SOMERVILLE SECTION

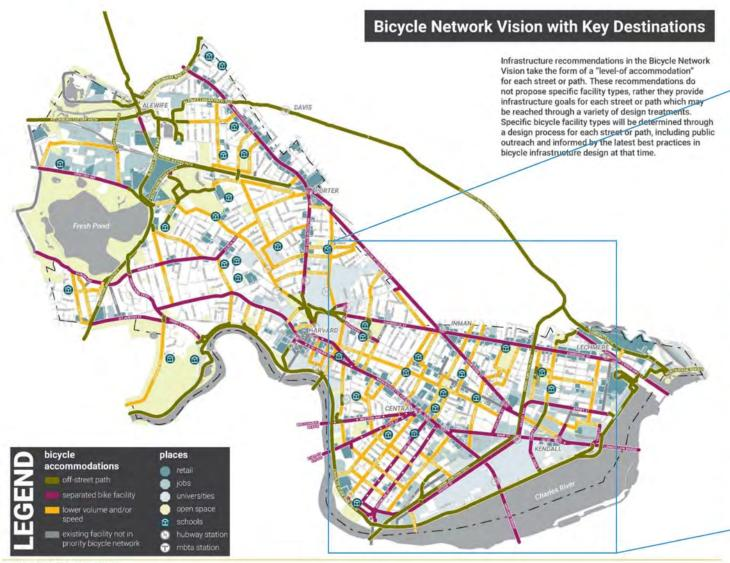
- North of Cambridge street
- Adjacent to Miller's River parking lot

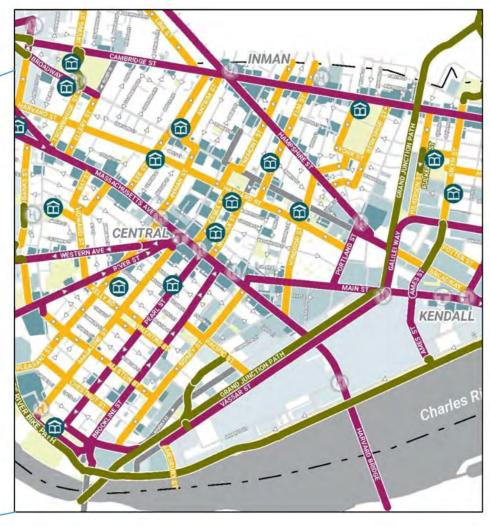




Group Input Session

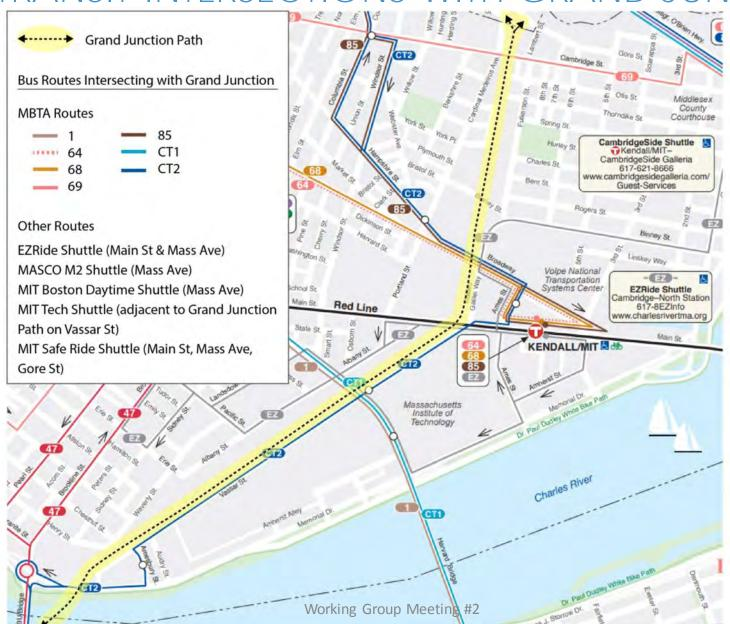
PROPOSED BICYCLE FACILITIES







TRANSIT INTERSECTIONS WITH GRAND JUNCTION





GROUP FEEDBACK AND HOMEWORK



Group Feedback and Homework ORGANIZATIONS

- Which organizations should the team should reach out to...
 - for group presentations?
 - to get the word out?











- Visit Grand Junction Park
 - Examine design elements
 - Rate likes and dislikes
 - Complete by next Working Group meeting on October 1, 2019





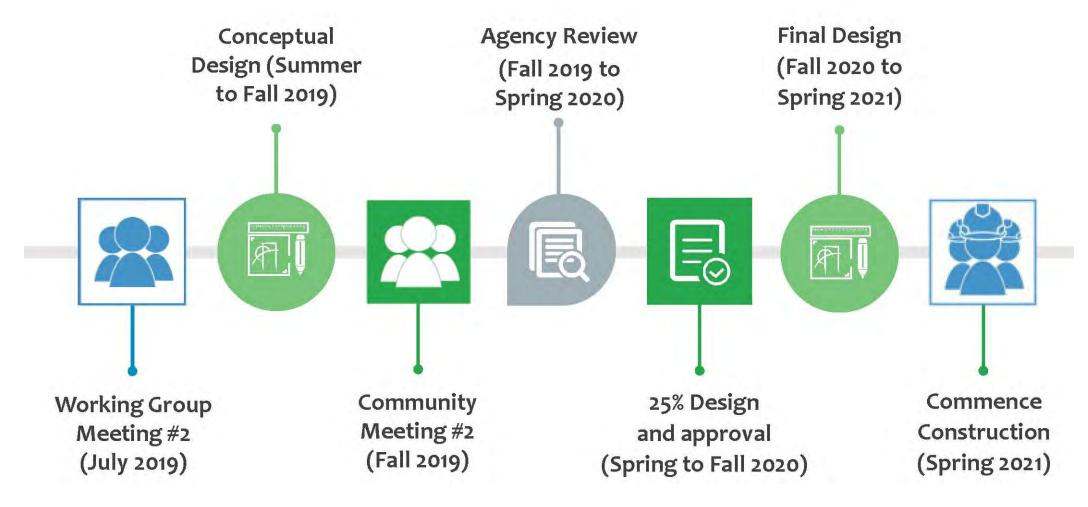


PUBLIC COMMENT



NEXT STEPS

Schedule Overview



MEETING DATES (SUBJECT TO CHANGE)

• First Working Group, Tuesday 4/30/2019

Public Comment

- First Public Meeting, Tuesday, June 4, 2019
- Second Working Group, Tuesday 7/22/2019
- Third Working Group, October 1, 2019
- Second Public Meeting, October 29, 2019
- Fourth Working Group, December 3, 2019
- Fifth Working Group, February 2020
- 25% Design Public Meeting, March 2020
- Sixth Working Group, April 2020
- 75% Design Public Meeting, February 2021





The online website will be one important venue for providing input:

- Most recent updates
- Much historical information
- Will document this Design Working Group Process
- Opportunity to comment
- What is most useful for you?

CambridgeMA.gov/GrandJunction





THANK YOU

Tegin Teich, Transportation Planner Cambridge Community Development Department

tteich@cambridgema.gov

(617) 349-4615