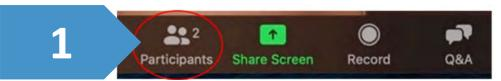

WORKING GROUP MEETING #6

Virtual Meeting Instructions

- Working group members may speak and show webcam video
 - Use "Raise Hand" button during discussion
 - Click on "Reactions" or "Participants" then "Raise hand"
- Members of the public are muted and cannot show webcam video
- Public can write questions or ask for assistance in Q&A Window
 - Questions may be submitted at any time and project staff will address, as time allows, during discussion/comment periods
- Participants will be removed for inappropriate behavior
- Technical support Andy Reker / areker@cambridgema.gov









CITY OF CAMBRIDGE

GRAND JUNCTION MULTI-USE PATH DESIGN PROJECT WORKING GROUP #6 – MARCH 2, 2021



MEETING AGENDA


Welcome!

- Introductions and Welcome
- Virtual Meeting Instructions
- Project Updates
- Overview of StoryMap Feedback
- Design Themes
- Pocket Parks
- Working Group Discussion
- Public Comment
- Next Steps

Virtual Meeting Instructions

- Working group members may speak and show webcam video
 - Use "Raise Hand" button during discussion
- Members of the public are muted and cannot show webcam video
- Public can write in questions or ask for assistance in Q&A Window
 - Questions may be submitted at any time and will be addressed, as time allows, during discussion/comment periods
- Participants will be removed for inappropriate behavior
- Technical support / Andy Reker (areker@cambridgema.gov)

Bottom
Panel of
Zoom Screen





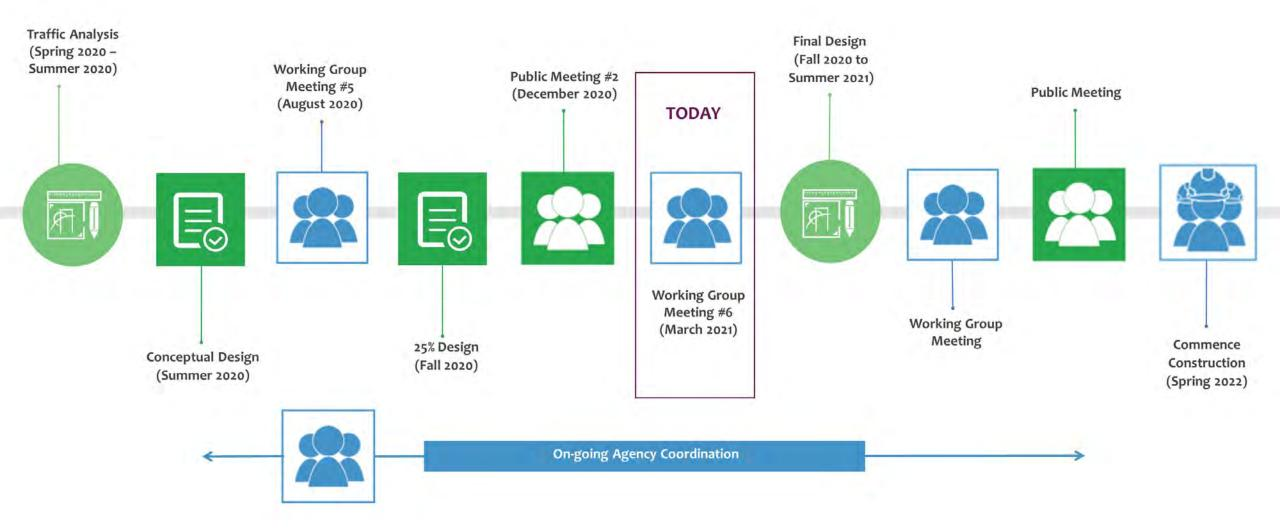
PROJECT UPDATES



Current Status and Next Steps

- Project team has evaluated 25% Open House feedback
- Reviewing design direction with GJ Advisory Committee (Tonight!)
- Initial review by MassDOT and MBTA was positive with more detailed comments to come
- MIT providing initial comments
- Additional coordination with Alexandria Real Estate and other entities as needed
- Design is moving toward 75% design







OVERVIEW OF STORYMAP FEEDBACK



STORYMAP ENGAGEMENT

StoryMap/Open House Overview

Open for One Month

December 2020

Sunday	Monday	Tuesday	Wednesday	Thursday	Friday	Saturday
		1	2	3	4	5
6	7	8	9	10	11	12
13	14	15	16	17	18	19
20	21	22	23	24	25	26
27	28	29	30	31		

January 2021

Sunday	Monday	Tuesday	Wednesday	Thursday	Friday	Saturday
					1	2
3	4	5	6	7	8	9
10	11	12	13	14	15	16
17	18	19	20	21	22	23
24 31	25	26	27	28	29	30



Can't wait for this to be in place...

...an amazing plan.

...would be tremendously excited if this project came to fruition.

I appreciate this so so so much.

... extremely excited to see this. ... so thrilled to see the work proposed.

Makes me happy and proud to live in Cambridgeport.

...appreciate all the time and research and effort that has gone into making this a terrific multi-use path.

This will be a tremendous improvement, thank you.

Thank you for all your hard work in making this project a reality!

...so impressive.

...looking forward to using this path...

...more youth will ride bikes!!!



DESIGN THEMES

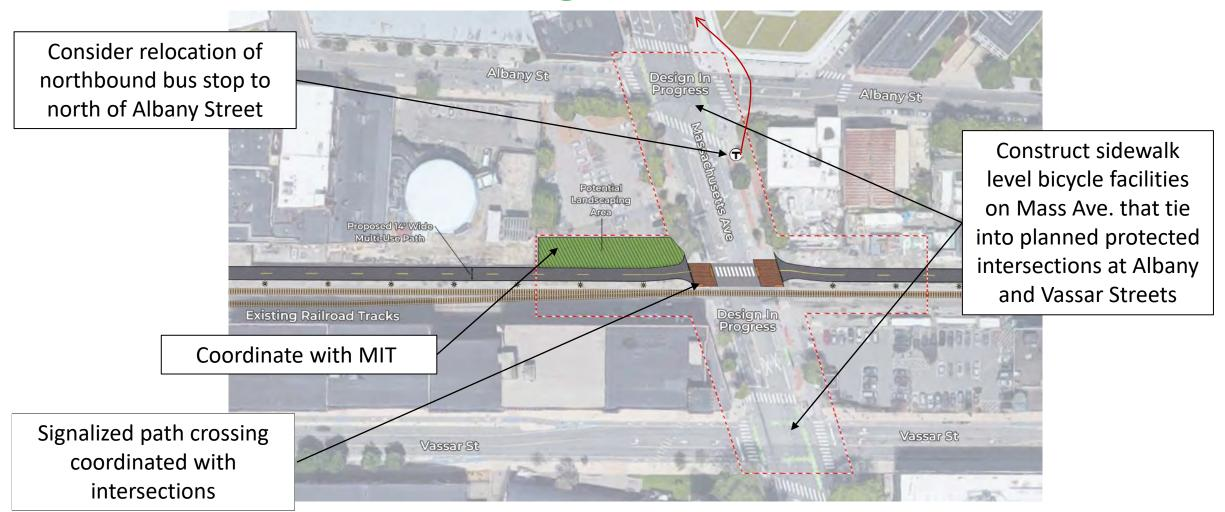
- People would like street crossings with the path to be intuitive and incorporate elements to improve comfort and visibility
- People would like to see more separation between people biking and people walking
- People would like the path to tie into other regional walking and biking facilities
- In general people want good neighborhood connections but mixed opinions on where and how
- People desire path amenities (lighting, art, landscaping)

People would like street
crossings to be intuitive
with elements to improve
comfort and visibility

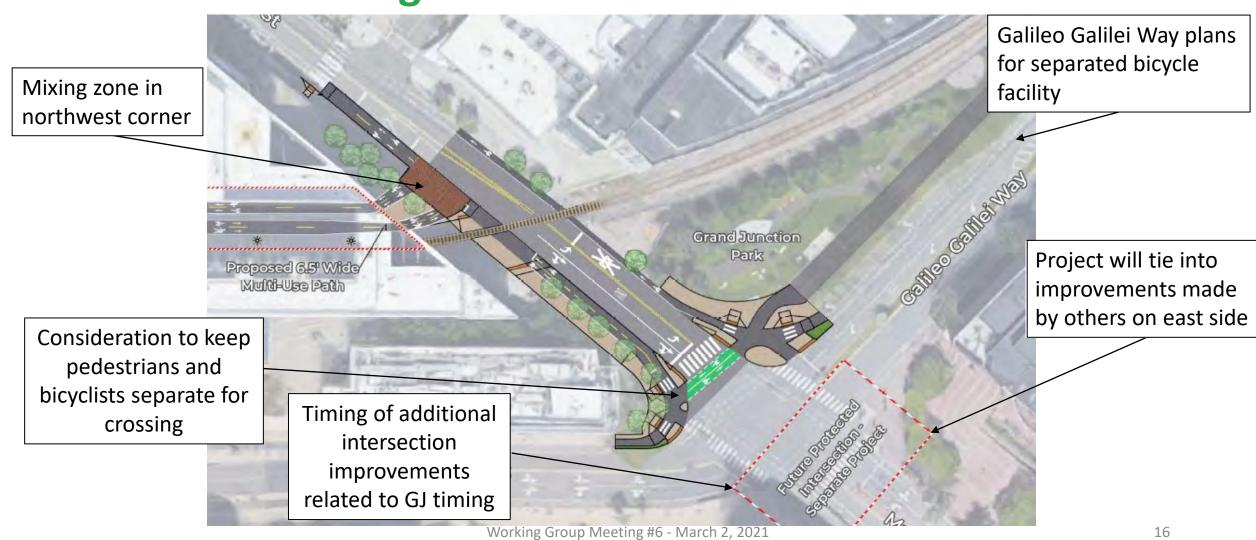




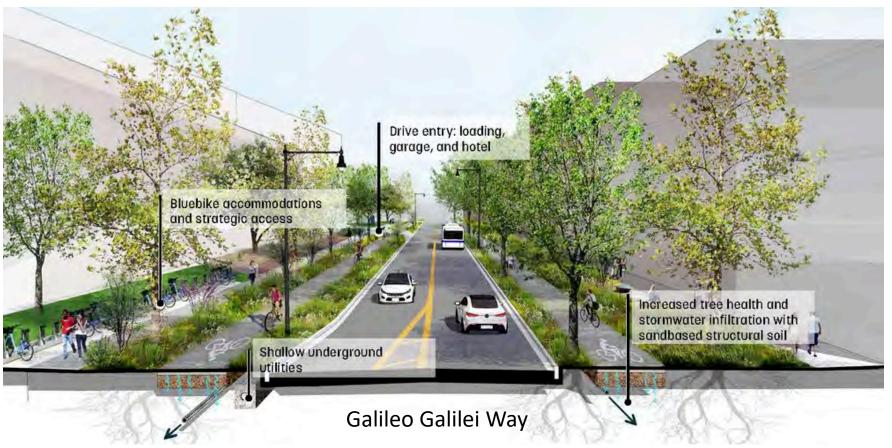
Massachusetts Ave. Design Considerations



Main Street Design Considerations

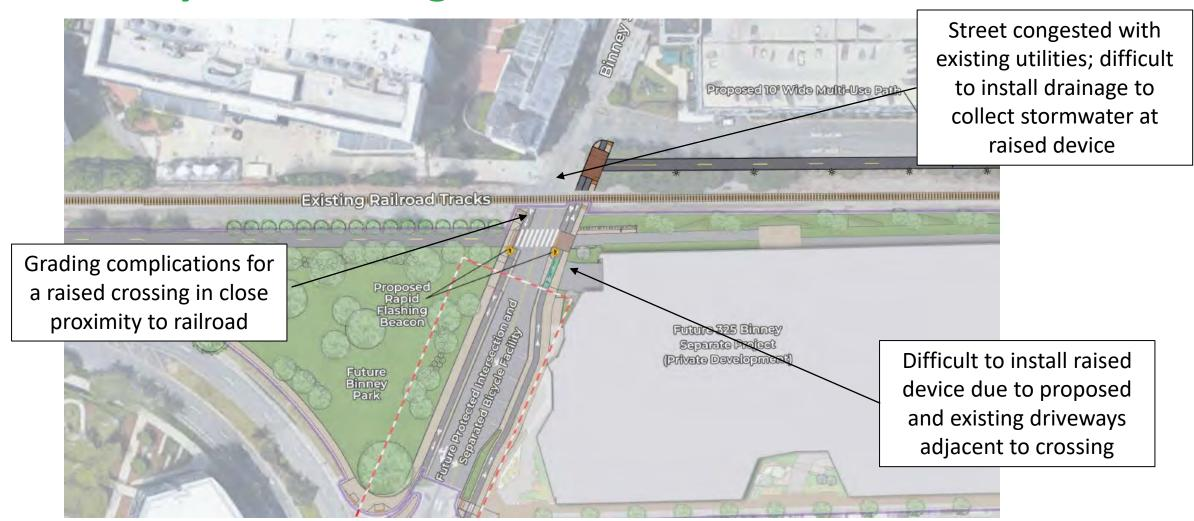


Main Street Design Considerations



https://www.cambridgeredevelopment.org/kendall-transportation

Binney Street Design Considerations





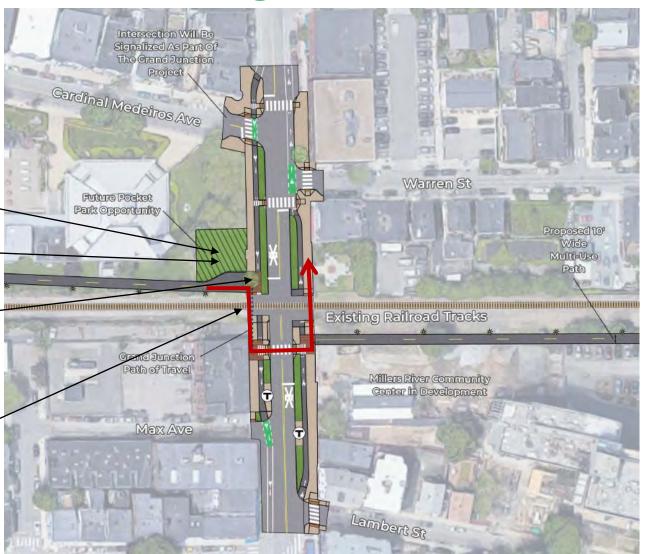
Cambridge Street Design Considerations

Pocket park design

Free wall

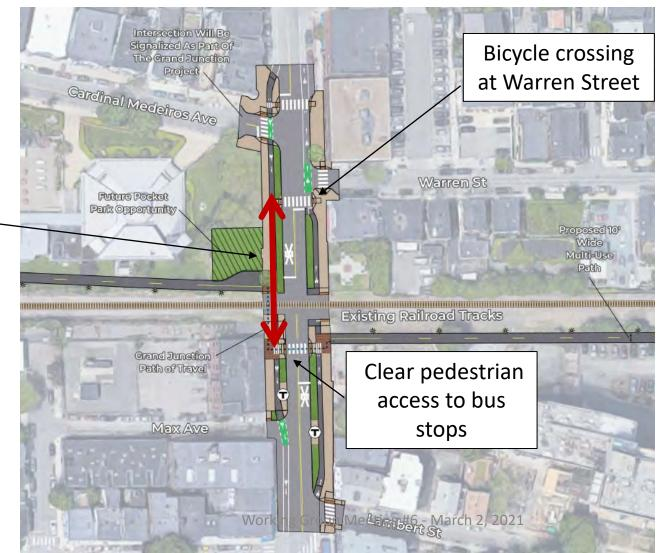
Circulation around tree

Review
northbound to
westbound
Cambridge Street
access





Cambridge Street Crossing



Two-way bicycle facility between multi-use path and Warren Street



SEPARATION OF BICYCLES AND PEDESTRIANS

People would like to see separation when feasible between people biking and people walking



People would like
the path to tie
into other regional
walking and biking
facilities

Legend











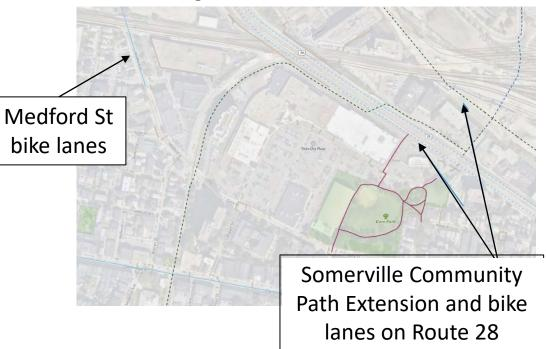


https://trailmap.mapc.org/

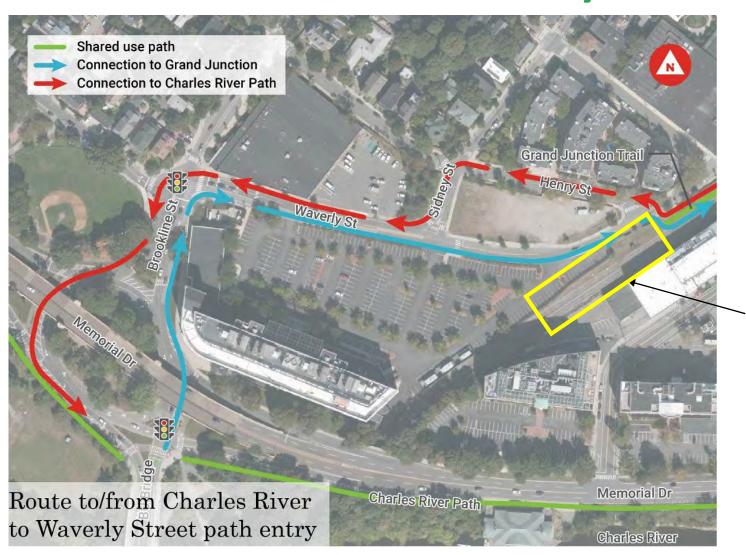
Southern Regional Connections



Northern Regional Connections



Southern Path End at Waverly Street

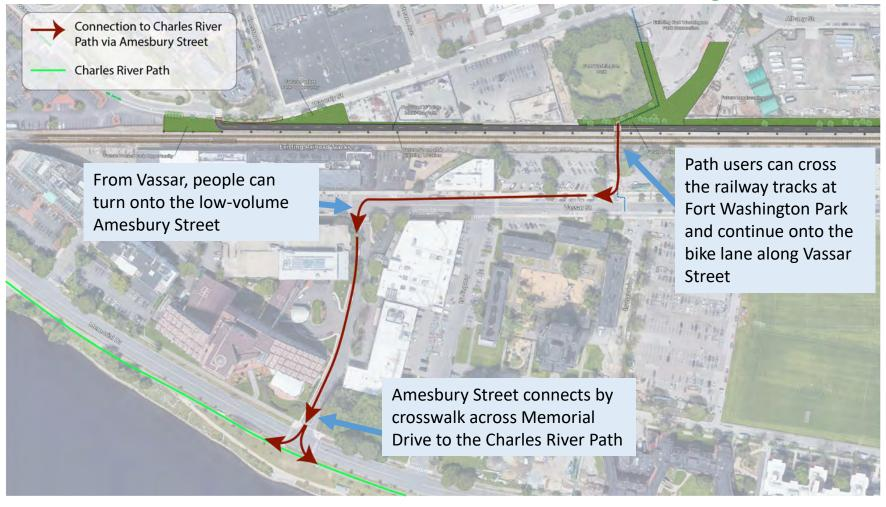


Shorter, protected connection to Charles River desired.

to the River has challenges which will take additional time and funding to overcome.

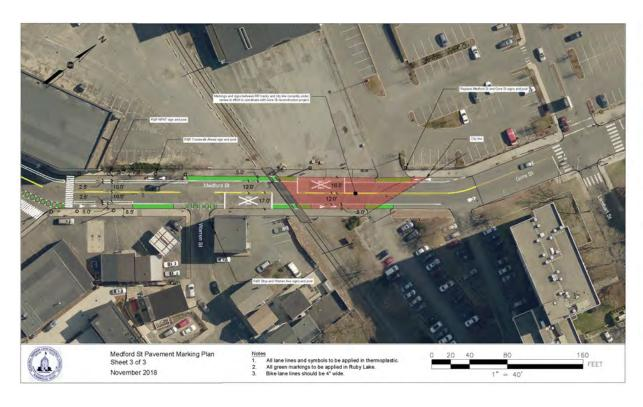


Connection to Charles River via Amesbury Street



Northern Path End at Gore Street







In general people want good neighborhood connections but mixed opinions on where and how



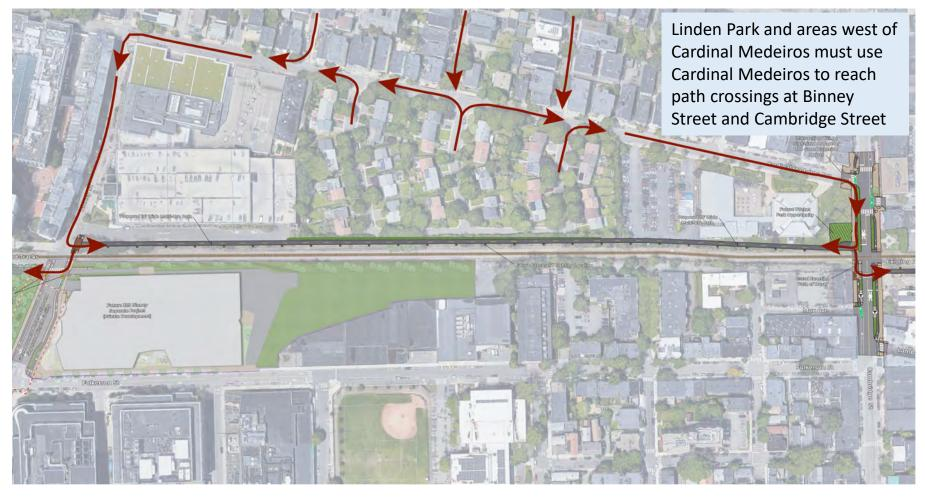




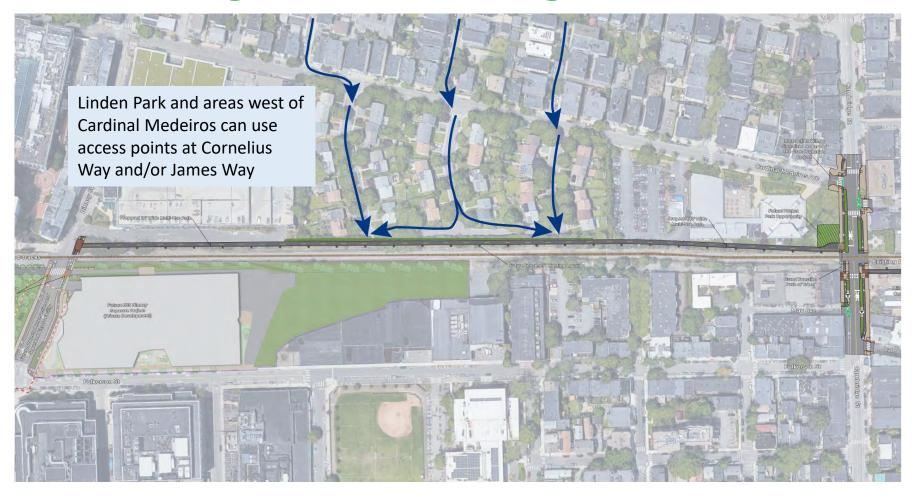


Existing and Proposed Gore Street Proposed Entrance Cambridge Street **Connections and** Legend James Way Proposed Entrance **Grand Junction Corridor Crossings** Cornelius Way Proposed Entrance Open Space **Existing Tree Canopy** Binney Street Ex. Street Crossing Ex. Pedestrian Crossing Main Street Proposed Pedestrian **Entry Point** Mass Ave. Pacific St. Fort Washington Park Waverly St. Proposed Entrance

Linden Park Neighborhood Design Considerations



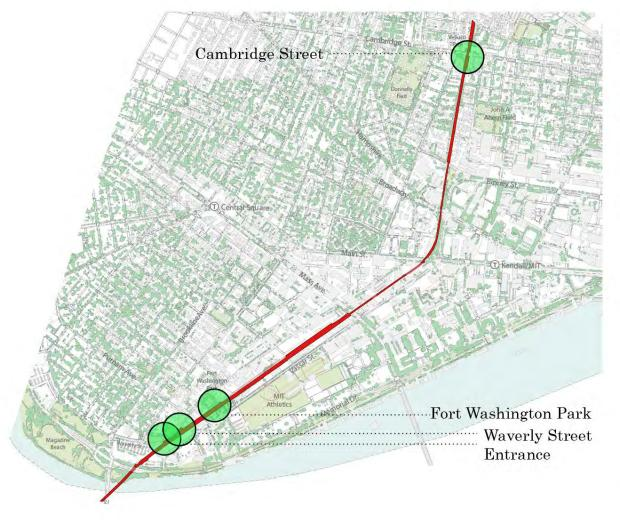
Linden Park Neighborhood Design Considerations





POCKET PARKS

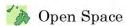
POCKET PARK LOCATIONS

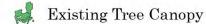


Pocket Park Opportunities Along Grand Junction Multi-Use Path

Legend

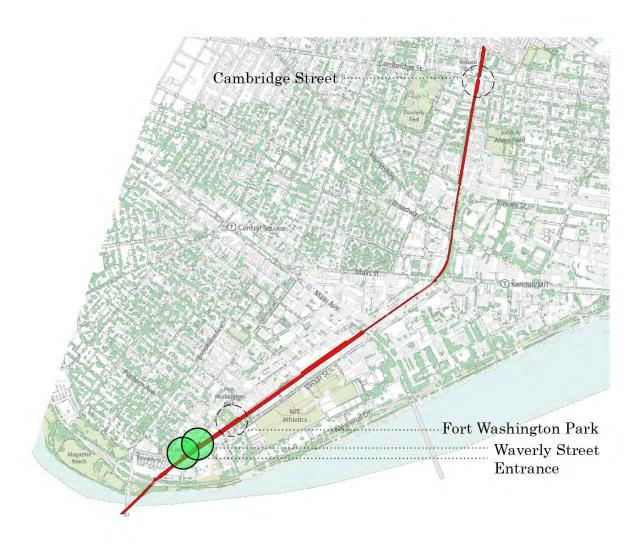
Grand Junction Corridor





Pocket Park Opportunity

Pocket Park Opportunity #1: Waverly Street





Precedent Images: Landform and Microclimate



Introduced Landforms and Pathways





Long Communal Bench



Bioswale Plantings



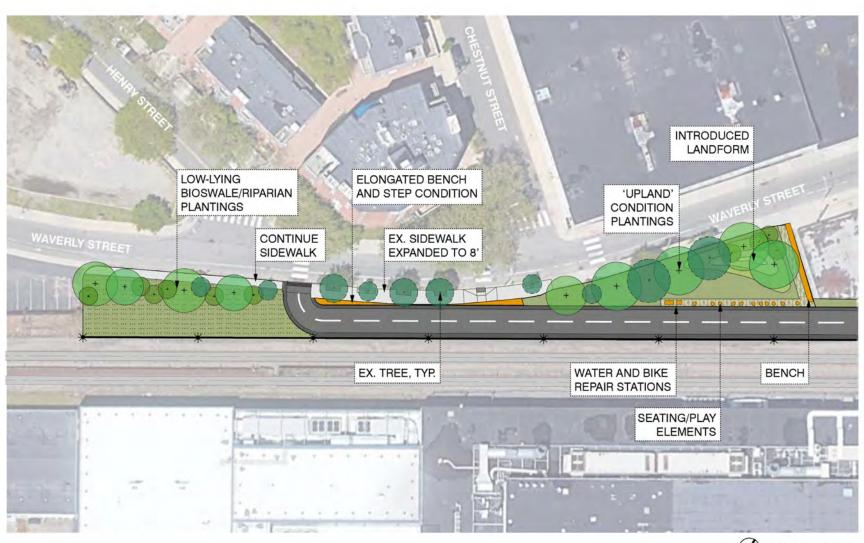
Planted Slope



Bioswale Tree Plantings



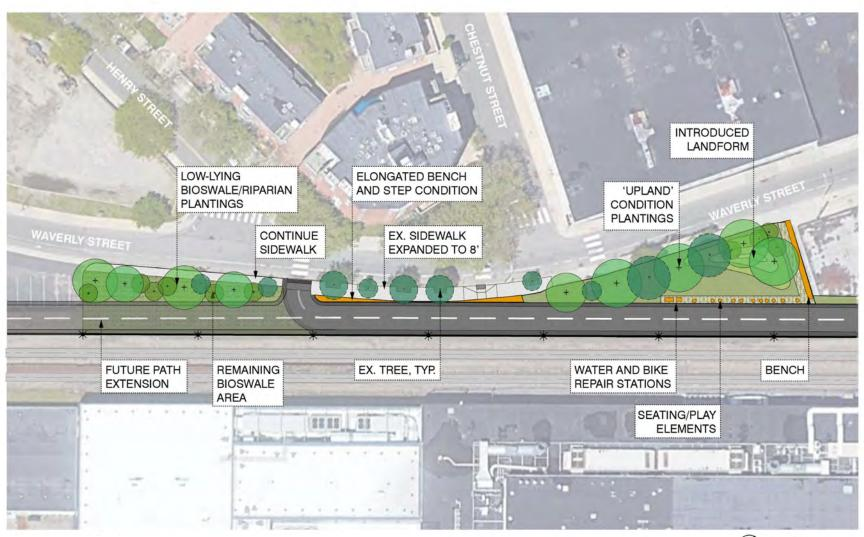
Pocket Park Design: Plan View





Pocket Park Design: Plan View

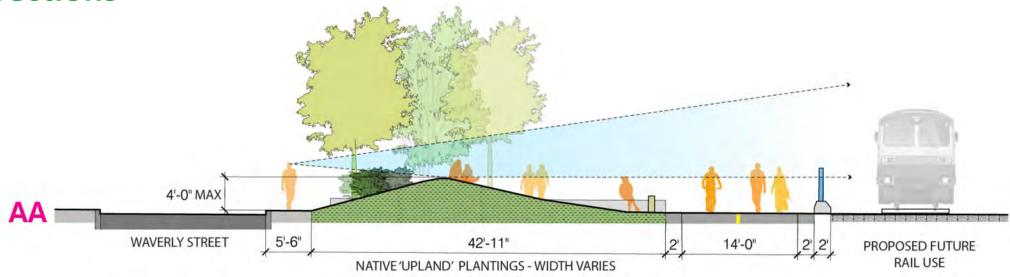
Room for Future Path Extension

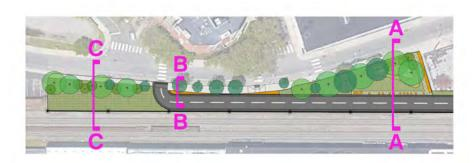




Pocket Park Design:

Cross Sections

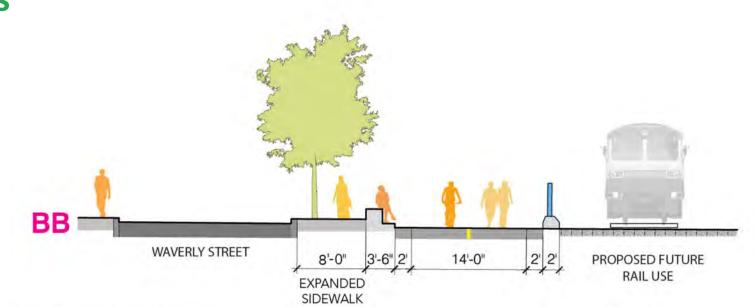







SOUTHERN PATH END AT WAVERLY STREET

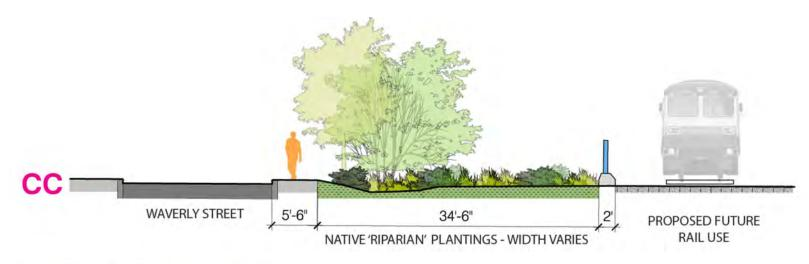
Pocket Park Design: Cross Sections





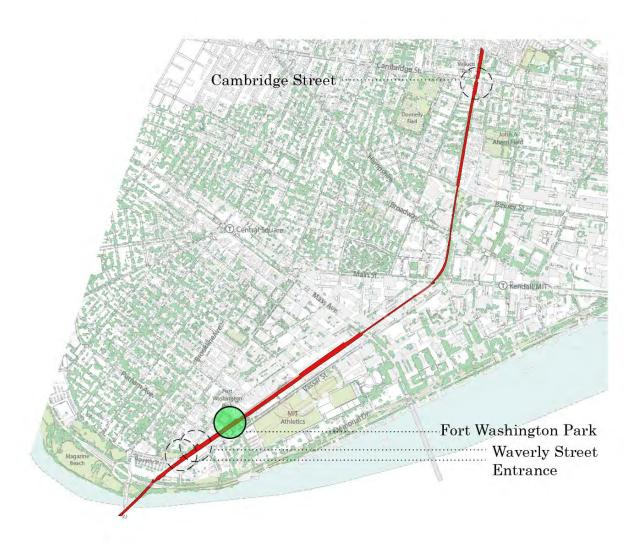
SOUTHERN PATH END AT WAVERLY STREET

Pocket Park Design: Cross Sections





Pocket Park Opportunity #2: Fort Washington Park





Precedent Images: Historical Context and Connectivity



Existing Brick at Fort Washington Park





Movable Tables and Chairs



Paved Pedestrian Allee



Multi-Use Path Divided With Plantings



Brick-Paved Pedestrian Path



Multi-Use Path with Edge Plantings



Pocket Park Design Option 1: Path-side Plaza

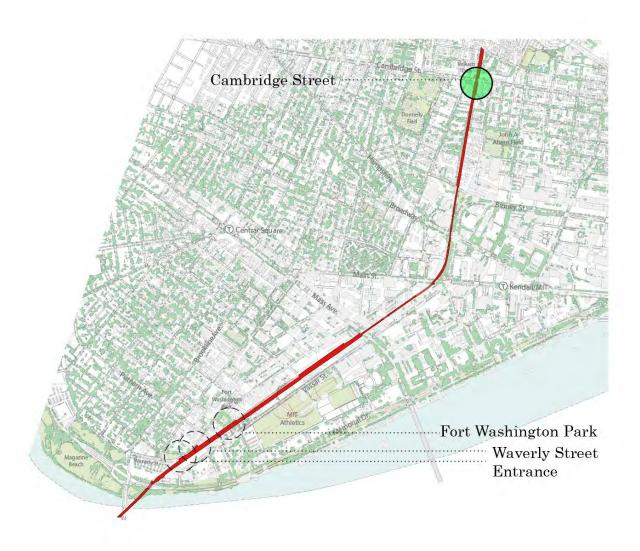




Pocket Park Design Option 2: Mass Plantings



Pocket Park Opportunity #3: Cambridge Street





Precedent Images: Arts and Gathering



Graffiti Alley - Central Square



Free Wall







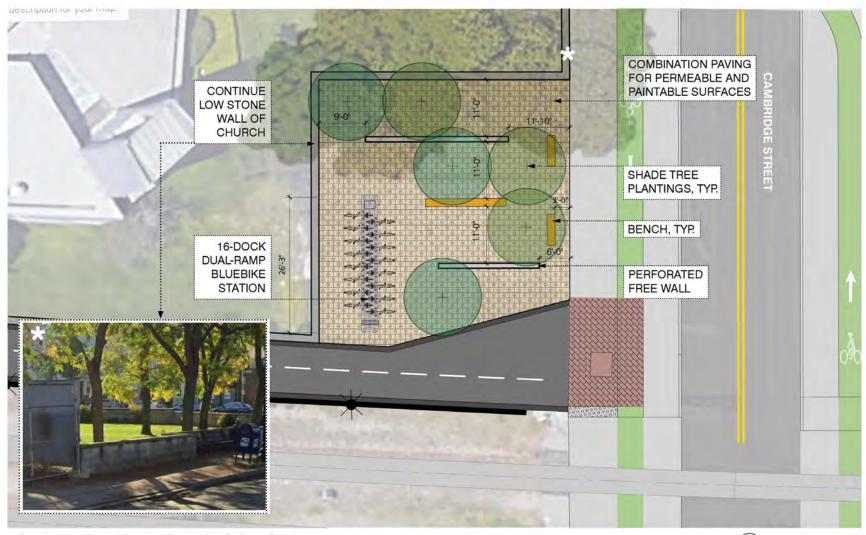
Communal Bench and Permeable Paving



Low Stone Wall of Neighboring Property

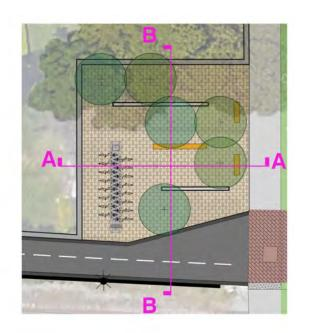


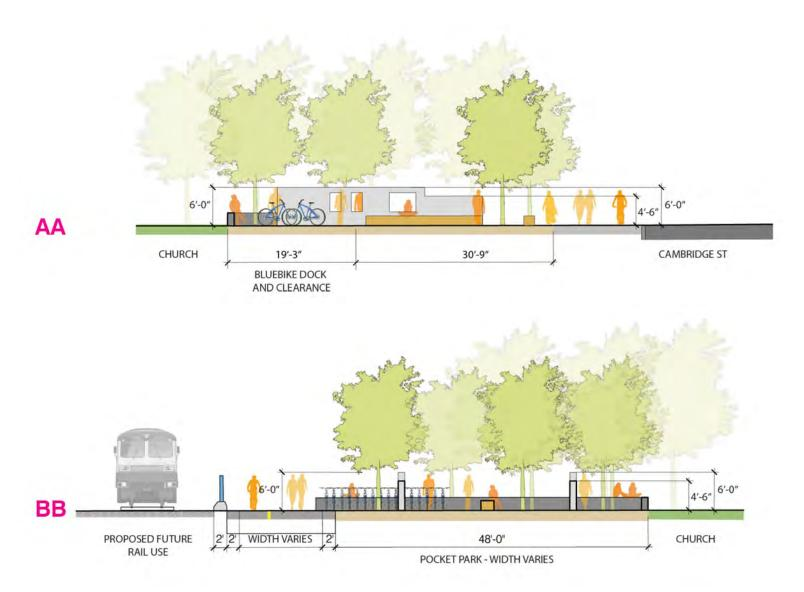
Pocket Park Design
Option 1:
Art Gallery Scheme
with Bluebike
Station





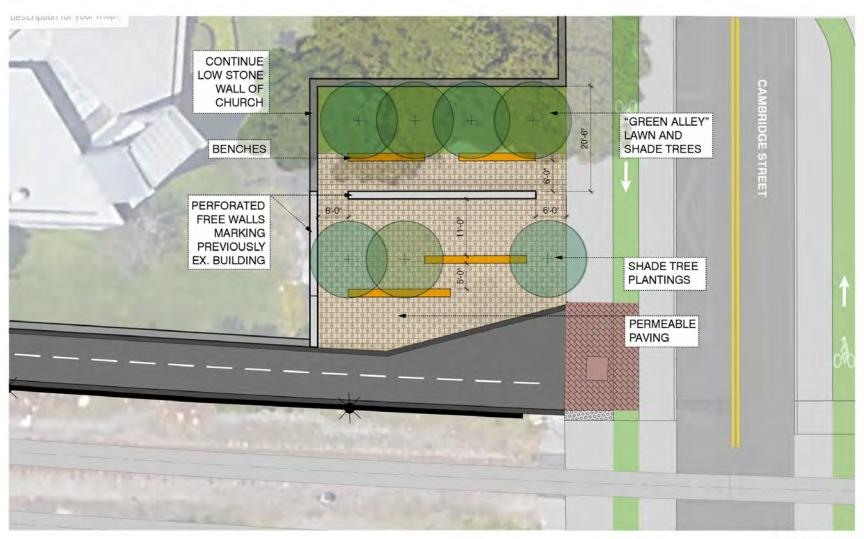
Pocket Park Design Option 1: Art Gallery Scheme Cross Sections





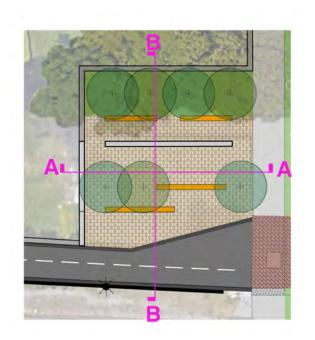


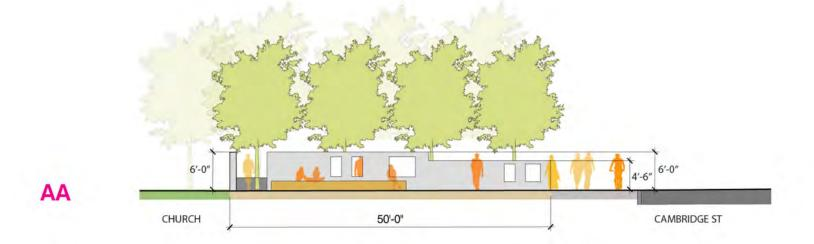
Pocket Park Design Option 2: Green Alley Scheme

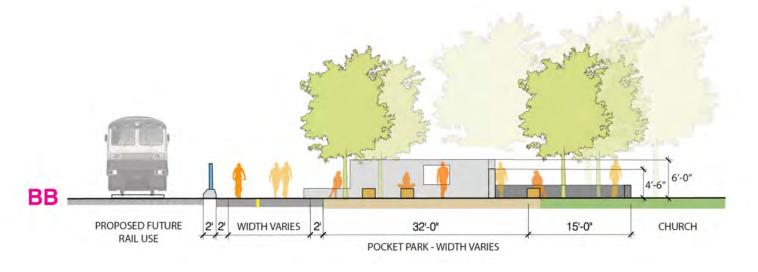




Pocket Park Design Option 2: Green Alley Scheme Cross Sections










WORKING GROUP DISCUSSION

"Raise hand" to speak

- If you wish to speak, click on "Raise Hand" in the Zoom application
 - On the telephone, enter * 9 on the dial pad
- Staff will call your name or phone number to acknowledge
- Before starting, please state your name and staff will confirm that we can hear you
- You will have two minutes to make your comment





NEXT STEPS

FURTHER RESOURCES

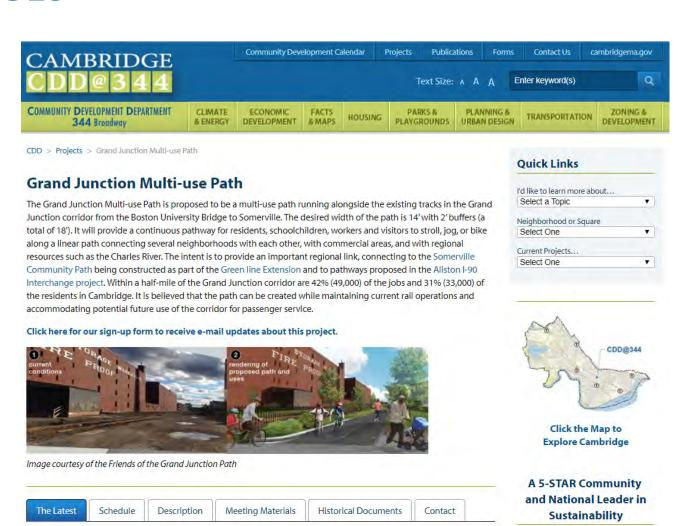
Next Meetings

- Outreach for Art Free Wall
- Working Group 75% design
- Public Meeting 100% design
- Public Meeting prior to construction

Find us online

CambridgeMA.gov/GrandJunction

- Project updates
- Design Working Group materials
- StoryMap
- Public Meeting
- Historical documents





PUBLIC COMMENT

"Raise hand" to speak

Public Comment

- If you wish to speak, click on "Raise Hand" in the Zoom application
 - On the telephone, enter * 9 on the dial pad
- Staff will call your name or phone number to acknowledge
- Before starting, please state your name and staff will confirm that we can hear you
- You will have two minutes to make your comment







THANK YOU

Bill Deignan, Transportation Program Manager **Andrew Reker**, Transit Planner

Cambridge Community Development Department

AReker@cambridgema.gov (617) 349-6959