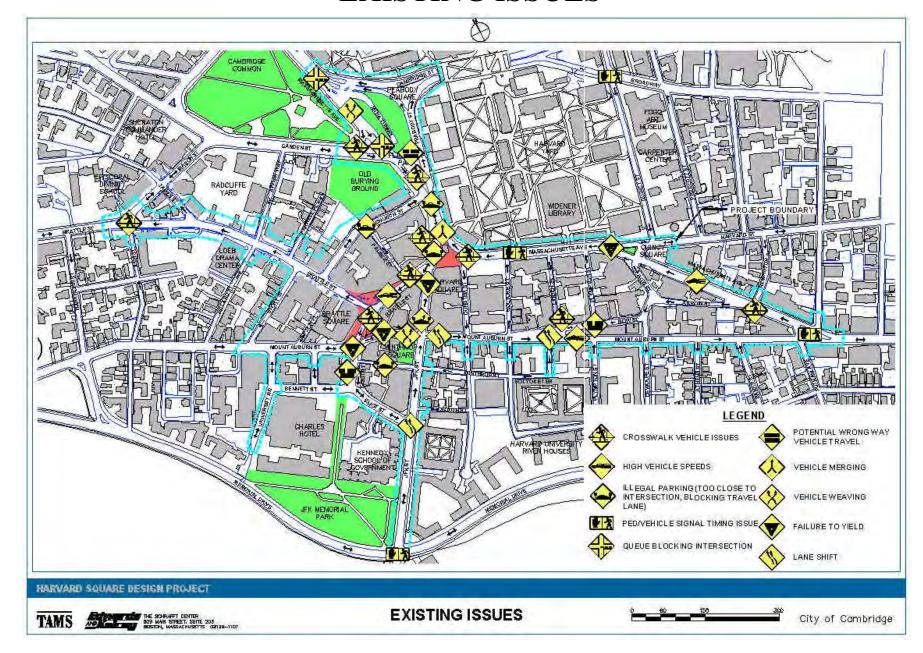
EXISTING ISSUES



<u>HOT SPOTS</u>

Specific Locations

1. Brattle Square Area from Palmer to Winthrop

- High vehicle speeds
- Failure of drivers to yield to pedestrians and general crosswalk / vehicle issues
- Missing crosswalks

2. Freedom Square Area including unsignalized crosswalks on Mt. Auburn Street

- High vehicle speeds
- Wide expanse of asphalt
- Lane shift
- Missing crosswalks
- Narrow bike lane

3. Massachusetts Avenue from Dunster to Out of Town News to Johnson Gate

- Vehicle weave
- Illegal parking
- Failure of drivers to yield to pedestrians
- Jaywalking

4. Church Street

- Narrow sidewalk with high pedestrian volumes
- Illegal parking

5. Winthrop and Palmer streets

- Narrow sidewalks not ADA compliant
- Illegal parking

6. No clear way for cyclists to travel west to east or east to west through the Square

- West to East from Brattle Street to Mt. Auburn (towards Central Square)
- East to West Massachusetts Avenue (from Central Square) to Brattle Street

7. No clear way for cyclists to travel from Harvard Square to northbound Massachusetts Avenue

Harvard Square to Porter Square

Area Wide Issues

1. Speeding vehicles

Causes safety problems for all users

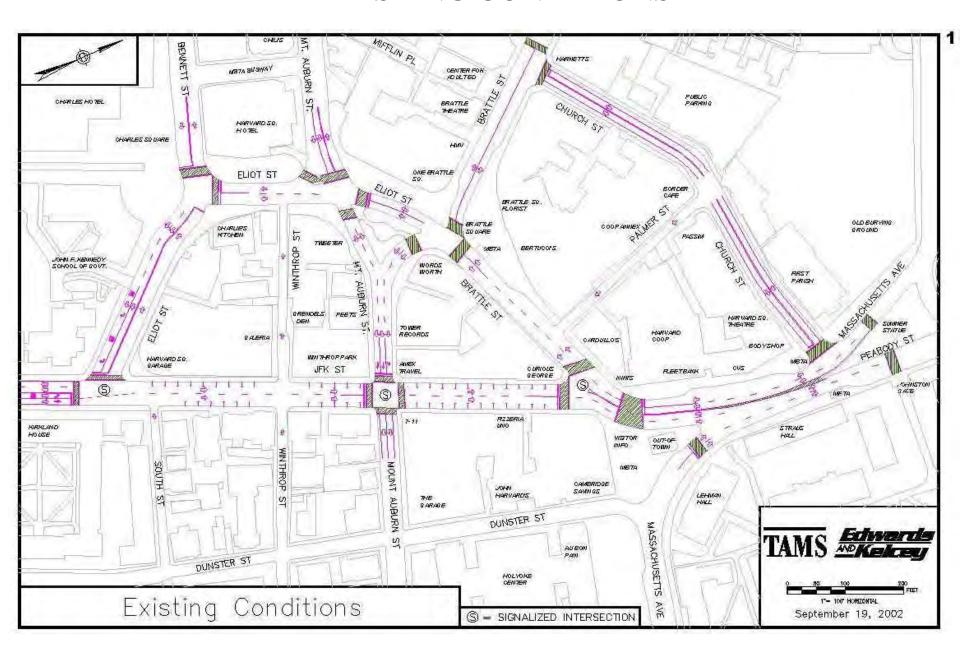
2. Crosswalk / Vehicle issues

- Failure of drivers to yield to pedestrians
- Illegal parking too close to intersections sightlines
- Visibility of crosswalks

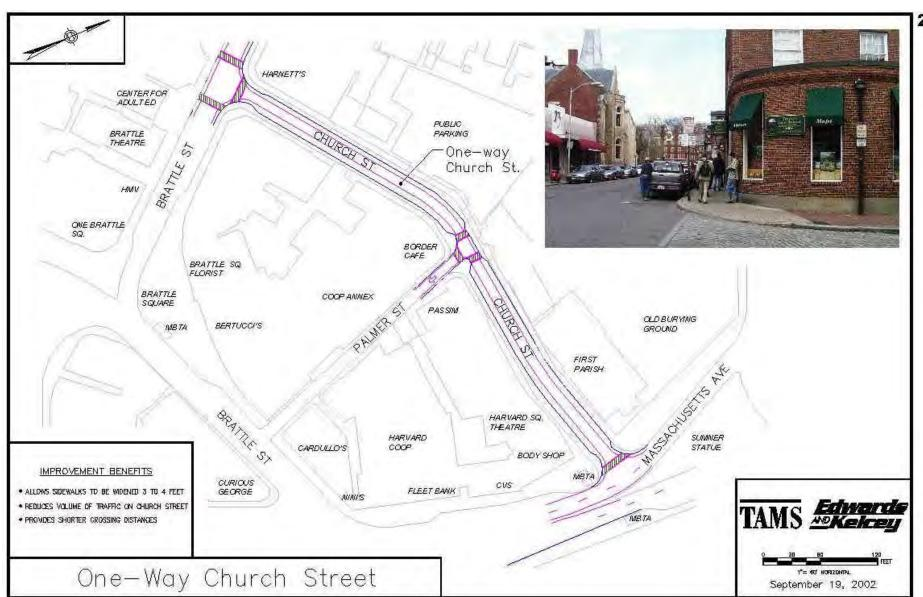
3. Difficulty of drivers to traverse the Square – wayfinding issues

- Confusion of 1-way streets
- Difficult to follow Massachusetts Avenue through the Square

EXISTING CONDITIONS

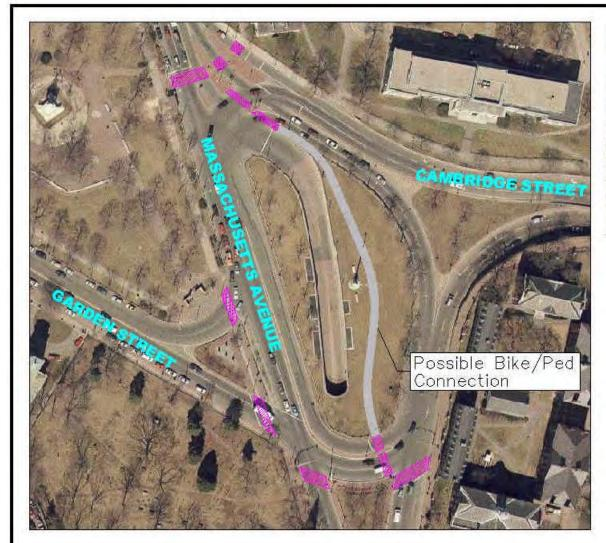


ONE-WAY CHURCH STREET



2

FLAGSTAFF PARK CONNECTION





GARDEN STREET APPROACH TO PEABODY STREET (Entrance to Flagstaff Park)

IMPROVEMENT BENEFITS

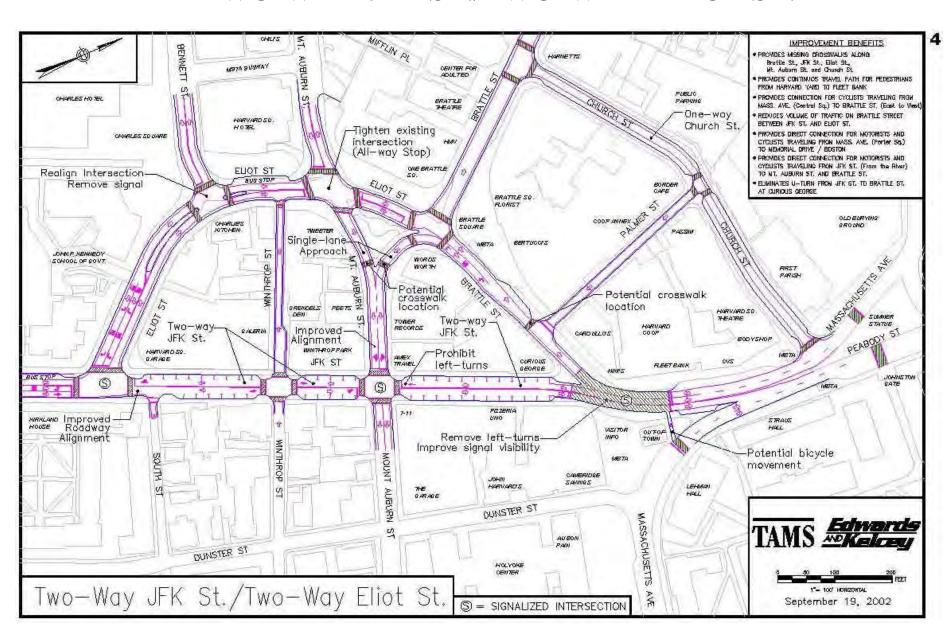
- PROVIDES ALTERNATIVE ROUTE FOR CYCLISTS AND PEDESTRIANS TRAVELING FROM HARVARD SQUARE TO NORTHBOUND MASSACHUSETTS AVENUE (Horvard Sq. to Porter Sq.)
- . OPENS UP CURRENTLY UNDER UTILIZED SPACE



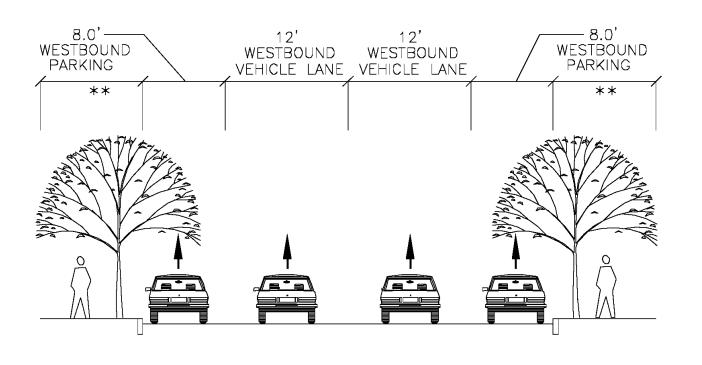
Flagstaff Park Connection

3

TWO-WAY JFK ST./TWO-WAY ELIOT ST.

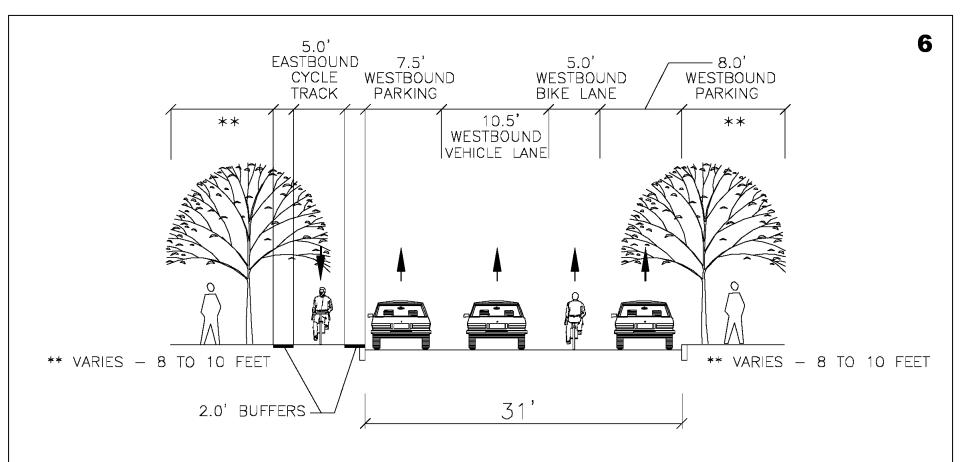






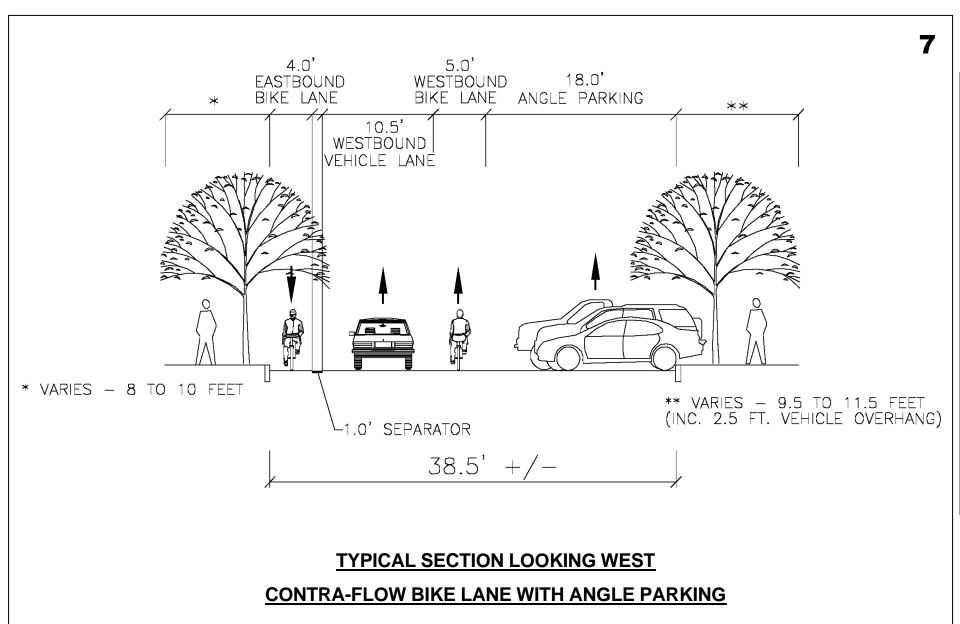
TYPICAL SECTION LOOKING WEST EXISTING CONDITIONS



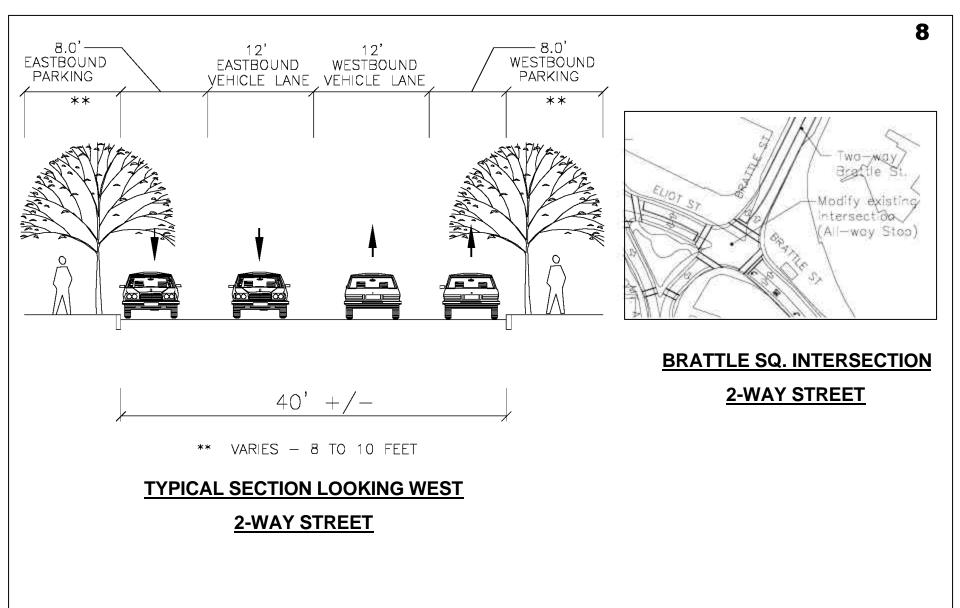


TYPICAL SECTION LOOKING WEST CONTRA-FLOW CYCLE TRACK (OFF-ROAD)

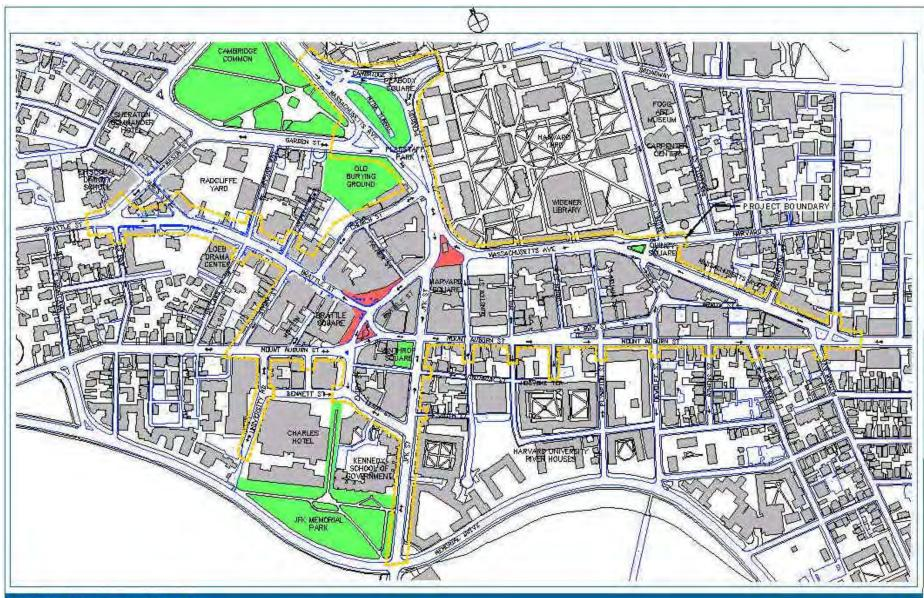












HARVARD SQUARE DESIGN PROJECT

TAMS

