







Working Group #4

Tuesday May 28, 2019

Today's Agenda

- Welcome and Logistics
 10 min.
- Introduction to Urban Design and Streetscape Design
 - River Street in Context
 - Streetscape Design Toolbox
- Public Art
- Streetscape Dot Exercise
- Public Comments
- Next Steps

15 min.

15 min.

20 min.

40 min.

10 min.

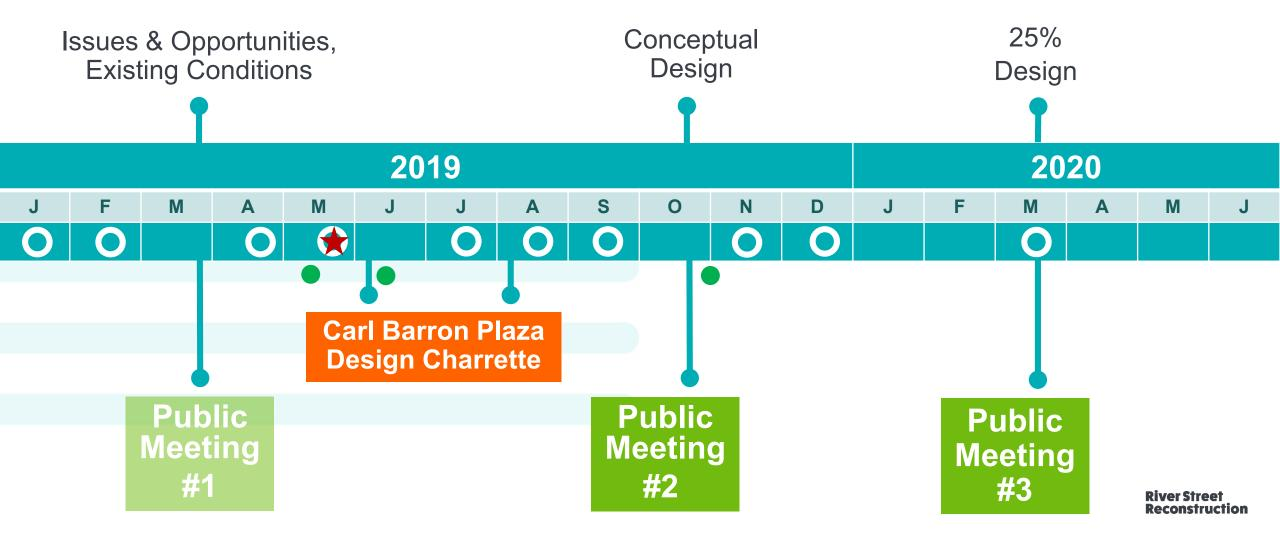
5 min.

Welcome and Logistics

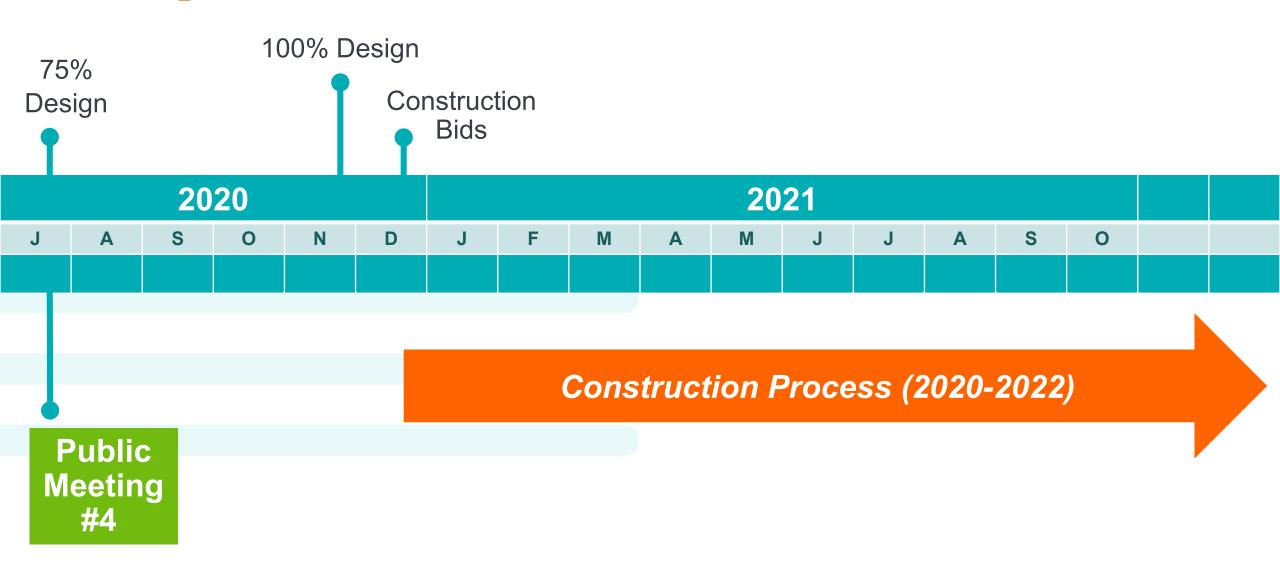


NEW Expected Timeline





Expected Timeline



Spring and Summer Schedule

New Working Group Schedule

- ✓ Working Group #4 Tues. 5/28
 - Working Group #5 Wed. 7/17
- Working Group #6 Tues. 8/27

Other Spring and Summer Activities

- ✓ Mobility/Safety Walk: Tues. 5/14
 - Outreach at Riverfest: Sat. 6/1
 - Carl Barron Existing Conditions: Open House on Wed. 6/5 and outdoors on Sat. 6/8
 - Urban Design Public Walk: Tues. 6/11
 - Carl Barron Design Charrettes: Thurs. 8/1 and Sat. 8/3, outdoors on Sat. 8/3



Working Group Meeting Agendas

- Working Group #5 Wed., 7/17
 - Mobility 101
 - Interactive Exercises for:
 - Memorial Drive to Putnam Avenue and/or
 - Typical Cross-Section
- Working Group #6 Tues., 8/27
 - Draft Conceptual Design Alternative Progress





Ground Rules

- Phones off
- Keep an open mind
- Respect other opinions
- Speak, and let others be heard
- Read agenda and materials before the meeting
- Request agenda changes prior to meeting
- Help us stay on schedule
- Public comments during public comment periods

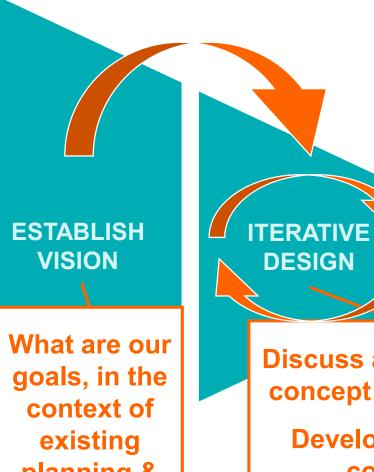




Building toward the design stage

IDENTIFY ISSUES

Define and analyze challenges and opportunities through perceptions and data



planning & policies?

Discuss and evaluate concept alternatives

> **Develop the final** concept

IMPLEMENTATION

River Street in Context

Definition of Urban Design

Urban Design – A variety of strategies, techniques, and tools used to give form and function to space. A holistic, comprehensive approach to the built environment that includes every aspect of how a city is put together. It includes the design of streets, parks, and open space; plazas and squares; benches, lighting, and trees; circulation and access (how people move to and through space); and how buildings look and feel (aesthetics and scale) and how they bring life to the spaces between them (frontage and activation).



Images from The Image of the City, Kevin Lynch 1960

Urban Design on a Street/Corridor

Sidewalks, small plazas, and other public realm elements are small areas where many different functions and physical elements co-exist. There are a number of urban design considerations that need to be accounted for, including, but not limited to:

- the physical setting of the street
- environmental considerations (light, air, noise, exhaust, etc.)
- the safety and comfort of users (pedestrians, cyclists, transit riders, drivers)
- materials and texture
- uses or programming of adjacent spaces

This type of urban design work on streets and sidewalks is referred to as *Streetscape Design*.


River Street's Existing Streetscape

- What are the existing conditions and site elements along the edges of River Street?
- How do these conditions vary along the length of the corridor?
- What qualities represent "human scale" and "vehicular scale" elements?
 - Human scale: size and shape that feels comfortable for a person traveling at walking speed to be near and use
 - Vehicle scale: size and shape that is easily comprehended and understood for people at higher speeds, allowing them to travel more comfortably at those speeds





Height and Setback Relative to Street Width



Human Scale

Example Attributes

- Comfortable at 3 mph (average walking speed)
- Small storefronts and spaces
- Small signs, medium font size, often at eye level or lower
- Many details
- People!

Example: Harvard Square





Vehicle Scale

Example Attributes

- Comfortable at 35 mph (River St speed limit is 25mph)
- Larger spaces, and buildings with large storefronts or little detail
- Large signs, huge font size, sometimes high overhead
- Few details (less motivation to slow down and see things)

Example: Alewife Brook Parkway





Understanding Human Scale and Vehicle Scale

River Street has a mix of human scale and vehicle scale attributes. Looking at different cross sections:

- What attributes do you see and where?
- Consider how River Street can become more human scale and comfortable for all users while still accomplishing its roles as an:
 - Infrastructure spine and
 - Regional roadway and
 - Neighborhood street and
 - Retail district and
 - Place to be and
 - Front yard.



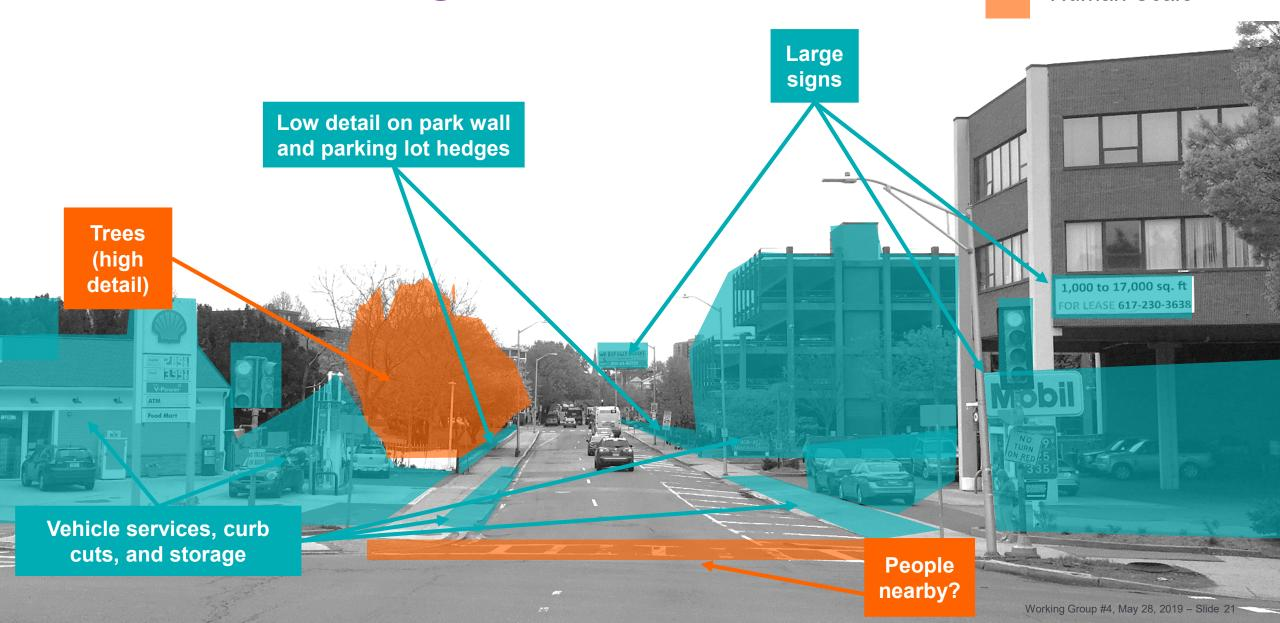
View @ Memorial Drive



Character @ Memorial Drive

Vehicle Scale

Human Scale



Riverside Press Park Edge



Whole Foods Parking Lot Edge



Height and Setbacks Near Whole Foods



View @ Pleasant Street



Human Scale



Heights and Setbacks near Pleasant



Edge near Pleasant



View @ Green Street



Vehicle Scale

Human Scale

Character @ Green Street



Edge near Green



What are our takeaways?

For example:

- River Street has a mix of characteristics?
- Character is more motor-vehicle scale toward Memorial Drive and more human scale after Putnam Avenue?
- High number of pedestrians at Central Square?

Do you agree/disagree? What else?





Streetscape Design Toolbox

Streetscape Elements



Western Avenue

Design Goals:

- Safe
- Inclusive
- Human Scale
- Ecological
- Multimodal
- Activated
- Resilient



Where Streetscape Design Tools are Deployed:



CURB

- Curbside Flex Zone
- Curb
- Buffer Zone: Planting / Furnishing / Signage
- Pedestrian / Walking



Sidewalk



Pedestrian Walking Zone



Furnishing Zone

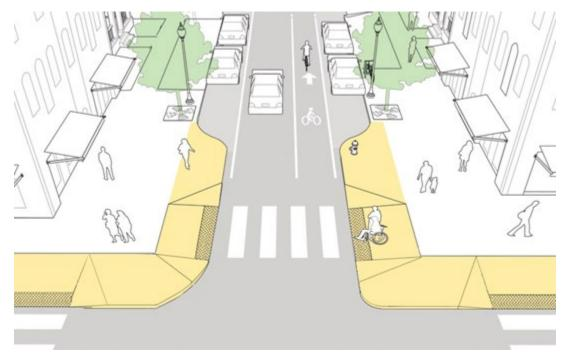


Bump Out / Curb Extension



One-Lane Street

Complex Intersection





Raised Side Street Crossing



Raised Side Street Crossing



Raised Side Street Crossing





Streetscape Tree Canopy



Accent Planting





Tree Pit

Tree Pit







Raised Planter

Raised Planter





Green Infrastructure



Bioswales

Stormwater Infiltration

Expanded Root Zone










Landscape Buffer

Landscape Space







City Bench Standard

Conversational Seating

Special Seating










Informal Seating



Informal Seating





Bike Racks



Bike Share Stations





Waste / Recycling Receptacle

BOTTLES CANS

Hanging Baskets



Planter Pot







Information Kiosk / Bulletin Board





Utility Cabinet



Lighting



Vehicular Scale Pole Light



Pedestrian Scale Pole Light




Lighting



Special Lighting

Special Lighting






Artful Play Elements



Small Play Features




Informal Play



Artful Play Elements



Experiential



Fun



Signage



City Park & Sq. Signage



Wayfinding Element






Interpretive Features



Historic References



Cultural Connections



Small Public Spaces



Pocket Park



Pocket Park



Welcoming Connections to Adjacent Parks



Linear Path Connection



Protected Plaza



Bus Stop Areas



Bus Shelter



Bus Signage





Bus Stop Amenities

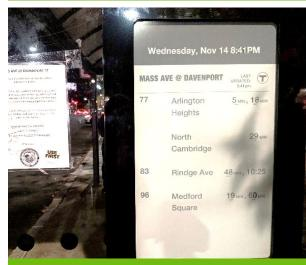




Bus Stop Curb Extension



Benches



Real-Time Information



Pavement Markings

Public Facilities



Public Restroom



Drinking Fountain



Discussion

- Other tools you think should be included?
- What have you liked/disliked about the toolbox elements that were presented?
- What challenges or unintended side effects do you see by utilizing these toolbox elements?







Public Art

Ritsuko Taho

- Former student and assistant professor at MIT
- Retired from professor role at Tokyo University of the Arts in 2017
- Often includes community participation and interactive features in her work
- Notable Work:
 - "Millenium Springs" 2006, Hollywood, Florida
 - "Rainbow Racoon" bridge, 2010, Tokushima City, Japan





"Multicultural Manifestoes"

- Installed in 1997 as part of current plaza design
- Includes glass towers, brass cylinders, and one bench
- Taho spent five months collecting "dream statements" via public meetings, workshops and "dream collection boxes" around Central Square, and inscribed them on brass cylinders






















CAMBRIDGE SUFFRAGE

Committee Charge: Commissioning a public art piece to commemorate the dedication of women in Cambridge to passing the Nineteenth Amendment (August 26, 1920).

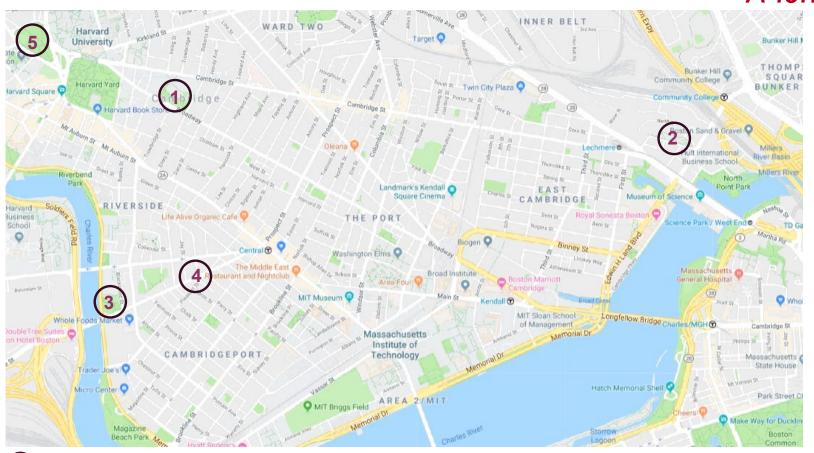
Location: Accessible, visible, connected to history, and space that would support installation.

A long march for suffrage.



CAMBRIDGE SUFFRAGE HISTORY

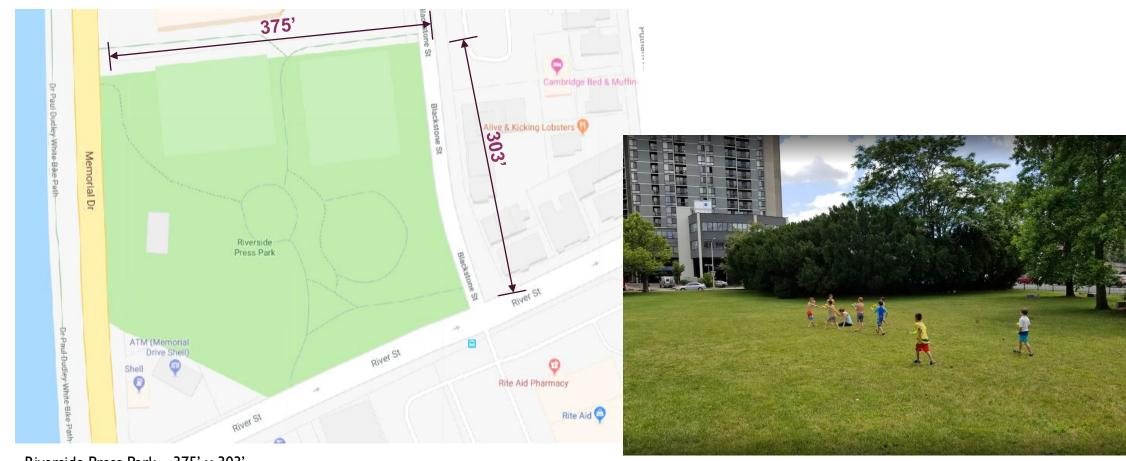
A long march for suffrage.



NG GROUP #4, MAY 28, 2019 – SLIDE

- Joan Lorentz Park
- Cambridge Crossing
- Riverside Press Park
- Norman M. **Tubman Square**
- Cambridge Common

RIVERSIDE PRESS PARK



Riverside Press Park – 375' x 303'

NG GROUP #4, MAY 28, 2019 – SLIDE





Riverside Press Park

RIVERSIDE PRESS PARK



Pros:

- Near river.
- Large open space.

Cons:

• Not near major transit hub.

TUBMAN SQUARE – RIVER STREET



Norman M. Tubman Square – 75' x 130'

NG GROUP #4, MAY 28, 2019 – SLIDE

7

TUBMAN SQUARE – RIVER STREET



Norman M. Tubman Square - River St & Kinnaird St

Pros:

- Close to location of the Women's Center.
- High visibility.
- Close to Central Square.
- Easily accessible.
- Will be fully reconstructed as part of the River Street project.
- Could be fully integrated into the redesign of the plaza.

Cons:

 Existing memorial marker to WWII veteran Lt. Norman M. Tubman (airforce navigator).

JAMES CRONIN PARK

Existing memorial – Example



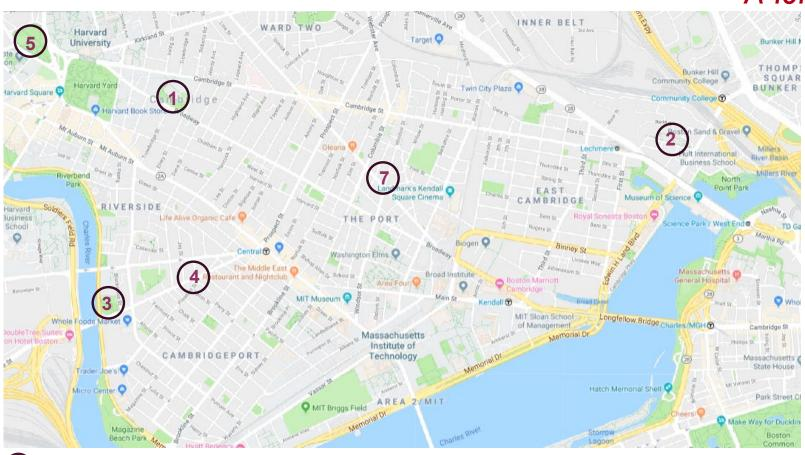


Existing Western Ave Location – James Cronin Park – Franklin St & Western



CAMBRIDGE SUFFRAGE HISTORY

A long march for suffrage.




- Joan Lorentz
 Park
- 2. Cambridge Crossing
- Riverside Press Park
- 4. Norman M. Tubman Square
- 5. Cambridge Common


NG GROUP #4, MAY 28, 2019 – SLIDE

Streetscape Dot Exercise

Streetscape Elements

React to precedent images to illustrate what you'd like to see.







Dot Exercise Guidelines

Working Group

- Break into smaller groups
- Each participant receives (3) dots in (3) colors.
- Green dots for images you really like.
- Yellow dots for images you are just okay with.
- Red dots for images you dislike.

Project Team

- Will help facilitate smaller group conversations
- Facilitator will capture key themes, likes, dislikes, takeaways
- Will use the feedback that has been received as a reference during the design process.

Tubman Square Edge Examples

North



Northeast



Tubman Square Edge Examples

Southwest




Southeast



Existing Tubman Square



What did we hear?





Public Comments

Next Steps

Cambridgema.gov/RiverStreet



CDD > Projects > River Street Reconstruction

River Street Reconstruction

The River Street Reconstruction project will upgrade the sanitary sewer, stormwater and water subsurface infrastructure while developing a new surface design for River Street, the bus terminal area at River and Magazine Streets near Central Square, and Carl Barron Plaza. The project aims to create a streetscape design that meets the needs of all the various users and in a way that engages the local community, contributes to overall enhancement of the neighborhood, and meets the City's goals related to infrastructure, transportation, and urban design.

The concurrent design of Carl Barron Plaza, the significant open space at the heart of Central Square will include consideration of public art, fixed and/or unfixed furniture, access, plantings, and landscaping. The design must also consider the complexity of transportation needs related to the bus bays adjacent to the Plaza and people moving through the plaza.

The community outreach and design processes will occur throughout 2019 and into early 2020. Construction is anticipated to begin in Spring 2020.

Click have to all the project

Click here to provide general comments and feedback.

<u>Please use this Public Input Map</u> to provide your inalong river Street and in Street Planton Flaza.





Click the Map to Explore Cambridge

A 5-STAR Community and National Leader in Sustainability

CDD@344



Upcoming events

- Carl Barron Plaza Existing Conditions
 - Open House: Wednesday, June 5, 6-9pm. Manning Apartments
 - Outdoor Engagement: Saturday June 8, 4-7pm. Carl Barron Plaza
- Urban Design and Local Business Walk: Tuesday, June 11, 6-8pm. Meet at Carl Barron Plaza
- Working Group #5 Meeting: <u>Wednesday</u>, July 17, 6-8pm at Manning Apartments
 - Transportation overview and toolbox
 - Interactive Design Exercises transportation and open space

THANK YOU!

riverstreet@cambridgema.gov