

WATERTOWN-CAMBRIDGE GREENWAY PROJECT







DCR Public Meeting – 25% Design

Monday, November 30, 2015 The Atrium School 69 Grove St, Watertown, MA



Commonwealth of Massachusetts

Governor

Charles D. Baker

Lieutenant Governor

Karyn E. Polito

Energy and Environmental Secretary

Matthew A. Beaton

Department of Conservation and Recreation Acting Commissioner **Daniel P. Sieger**



DCR Mission Statement

To protect, promote and enhance our common wealth of natural, cultural and recreational resources for the well being of all



Tonight's Meeting - Purpose

 Present the public with an update on the design process (25% design stage)

To obtain public input.

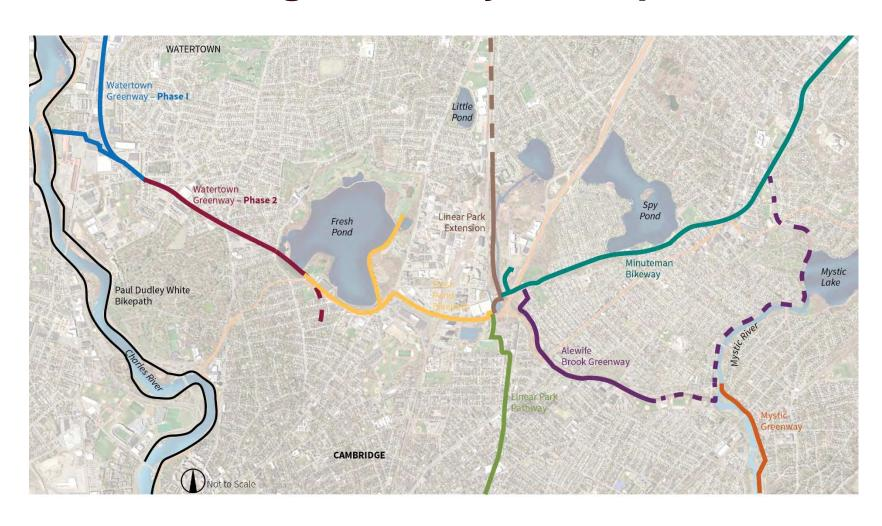


Watertown - Cambridge Greenway Vision

- Creation of a multi-use greenway, using the former B&M railroad right-of-way extending from Concord Avenue in Cambridge, through the Fresh Pond Reservation, under Huron Avenue and Mount Auburn Street and into Watertown.
- Completion of an important regional connection linking the Charles River path system, the Minuteman Bikeway, the Alewife Greenway and the Mystic River Reservation into an interconnected off-road pathway network.

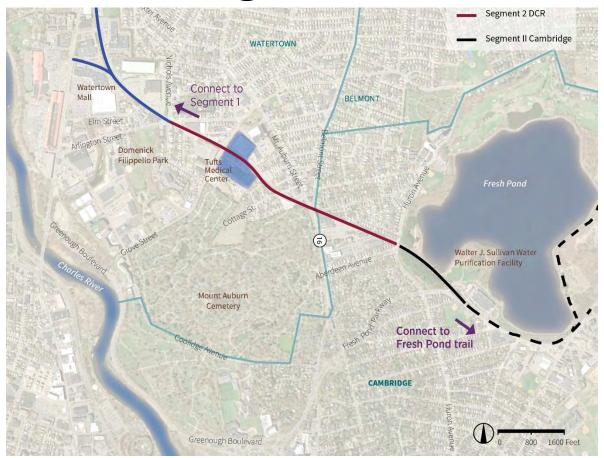


Regional Bicycle Map





Segment 2



 DCR and the City of Cambridge acquired the land for Segment 2 in May 2013.



Design Team



VHB – Greenway Survey & Design



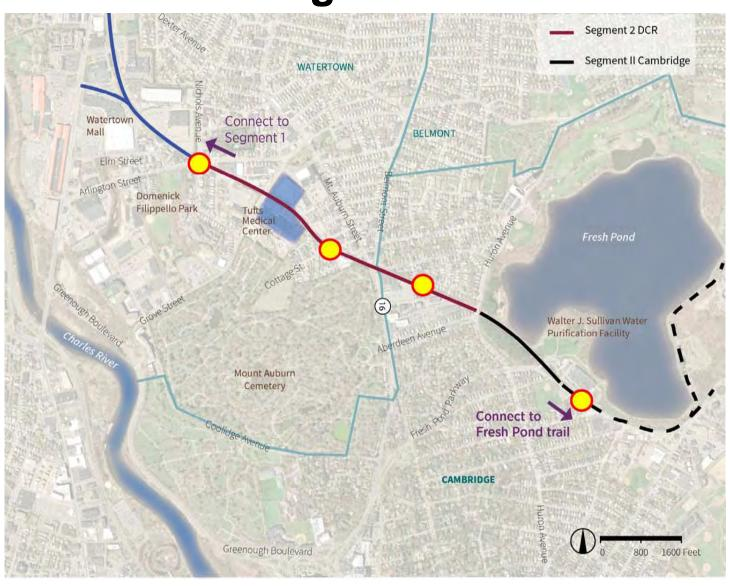
CRJA – Landscape Design & Planting



BR+A – Mt Auburn St Tunnel Lighting



Segment 2





Arlington Street





Arlington Street





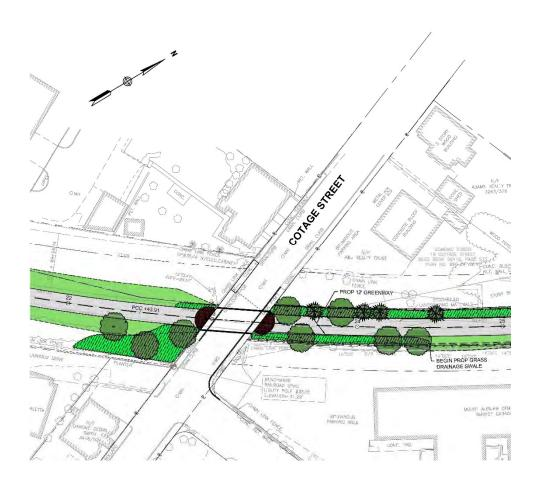
Cottage Street








Cottage Street



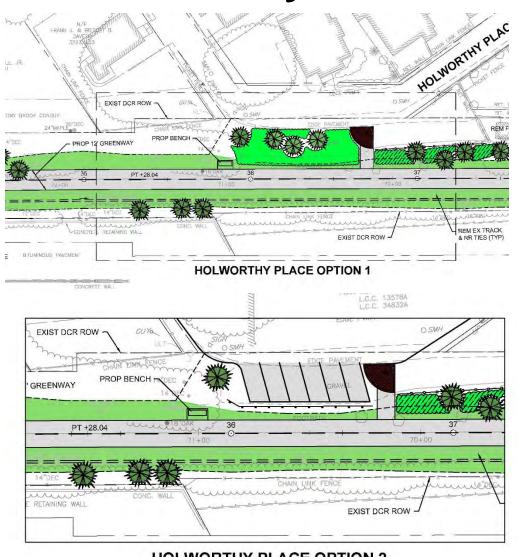


Holworthy Place





Holworthy Place



HOLWORTHY PLACE OPTION 2



Water Purification Facility Entrance





Water Purification Facility Entrance





Project Design Elements

- 16 foot wide path (12 feet paved, with twofoot shoulders)
- Multi–use path, ADA compliant
- 3 feet clear width from vertical obstructions
- Grass drainage swales
- Selective vegitation removal, planting, Landscape and interpretive elements (tbd at 75% design)
- Underpass lighting at Mount Auburn Bridge



Project Design Elements





Cambridge Review Process for Design – Fall 2015/Spring 2016

- Staff Interdepartmental Working Group Review
- Review by: Fresh Pond Master Plan Advisory Committee, Bicycle Committee, Pedestrian Committee
- Review and Approval by Water Board
- Review and Approval by Conservation Commission.



Design & Construction Schedule

- 50% design of Greenway to be completed February 2016
- Environmental permitting: NOI to Cambridge Conservation Commission & PNF to Mass Historic – February 2016
- Next Public Meeting (at 75% Design) March 2016
- State Highway Access permit for Bridges Spring/Summer 2016
- Design scheduled to be completed by Spring/Summer 2016
- Construction to begin Fall 2016 (pending funding availability.)



Additional Information

For more information:

http://www.mass.gov/eea/agencies/dcr/public-outreach/public-meetings/

If you have comments or suggestions on this project:

Submit online:

http://www.mass.gov/eea/agencies/dcr/public-outreach/submit-public-comments/

Write: Department of Conservation and Recreation

Office of Public Outreach

251 Causeway Street, Suite 600

Boston, MA 02114

Deadline: Tuesday, December 22, 2015

Note: Public comments submitted to DCR may be posted on the DCR website in their entirety.

If you have questions or concerns or wish to subscribe to a DCR general information or project-related listserv: contact DCR's Office of Community Relations at 617-626-4973 or Mass.Parks@state.ma.us.