

#### WATERTOWN-CAMBRIDGE GREENWAY PROJECT







#### DCR Public Meeting – 75% Design

Thursday, June 2, 2016
Russell Youth Community Center,
680 Huron Avenue, Cambridge



#### Commonwealth of Massachusetts

Governor

Charles D. Baker

Lieutenant Governor

Karyn E. Polito

Energy and Environmental Secretary

Matthew A. Beaton

Department of Conservation and Recreation Commissioner

Leo P. Roy



#### **DCR Mission Statement**

To protect, promote and enhance our common wealth of natural, cultural and recreational resources for the well being of all



#### **Tonight's Meeting - Purpose**

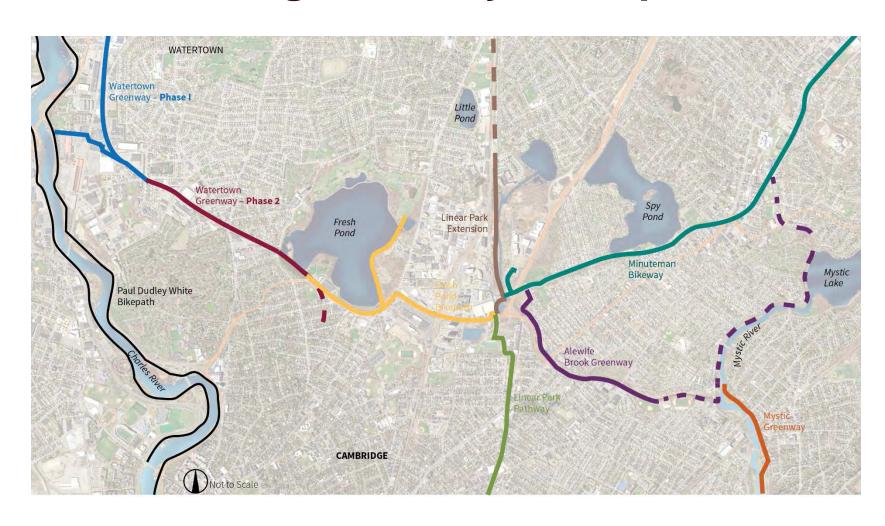
 Present the public with an update on the design process (75% design stage)

To obtain public input.

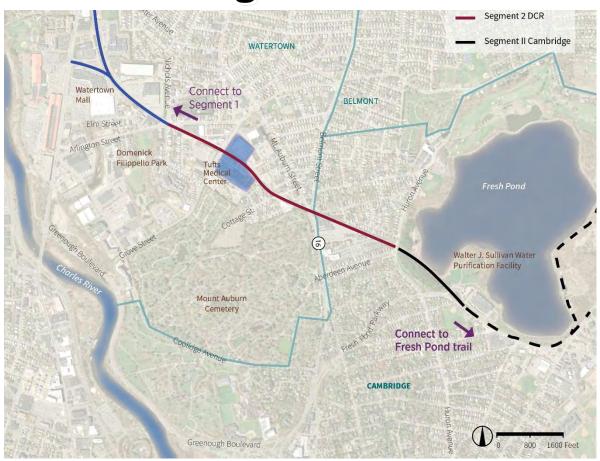
#### Watertown - Cambridge Greenway Vision

- Creation of a multi-use greenway, using the former B&M railroad right-of-way extending from Concord Avenue in Cambridge, through the Fresh Pond Reservation, under Huron Avenue and Mount Auburn Street and into Watertown.
- Completion of an important regional connection linking the Charles River path system, the Minuteman Bikeway, the Alewife Greenway and the Mystic River Reservation into an interconnected off-road pathway network.

#### Regional Bicycle Map



#### Segment 2



- Corridor Acquired (May 2013)
- Cost:
  - Cambridge \$200,000, DCR \$1,600,000



# Segment 2 Design Funding (Total = \$224,000)

#### Partnership Contributions (Total = \$90,000)

- Lawrence and Lillian Solomon Foundation
- The Arsenal Project
- Watertown Community Foundation
- Athenahealth
- Anonymous donor

#### **DCR**

- DCR Partnership Matching Funds Program (Total= \$90,000)
- DCR Capital Funding (\$44,000)

#### **Project Background**

- DCR completes construction of Segment 1 2011 (School St to Arlington St)
- DCR & Cambridge acquire Segment 2 (Arlington St to Fresh Pond Parkway) – May 2013
- Public Meetings
  - June 17, 2015 Presentation of Conceptual Design & Public Input
  - Nov 30, 2015 25% Design



#### **Design Team**



VHB – Greenway Survey & Design



CRJA – Landscape Design & Planting



BR+A – Mt Auburn St Tunnel Lighting

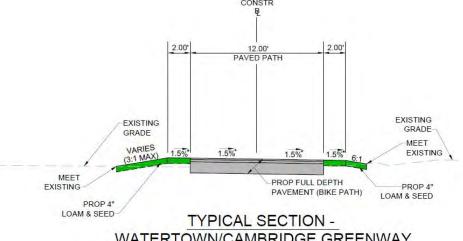


#### **Project Design Elements**

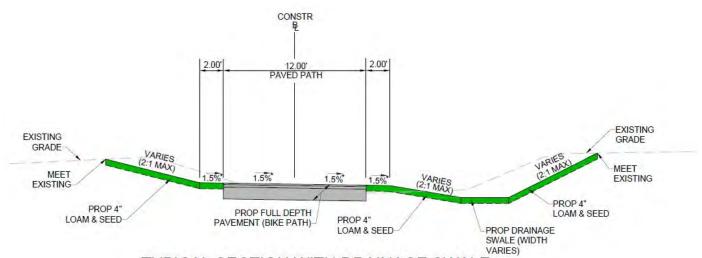
- 16 foot wide path (12 feet paved, with twofoot shoulders)
- Multi–use path, ADA compliant
- 3 feet clear width from vertical obstructions
- Grass drainage swales
- Selective vegetation removal, planting, Landscape and interpretive elements (tbd at 75% design)
- Underpass lighting at Mount Auburn Bridge



#### **Project Design Elements**



#### WATERTOWN/CAMBRIDGE GREENWAY



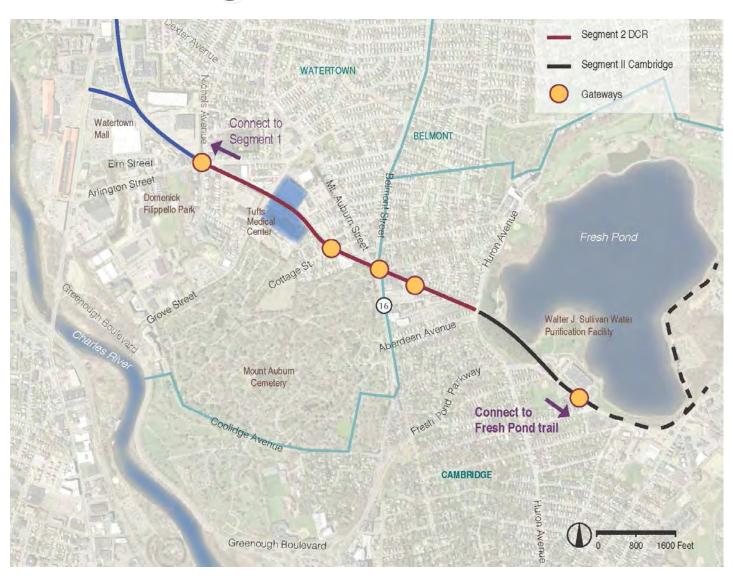
TYPICAL SECTION WITH DRAINAGE SWALE-WATERTOWN/CAMBRIDGE GREENWAY



## **Project Design Elements**




#### **Segment 2 Entrances**





## **Arlington Street**



### **Arlington Street**





## **Cottage Street**





### **Cottage Street**





## **Holworthy Street**



#### **Holworthy Street**



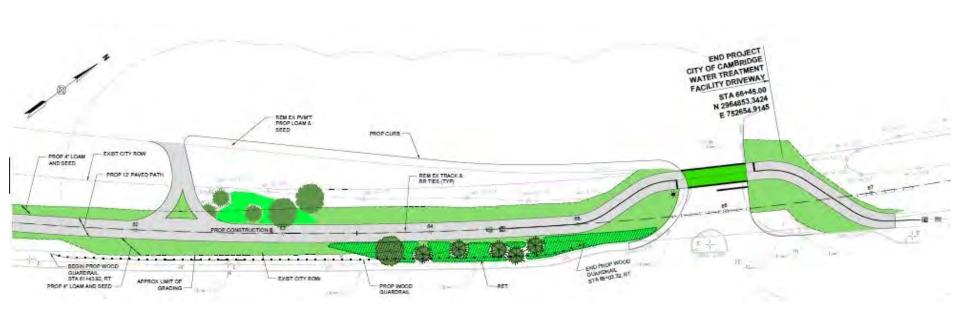


#### **Water Purification Facility Entrance**





### **Water Purification Facility Entrance**



### **Typical Plantings**

- Deciduous Trees
  - Nyssa sylvatica Tupelo or Blackgum
  - Quercus bicolor –Swamp White Oak
  - Quercus palustris –Pin Oak
  - Ostrya virginiana –Hophornbeam
  - Betula nigra RiverBirch





### **Typical Plantings**



- Evergreen Trees
  - Pinus rigida Pitch Pine
  - Pinus strobus EasternWhite Pine
  - Juniperus virginiana –Eastern Red Cedar
  - Picea glauca White Spruce

#### **Typical Plantings**

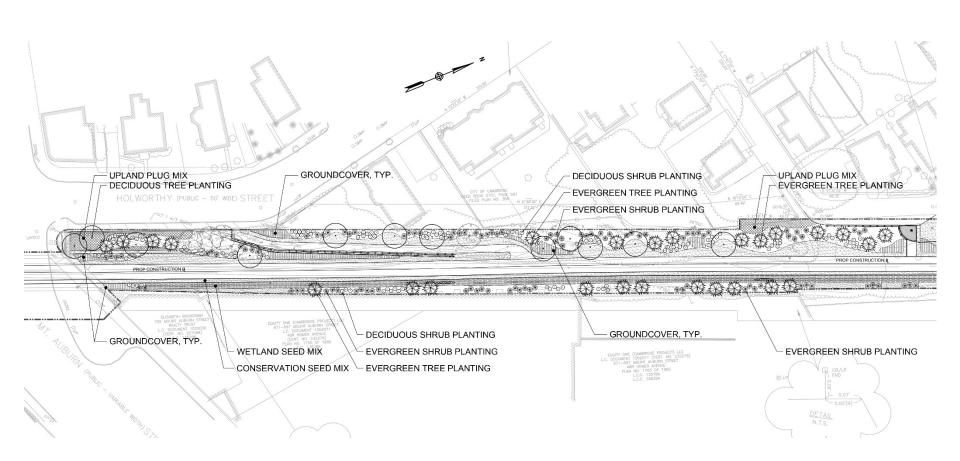
#### Shrubs

- Cornus amomum –Silky Dogwood
- Cornus racemosa –Grey Dogwood
- Cornus sericea –Redosier Dogwood
- Fothergilla major –
   Large Fothergilla
- Hamamelis virginiana –Common Witchhazel
- Rhus aromatica 'Grow Low' - Grow Low Sumac



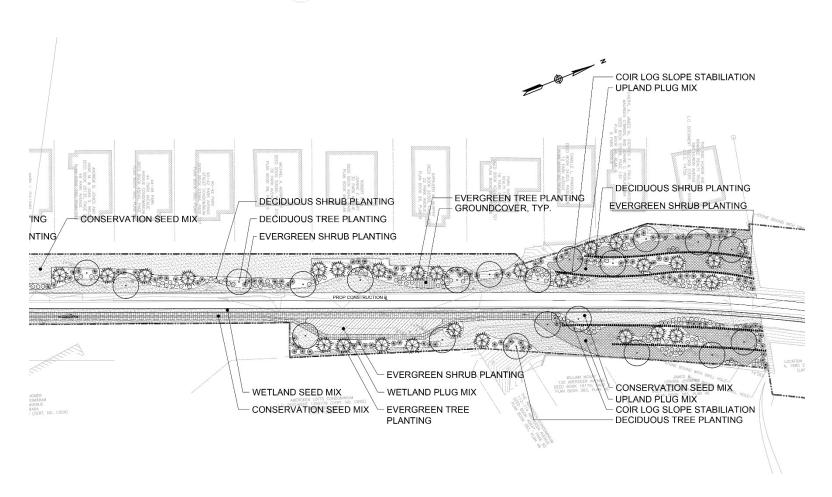


# Project Design Elements – Typical Planting Plan - Holworthy St.





# Project Design Elements – Typical Planting Plan - Huron Ave





# Slope Stabilization and Stormwater Management





## **Greenway Amenities**









## Community Review Process for Design – Summer 2016

- Review by: Cambridge & Watertown Bicycle
   Committees & Cambridge Pedestrian Committee
- Review and Approval by Watertown through Watertown Planning Department
- Review and Approval by Cambridge Water Board
- Review and Approval by Cambridge Conservation Commission.
- Abutter meeting

#### **Design & Construction Schedule**

- State Highway Access permit for Bridges Summer 2016
- Design scheduled to be completed by Summer 2016
- Environmental permitting: NOI to Cambridge Conservation Commission & PNF to Mass Historic – Summer 2016
- Construction to begin 2017 (pending funding availability preliminary cost for construction = \$2,100,000)



#### **Additional Information**

#### For more information:

http://www.mass.gov/eea/agencies/dcr/public-outreach/public-meetings/

#### If you have comments or suggestions on this project:

Submit online:

<u>http://www.mass.gov/eea/agencies/dcr/public-outreach/submit-public-comments/</u>

Write: Department of Conservation and Recreation

Office of Public Outreach

251 Causeway Street, Suite 600

Boston, MA 02114

Deadline: Monday, June 20, 2016

Note: Public comments submitted to DCR may be posted on the DCR website in their entirety.

If you have questions or concerns or wish to subscribe to a DCR general information or project-related listserv: contact DCR's Office of Community Relations at 617-626-4973 or Mass.Parks@state.ma.us.