

Volpe Site - Site Design

Volpe Site - Site Design

Principles (So Far) Interlude – Urban vs. Suburban Strategies **Comparative Districts** Discussion

Three Potential Approaches to the site Discussion

Volpe Site - Site Design


Recapitulation of principles (so far) for Open Space and Ground Level Life







Open Space: "Center of Gravity" for Kendall Square.











Open Space: Inclusiveness











Open Space: Comfort










Ground Level Life/Community Space: Activation of Streetscape











Ground Level Life/Community Space: Attracting the Broader Community









Ground Level Life/Community Space: Civic Participation / Local Ownership



"Center of Gravity"



Activation of Streetscape

Connectivity





Attracting the Broader Community

Inclusiveness




Civic Participation / Local Ownership

Comfort

Urban and Suburban **Spatial Strategies**

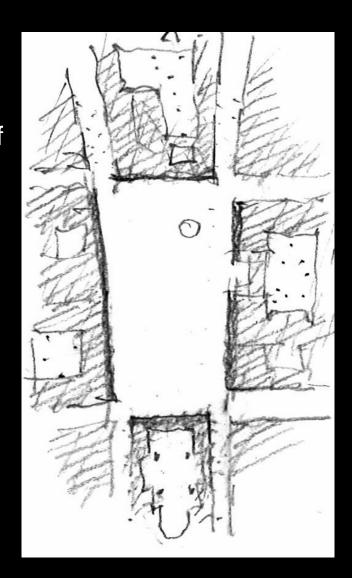
In The Suburban Condition:

- Buildings are the primary focus of attention.
- Open space is residual, a field on which buildings are placed and a buffer between buildings.
- Privacy is achieved through distance and screening by landscape.
- Buildings are designed to be seen from all sides.
- Building masses sprawl into open space.
- Architecture often assertively emphasizes the uniqueness of the building's program and/or identity.
- Densities are generally low. As density is increased, privacy tends to be lost.



In The Urban Condition:

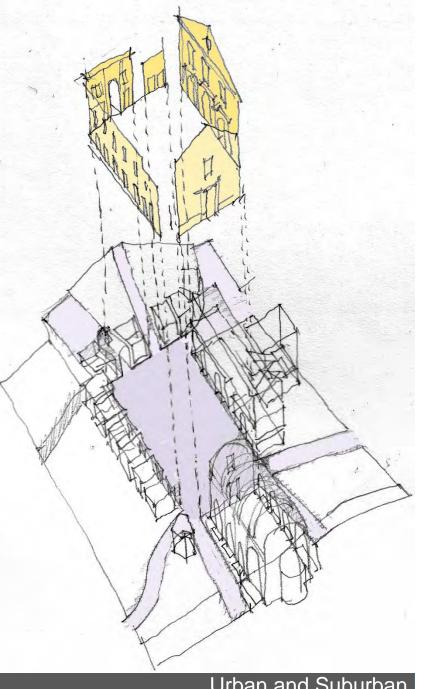
- Space is the primary medium of design and focus of attention.
- Public open spaces streets, squares, parks, and courtyards – are like rooms at the scale of the city.
- Open spaces constitute the Public Realm
- They connect disparate places, functions, individuals, programs, and meanings.
- The shared and interconnected spaces of the public realm enhance community.
- Building facades define public space.
- Architecture and landscape design work together to create the spaces of the public realm.
- Privacy is achieved by the demarcation of thresholds between spaces.



The Urban Condition

Space – room-like urban space, whether street, park, or square – is a vessel for experience, for memory and possibility, and for human connection.





The Past and Future of the City:

- Architectural and urban design since WW2 has generally avoided urban strategies and embraced suburban strategies.
- The low-density suburban paradigm is inherently less efficient in the use of land, energy, and resources.
- Even in higher density manifestations, the suburban paradigm's de-emphasis on the public realm is at odds with a sense of community: it prioritizes private privilege over public engagement.



The Past and Future of the City:

- There is a growing realization that the city the good and dense city of streets and squares and parks - will be instrumental in addressing the social and environmental issues of the 21st century.
- This will include adapting the design principles that made the traditional city a joy to be in to contemporary circumstances of scale and density.



Cambridge Research Park – Cambridge

University Park – Cambridge

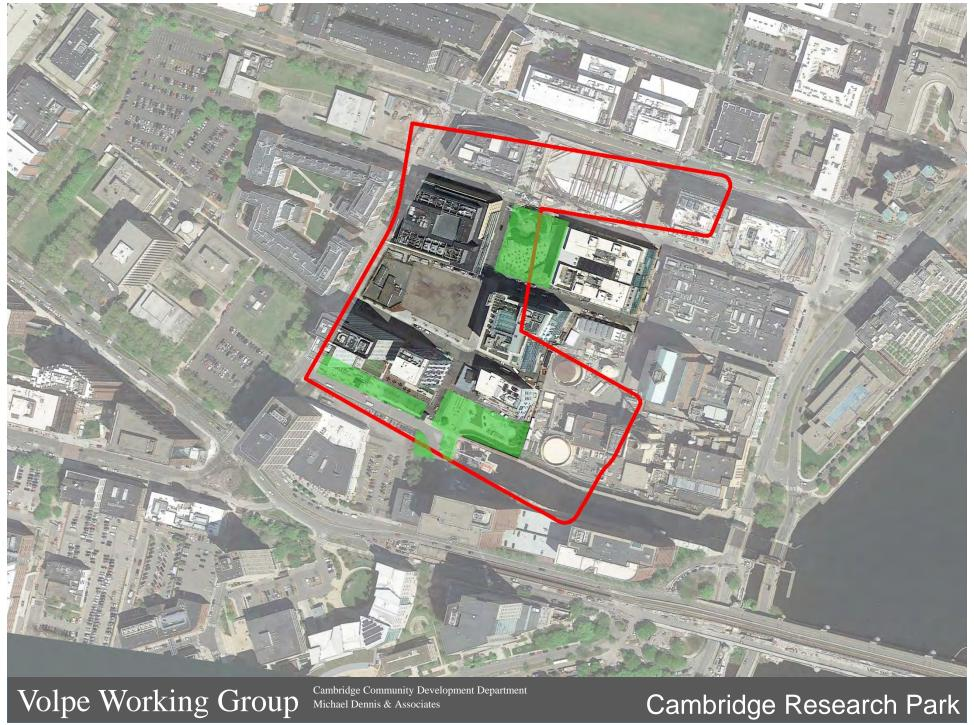
Assembly Row – Somerville

Seaport District – Boston


- What do you feel when you visit these districts?
- What are their strengths and weaknesses?
- How do they relate to the principles we've developed so far?
- Do you feel invited to be in them?
- How do they connect with their surroundings?
- Will they attract diverse user groups and be active at different times of day?
- Do they provide a range of socially intimate spaces and/or space for community programming?
- How would you imagine using this place in your daily life?



Cambridge Research Park

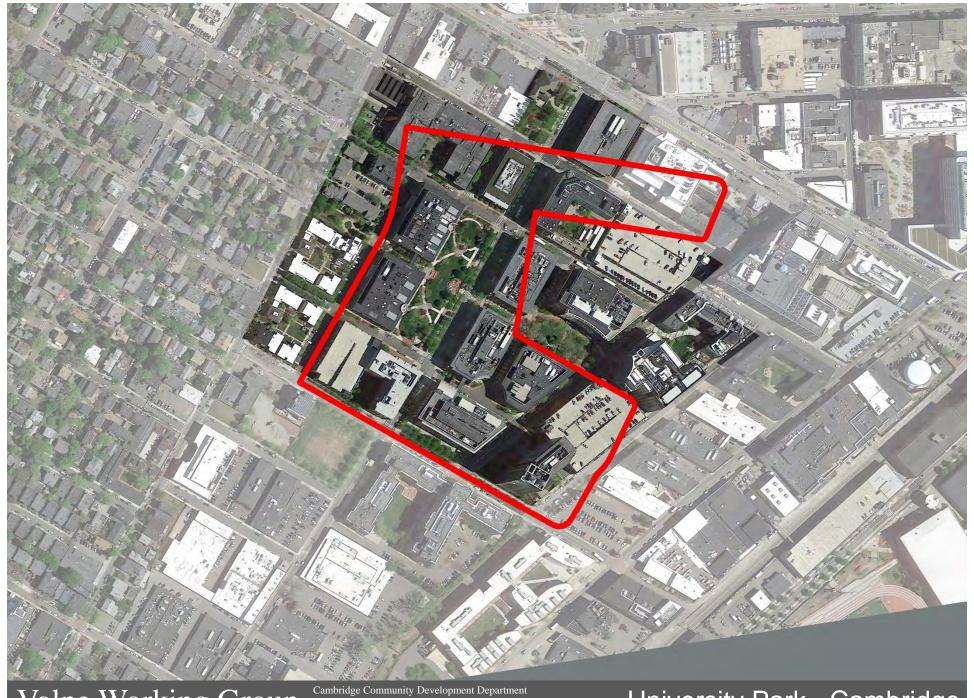


Cambridge Research Park



Volpe Working Group Cambridge Community Development Department Michael Dennis & Associates

Cambridge Research Park



Volpe Working Group Cambridge Community Development Michael Dennis & Associates

University Park - Cambridge



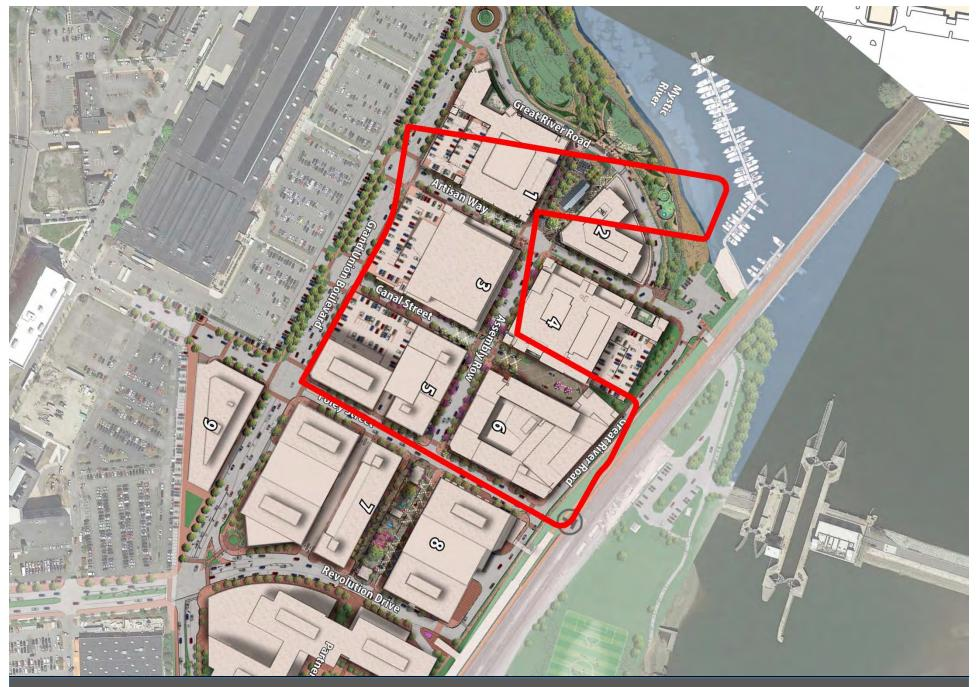






Volpe Working Group Cambridge Community Development Department Michael Dennis & Associates

University Park - Cambridge













Volpe Working Group

Michael Dennis & Associates

Boston Seaport District



Volpe Working Group Cambridge Community Development Department Michael Dennis & Associates

Boston Seaport District









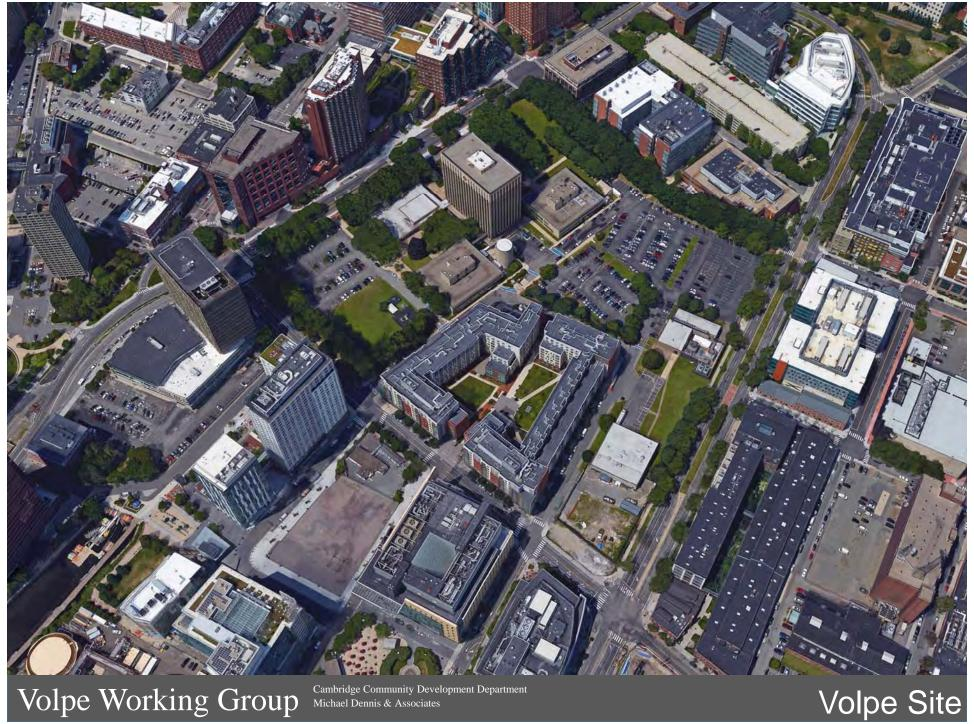








- What do you feel when you visit these districts?
- What are their strengths and weaknesses?
- How do they relate to the principles we've developed so far?
- Do you feel invited to be in them?
- How do they connect with their surroundings?
- Will they attract diverse user groups and be active at different times of day?
- Do they provide a range of socially intimate spaces and/or space for community programming?
- How would you imagine using this place in your daily life?



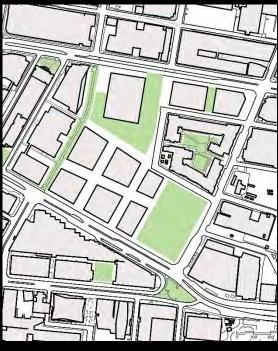
Volpe Site

Site Design

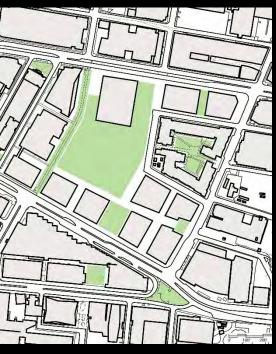
Three potential arrangements of the site's Public Spaces



North/South Park along Fifth Street



Park at Broadway and Third Street



Central Park on Fifth Street, and **Public Square on Broadway**

Site Design Intentions of the Three Approaches:

Public open space – room-like urban space: street, park, and square – is a *Vessel* for experience,

for memory and possibility, and for connection.



Site Design Intentions of the Three Approaches:

Ground Level Life –
shopping, eating, playing,
meeting, talking,
demonstrating, exhibiting –
is the glue.





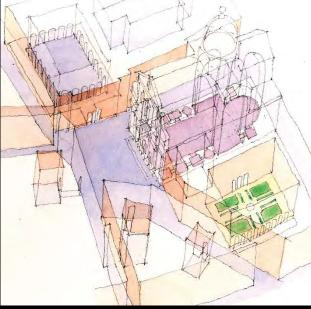




Site Design Intentions of the Three Approaches:

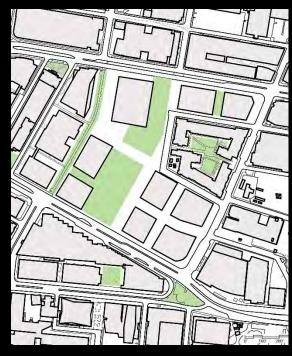
The site's Civic Structure – the form and arrangement of its interconnected public open spaces: streets, parks, and squares – should be designed to make the Volpe site a good place to be, and an integral part of the city.



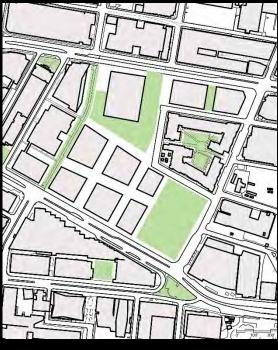




Three potential arrangements of the site's Public Spaces



North/South Park along Fifth Street



Park at Broadway and Third Street



Central Park on Fifth Street, and Public Square on Broadway







North/South Park



Volpe Working Group

Cambridge Community Development Department Michael Dennis & Associates

North/South Park w/ Galleria







Volpe Working Group Cambridge Community Development Department Michael Dennis & Associates

Park at Broadway and 3rd Street













What do the three approaches have in common?

- Public open space is primary.
- Public open spaces are coherent.
- Public open space is the forum for community.
- A variety of types and sizes of spaces provide "niches" for different kinds of uses.
- Ground level uses retail and community are the glue.
- Architecture defines public space.
- Landscape design reinforces the configuration and character of the spaces.
- The landscape of the new Volpe Building is integrated with the entire district.

Three potential arrangements of the site's Public Spaces







North/South Park along Fifth Street

Park at Broadway and Third Street

Central Park on Fifth Street, and Public Square on Broadway

- What are the distinct benefits/drawbacks of each approach?
- How do the different approaches reflect the principles we've already discussed?
- What should be the priority outcomes for the site?

