

Volpe Working Group

Cambridge Community Development Department Michael Dennis & Associates

#### Volpe Site: Site Design

## Vision & Principles - Preliminary

#### Volpe Working Group

## Vision & Principles - Preliminary

Vision for the Volpe District

Principles

- Public Space
- Ground Level Life
- Built Form

Discussion

## Vision for the Volpe Site

Volpe Working Group

## Vision for the Volpe Site

A Center of Gravity for Kendall Square A Place that Makes Connections

Volpe Working Group

## Vision: A Center of Gravity



A unique and memorable place Warm and inviting Destination for people from all over Live, work, and play in a pedestrian focused environment

Volpe Working Group

Cambridge Community Development Department Michael Dennis & Associates Vision: A Unique and Memorable Place

#### Vision: A Center of Gravity





The Heart of Kendall Square – you know that you're <u>Somewhere !</u>

Place where people are seen and can meet

Home for community events and gatherings

An exclamation point for Cambridge; height and density, and texture and diversity too

#### Volpe Working Group

Cambridge Community Development Department Michael Dennis & Associates Vision: A "Center of Gravity"

## Vision: A Place that makes Connections



A Nexus - brings diverse people, ideas, & functions together:

- Residential, research, innovation, office, retail, recreation, collaboration, meeting
- Community, culture, and nature

Volpe Working Group

## Vision: A Place that makes Connections



A Crossroads – linked to the surrounding districts and neighborhoods Inviting to residents, workers, and visitors Active during daytime, evenings, and weekends

#### Volpe Working Group

Cambridge Community Development Department Michael Dennis & Associates Vision: A Place that makes Connections

## Principles for the Volpe District

- 1. The design of the pubic realm will create a sense of place.
- 2. Open space will be inclusive, connective, and comfortable.
- 3. Ground level life will be diverse and engaging: active streetscape, attract the broader community, encourage community participation.
- 4. Housing will cater to a variety of demographics.
- 5. Buildings will reinforce the district's sense of place by defining and enriching the public realm.
- 6. Buildings will contribute to the city as a whole.

#### Volpe Working Group

Cambridge Community Development Department Michael Dennis & Associates

#### Principles

# Principle: The design of the public realm will create a sense of place



The site's public open spaces will be the heart of Kendall Square.

The site's public spaces - streets, squares, courtyards, parks, and primary public interior spaces - will be unique, varied, legible, and memorable.

#### Volpe Working Group

Cambridge Community Development Department Michael Dennis & Associates



Landscape and architectural design will work together to from public space, enrich its character, and support a multitude of uses

#### Volpe Working Group

Cambridge Community Development Department Michael Dennis & Associates



Room-like public open space: street, park, courtyard, passage, and square – is the *Vessel* for community.

Volpe Working Group

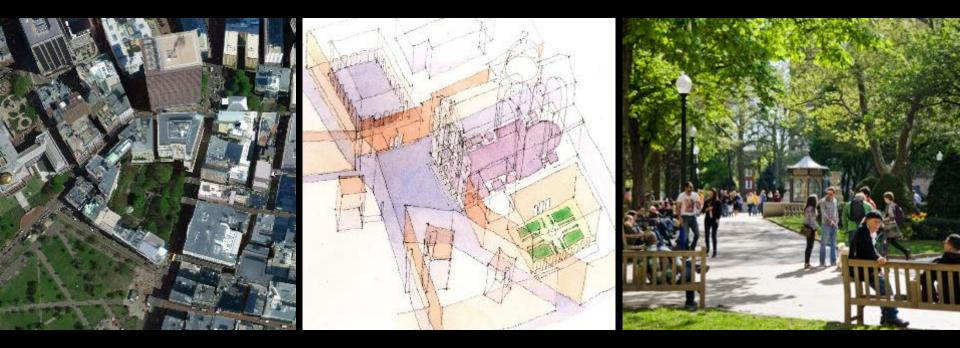
Cambridge Community Development Department Michael Dennis & Associates



Ground Level Activity: shopping, eating, playing, meeting, talking, demonstrating, exhibiting – is the glue.

Volpe Working Group

Cambridge Community Development Department Michael Dennis & Associates



The site's interconnected public spaces - streets, squares, courtyards, parks, and primary public interior spaces - will be unique, varied, legible, and memorable.

#### Volpe Working Group

Cambridge Community Development Department Michael Dennis & Associates



The site's public open spaces will organize the site, foster connections between people, and link the site with the surrounding neighborhoods.

#### Volpe Working Group

Cambridge Community Development Department Michael Dennis & Associates

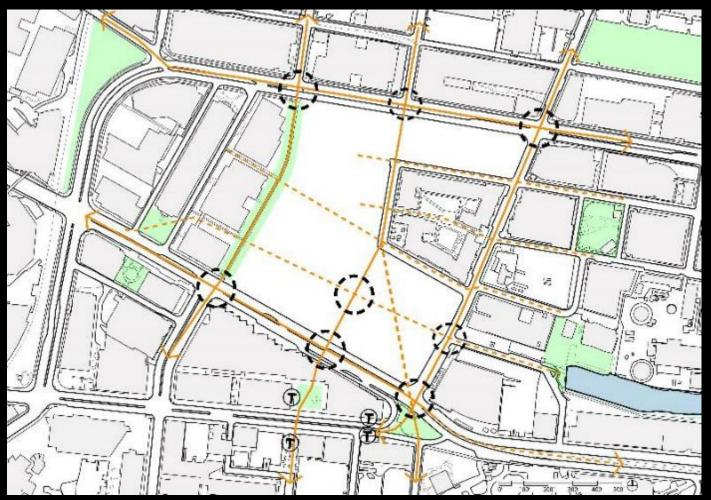


Public spaces within the site will be interconnected with each other, and with other key public spaces in Kendall

Lattice of circulation routes

Volpe Working Group

Cambridge Community Development Department Michael Dennis & Associates

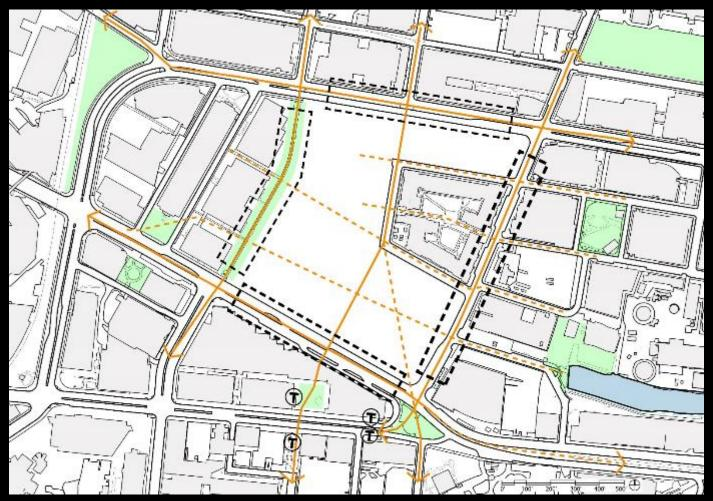


Key urban intersection points and nodes of activity.

Thoughtfully inviting transitions and entrances to the site will link it to the surrounding districts and neighborhoods

Public Space

Volpe Working Group



Bordering streets are currently barriers.

They should become connectors: zippers linking the site to the adjoining neighborhoods.

Volpe Working Group

Cambridge Community Development Department Michael Dennis & Associates



The site of the new Volpe Building should be seamlessly connected to adjoining public open space.

Volpe Working Group

Cambridge Community Development Department Michael Dennis & Associates

## **Principle: Inclusiveness**



The site's public spaces – parks, squares, streets, courtyards, covered public spaces – will be inclusive and offer a variety of uses and kinds of experiences.


Amenities for multiple generations – children to seniors

Complementary and integrated uses.

Volpe Working Group



#### **Principle: Inclusiveness**



## Enough activity to draw in a critical mass of users, which will draw in more people

Volpe Working Group

Cambridge Community Development Department Michael Dennis & Associates

#### **Principle: Inclusiveness**



Interactive and fun Year-round interest

Volpe Working Group

Cambridge Community Development Department Michael Dennis & Associates

## Principle: Comfort



The site's public spaces will provide sunlight and warmth, protection from wind. Trees, water features, movable furniture, opportunities to linger. Feeling of safety – eyes on the space, lighting. Public spaces will range in scale from grand to intimate.

Public Space

#### Volpe Working Group

## Principle: Comfort



Open spaces will be defined by edges – retail, housing

The site's public spaces will provide comfort, protection, opportunities to linger, things to do.

They will include open outdoor spaces and covered interior spaces.

#### Volpe Working Group

Cambridge Community Development Department Michael Dennis & Associates

## Principle: Activation of streetscape



Small shops, cafes, restaurants - Priority for building edges Locate large scale anchor uses interior to site, and/or on upper/lower floors

Volpe Working Group



## Principle: Attract the Broader Community





- Large community space multiuse, flexible, configurable for different functions, permeable to adjoining public outdoor space.
- Blend different activities, demographics, complementary interests
- Multigenerational, inclusive of children

Volpe Working Group

Examples: market hall, work space, event space, art space, indoor recreation, playspace



Cambridge Community Development Department Michael Dennis & Associates

Ground Level Life

## Principle: Attract the Broader Community



Open Spaces of diverse character and uses: quiet enjoyment of nature, informal recreation, outdoor dining; public events, markets, & performances

Comfort & safety, light, shade, trees, water, permeable edges

Volpe Working Group



Cambridge Community Development Department Michael Dennis & Associates

#### Ground Level Life

## Principle: Community Participation



"Owner Operated" activities.

Flexible financial structure – not everything is "market rate"

Civic participation and dialogue

Volpe Working Group




# Principle: Housing is to serve the full demographic range

The range of unit types will address the growing need for family housing.

A considerable portion of the units should be two and three bedroom.

Integrate amenities and consideration of adjacencies to support family life.



# Principle: Built form will reinforce the district's sense of place by defining and enriching the public realm

What creates a sense of place?

- Room-like civic scaled space: legible, inhabitable, and beautiful space, framed by buildings and reinforced by landscape design.
- And/or
- Unique characteristics or features whose form, texture, materials, or scale contrasts with the surroundings: a particularly memorable open space or an area/district dominated by a iconic building.

# Principle: The Volpe site's buildings will contribute to the city as a whole.

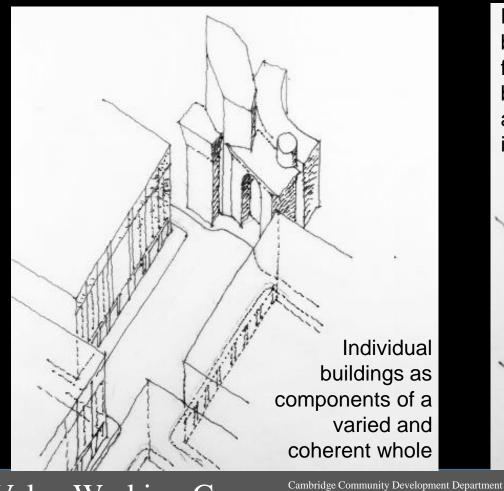
Buildings will:

- Define connective public spaces streets, paths, squares, and parks - both within the site and along its edges.
- Celebrate entry to the site connective nodes.
- Celebrate the site as part of Cambridge's skyline.
- Participate in the community of Cambridge's buildings. The site's buildings will be designed in a positive relationship with Cambridge's existing built fabric.



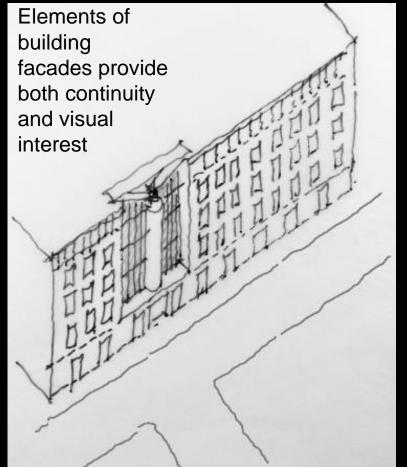
## Strategy: Background Buildings and Landmark Buildings

Background and landmark buildings work together, responding to opportunities created by the district's civic structure, to create a whole that is visually rich, varied, and coherent.



Michael Dennis & Associates

Volpe Working Group



Background and Landmark Buildings

#### Strategy: Built Form in a Dense Urban Environment - Four Zones



#### Volpe Working Group

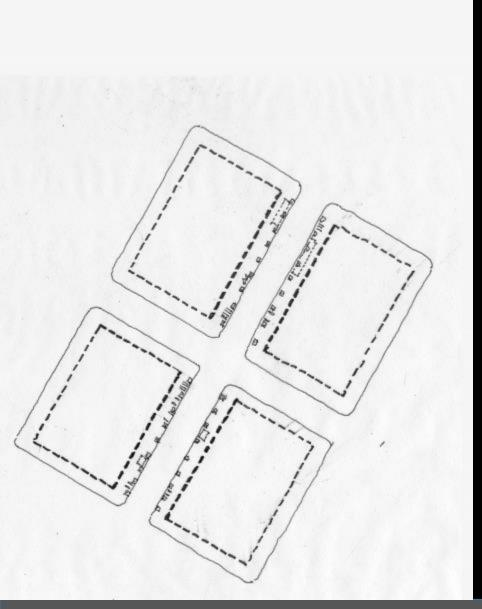
Cambridge Community Development Department Michael Dennis & Associates

Built Form in the Urban Environment

#### Strategy: Built Form in a Dense Urban Environment - Four Zones

The horizontal zones address different issues and have different roles in defining and articulating public space:

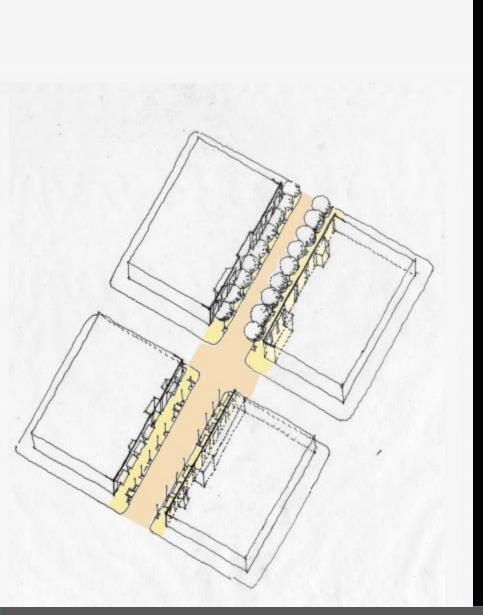
- Pedestrian Zone creates an active and permeable ground level.
- Street Wall frames the space of the street or square, enlivens the pedestrian experience, and mediates between the scale of the pedestrian and the entire building.
- Towers defines space at a large scale. Verticality and expressive design creates landmarks and punctuates the skyline.
- Tops accommodates building mechanical systems and potentially symbolizes the building or district



# The site plan and its guidelines establish:

- Build-to lines for architecture
  the architectural frame for the public realm
- Primary facades vs. secondary
- Variations from build-to line widths and depths of allowable setbacks

Volpe Working Group



### The pedestrian zone:

- The building's ground floor (and sometimes also the second floor)
- Deep zone curb, trees, sidewalk, outdoor seating, canopies, recessed building entrances, window displays, loggias.

### Volpe Working Group <sup>Ca</sup>Mi

Cambridge Community Development Department Michael Dennis & Associates

#### Pedestrian Zone



### The pedestrian zone:

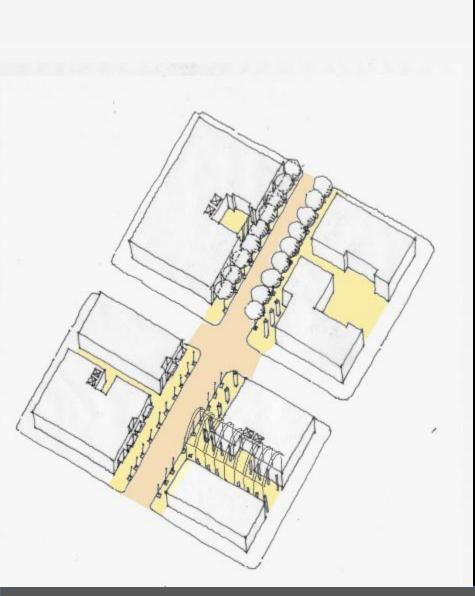
Nuances of design and use of materials will a create rich and enjoyable pedestrian experience: visual interest, beauty, comfort, permeability



### Volpe Working Group

Cambridge Community Development Department Michael Dennis & Associates

#### Pedestrian Zone

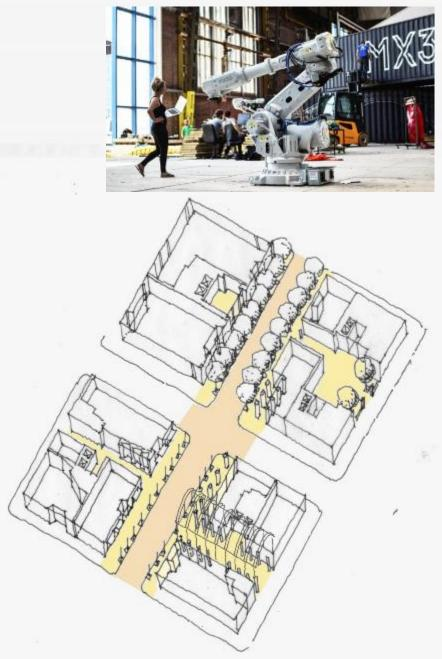


### Permeable buildings:

Lobbies, courtyards, passages, and gallerias enrich the pedestrian environment



#### Pedestrian Zone



# Transparency and connection

Shops, restaurants, community spaces, and lobbies connect with the street and sidewalk, adding fine-grained porosity



#### Pedestrian Zone



Michael Dennis & Associates

### The Street Wall:

- Addresses the pedestrian's igodotcone of vision
- Creates a visually rich experience
- Provides continuity to the pedestrian experience.
- Conforms to build-to lines
- Frames the space of the street, square, and park.



### Street Wall – the Facade:

The building's face to the public realm.

Visual engagement and beauty: detail, texture, color, proportion, relief, projections and recesses.

Mediates between the scale of the pedestrian and the entire building.



Volpe Working Group <sup>Ca</sup>Mi

Cambridge Community Development Department Michael Dennis & Associates



### Street Wall – the Facade



The detail, proportion, and materials of facades enrich the visual environment

Volpe Working Group

The vertical surface of facades defines coherent, room-like streets, squares, parks, and courtyards

Cambridge Community Development Department Michael Dennis & Associates

### <sup>•</sup> The Street Wall: Background Buildings and Landmark Buildings



The varied continuity of the street wall defines public space

Iconic / unique buildings add visual excitement and project a memorable image

### Volpe Working Group

Cambridge Community Development Department Michael Dennis & Associates

### The Street Wall – Lab Facades:



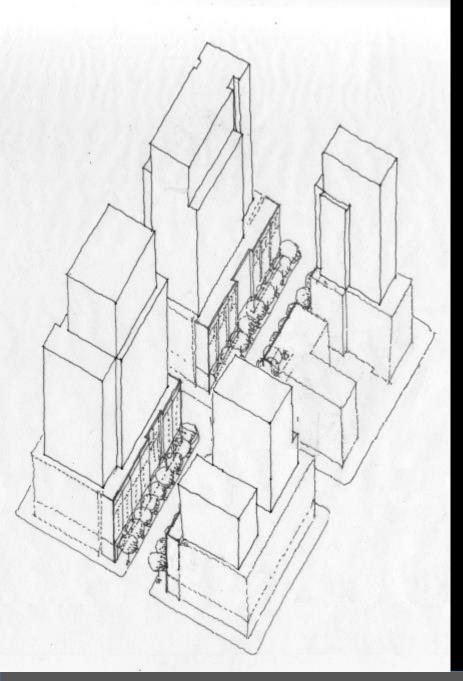
### The Street Wall – Cambridge Context



Engage in dialog with the existing buildings of Cambridge – buildings that contribute to Cambridge's architectural character.

### Volpe Working Group

Cambridge Community Development Department Michael Dennis & Associates



### Towers:

- Landmarks in the district and on the skyine
- Heights sensitivity to neighboring buildings
- Balance benefits of height maximize open space with drawbacks – shade, loss of sky view
- Judicious location of tall buildings relative to open spaces and existing buildings.

Volpe Working Group





### Towers:





#### Slenderness

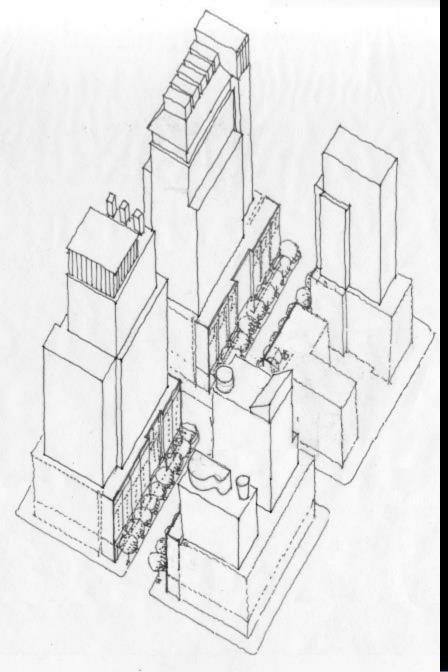
Stepbacks – add visual interest, minimize sense of bulk

Minimize shadows on open spaces

#### Volpe Working Group

Cambridge Community Development Department Michael Dennis & Associates

#### Towers



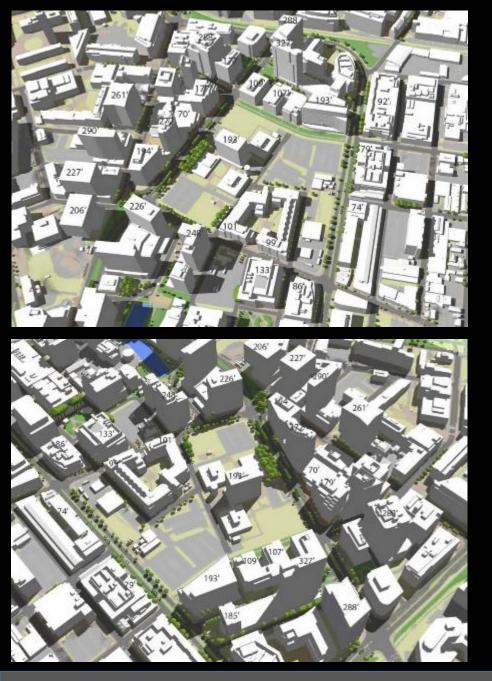
### Tops:



Landmarks for a building, a district, and potentially a symbol of the entire city.

Mechanical penthouses as integral part of the design





# **Building Heights**

What principles should guide the arrangement of building heights within the site?

What is the best balance between amount of open space and the heights off buildings?

Where should buildings be low? – relative to open spaces, relative to existing buildings

Where should tall buildings be located?

What is the desired image of building tops / skyline when viewed from a distance?

What skyline views are particularly important?

### Volpe Working Group

Cambridge Community Development Department Michael Dennis & Associates

#### Heights of existing buildings





# **Building Heights**

What principles should guide the arrangement of building heights within the site?

What is the best balance between amount of open space and the heights off buildings?

Where should buildings be low? – relative to open spaces, relative to existing buildings

Where should tall buildings be located?

What is the desired image of building tops / skyline when viewed from a distance?

What skyline views are particularly important?

Volpe Working Group







# **Building Heights**

What principles should guide the arrangement of building heights within the site?

What is the best balance between amount of open space and the heights off buildings?

Where should buildings be low? – relative to open spaces, relative to existing buildings

Where should tall buildings be located?

What is the desired image of building tops / skyline when viewed from a distance?

What skyline views are particularly important?

Volpe Working Group



## Discussion:

- Large dominating open space vs. variety of smaller ones?
- 6<sup>th</sup> street walkway is an important existing connection. How should we respond to it?
- Which site edges and places within the site are priority locations for retail?



Cambridge Community Development Department Michael Dennis & Associates

### Volpe Site: Site Design