CENTRAL SQUARE CITY LOTS STUDY

CENTRAL SQUARE ADVISORY COMMITTEE



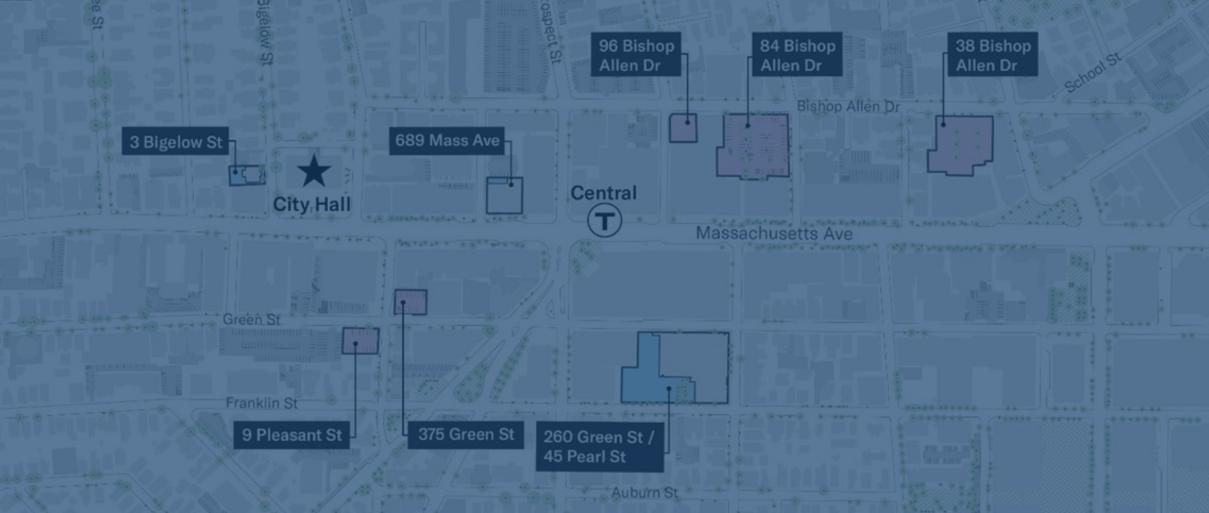
Agency Landscape + Planning

September 6, 2023

AGENDA

- 1. Project Overview
- 2. Highlights of What We Are Working On
 - Technical Site Assessments
 - Pop-up Engagement
- 3. Next Steps

Study Area | Central Square City Lots Study



PROJECT OVERVIEW



500

0

orth



Highlighted Parcels

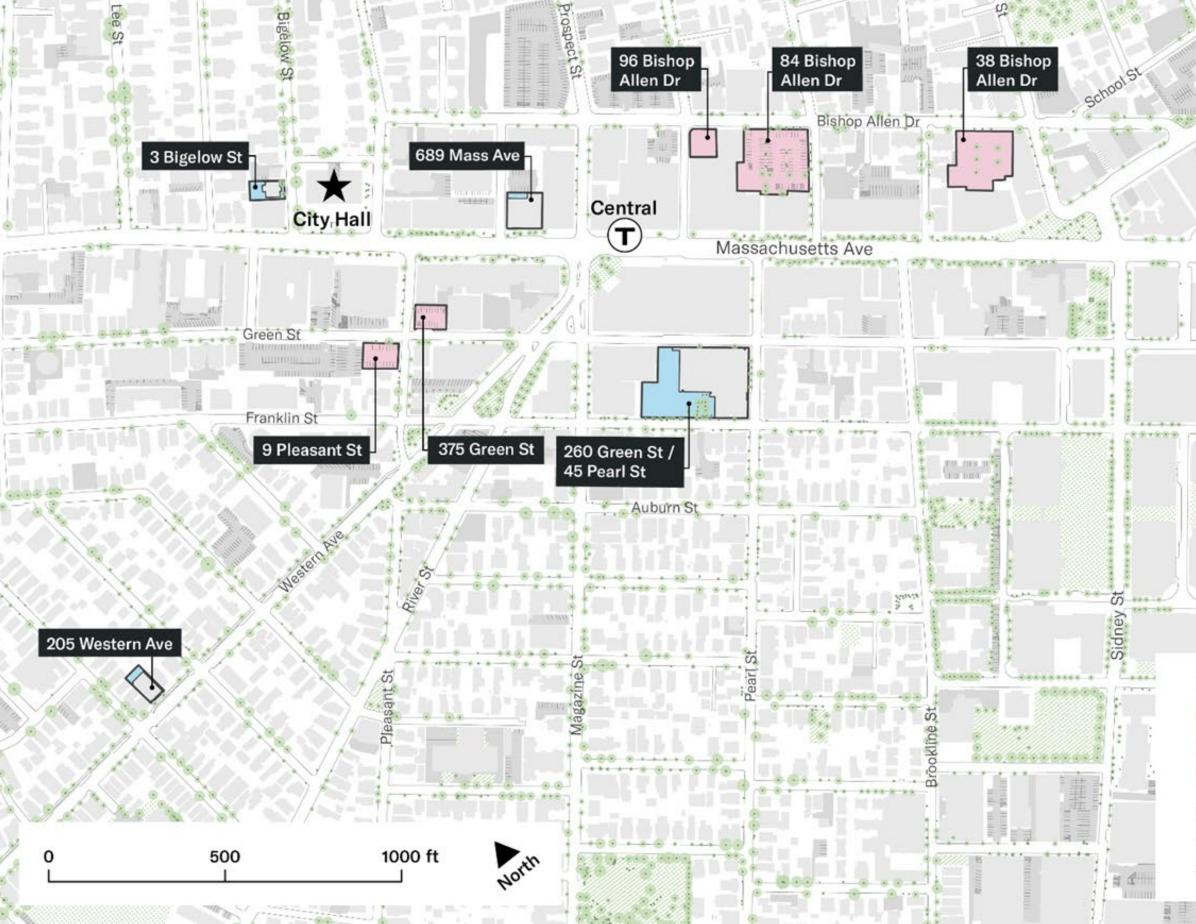
Parcel with Building

Parking Lots



Source: City of Cambridge Community Development Department

Study Area | Central Square City Lots Study



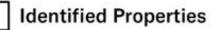
105 Windsor St Indsor St tititi P **Highlighted Parcels**

Cherry St

Columbia

Parcel with Building

Parking Lots



Source: City of Cambridge Community Development Department

PROJECT SITES




3 Bigelow St



260 Green St / 45 Pearl St






PROJECT SITES



38 Bishop Allen Dr




84 Bishop Allen Dr



96 Bishop Allen Dr



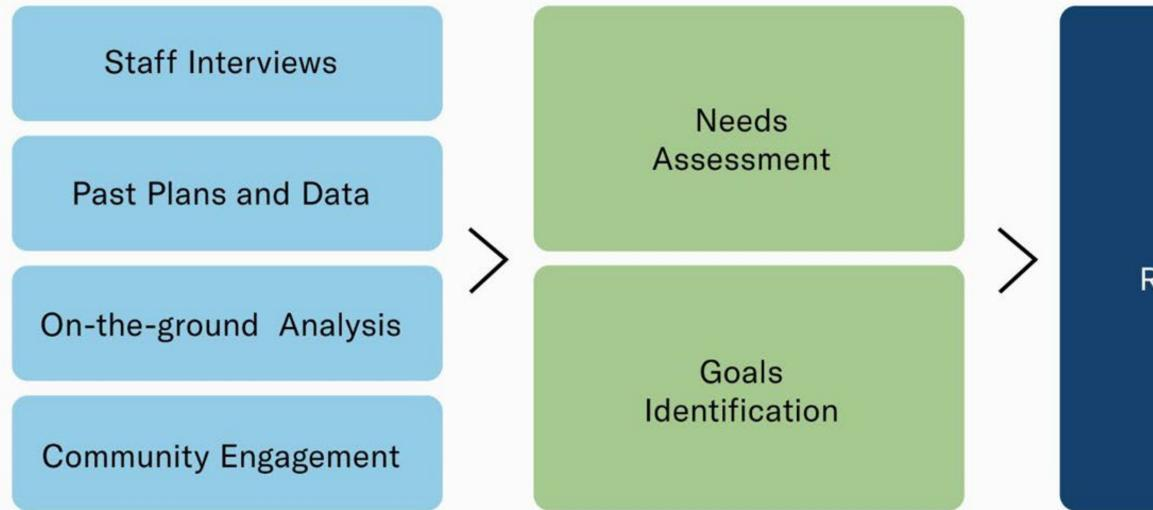
9 Pleasant St



375 Green St

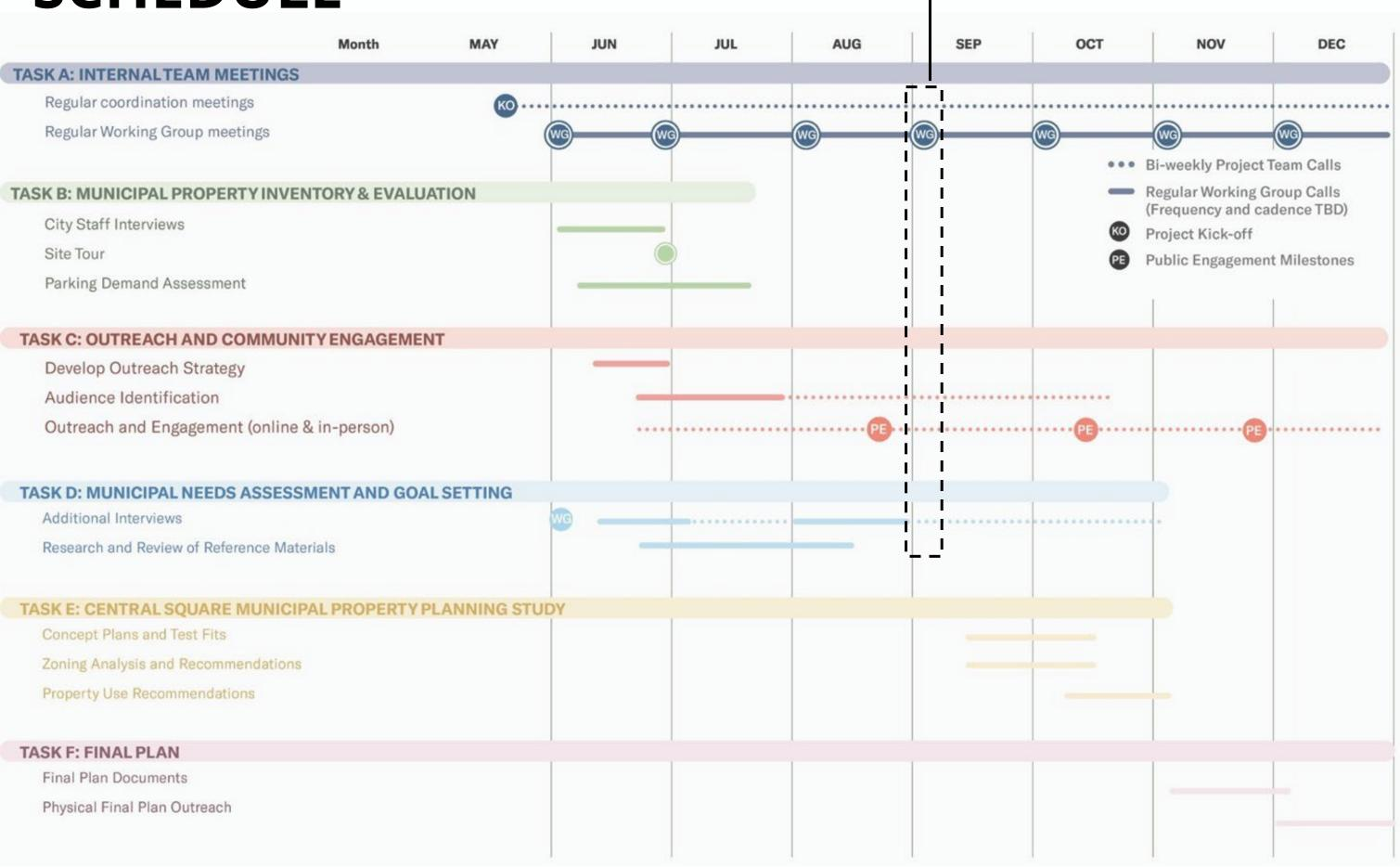
PROJECT OVERVIEW

Intent: Support the City to best use its own assets (10 sites encompassing both land and buildings) to realize community goals and support City operations



Site Recommendations

SCHEDULE



We're Here!

HIGHLGHTS



TECHNICAL SITE ASSESSMENTS

Through interviews, research, and site visits, we are working on technical assessments for each of the project sites.



260 Green St

Cambridgeport

Map Lot Numbe City of Cambridg 106-122 Current Use Future Use Green Street Garage and Central Square Branch Librar

Site Description The site of the Central Square Branch Library and the Green Street Garage, neighboring a 19-story senior-living apartment building. The library is in need



Site Conditions (Exterior) 260 Green is the site of the Central Square Public Library and adjoining public parking garage. The library main entrance faces Pearl St and can also be accessed on western side of the building via a plaza shared with the eighboring high-rise senior housing building.

ning code: residence (C-3) Neighbor zoning codes Business (B. BA, BA-1.BA-3, BB),

nt District (CRDD), Residend Square Overlay District: YES



Site Conditions

Site History

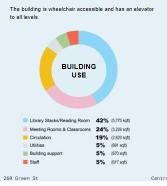
Key E				
	30's the city b residential pr			
Corner o	f Green and F	earl Street		
make wa	y for surface (parking	-	
		($ \rightarrow $	
-				
1930				
		NAMESAL		and the second second
	810-	BTATION	12 AL	

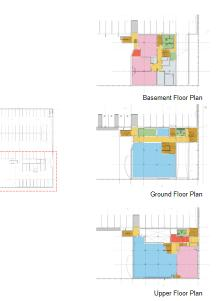


Mapping & Summary Statistics

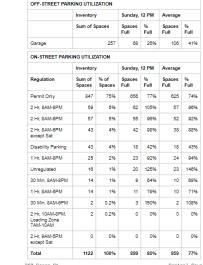
Building & Structure - Library

The existing concrete Brutalist structure dates from 1972 and was built in conjunction with a new apartment tower at 237 Franklin Street to house the elderly. The parking garage and library branch are adjoining structures. The ibitary is well-maintained though some its interior finishes and building systems would benefit from an update. The ground floor consists of a circulation desk, public computer terminals a large reading room with stacks and soft seating. A children's reading area and a large public oom is on the second level. The clas the lower level host well-attended ESL and adu

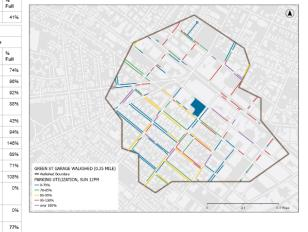




Parking Utilization



On-Street parking utilization was highest in the study area Sunday at 12:00pm, however, the Green Street Garage had very low occupancy during this time period. Green Street Garag averaged only 41% occupancy across all time periods.



Parking Inventory & Utilization



(2023 - 2070). Th St, has a 10%



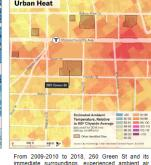
City Lote Study Preliminary Site Assessments | July 2023


In the 1930's the City of Cambridge began to acquire and demoilsh the residential properties along Pearl and Green Streets to create parking lots. By the late 1960's planning began for a large municipal and state funded project combining elderly housing, a large public library branch and the 4 story parking garage. The complex was completed in 1972. At the time of its completion, the Central Square Library branch was one of the largest in the city and was well received by residents. Some aw the Library tranch as a demarcation line to prevent the encroachment of business into the residential angibborhood. At the same time, the d the new parking structure to support retail and office rentals in the square

City Lots Study Preliminary Site

Site History







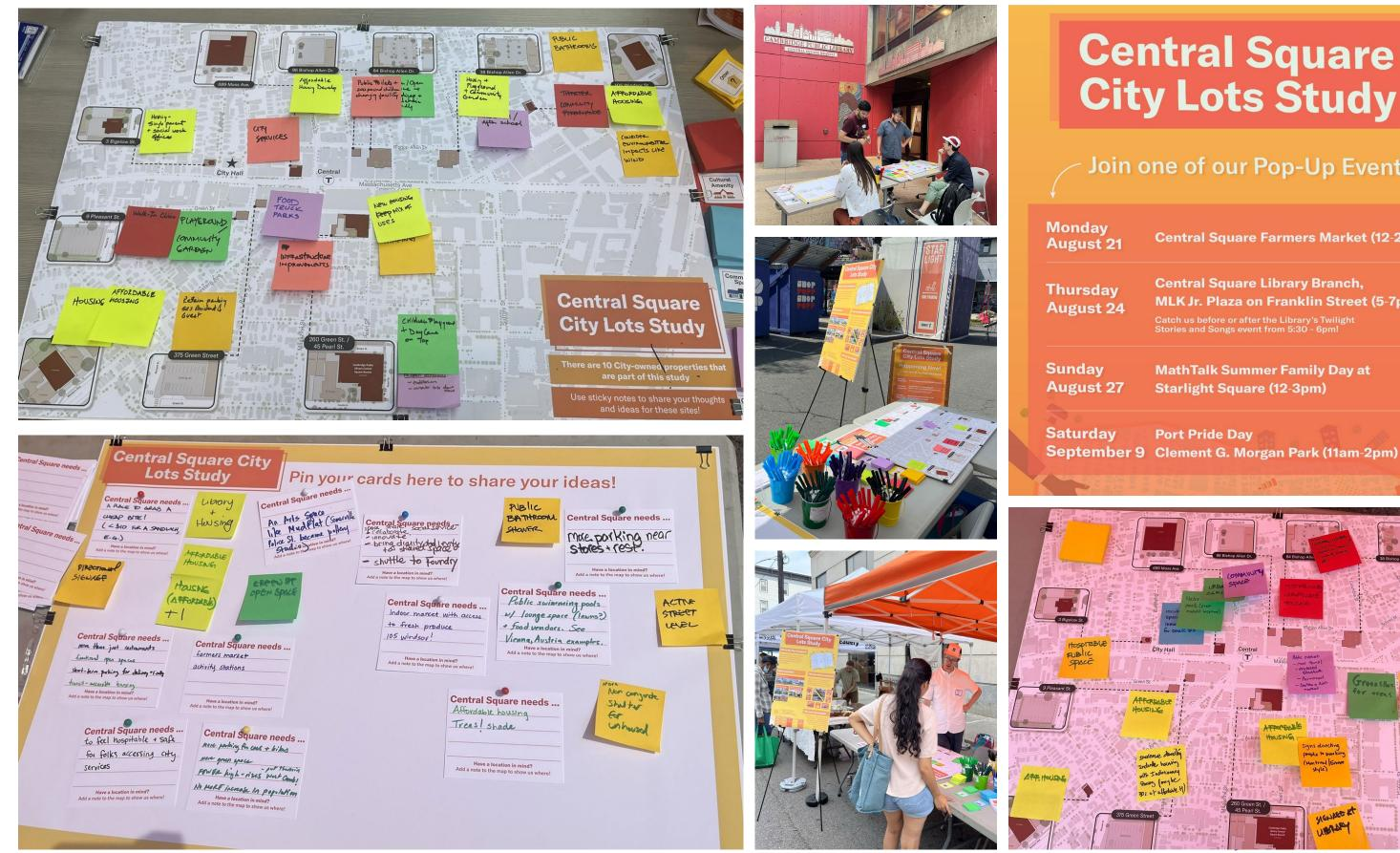


0.00 to 0.23 acres of park per person improves significantly towards the North

Square City Lots Study Preliminary Site Ass

Environmental Conditions


AUGUST POP-UPS



Central Square City Lots Study

Join one of our Pop-Up Events!

ay st 21	Central Square Farmers Market (12-2pm)				
day st 24	Central Square Library Branch, MLK Jr. Plaza on Franklin Street (5-7pm) Catch us before or after the Library's Twilight Stories and Songs event from 5:30 - 6pm!				
iy st 27	MathTalk Summer Family Day at Starlight Square (12-3pm)				
day	Port Pride Day				



COMMUNITY FEEDBACK AT AUGUST POP-UPS



COMMUNITY FEEDBACK AT AUGUST POP-UPS - SPECIFIC PROPERTIES

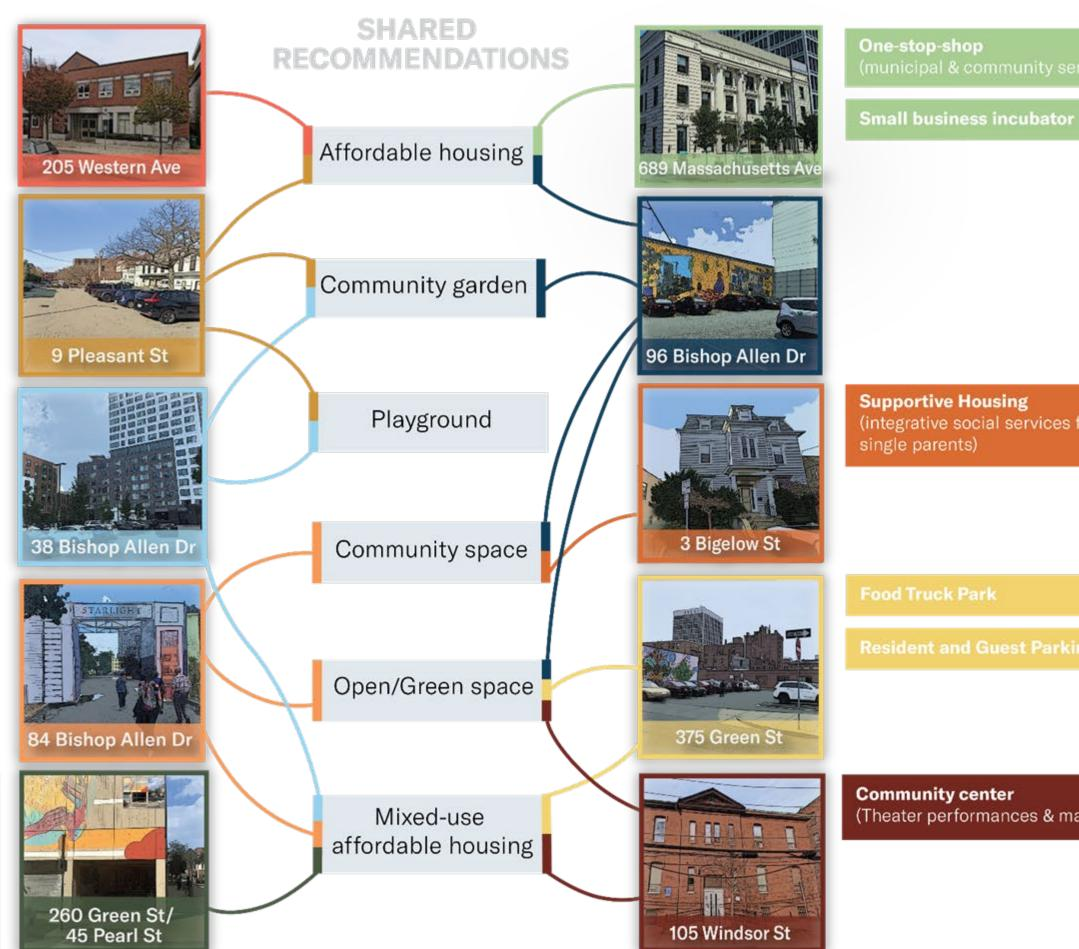
UNIQUE SITE-SPECIFIC RECOMMENDATION

Preschool and afterschool

Stores and public market

Keep as Library but improve:

- Add a children's playground and daycare to top of garage
- Expand hours and reopen existing facilities (closed during COVID-19)
- Improve signage in library and for parking



Supportive Housing (integrative social services for

(Theater performances & market)

ENGAGEMENT ELEMENTS

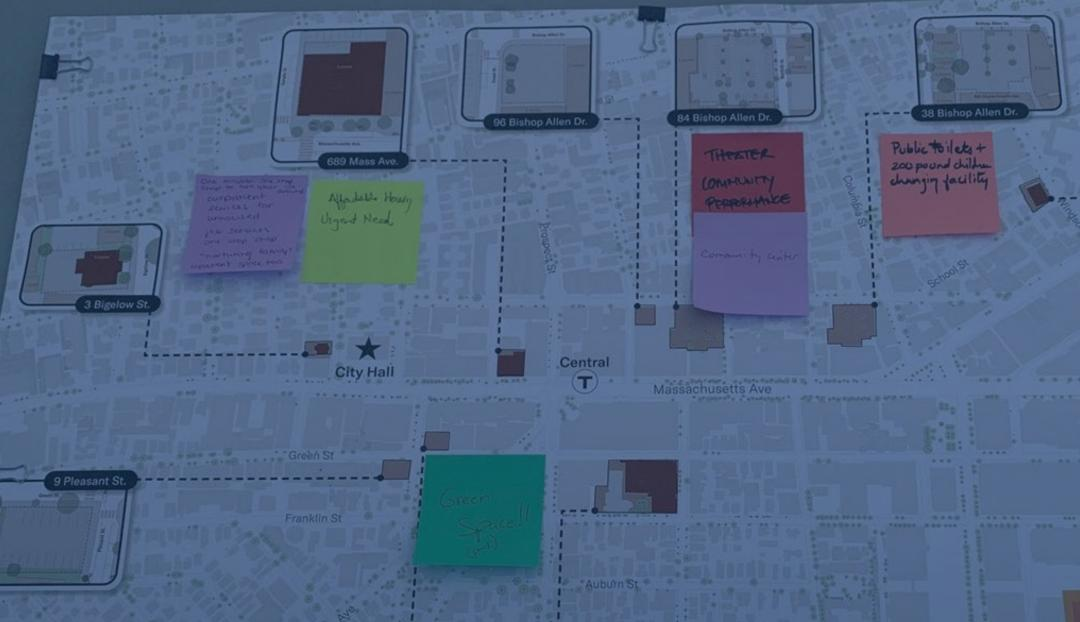


POP-UPS / SURVEY & COMMUNITY MEETING

Pop-ups with general project info, learn about community needs

Online Survey

October Community Meeting to share preliminary findings & opportunities



DISCUSSION



Allordotte Housing San Diego has done that with a contrad **Central Square City Lots Study** properties that are part of this study Use sticky notes to share your thoughts

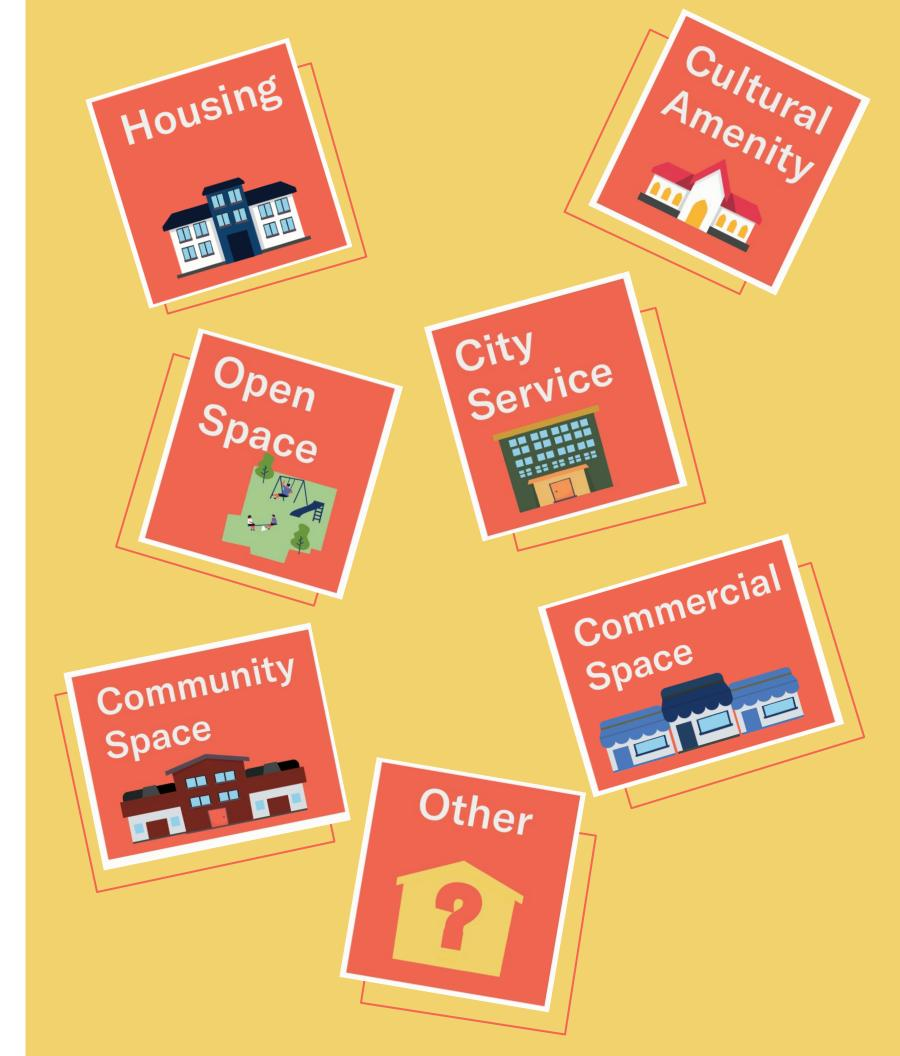
DISCUSSION

QUESTION 1


Central Square needs

Tell us what you think are the most pressing QUESTION 2s for Central Square!

Have a location in mind? Tell us which site you're thinking of!



Study Area | Central Square City Lots Study




105 Windsor St Indsor St tititi P **Highlighted Parcels**

Cherry St

Columbia

Parcel with Building

Parking Lots



Source: City of Cambridge Community Development Department

PROJECT SITES




3 Bigelow St



260 Green St / 45 Pearl St

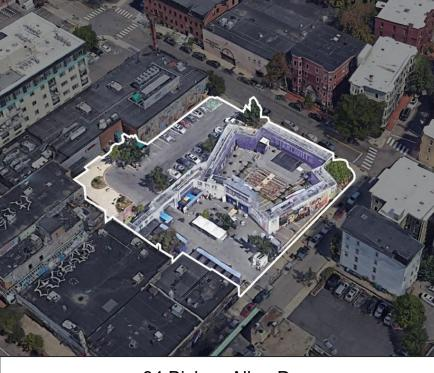





PROJECT SITES



38 Bishop Allen Dr




84 Bishop Allen Dr



96 Bishop Allen Dr



9 Pleasant St



375 Green St

PROJECT SITE PLANS











PROJECT SITE PLANS

9 Pleasant St



105 Windsor St

NEXT STEPS



NEXT STEPS THIS FALL

- Focus groups Let us know if there are groups we should connect with!
- Future Survey Please fill out and share with your networks!
- Public meeting in October More information coming soon!
- Test fits to identify opportunities and constraints

