Cambridge Transportation Study: Porter Square

Porter Square Neighborhood Association

June 16, 2016



Project Background

- Study started in Summer 2015
 - Vanasse Hangen Brustlin, Inc. (VHB)
- Complaints of high delay for all modes of transportation
 - Long wait for pedestrians
 - Concerns about bicycle movements
 - Coordination with adjacent signals
- Existing operational deficiencies
 - Complex signal phasing
 - Shared center lane on Mass Ave southbound
 - Turn restrictions from White Street and Somerville Avenue




Study Goals

- Improve safety for all users
- Improve/simplify operations for all modes
- Continue to support the local residential and business communities
- Develop relatively low-cost improvements that can be implemented in the short- to medium-term



Average Daily Traffic Volumes

- Vehicles per Day
- Traffic Volumes from Counts conducted May, 2015



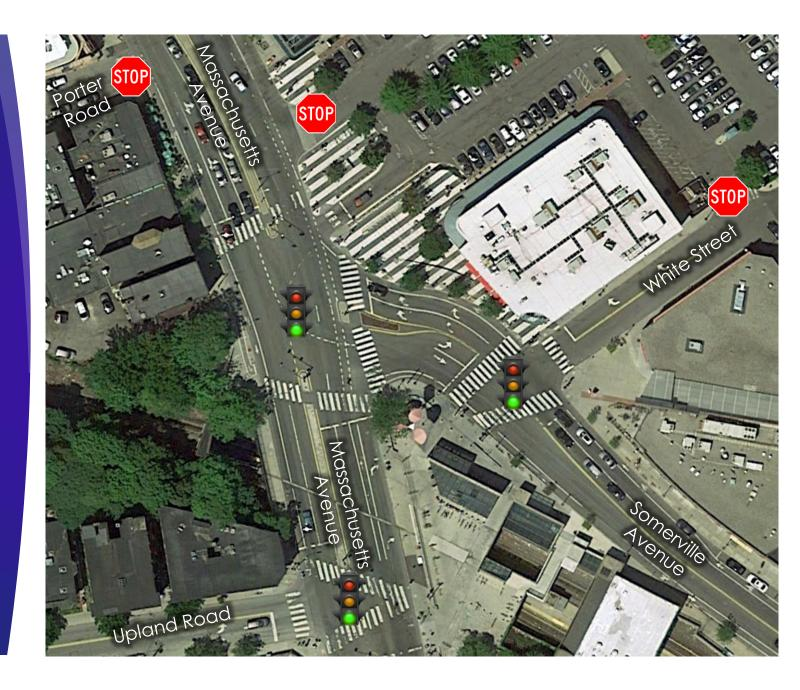
Crash Data

- Collected data from 2008-2012
- ▶ 62 total crashes in five years between three intersection
 - All three intersections below MassDOT statewide average crash rate
 - ▶ Mass Ave @ Somerville Ave 29 crashes
 - ► Mass Ave @ Upland Road 27 crashes
 - ▶ Somerville Ave @ White Street 6 crashes*
 - ▶ 7 bicycle involved crashes, 1 pedestrian involved crash
- Most frequent crash type angle crash
- Crash severity
 - ▶ 0 Fatal crashes*
 - ▶ 21 Injury crashes




Existing Traffic Control

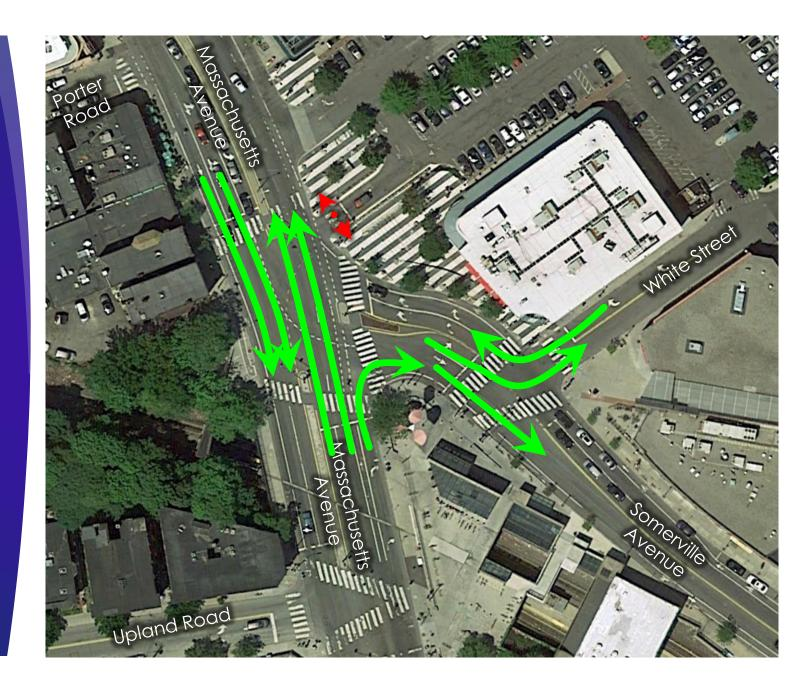
- Three Traffic Signals
- Stop Control on Minor Approaches
 - Porter Road
 - Shopping Center Right
 Out
 - Shopping Center White Street Driveway



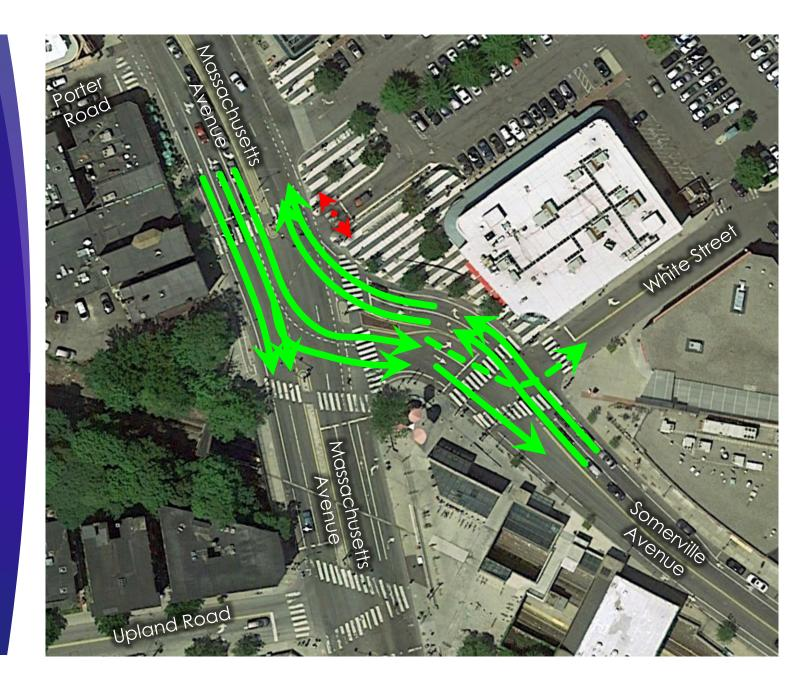
- Phase 1
 - Mass Ave Through
- Phase 2
 - Mass Ave Left Turn
 - Somerville Ave Right Turn
- Phase 3
 - Somerville Ave Right Turn
 - Bike Left Turn
 - Mass Ave Pedestrian Crossing
- Phase 4
 - Exclusive Pedestrian Phase
- Phase 5
 - Shopping Plaza Driveway



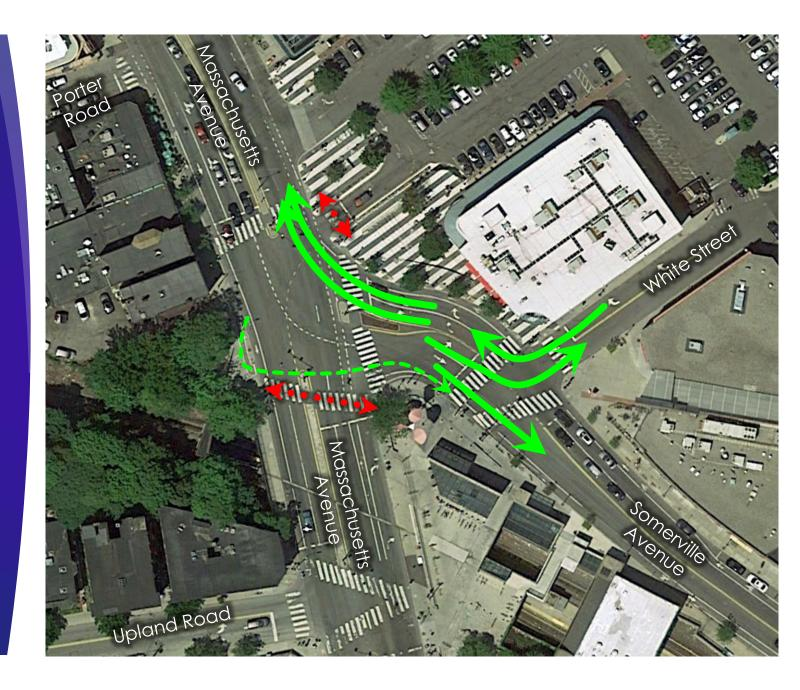
- Phase 1
 - Mass Ave Through
- Phase 2
 - Mass Ave Left Turn
 - Somerville Ave Right Turn
- Phase 3
 - Somerville Ave Right Turn
 - Bike Left Turn
 - Mass Ave Pedestrian Crossing
- Phase 4
 - Exclusive Pedestrian Phase
- Phase 5
 - Shopping Plaza Driveway



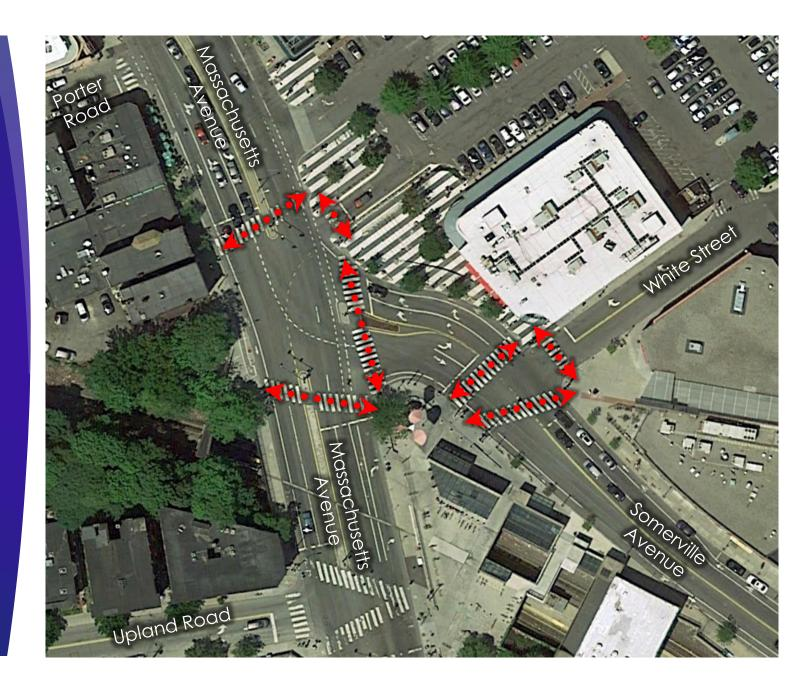
- Phase 1
 - Mass Ave Through
- Phase 2
 - Mass Ave Left Turn
 - Somerville Ave Right Turn
- Phase 3
 - Somerville Ave Right Turn
 - Bike Left Turn
 - Mass Ave Pedestrian Crossing
- Phase 4
 - Exclusive Pedestrian Phase
- Phase 5
 - Shopping Plaza Driveway



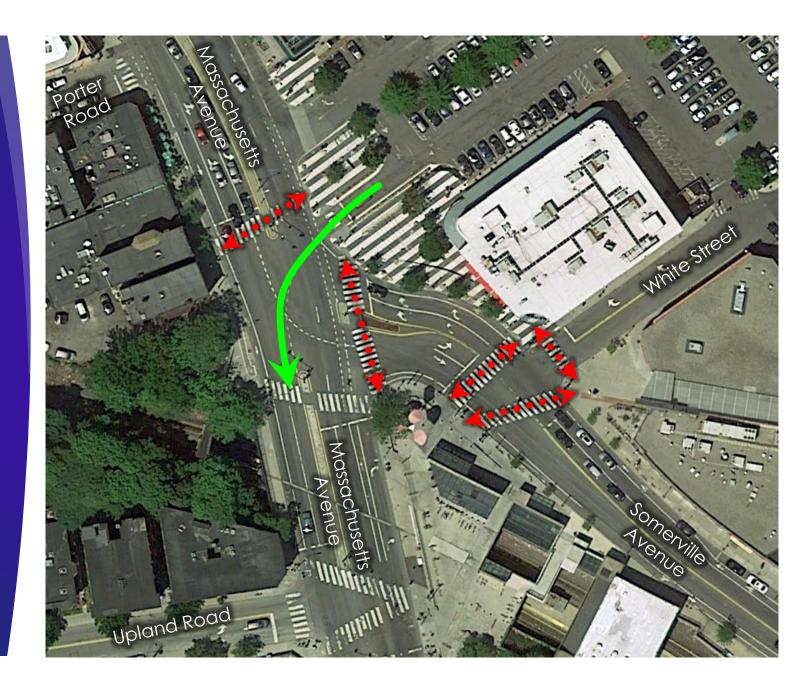
- Phase 1
 - Mass Ave Through
- Phase 2
 - Mass Ave Left Turn
 - Somerville Ave Right Turn
- Phase 3
 - Somerville Ave Right Turn
 - Bike Left Turn
 - Mass Ave Pedestrian Crossing
- Phase 4
 - Exclusive Pedestrian Phase
- Phase 5
 - Shopping Plaza Driveway



- Phase 1
 - Mass Ave Through
- Phase 2
 - Mass Ave Left Turn
 - Somerville Ave Right Turn
- Phase 3
 - Somerville Ave Right Turn
 - Bike Left Turn
 - Mass Ave Pedestrian Crossing
- Phase 4
 - Exclusive Pedestrian Phase
- Phase 5
 - Shopping Plaza Driveway

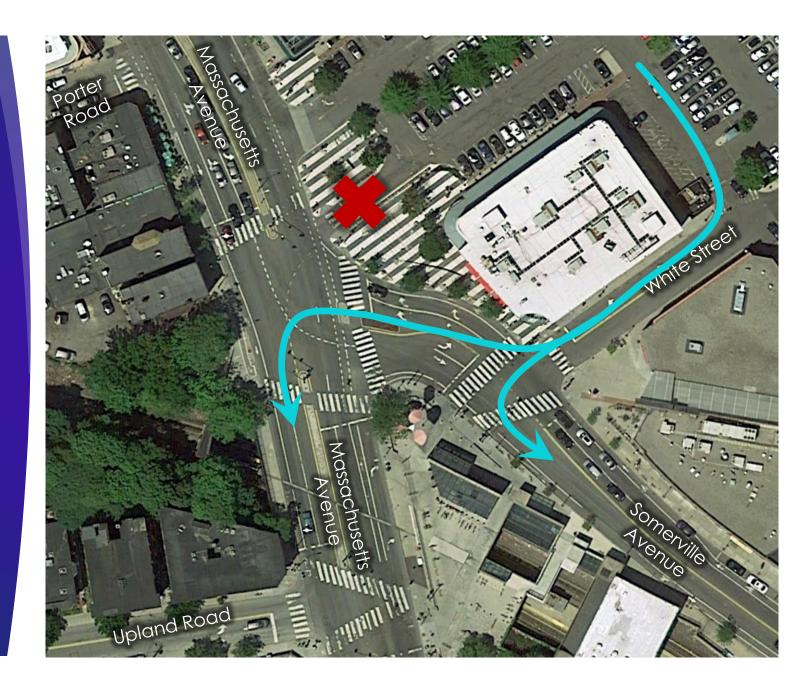


- Phase 1
 - Mass Ave Through
- Phase 2
 - Mass Ave Left Turn
 - Somerville Ave Right Turn
- Phase 3
 - Somerville Ave Right Turn
 - Bike Left Turn
 - Mass Ave Pedestrian Crossing
- Phase 4
 - Exclusive Pedestrian Phase
- Phase 5
 - Shopping Plaza Driveway



Proposed Changes

- Allow Left Turns
 - Somerville Ave to Mass Ave
 - White Street to Somerville Ave (optional)
- Revise Shopping Plaza Access
 - Close south Mass Ave driveway or convert to entrance
 - Left turns to Mass Ave & Somerville
 Ave via White Street
- Simplify Mass Ave Left Turns
- Simplify Signal Operations
 - Reduce Cycle Length
 - Reduce Number of Phases
 - Improved Coordination with Upland Road




Phase 1

- Mass Ave Left Turn
- Somerville Ave Right Turn
- Mass Ave South Crosswalk
- Bike Left Turn
- Somerville Ave Through

Phase 2

- Mass Ave Through
- Somerville Ave Crosswalk

- Somerville Ave Left Turn
- Mass Ave Right Turn
- Mass Ave North Crosswalk



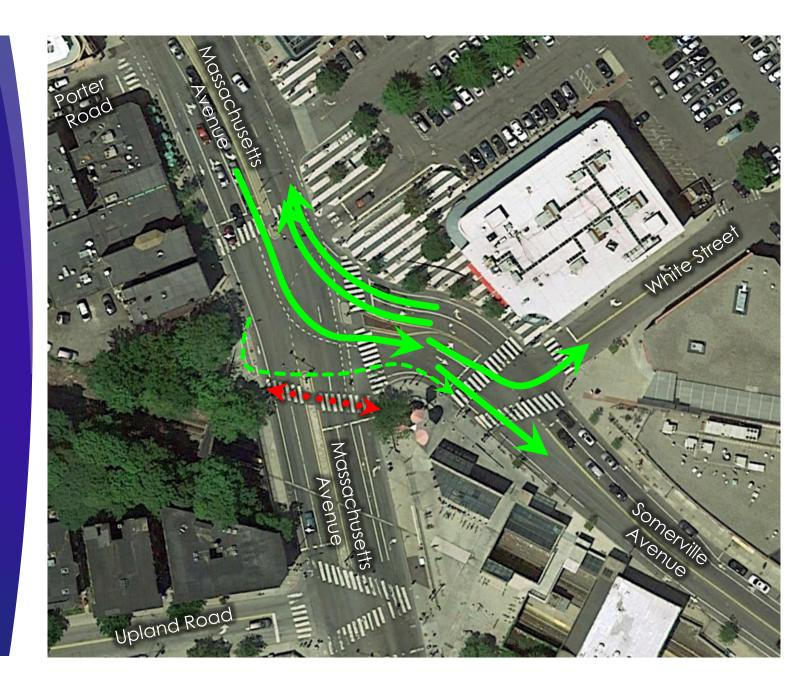
Phase 1

- Mass Ave Left Turn
- Somerville Ave Right Turn
- Mass Ave South Crosswalk
- Bike Left Turn
- Somerville Ave Through

Phase 2

- Mass Ave Through
- Somerville Ave Crosswalk

- Somerville Ave Left Turn
- Mass Ave Right Turn
- Mass Ave North Crosswalk



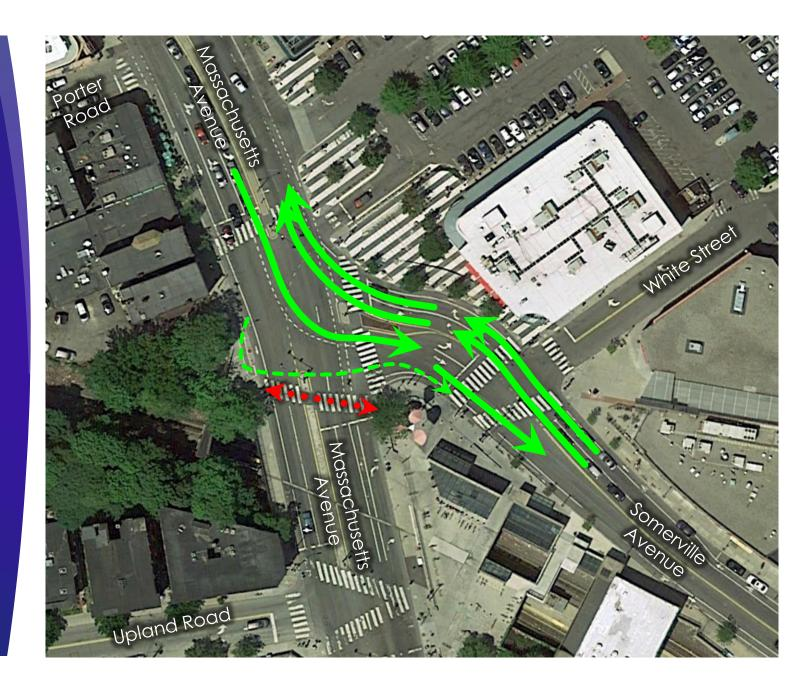
Phase 1

- Mass Ave Left Turn
- Somerville Ave Right Turn
- Mass Ave South Crosswalk
- Bike Left Turn
- Somerville Ave Through

Phase 2

- Mass Ave Through
- Somerville Ave Crosswalk
- All White Street Crosswalks

- Somerville Ave Left Turr
- Mass Ave Right Turn
- Mass Ave North Crosswalk
- White Street Right Turn
- White Street Left Turn (optional



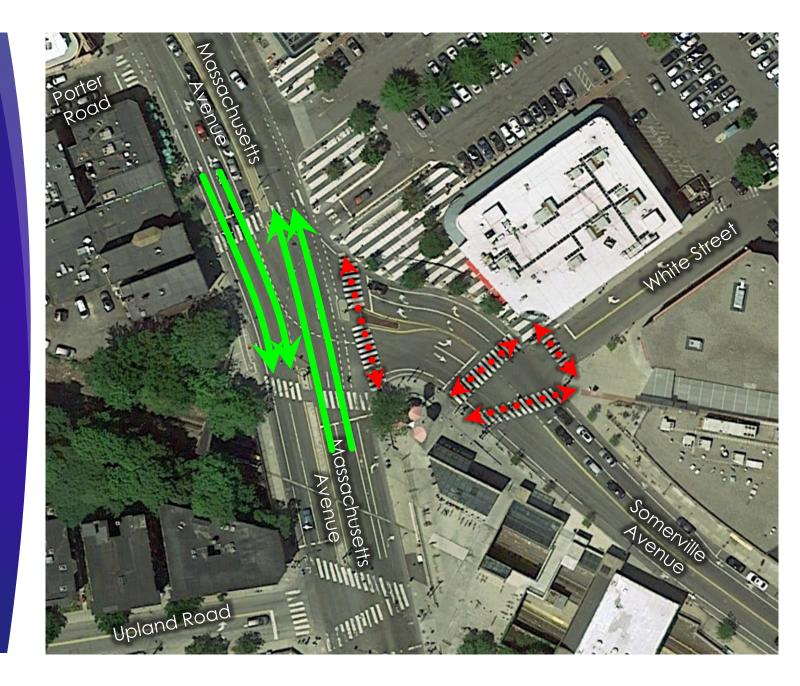
Phase 1

- Mass Ave Left Turn
- Somerville Ave Right Turn
- Mass Ave South Crosswalk
- Bike Left Turn
- Somerville Ave Through

Phase 2

- Mass Ave Through
- Somerville Ave Crosswalk
- All White Street Crosswalks

- Somerville Ave Left Turr
- Mass Ave Right Turn
- Mass Ave North Crosswalk
- White Street Right Turn
- White Street Left Turn (optional



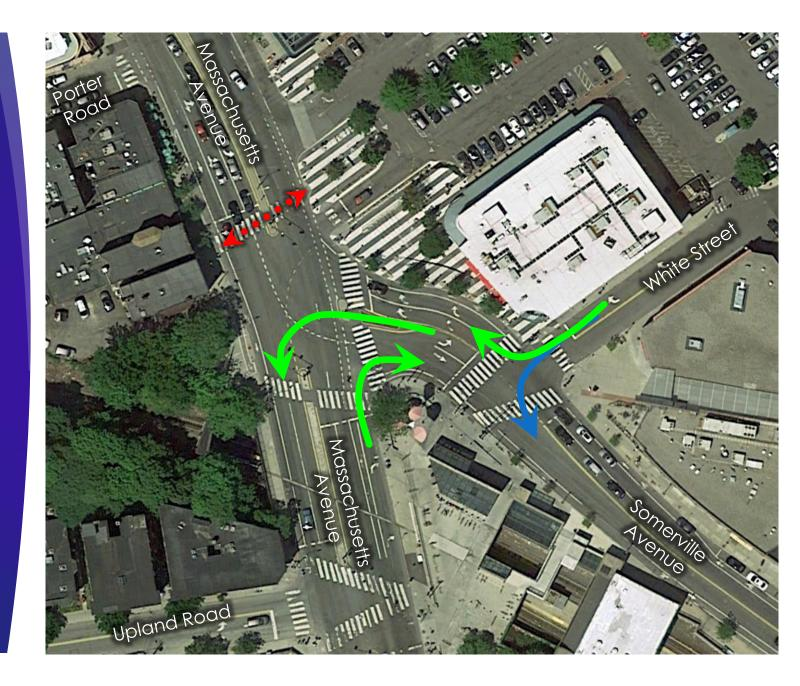
Phase 1

- Mass Ave Left Turn
- Somerville Ave Right Turn
- Mass Ave South Crosswalk
- Bike Left Turn
- Somerville Ave Through

Phase 2

- Mass Ave Through
- Somerville Ave Crosswalk
- All White Street Crosswalks

- Somerville Ave Left Turn
- Mass Ave Right Turn
- Mass Ave North Crosswalk
- White Street Right Turn
- White Street Left Turn (optional)



Next Steps

- Discussion with Community
- Ongoing Coordination
 - ► City of Somerville
 - Gravestar/Porter Square Shopping Center
 - Public Safety Agencies
- Begin design efforts Fall 2016 pending community input



Questions?

