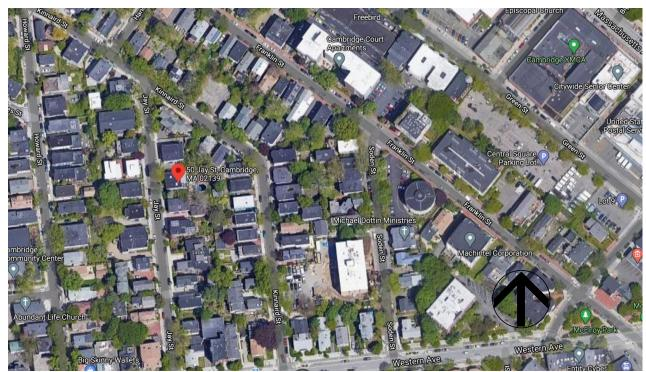
#### HISTORIC COMMISSION REVIEW 50 JAY STREET

PROJECT DESCRIPTION: PARTIAL DEMOLITION OF EXISTING THREE-FAMILY HOUSE. CONSTRUCTION OF NEW TWO TOWNHOUSES AND ONE SINGLE HOUSE.



**AERIAL PHOTO FROM GOOGLE** 



#### **DRAWING LIST:**

GENERAL		
T.I	COVER SHEET	_
	EXISTING TOPOGRAPHIC PLAN OF LAND	
A0.1	EXISTING STREET PHOTOS	
A1.0	PROPOSED SITE PLAN	
Al.I	PROPOSED AND EXISTING STREET ELEVATIONS	
A1.2	PROPOSED AND EXISTING ELEVATIONS	
A1.3	PROPOSED ELEVATIONS	
A1.4	UNIT I FLOOR PLANS	
A1.5	PROPOSED ELEVATIONS UNIT 2 & 3	

# AN DUO DESIGN

PROJECT:

#### 50 JAY STREET

CAMBRIDGE, MA

PREPARED FOR:

#### SGL Development

810 Memorial Drive, Suite 105 Cambridge, MA 02139

DRAWING NAME:

#### **COVER SHEET**

DATE: 01/08/2021

DRAWING NUMBER:

**T.** |

#### PROJECT DIRECTORY:

**ARCHITECT** 

AN DUO DESIGN 19 HANCOCK ST. ARLINGTON, MA 024774 P: 617 869 5938 **SURVEYOR** 

SUMMIT SURVEYING, INC. 4 SOUTH POND ST. NEWBURYPORT, MA 01950 P: 978 692 7109

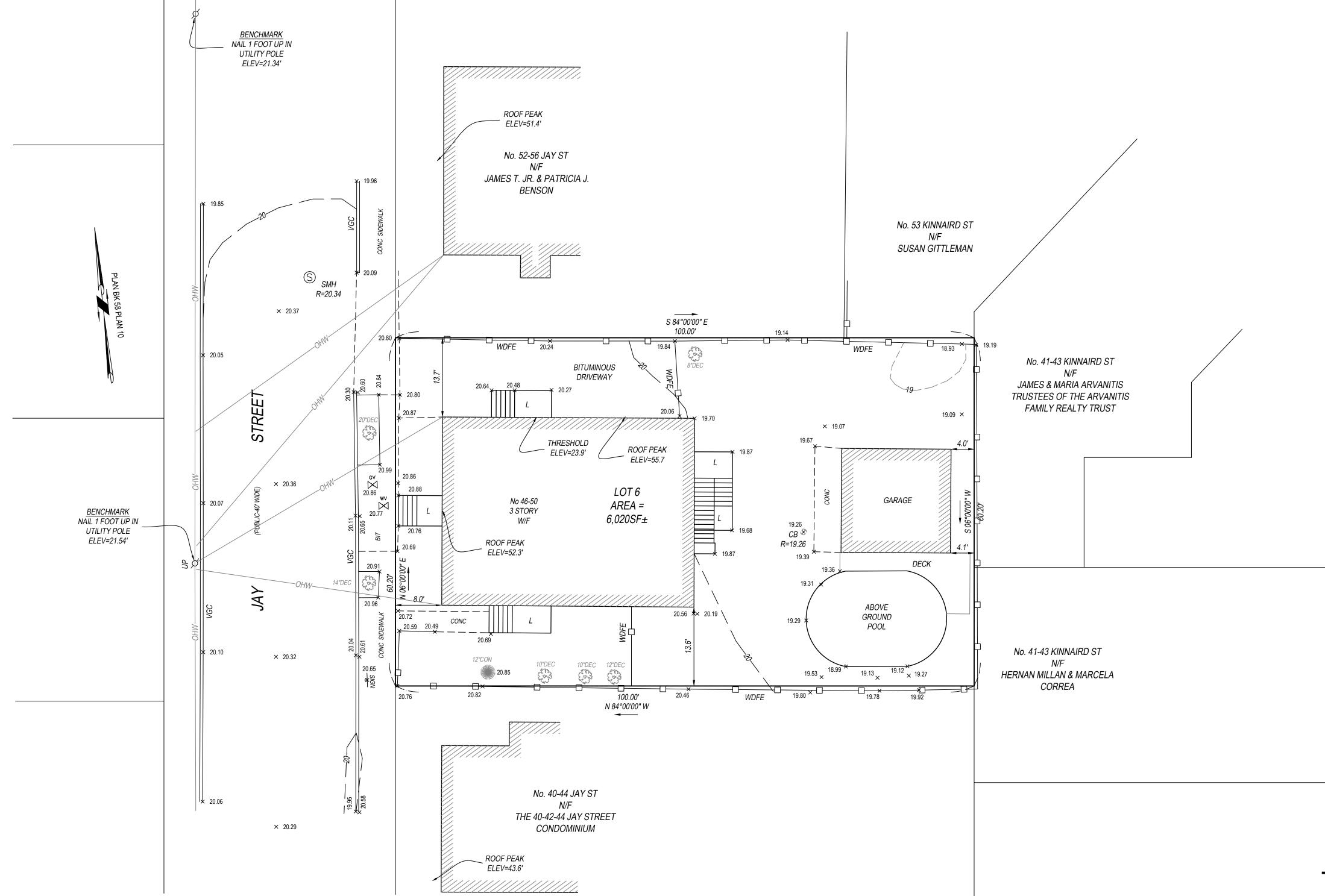
#### NOTES:

1.) THIS PLAN WAS PREPARED FROM AN INSTRUMENT SURVEY PERFORMED FROM NOVEMBER 24, 2020 TO JANUARY 7, 2021.

2.) THE LOCATION OF SUBSURFACE UTILITIES WERE NOT INCLUDED AS PART OF THIS SURVEY. UTILITY STRUCTURES SHOWN HEREON ARE FROM THE LOCATION OF VISIBLE SURFACE EVIDENCE. THE LOCATION OF SUBSURFACE UTILITIES ARE NOT WARRANTED TO BE CORRECT, NOR DOES THE SURVEYOR GUARANTEE THAT ALL UTILITIES ARE SHOWN. THE CONTRACTOR SHALL VERIFY ALL UTILITIES AND CONTACT "DIG SAFE" (1-800-DIG-SAFE) PRIOR TO THE COMMENCEMENT OF WORK.

3.) A TITLE EXAMINATION WAS NOT PROVIDED FOR THIS SURVEY. AS SUCH OTHER MATTERS OF RECORD MAY EXIST AND NOT BE SHOWN HEREON.

4.) VERTICAL DATUM IS CITY OF CAMBRIDGE BASE.



#### RECORD OWNERS:

LEE D. & JANET L. WILLIAMS 48 JAY STREET CAMBRIDGE, MA

#### REFERENCES:

DEED BOOK 14157 PAGE 140

PLAN BK 58 PLAN 10 PLAN BK 138 PLAN 20

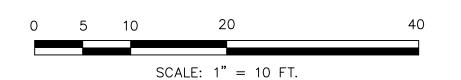
#### LEGEND:

**BITUMINOUS** BACK CB CONC CLF DEC FD GV HYD CATCH BASIN CONCRETE CHAIN LINK FENCE DECIDUOUS FOUND GAS VALVE FIRE HYDRANT LANDING SMH UP VGC WDFE SEWER MANHOLE UTILITY POLE VERTICAL GRANITE CURB

WOOD FENCE

WATER VALVE





TOPOGRAPHIC SITE PLAN

CAMBRIDGE, MA

AT 48-50 JAY STREET PREPARED FOR

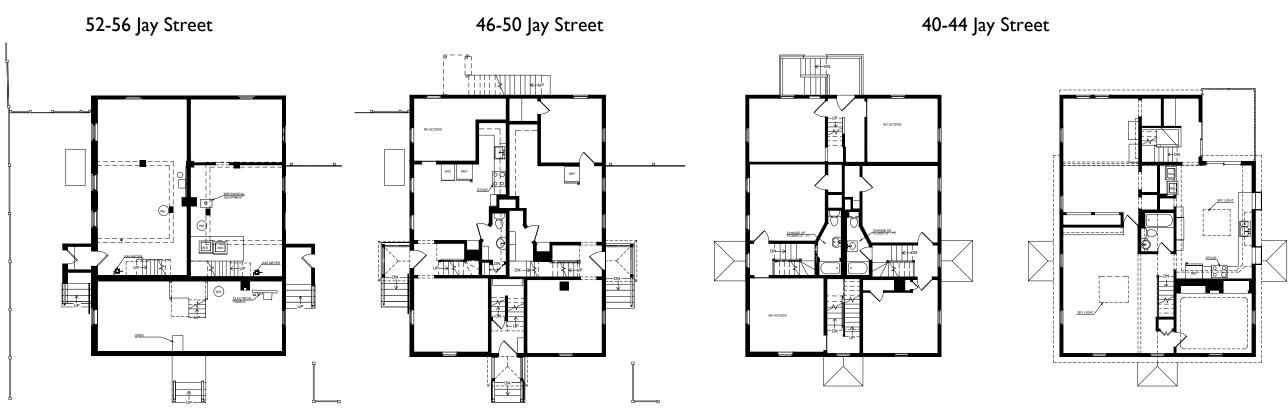
SGL DEVELOPMENT INC.

SUMMIT SURVEYING INC.

4 SOUTH POND STREET, NEWBURYPORT, MA 01950 TEL. 978-692-7109

WWW.SUMMITSURVEYINGINC.COM 20-0168 JANUARY 7, 2021





**EXISTING FLOOR PLANS & STREET VIEW** 

SECOND FLOOR

THIRD FLOOR

SCALE: 3/32" = 1'-0"

FIRST FLOOR

**BASEMENT** 

# AN DUO DESIGN

PROJECT:

#### 50 JAY STREET

CAMBRIDGE, MA

PREPARED FOR:

#### SGL Development

810 Memorial Drive, Suite 105 Cambridge, MA 02139

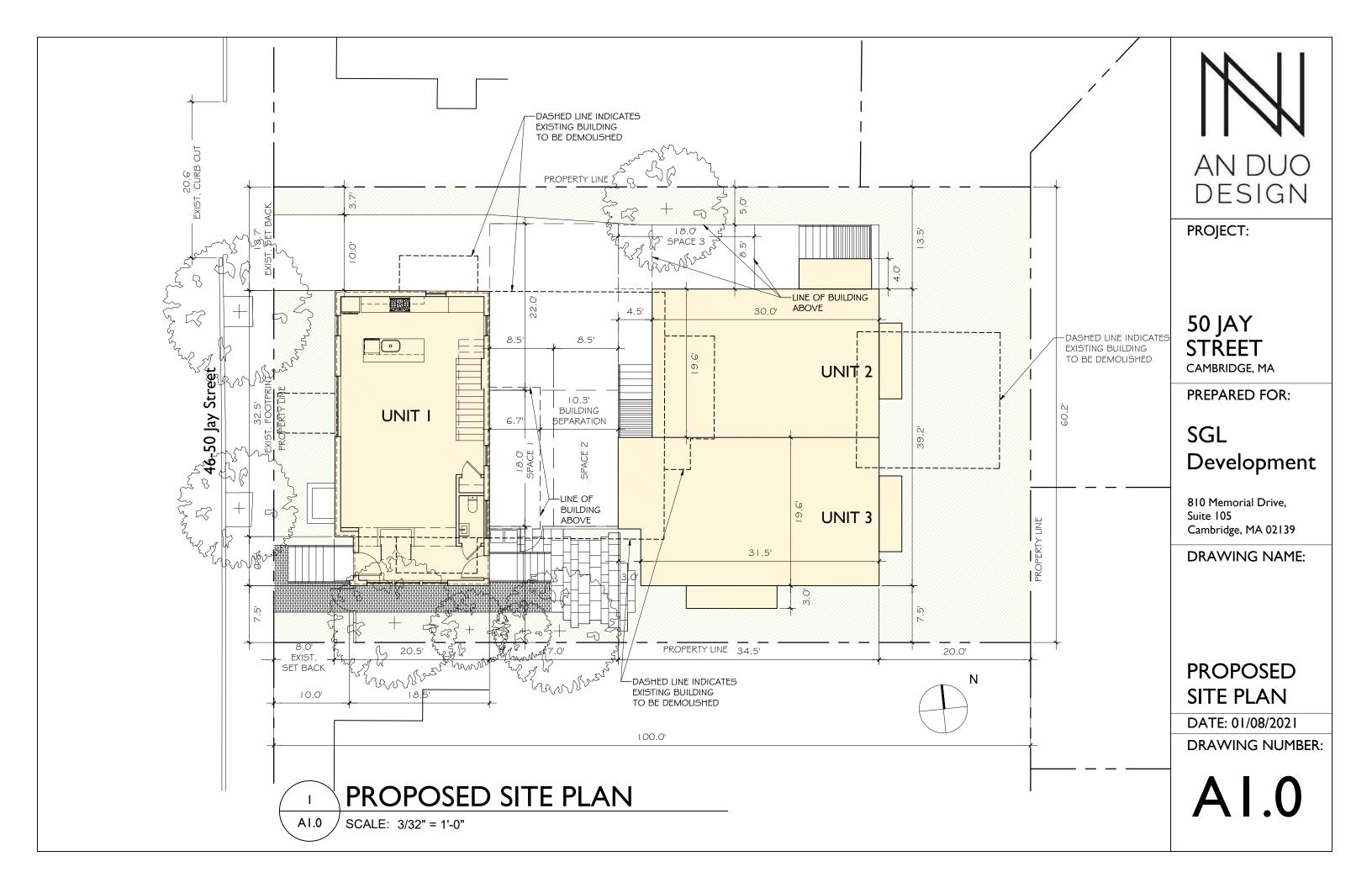
DRAWING NAME:

EXISTING
FLOOR PLANS
& STREET
VIEW

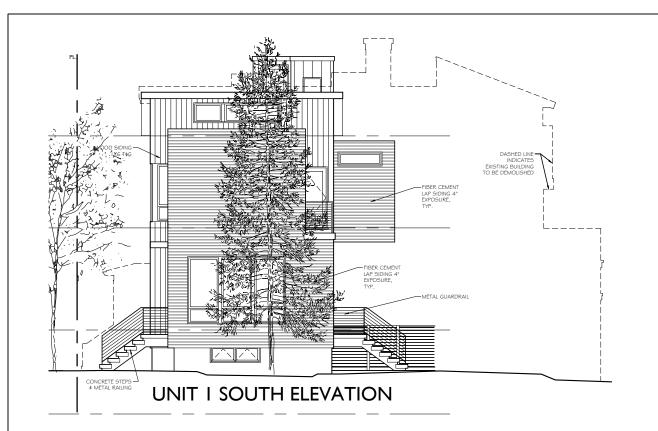
DATE: 01/08/2021

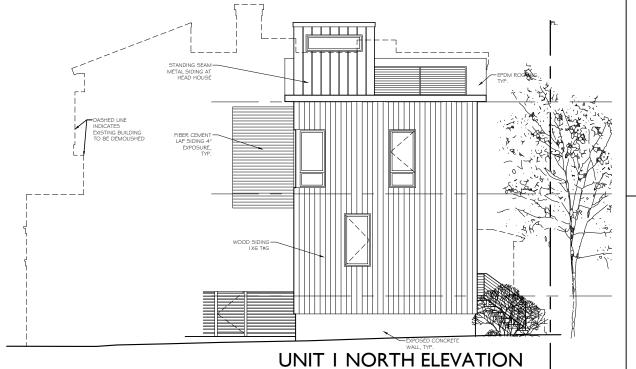
DRAWING NUMBER:

A0.1











PROJECT:

#### 50 JAY STREET CAMBRIDGE, MA

PREPARED FOR:

#### SGL Development

810 Memorial Drive, Suite 105 Cambridge, MA 02139

DRAWING NAME:

## PROPOSED & EXISTING ELEVATIONS

DATE: 01/08/2021

DRAWING NUMBER:

**A1.2** 



A1.2 SCALE: 3/32" = 1'-0"

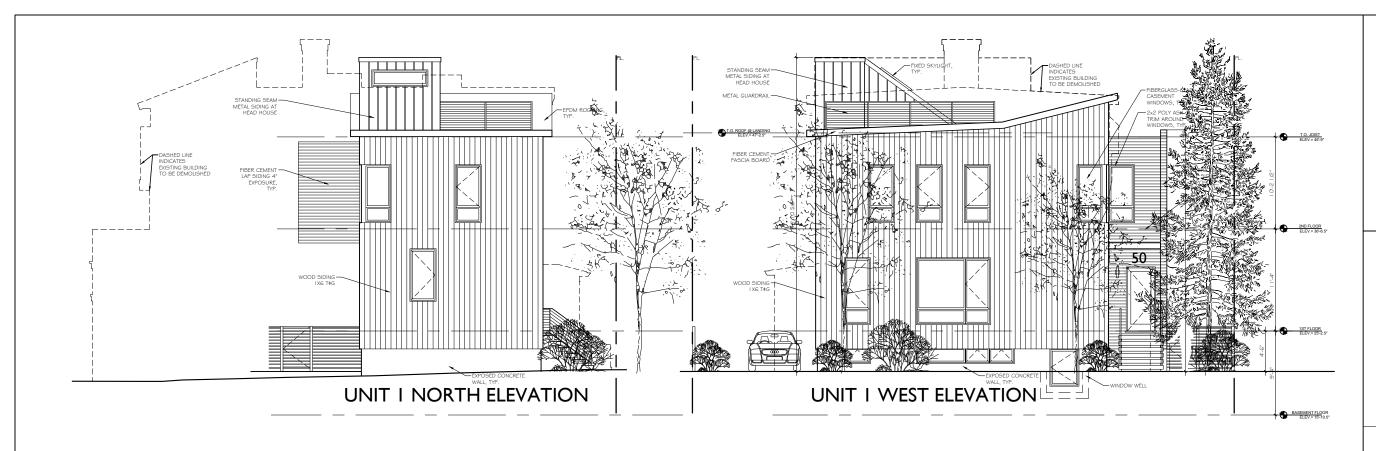
**EXISTING SOUTH ELEVATION** 

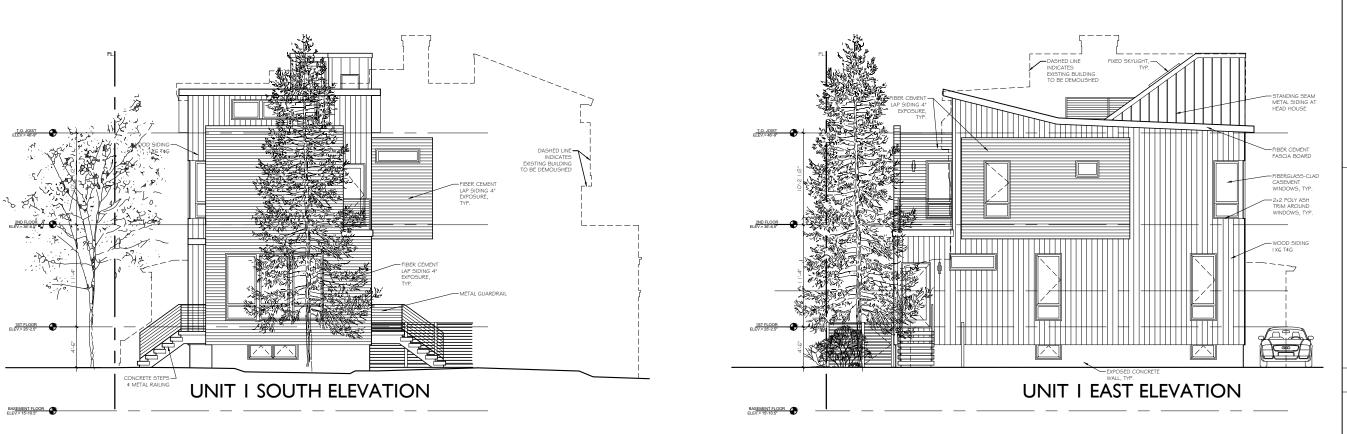
**EXISTING ELEVATIONS** 

AI.2  $\int SCALE$ : 3/32" = 1'-0"



EXISTING NORTH ELEVATION





PROPOSED ELEVATIONS

SCALE: 3/32" = 1'-0"

AN DUO DESIGN

PROJECT:

50 JAY STREET CAMBRIDGE, MA

PREPARED FOR:

SGL Development

810 Memorial Drive, Suite 105 Cambridge, MA 02139

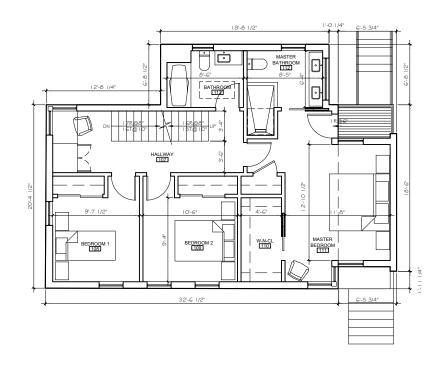
DRAWING NAME:

PROPOSED ELEVATIONS

DATE: 01/08/2021

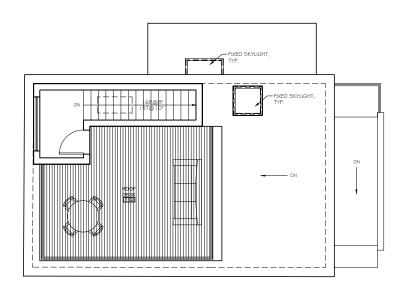
DRAWING NUMBER:

**AI.3** 



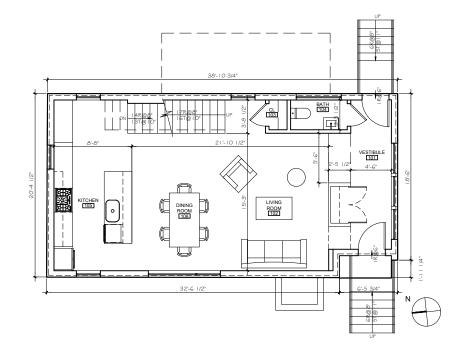
#### 2ND FLOOR PLAN

SCALE: 3/32" = 1'-0"



### BASEMENT FL. PLAN

SCALE: 3/32" = 1'-0"



#### IST FLOOR PLAN A1.4

SCALE: 3/32" = 1'-0"

AN DUO DESIGN

PROJECT:

50 JAY STREET CAMBRIDGE, MA

PREPARED FOR:

SGL Development

810 Memorial Drive, Suite 105 Cambridge, MA 02139

DRAWING NAME:

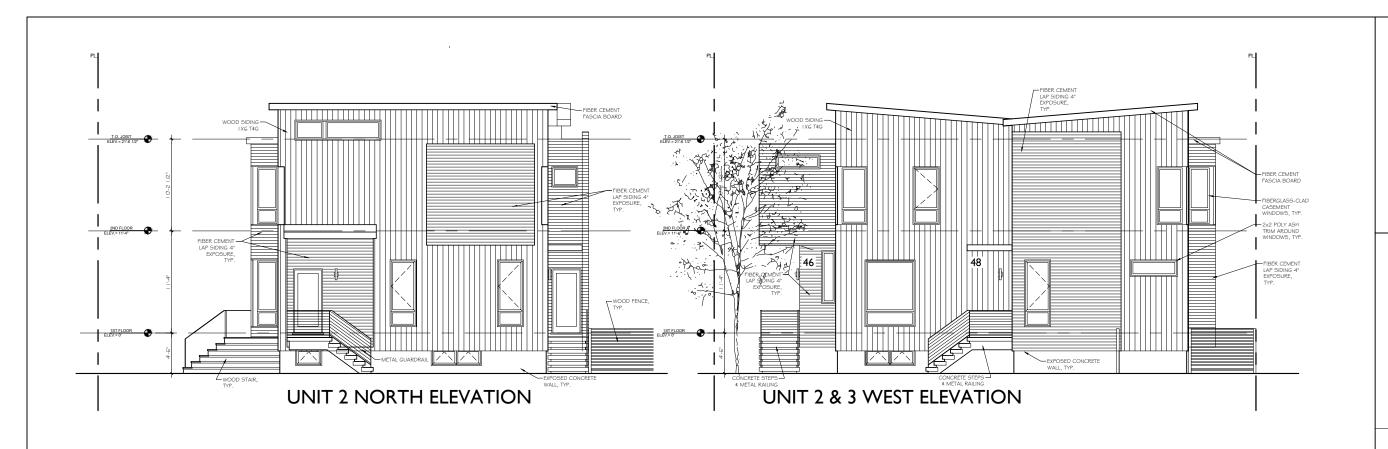
UNIT I **FLOOR PLANS** 

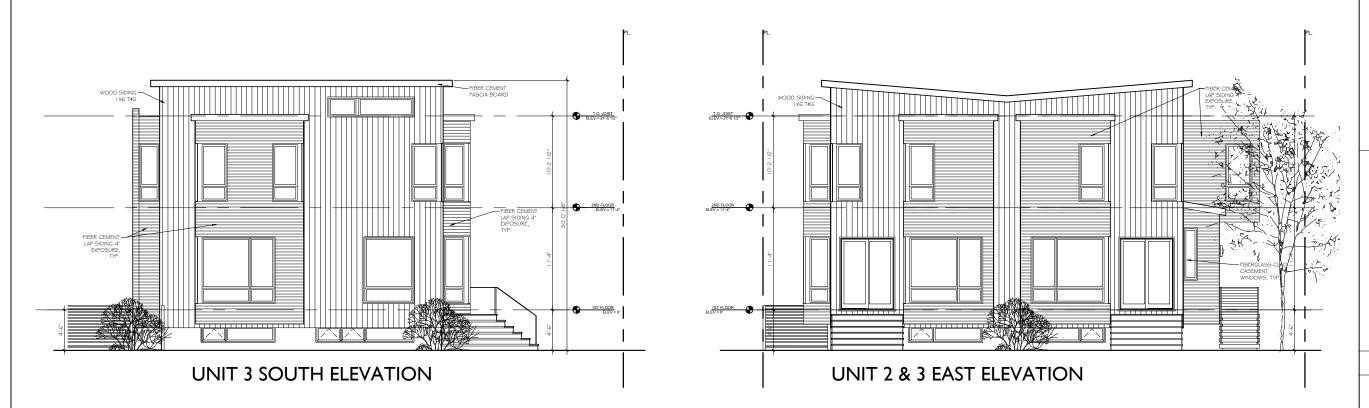
DATE: 01/08/2021 DRAWING NUMBER:

**AI.4** 

**ROOF DECK PLAN** 

SCALE: 3/32" = 1'-0"





PROPOSED UNIT 2 &3 ELEVATIONS A1.5

SCALE: 3/32" = 1'-0"

# AN DUO DESIGN

PROJECT:

#### 50 JAY STREET CAMBRIDGE, MA

PREPARED FOR:

#### SGL Development

810 Memorial Drive, Suite 105 Cambridge, MA 02139

DRAWING NAME:

**PROPOSED ELEVATIONS UNIT 2 & 3** 

DATE: 01/08/2021

DRAWING NUMBER:

**AI.5**