

# PAINTED BURRO

# 32 CHURCH STREET

CAMBRIDGE, MA 02138

**Cambridge Historic Commission** 

05.05.2022

### INDEX

32 CHURCH STREET CAMBRIDGE, MA 02138



EXISTING EXTERIOR PHOTO

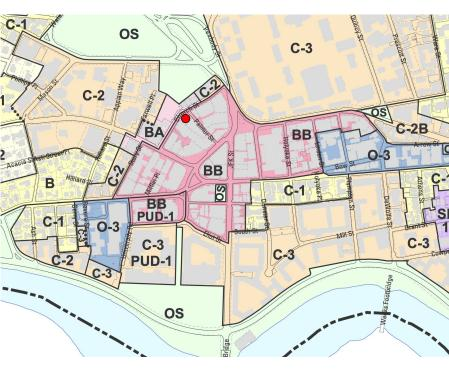
**A-1** 

SOUSA design Architects

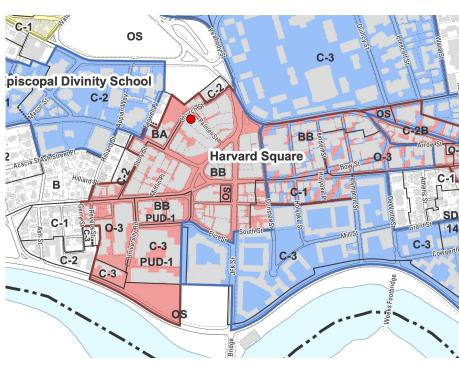
## PAINTED BURRO

32 CHURCH STREET CAMBRIDGE, MA 02138

REPRESENTS PROJECT LOCATION



CAMBRIDGE ZONING BASE MAP



CAMBRIDGE ZONING DISTRICT OVERLAY MAP

A ZONING MAP
Scale: NOT TO SCALE

#### **ZONING SUMMARY**

ZONING DISTRICT: (BB) BUSINESS ZONING TYPE: BUSINESS

DISTRICT OVERLAY: HARVARD SQUARE OVERLAY

CAMBRIDGE, MASSACHUSETTS - ZONING ORDINANCE
ARTICLE 20.000 - OVERLAY DISTRICTS / 20.50 HARVARD SQUARE
§20.55 SIGN REGULATIONS IN THE HARVARD SQUARE HISTORIC OVERLAY

#### § 20.55.1

ALL PROVISIONS OF ARTICLE 7.000 SHALL APPLY IN THE HARVARD SQUARE HISTORIC DISTRICT, EXCEPT AS MODIFIED BELOW. IT IS THE INTENT OF THESE MODIFICATIONS TO ALLOW GREATER FLEXIBILITY IN THE SIZE, LOCATION AND ILLUMINATION OF SIGNS IN ORDER TO ENCOURAGE MORE THOUGHTFUL DESIGN OF INDIVIDUAL SIGNS, TO ENCOURAGE GREATER RESPECT FOR THE BUILDING AND VISUAL CONTEXT WITHIN WHICH NEW SIGNS ARE ERECTED, AND THEREBY ADD INTEREST AND CHARACTER TO THE SHOPPING ENVIRONMENT IN HARVARD SQUARE.

1. IN SECTION 7.16.22 - SIGNS IN ALL BUSINESS, OFFICE AND INDUSTRIAL DISTRICTS, PARAGRAPHS A, B, AND C SHALL NOT APPLY IN OFFICE AND BUSINESS BASE DISTRICTS. HOWEVER, NO SIGN ON THE OUTSIDE OF A BUILDING MAY EXTEND HIGHER THAN 20 FEET ABOVE GRADE.

2. IN SECTION 7.16.3 - APPLICATION OF THE SIGN FRONTAGE FORMULA SHALL NOT APPLY.

3. IN THE RESIDENCE C-2B BASE DISTRICT THE PROVISIONS OF SECTION 7.16.22 SHALL APPLY TO PERMITTED OR LEGALLY ESTABLISHED NONCONFORMING OFFICE AND RETAIL USES.

SIGNAGE PLAN

Λ\_2

SOUSA design



1 EXISTING EXTERIOR ELEVATION
Scale: 1/4" = 1'-0"

EXISTING EXTERIOR ELEVATION

**A-3** 

SOUSA design

#### PROPOSED SIGNAGE CALCULATIONS

	EXISTING	ALLOWABLE SIGN	PROPOSED SIGN
	FRONTAGE	FRONTAGE **	FRONTAGE
CHURCH & PALMER STREET	± 130'-10" (V.I.F.)	(130.83x1.0) = 130.83 SF (1 SF PER LINEAR FOOT)	± 57.0 SF (INCLUDES WALL SIGNS ABOVE ENTRY, TWO BLADE SIGNS + AWNING GRAPHICS)

\*\* EXCERPT FROM CAMBRIDGE, MA ZONING ORDINANCE \*\*

§ 7.16.22 ALL BUSINESS, OFFICE, AND INDUSTRIAL DISTRICTS.

TOTAL AREA OF SIGNAGE PERMITTED PER LOT: ONE AND A HALF (1 1/2) SQ. FT. FOR EACH LINEAR FOOT OF SIGN FRONTAGE ON THE LOT FOR SIGN FRONTAGE LOCATED ONE HUNDRED (100) FEET OR LESS FROM THE STREET LINE; PROVIDED THAT THE TOTAL AREA OF ALL SIGNS ON THE EXTERIOR OF THE BUILDING. INCLUDING FREE STANDING SIGNS, SHALL NOT EXCEED ONE (1) SQUARE FOOT FOR EACH LINEAR FOOT OF SIGN FRONTAGE; OR TWO (2) SQ. FT. FOR EACH LINEAR FOOT OF SIGN FRONTAGE ON THE LOT FOR SIGN FRONTAGE LOCATED MORE THAN ONE HUNDRED FEET FROM ALL STREET LINES FROM WHICH THE SIGN FRONTAGE IS VISIBLE...


§ 20.55.1

ALL PROVISIONS OF ARTICLE 7.000 SHALL APPLY IN THE HARVARD SQUARE HISTORIC DISTRICT, EXCEPT AS MODIFIED BELOW. IT IS THE INTENT OF THESE MODIFICATIONS TO ALLOW GREATER FLEXIBILITY IN THE SIZE, LOCATION AND ILLUMINATION OF SIGNS IN ORDER TO ENCOURAGE MORE THOUGHTFUL DESIGN OF INDIVIDUAL SIGNS, TO ENCOURAGE GREATER RESPECT FOR THE BUILDING AND VISUAL CONTEXT WITHIN WHICH NEW SIGNS ARE ERECTED, AND THEREBY ADD INTEREST AND CHARACTER TO THE SHOPPING ENVIRONMENT IN HARVARD SQUARE.

1. IN SECTION 7.16.22 - SIGNS IN ALL BUSINESS, OFFICE AND INDUSTRIAL DISTRICTS,

PARAGRAPHS A. B. AND C SHALL NOT APPLY IN OFFICE AND BUSINESS BASE DISTRICTS. HOWEVER, NO SIGN ON THE OUTSIDE OF A BUILDING MAY EXTEND HIGHER THAN 20 FEET ABOVE GRADE.


<u>LEGEND</u> REPRESENTS PORTION OF EXISTING WALL TO BE PAINTED PNT-1 REPRESENTS PORTION OF EXISTING WALL TO BE PAINTED PNT-2

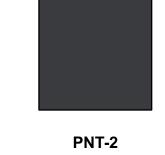


BENJAMIN MOORE

MAGENTA 2077-10





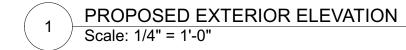


BLACK BERRY 2119-20

BENJAMIN MOORE

**EXTERIOR SCONCE** 





**PROPOSED EXTERIOR ELEVATION** 

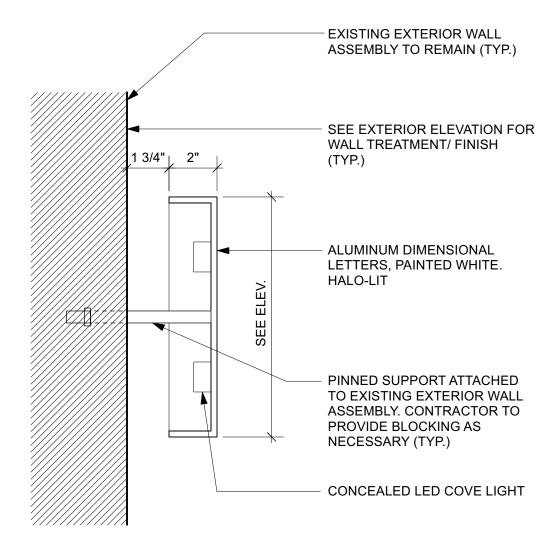
**PAINTED BURRO** 

32 CHURCH STREET

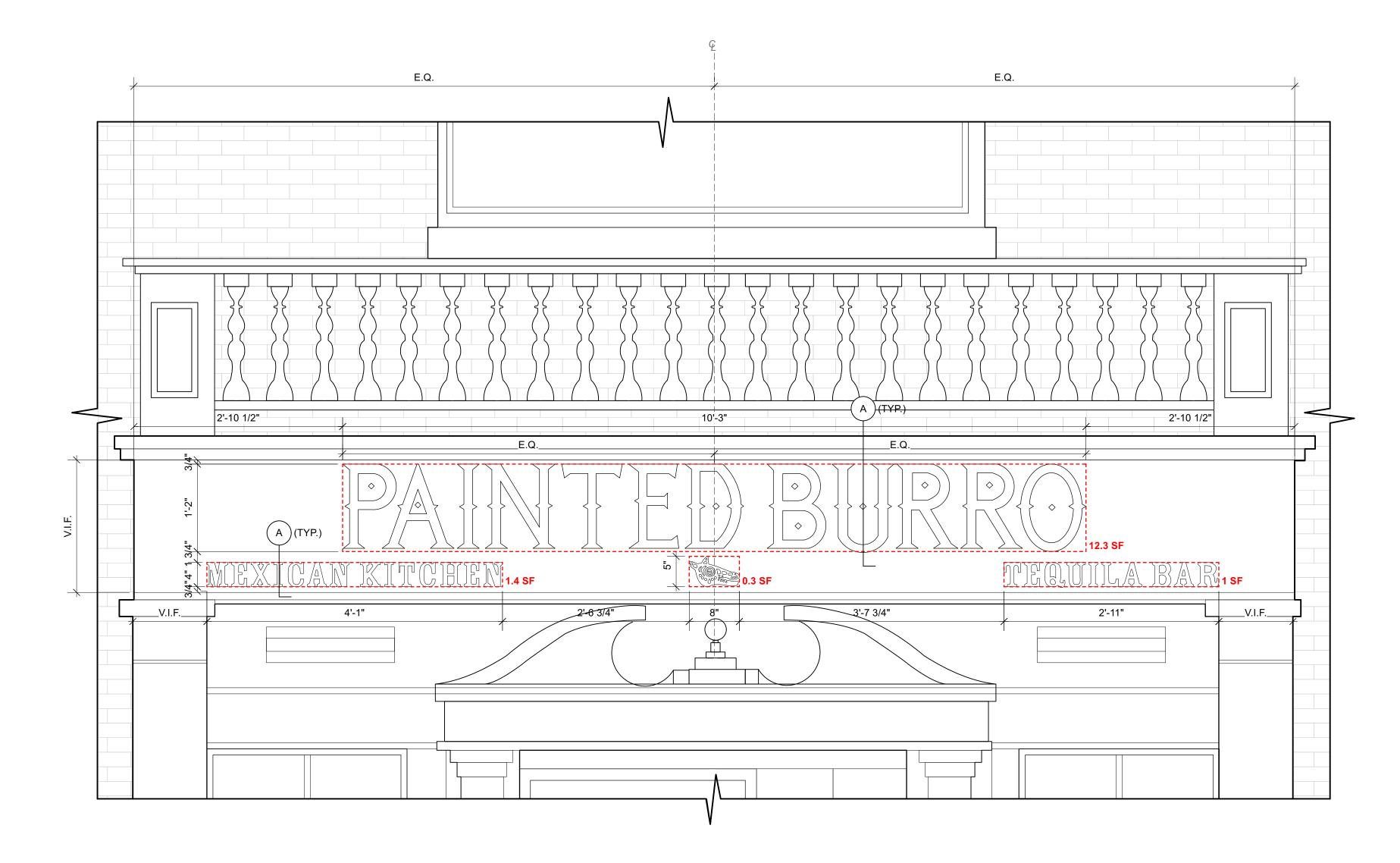
CAMBRIDGE, MA 02138

**A-4** 

**SOUSA** design Architects



TYPICAL ENTRY WALL SIGN DETAIL (HALO-LIT) Scale: 3" = 1'-0"



ENTRY WALL SIGN - PARTIAL ELEVATION Scale: 1" = 1'-0"

# **PAINTED BURRO**

32 CHURCH STREET CAMBRIDGE, MA 02138

#### PROPOSED SIGNAGE CALCULATIONS

	EXISTING	ALLOWABLE SIGN	PROPOSED SIGN
	FRONTAGE	FRONTAGE **	FRONTAGE
CHURCH & PALMER STREET	± 130'-10" (V.I.F.)	(130.83x1.0) = 130.83 SF (1 SF PER LINEAR FOOT)	± 54.0 SF (INCLUDES WALL SIGNS ABOVE ENTRY + TWO BLADE SIGNS)

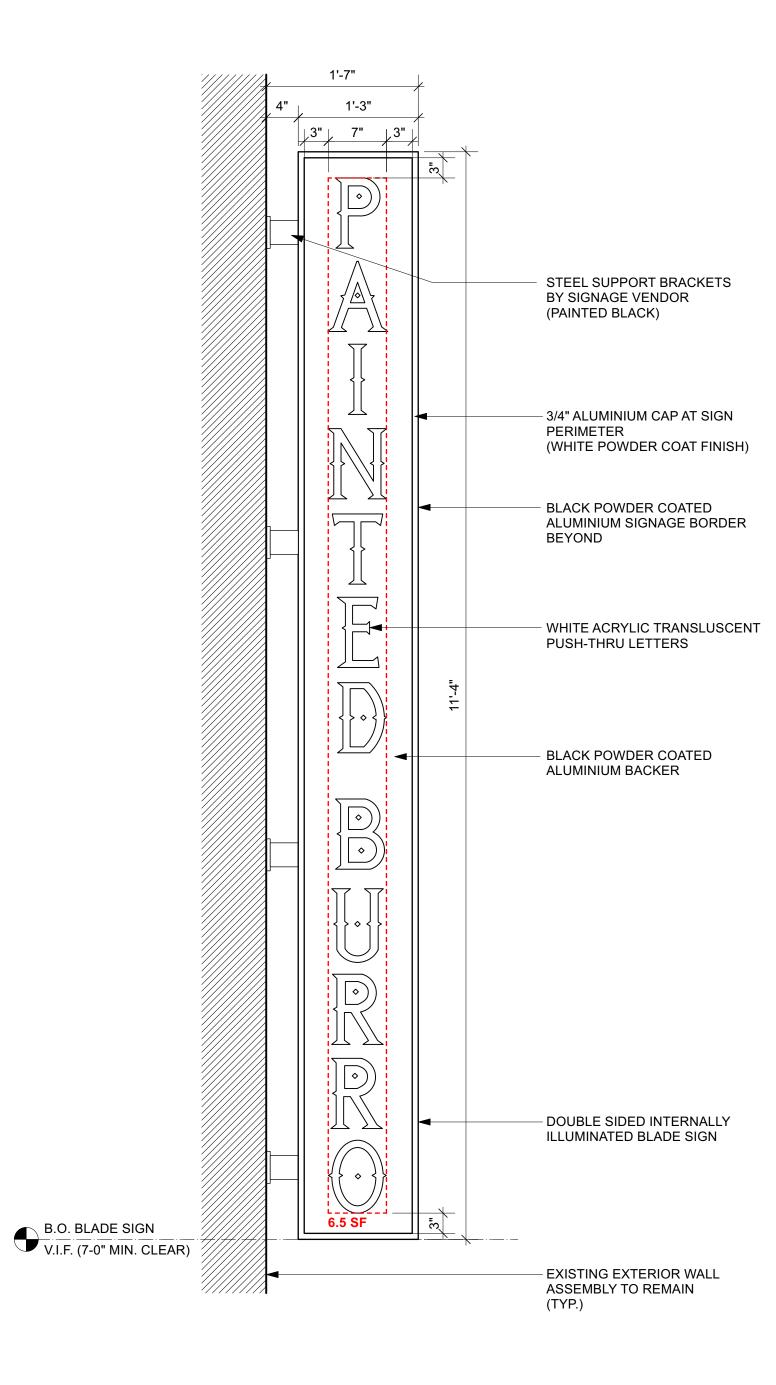
#### \*\* EXCERPT FROM CAMBRIDGE, MA ZONING ORDINANCE \*\*

§ 7.16.22 ALL BUSINESS, OFFICE, AND INDUSTRIAL DISTRICTS.

TOTAL AREA OF SIGNAGE PERMITTED PER LOT: ONE AND A HALF (1 1/2) SQ. FT. FOR EACH LINEAR FOOT OF SIGN FRONTAGE ON THE LOT FOR SIGN FRONTAGE LOCATED ONE HUNDRED (100) FEET OR LESS FROM THE STREET LINE; PROVIDED THAT THE TOTAL AREA OF ALL SIGNS ON THE EXTERIOR OF THE BUILDING. INCLUDING FREE STANDING SIGNS, SHALL NOT EXCEED ONE (1) SQUARE FOOT FOR EACH LINEAR FOOT OF SIGN FRONTAGE; OR TWO (2) SQ. FT. FOR EACH LINEAR FOOT OF SIGN FRONTAGE ON THE LOT FOR SIGN FRONTAGE LOCATED MORE THAN ONE HUNDRED FEET FROM ALL STREET LINES FROM WHICH THE SIGN FRONTAGE IS VISIBLE...

#### § 20.55.1

ALL PROVISIONS OF ARTICLE 7.000 SHALL APPLY IN THE HARVARD SQUARE HISTORIC DISTRICT, EXCEPT AS MODIFIED BELOW. IT IS THE INTENT OF THESE MODIFICATIONS TO ALLOW GREATER FLEXIBILITY IN THE SIZE, LOCATION AND ILLUMINATION OF SIGNS IN ORDER TO ENCOURAGE MORE THOUGHTFUL DESIGN OF INDIVIDUAL SIGNS, TO ENCOURAGE GREATER RESPECT FOR THE BUILDING AND VISUAL CONTEXT WITHIN WHICH NEW SIGNS ARE ERECTED, AND THEREBY ADD INTEREST AND CHARACTER TO THE SHOPPING ENVIRONMENT IN HARVARD SQUARE. 1. IN SECTION 7.16.22 - SIGNS IN ALL BUSINESS, OFFICE AND INDUSTRIAL DISTRICTS,
PARAGRAPHS A, B, AND C SHALL NOT APPLY IN OFFICE AND BUSINESS BASE DISTRICTS. HOWEVER, NO SIGN ON THE
OUTSIDE OF A BUILDING MAY EXTEND HIGHER THAN 20 FEET ABOVE GRADE.





**SIGNAGE DETAILS** 

**A-5** 

**SOUSA** design Architects