Harvard Square Subdistricts

April 24, 2018 updated to May 23, 2018

Subdistrict A: Harvard Square and Massachusetts Avenue

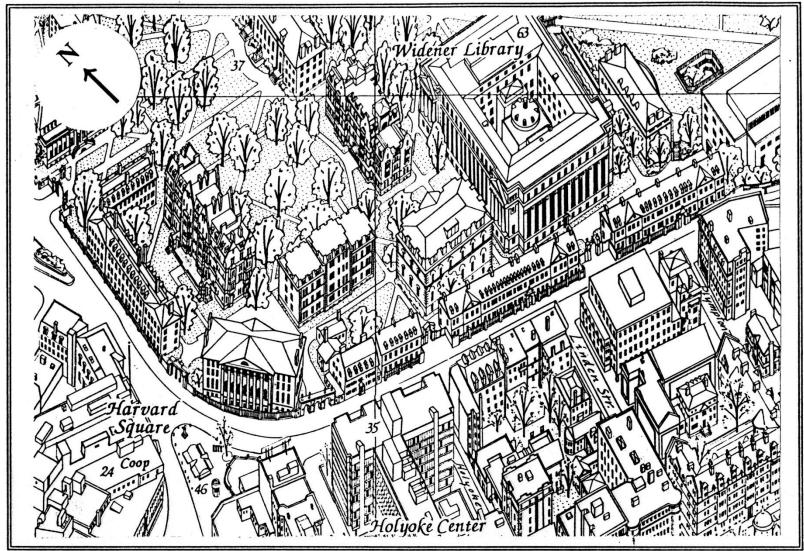


Fig. 12 Map of Subdistrict A

Copied with permission. Copyright © 1996 Tom Kane Tel: 617-247-3313

All rights reserved. This work must not be copied in whole or in part.

































Subdistrict B – Bow and Arrow streets/Putnam Square

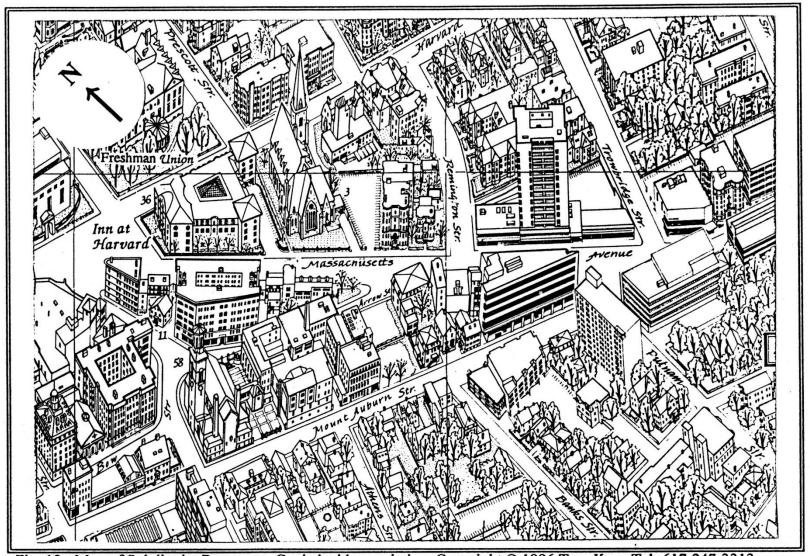



Fig. 13 Map of Subdistrict B Copied with permission. Copyright © 1996 Tom Kane Tel: 617-247-3313

All rights reserved. This work must not be copied in whole or in part.















































Subdistrict C – The Gold Coast

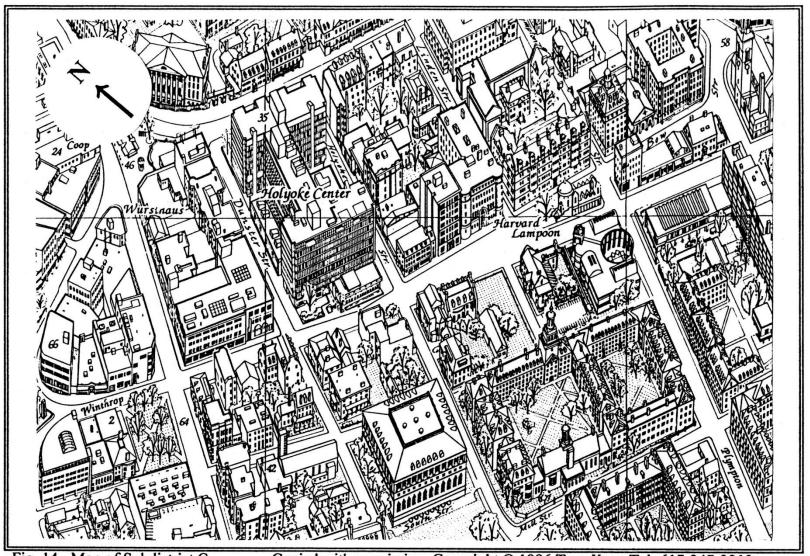



Fig. 14 Map of Subdistrict C Copied with permission. Copyright © 1996 Tom Kane Tel: 617-247-3313

All rights reserved. This work must not be copied in whole or in part.














































Subdistrict D: Winthrop Square/JFK Street



Fig. 15 Map of Subdistrict D

Copied with permission.

Copyright © 1996 Tom Kane Tel: 617-247-3313

All rights reserved. This work must not be copied in whole or in part.























Subdistrict E: Brattle Square and Eliot Square

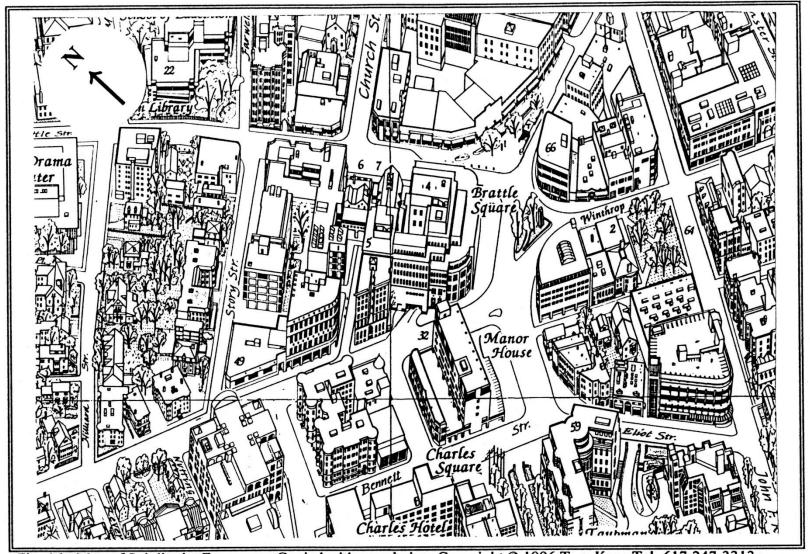



Fig. 16 Map of Subdistrict E

Copied with permission. Copyright © 1996 Tom Kane Tel: 617-247-3313

All rights reserved. This work must not be copied in whole or in part.

























Subdistrict F: Church and Palmer streets, Story Street, and the Brattle Arcade

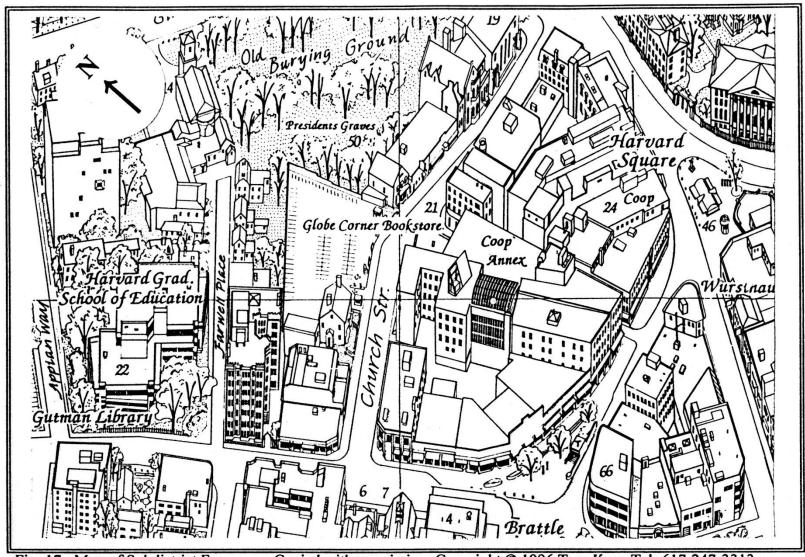


Fig. 17 Map of Subdistrict F Copied with permission. Copyright © 1996 Tom Kane Tel: 617-247-3313

All rights reserved. This work must not be copied in whole or in part.





















