BZA-014892-2017

BZA

#### COMPREHENSIVE PERMIT APPLICATION

PETITIONER:

CC HRE 1791 MASS AVE TENANT LLC

2017 OCT 31 AM 11:30

PETITIONER'S ADDRESS:

C/O CAPSTONE COMMUNITIES LLC

1155 WALNUT STREET #31

NEWTON HIGHLANDS, MA 02461

CAMBRIDGE, MASSACHUSETTS

NAME, ADDRESS, AND PHONE NUMBER OF CONTACT PERSON:

CAPSTONE 1791 MASS AVE LLC C/O CAPSTONE COMMUNITIES LLC

1155 WALNUT STREET #31

**NEWTON HIGHLANDS, MA 02461** 

ATTN: JASON KORB 617.513.6320

HRE 1791 MASS AVE LLC

C/O HOPE REAL ESTATE ENTERPRISES LLC

675 MASSACHUSETTS AVENUE

CAMBRIDGE, MA 02139 ATTN: SEAN D. HOPE 617.492.0220

LOCATION OF SITE:

1781-1791 MASSACHUSETTS AVENUE, CAMBRIDGE, MA 02140 (CURRENTLY 1791 MASSACHUSETTS AVENUE, 1 FROST TERRACE, 2

FROST TERRACE, CAMBRIDGE, MA 02140)

**DESCRIPTION OF PRJECT:** 

SEE SECTION 2 (COVER LETTER AND NARRATIVE)

SPECIFY LOCAL
REGULATIONS OR
REQUIREMENTS FROM
WHICH RELIEF IS

SEE **SECTION 4** REQUESTED WAIVERS FROM LOCAL REQUIREMENTS

AND REGULATIONS

THE PETITIONER IS:

REQUESTED:

A LIMITED DIVIDEND ORGANIZATION

IS THE PROPOSED PROJECT NEW CONSTRUCTION:

THE PROPOSED PROJECT IS NEW CONSTRUCTION AND REHABILITATION

OF TWO EXISTING SINGLE-FAMILY HOMES

SITE CONTROL:

CC HRE 1791 MASS AVE TENANT LLC WILL BE EXECUTING A LONG-TERM GROUND LEASE WITH CC HRE 1791 MASS AVE LLC (AN AFFILIATE OF CC HRE 1791 MASS AVE TENANT LLC) FOR THE LAND AT 1 AND 2 FROST TERRACE AND FOR THE LAND AND BUILDINGS AT 1791 MASSACHUSETTS AVENUE. CC HRE 1791 MASS AVE LLC CURRENTLY OWNS 1791 MASSACHUSETTS AVENUE AND HAS PURCHASE AND SALE AGREEMENTS WITH THE CURRENT OWNERS

OF 1 AND 2 FROST TERRACE.

SITE ELIGIBILITY:

THE PETITIONER IS SIMULTANEOUSLY APPLYING TO DHCD FOR SITE ELIGIBILITY APPROVAL UNDER THE FOLLOWING SUBSIDIES: AFFORDABLE

HOUSING TRUST FUND, DHCD HOUSING STABILIZATION FUND (HSF), HUD HOME PROGRAM (RENTAL PRODUCTION), AND THE FEDERAL LOW INCOME HOUSING TAX CREDIT PROGRAM (LIHTC).

TOTAL NUMBER DWELLING UNITS PROPOSED:

40

TOTAL NUMBER OF AFFORDABLE RENTAL UNITS:

40

TOTAL NUMBER OF AFFORDABLE HOME OWNERSHIP UNITS:

0

RESIDENT ELIGILIBITY

36 UNITS AT OR BELOW 60% AMI, 4 UNITS AT OR BELOW 30% AMI,

STANDARDS:

PURSUANT TO THE LOW INCOME HOUSING TAX CREDIT PROGRAM

PLEASE SEE **SECTIONS 6 – 10** FOR A COMPLETE DESCRIPTION OF THE PROPOSED PROJECT, AND EACH OF THE FOLLOWING ITEMS:

- a. <u>Site Development Plans</u> Site development plans showing locations and outlines of proposed buildings, the proposed location and nature of the existing buildings, existing street elevations, traffic patterns and character of open areas, if any, in the neighborhood;
- b. <u>Report on Existing Site Conditions</u> a summary of conditions in the surrounding areas, showing the location and nature of existing buildings, existing street elevations, traffic patterns and character of open areas, if any, in the neighborhood.
- <u>Drawings</u> scaled, architectural drawings, including typical floor plans, typical elevations
  and sections, and identifying construction type and exterior finish. All projects of five or
  more units must have Site development plans signed by a registered architect;
- d. <u>Building Tabulations</u> a tabulation of proposed buildings by type, size (number of bedrooms, floor area) and ground coverage, and a summary showing the percentage of the tract to be occupied by the buildings by parking and other paved vehicular areas and by open areas; (2 copies)
- e. <u>Subdivision Plan</u> where a subdivision of land is involved, a preliminary subdivision plan; (2 copies)
- f. <u>Utilities Plan</u> a preliminary utilities plan showing the proposed location and types of sewage, drainage, and water facilities, including hydrants.
- g. Dimensional Form- provided with application; (2 copies)
- h. Photographs photographs of Site and existing buildings;
- i. <u>Assessor's Plat</u> available at City of Cambridge, Engineering Department, 147 Hampshire Street, Cambridge, MA;
- j. Ownership Certificates 2 Notarized copies, provided application.

I certify that the information contained herein is true and accurate to the best of my knowledge and belief.

CC HRE 1791 MASS AVE TENANT LLC

By: Capstone 1791 Mass Ave LLC, its managing member

By: Jason Korb, its managing member

By: HRE 1791 Mass Ave LLC, its managing member

By: Sean D. Hope, its managing member

Date: October 30, 2017



# CITY OF CAMBRIDGE **MASSACHUSETTS BOARD OF ZONING APPEAL** 831 MASSACHUSETTS AVENUE CAMBRIDGE, MA 02139 617 349-6100

## BZA APPLICATION FORM

Plan No:

BZA-014892-2017

**GENERAL INFORMATION** 

The under	signed hereby petition	ons the Boa	rd of Zoning Appeal for the fo	llowing:
Special Pe	ermit:		Variance :	Appeal :
PETITION	ER: CC HRE 1	791 Mass	Ave Tenant LLC C/O Cap	stone Communities LLC
PETITION	ER'S ADDRESS :	1155 W	alnut Street #31 Newto	n Highlands, MA 02461
LOCATION	N OF PROPERTY :	1791 Ma	ss Ave & 1 And 2 Frost	Terrace Cambridge, MA 02140
TYPE OF (	OCCUPANCY: 4	.31(g)	ZONI	NG DISTRICT: Residence B Zone
REASON I	FOR PETITION :			
	Other	: Compreh	nensive Permit	
DESCRIPT	TION OF PETITIONER	'S PROPOS	SAL:	
Comprehe with 40	ensive Permit to residential ren	constru	ct a new multi-family	(Applicant) is requesting a 100% affordable housing project es three buildings with heights of king spaces at grade.
SECTIONS	OF ZONING ORDINA	ANCE CITE	D:	
Article	4.000	Section	4.31(g)	·
Article	5.000	Section	5.11, 5.13, 5.22.1, 5.	22.3, 5.31, 5.53
Article	6.000	Section	6.36.1(g), 6.42, 6.43	3(c),6.43.4(c),6.44.1(a) &(b),6.104, 6.105
Article	8.000	Section	8.22.2(c)	
Article	22.000	Section	22.23	
			Original Signature(s) :	CC HRE 1791 Mass Ave Tenant LLC (Petitioner(s) / Owner)
			_	(Print Name)
			Address : _	1155 Walnut Street #31 Newton Highlands
				Newton Highlands, MA 02461
			Tel. No. :	617.513.6320
			E-Mail Address	9-10-10-10-10-10-10-10-10-10-10-10-10-10-
Date :	October 30, 2017			

#### Infrastructure Narrative

#### Sanitary Sewer

The existing site is currently comprised of three detached residential structures, one with a dental office, with associated access, parking and utilities.

A breakdown of the site's existing sanitary sewer flow rates are as follows:

#### Existing Sanitary Sewer Flows<sup>1</sup>:

Use	GPD/Unit	Unit	GPD
1791 House Residences	110 per bedroom	8 bedrooms	880 gpd
1791 House Dentist	200 per dentist	3 patient rooms	600 gpd
1 Frost Terrace	110 per bedroom	6 bedrooms	660 gpd <sup>3</sup>
2 Frost Terrace	110 per bedroom	5 bedrooms	550 gpd

Total Existing Sanitary Flows 2,690 gpd

1. Proposed Sanitary flow calculations per 310 CMR 15.203

This project proposes to develop the site into approximate 40 affordable housing units in three structures. The sanitary sewage from the three proposed residential buildings will be collected in new onsite sewer infrastructure and discharged into the existing 24-inch sanitary sewer main that runs on the opposite side of Mass Ave.

A breakdown of the project's sewer design flow rates are as follows:

#### Proposed Sanitary Sewer Flows<sup>1</sup>:

	Total Proposed Sanitary Flows		9,020 gpd	
1781 B (Formerly 2 Frost Terrace)	110 per bedroom	10 bedrooms	1,100 gpd	
1781 A (Formerly 1 Frost Terrace)	110 per bedroom	10 bedrooms	1,100 gpd <sup>3</sup>	
1791 House & Main Building	110 per bedroom	62 bedrooms	6,820 gpd	
Use	GPD/Unit	Unit	GPD	

1. Proposed Sanitary flow calculations per 310 CMR 15.203

#### Stormwater/Drainage

The proposed drainage system is designed in compliance with DEP's Stormwater Management Standards, as well as the City of Cambridge's design requirements, including the recent incorporation of "NOAA Atlas 14, Volume 10, Version 2 Point Precipitation Frequency Estimates" in stormwater modeling.

The majority of the stormwater runoff from the site will collected and discharged to an onsite stormwater detention/infiltration system located in the front yard along Mass Ave. The system has been designed to meet MS4 requirements and the City's attenuation and treatment requirements. The stormwater detention/infiltration system will over flow to the City's 15" stormwater main located in Mass Ave.

Additional areas of the site, in rear, will collect localized stormwater runoff in infiltration area drains to reduce runoff onto abutting properties and promote ground water infiltration.

#### Water Runoff Rates

The proposed redevelopment project provides attenuation required to reduce offsite peak runoff rates that are less than the pre-development conditions. Attenuation is achieved through the reduction of impervious area on the property and groundwater infiltration.

The reduction in impervious area on site reduces peak flows from the site during the 2, 10 and 100-year storms per the Stormwater Management Handbook as follows:

	Existing Flows (cfs)	Proposed Flows (cfs)	Peak Runoff Decrease (cfs)
2-year Peak Runoff	0.9	0.4	0.5
10-year Peak Runoff	1.6	0.9	0.7
100-year Peak Runoff	2.8	2.7	0.1

#### Water Quality

The proposed drainage system has been designed to exceed the recommended 80% TSS removal goal with the implementation of the following:

• Subsurface Infiltration Chambers

#### Groundwater Recharge

Groundwater recharge is provided with the reduction of impervious surface on site along with the subsurface infiltration system.

#### **Conclusions**

The project has been designed to meet, and in some cases, exceed, the applicable provisions of the Stormwater Management Standards, as well as the City of Cambridge's Guidelines and recommendations.

#### Water Service Infrastructure Narrative

The Project will require approximately a total of 9,020 gallons per day for its domestic water demands, based on the sanitary flow calculations per 310 CMR 15.203. The project proposes to install a new domestic and fire protection services connecting to the City water main in Mass Ave in accordance with the Cambridge Water Department regulations and requirements. All water service connections will be fully coordinated with the City Water Department and its requirements.

The capacity and condition of the existing water supply infrastructure is currently under investigation. Hydrant flow tests will be performed to determine the capacity area. Should it be determined that there is

inadequate pressure to provide the required flows for the potable water, a booster pump will be added to the project to handle the deficiency. All connections will be fully coordinated with the City Water Department and the fire protection system design will be coordinated with the City Fire Chief.

### BZA APPLICATION FORM - OWNERSHIP INFORMATION

To be completed by OWNER, signed before a notary and returned to The Secretary of the Board of Zoning Appeals.

I/We CC HRE 1791 Mass Ave LLC
(OWNER)
Address: 1155 Walnut Street #31 Newton Highlands, MA 02461
State that I/We own the property located at 1791 Massachusetts Avenue Cambridg
which is the subject of this zoning application.
The record title of this property is in the name of
CC HRE 1791 Mass Ave LLC
*Pursuant to a deed of duly recorded in the date May 6, 2016, Middlesex South
County Registry of Deeds at Book, Page; or
Middlesex Registry District of Land Court, Certificate No. 262084
Book 1489 Page 24  SIGNATURE BY LAND OWNER OR AUTHORIZED TRUSTEE, OFFICER OR AGENT*
*Written evidence of Agent's standing to represent petitioner may be requested.
Commonwealth of Massachusetts, County of Middles ex
The above-name <u>Sean Delacey Hope</u> personally appeared before me,
this 30 of October, 2017, and made oath that the above statement is true.  Mubil Blaise Dalotta Notary
My commission expires <u>Jan 18 2024</u> (Notary Seal).


• If ownership is not shown in recorded deed, e.g. if by court-order, recent deed, or inheritance, please include documentation.

MAYUKILU BLAISE DACESTA

Notary Public

Commenwant of Massachusetts

My Commission Expires Jan. 18-2024



•

.

# BZA APPLICATION FORM - OWNERSHIP INFORMATION

To be completed by OWNER, signed before a notary and returned to The Secretary of the Board of Zoning Appeals.

I/We Eric T. Ritter
(OWNER)
Address: 2 Frost Terrace, Cambridge, MA 02140
State that I/We own the property located at 2 Frost Terrace, Cambridge, MA
which is the subject of this zoning application.
The record title of this property is in the name of Eric T. Ritter
*Pursuant to a MREM of duly recorded in the date 8/04/2017 , Middlesex South County Registry of Deeds at Book, Page; or
Middlesex Registry District of Land Court, Certificate No. 265636
Book01513
CZGNIGUING DV 11VD CURTO OD
SIGNATURE BY LAND OWNER OR AUTHORIZED TRUSTEE, OFFICER OR AGENT*
*Written evidence of Agent's standing to represent petitioner may be requested.
Commonwealth of Massachusetts, County of M: Stelese r
The above-name $Er:cT$ $R:HeV$ personally appeared before me, this $H^{L}$ of $CAOSeV$ , $2017$ , and made oath that the above statement is true.
My commission expires <u>p5.04.2.23</u> (Notary Seal).

• If ownership is not shown in recorded deed, e.g. if by court order, recent deed, or inheritance, please include documentation.

# BEARING TORM - OWNERS INTORNATION

comparated by OWERK, algoed before a betary and relaxand observe of the Boord of Foults, Appeads.	ුවර වඩි ඉති. නුර්ඩි
LU CAND DE AND	
rde T. Kither Carety	9 
. A free flat macay beautifully as a last of the first of	५ ५३ <sub>,</sub> केल
(M. Laghardania , ocurasi deserti de esperante de propieta de la la companya de l	5
and the second of the second o	•
TOTAL TOTAL OF SET SEED OF THE PROPERTY AND SET SET SEED OF THE	THE TRACE
	· · · · · •
en e	is interest of
	· g · i a ·
in the contract of the contrac	
	V.
ිසිට සම්බන්ධ ලිසිනට නොවන්නේවනය ඉවතුනට සහ සමුතුන්වනට මේ සිටින්නේවන් නොවන්නේවන් කොට්ට සහවන්නේ සහවන්නේ සහවන්නේ සහවන්නේ සහවන්නේ සහවන්නේ සහවන්නේ සහවන්නේ සහවන්නේ සහවන්න සහවන්නේ සහවන්නේ සහවන්නේ ස	स्टिशक है है जा स
e de la companya de La companya de la companya de	
The state of the s	The service of
og variging for the parties of the second of the control of the co	
e de la companya de La companya de la co La companya de la co	7 4 7. KI
့ မေးရေးသည့် မေးရေးသည်။ မေးရေးသည်။ မေးရေးသည်။ မေးရေးသည်။ မေးရေးသည်။ မေးရေးသည်။ မေးရေးသည်။ မေးရေးသည်။ မေးရေးသည် သည် သည် သည် သည် မေးရေးသည်။ မေးရေးသည် မေးရေးသည်။ မေးရေးသည်။ မေးရေးသည်။ မေးရေးသည်။ မေးရေးသည မြောက်သည်။ မေးရေးသည် မေးရေးသည် မေးရေးသည်။ မေးရေးသည် မေးရေးသည်။ မေးရေးသည်။ မေးရေးသည်။ မေးရေးသည်။ မေးရေးသည်။ မေးရ	

# BZA APPLICATION FORM - OWNERSHIP INFORMATION

To be completed by OWNER, signed before a notary and returned to The Secretary of the Board of Zoning Appeals.

I/WE PETER LANG
Address:   Frost Tennace, CAMBRIDGE MA 02140
State that I/We own the property located at   FROST TENNACE, CAMSNICE MA 02146
which is the subject of this zoning application.
The record title of this property is in the name of PETER ANG
*Pursuant to a deed of duly recorded in the date June 20, Pgs Middlesex South
County Registry of Deeds at Book, Page; or
Middlesex Registry District of Land Court, Certificate No. 202421  Book 01147 Page 71 + Document No. 976085
Book 01142 Page 7 . **Document No. 976085  SIGNATURE BY LAND OWNER OR AUTHORIZED TRUSTEE, OFFICER OR AGENT*
*Written evidence of Agent's standing to represent petitioner may be requested.
Commonwealth of Massachusetts, County of Middlesex
The above-name Peter Lane personally appeared before me, this 4th of October, 2017, and made oath that the above statement is true.
this $\frac{4^{11}}{11}$ of $\frac{0cTober}{11}$ , $\frac{17}{11}$ , and made oath that the above statement is true.
My commission expires 03/20/2020 (Notary Public, Commonwealth of Massachusetts My Commission Expires March 20, 2020

• If ownership is not shown in recorded deed, e.g. if by court order, recent deed, or inheritance, please include documentation.

# EDELYSBERGERS CHRISTED - AMOR FOR SERVICE BEST

	ការ ប្រធានក្នុងពិទ្ធ :	្រុងស្រុក មួនស្រាស់ នេះ មា	Manakan merebahan s	SMAYOMO VICE THE F	alianen eta eli
		.alles	gh griband ha b	rakati wali di h	gagarabak etti
	ر ا الموادي الموادية الم	energen og grenne state grenne state og grenne Grenne state og grenne state o	The second second second		
330 7 100	CANCEDICE "	The second of the	e 🥞 (in the second of the sec	tar teta e la la la	গাঁ <sub>য়</sub> প্ৰাণ গ্ৰন্থ
•			a redika edi.		
			ann <b>eda</b> ai ep yi.	agong blad of e	ing of the second of the secon
			e e e e e e e e e e e e e e e e e e e		
	ଅନ୍ୟର୍ବ ଓ ଅଧ୍ୟକ୍ତିତ	A STEEL STREET	Aborton books	yw Cab to be	t Dillating by
				rker wedi	granges y tables
		<u> Sandana a</u>	SAT COMPLETE PORT	v. V. spilatjef <b>G</b> galt	April Harris
·	786 3 5 6W	Tree work to			THE CONTRACTOR
	e e e e e e e e e e e e e e e e e e e	Acres (urises)	oles de <b>ks</b> us Procedejava		
	ំ នៃ៖ នៃ នេះ <b>ជា២</b> ១ ៩០២នៀក <b>ម្</b>	क्षिण प्रतिस्थार १८७५ <b>० ।</b> ५०७०	ruger be initially	ry w rangs ingues	राष्ट्रश्रमक क्षेत्रकट्टिंग
					ue de la companya de
		Andrew A. A.			
			Andrew State Commission		
*	o Love (17 19) (Burnama)	్ ఇక్రి కృష్ణ చేశా అత్తించిన నారు	ing the state of t		

 $\sim 14$ 

la deport en la transport de la production de la companya de la companya de la companya de la companya de la c Referencia de la companya de la comp

#### **BZA APPLICATION FORM**

#### **DIMENSIONAL INFORMATION**

APPLICANT: Hope Legal law Offices PRESENT USE/OCCUPANCY: Residential

LOCATION: 1791 Mass Ave & 1 And 2 Frost Terrace Cambridge, | ZONE: Residence B Zone

PHONE: 6174920220 REQUESTED USE/OCCUPANCY: Residential Multifamily

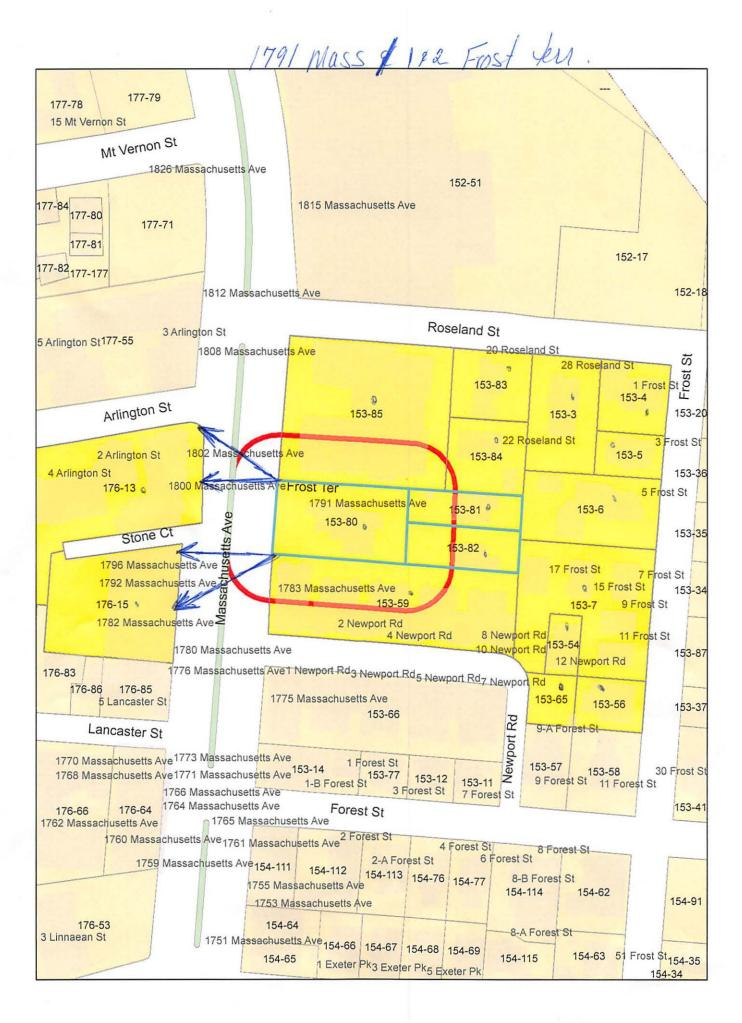
			_	<del></del>	
		EXISTING CONDITIONS	REQUESTED CONDITIONS	ORDINANCE REQUIREMENTS	
TOTAL GROSS FLOOR AN	REA:	14,100 SF	40253 SF	8474 SF MAX	(max.)
LOT AREA:		22068 SF	22068 SF	5000 SF MIN	(min.)
RATIO OF GROSS FLOOR	R AREA	0.64	1.82	0.50/0.35	(max.)
LOT AREA FOR EACH DW	WELLING UNIT:	7356 SF	552 SF	2500/4000 SF	(min.)
SIZE OF LOT:	WIDTH	83.95'	83.95'	50'	(min.)
	DEPTH	264.2'	264.2'	N/A	
SETBACKS IN FEET:	FRONT	41.6'	22'	15'	(min.)
	REAR	18'	18'	35'	(min.)
	LEFT SIDE	1.22'	1.22'	.6' (sum of 20'	(min.)
	RIGHT SIDE	1.74'	1.74'	.6' (sum of 20'	(min.)
SIZE OF BLDG.:	HEIGHT	+/- 35'	55'	35'	(max.)
	LENGTH	71.7'	153.5	N/A	
	WIDTH	49.6'	62.1'	N/A	
RATIO OF USABLE OPEN SPACE TO LOT AREA:		28%	21.7%	40%	(min.)
NO. OF DWELLING UNITS:		3	40	7	(max.)
NO. OF PARKING SPACES:		8	3	40	(min./max)
NO. OF LOADING AREAS:		0	0	N/A	(min.)
DISTANCE TO NEAREST BLDG. ON SAME LOT:		N/A	15'	10'	(min.)

Describe where applicable, other occupancies on same lot, the size of adjacent buildings on same lot, and type of construction proposed, e.g.; wood frame, concrete, brick, steel, etc.

<sup>1.</sup> SEE CAMBRIDGE ZONING ORDINANCE ARTICLE 5.000, SECTION 5.30 (DISTRICT OF DIMENSIONAL REGULATIONS).

<sup>2.</sup> TOTAL GROSS FLOOR AREA (INCLUDING BASEMENT 7'-0" IN HEIGHT AND ATTIC AREAS GREATER THAN 5') DIVIDED BY LOT AREA.

<sup>3.</sup> OPEN SPACE SHALL NOT INCLUDE PARKING AREAS, WALKWAYS OR DRIVEWAYS AND SHALL HAVE A MINIMUM DIMENSION OF 15'.



153-85 LESLEY UNIVERSITY 39 EVERETT ST. CAMBRIDGE, MA 02138

176-15 GOLDBERG WEINER REALTY LLC. 1798A MASS AVE CAMBRIDGE, MA 02140

153-7 KADOMIYA, RONALD & ANDREA KADOMIYA 9 FROST ST. CAMBRIDGE, MA 02140

153-7 COHEN, SHARON A. 17 FROST ST CAMBRIDGE, MA 02140

153-59 DEVOS, MERILYN L. 2 NEWPORT RD UNIT#1 CAMBRIDGE, MA 02140

153-59 SMITH, LONNIE 14363 CHESTER AVE. SARATOGA, CA 95070

153-59 KELLOGG, SARAH C 3693 TIMBER LANE HERMITAGE, PA 16148

153-59 AHOUSE, HARRIET H. 4 NEWPORT RD., #2 CAMBRIDGE, MA 02140

153-59 RODNEY, ANN D. 4 NEWPORT ROAD, UNIT #5 CAMBRIDGE, MA 02140

153-59 DEAN, COLIN J. & SUMA V. NAIR 4 NEWPORT RD. UNIT#8 CAMBRIDGE, MA 02140 153-3-4-5-6-59 FARRINGTON REALTY LLC, 28 ROSELAND ST., #1 CAMBRIDGE, MA 02140

176-13 WEISS, JUDITH 21 ORCHARD ST., #2 CAMBRIDGE, MA 02140

153-7 MUELLNER, ROBERT L. 11 FROST STREET CAMBRIDGE, MA 02140

153-54 LAZONICK, WILLIAM H. 12 NEWPORT RD CAMBRIDGE, MA 02140

153-59 HICKEY, JAMES R. & MARCIE A. MITLER A LIFE ESTATE 2 NEWPORT RD., #2/2 CAMBRIDGE, MA 02140

153-59 NAGY, ZUZANA 2 NEWPORT RD #5 CAMBRIDGE, MA 02140

153-59 MILIA, ANDREW & AYYASH, SALMA ABU 2 NEWPORT RD., UNIT #6 CAMBRIDGE, MA 02140

153-59 RECKMAN, JANET C. 4 NEWPORT RD. UNIT#1 CAMBRIDGE, MA 02140

153-59 PROCACCIN, CONSTANCE 4 NEWPORT RD CAMBRIDGE, MA 02140

153-59 HANTMAN, STEPHEN A. 6 NEWPORT RD #6-1 CAMBRIDGE, MA 02140 CAPSTONE 1791 MASS AVE LLC C/O CAPSTONE COMMUNITIES LLC ATTN: JASON KORB 1155 WALNUT STREET #31 NEWTON HIGHLANDS, MA 02461

HRE 1791 MASS AVE LLC C/O HOPE REAL ESTATE ENTERPRISES LLC ATTN: SEAN D. HOPE 675 MASS AVENUE CAMBRIDGE, MA 02139

153-7 MCDONALD, MARY D. 15 FROST ST. CAMBRIDGE, MA 02140

153-56 FORBATH, THEODORE C. & ALISON M. ROBERTS 21 FROST ST CAMBRIDGE, MA 02140

153-59 AKINS, MARSHALL D. & CAITLIN J AKINS 2 NEWPORT RD, UNIT #2-3 CAMBRIDGE, MA 02140

153-59
TAYLOR-MEAD, ELIZABETH R.
C/O LEE, CHIH-JOU & SETH E. LIPPERT
2 NEWPORT RD. UNIT#6
CAMBRIDGE, MA 02140

153-59 RECKMAN, JANET C. 4 NEWPORT RD #1 CAMBRIDGE, MA 02140

153-59 FRIEDLER, GLADYS 4 NEWPORT RD., CAMBRIDGE, MA 02140

153-59 HASS, MARTHA S., TR. OF MARTHA S. HASS 2014 NEWPORT RD TR. 4 NEWPORT RD., #4/7 CAMBRIDGE, MA 02140

153-59 NEWMAN, SHALOM I. 6 NEWPORT RD #6 CAMBRIDGE, MA 02140 153-59 FENNELL, TIMOTHY J. 6 NEWPORT RD., UNIT #6/3 CAMBRIDGE, MA 02138

BYUN, BYUNG HEE 4 CANAL PARK UNIT #507 CAMBRIDGE, MA 02141

153-59

153-59 GIMBEL, JANE N. 6 NEWPORT RD., #5 CAMBRIDGE, MA 02140

153-59 NEWMAN, ANNA P. 4375 FACULTY LANE HOUSTON, TX 77004 153-59 GBR, LLC 25 LANCASTER ST CAMBRIDGE, MA 02140 153-59 HUTCHINSON, JOAN E. 6 NEWPORT RD., UNIT #6/8 CAMBRIDGE, MA 02140

153-59 VIGDEN, MICHIKO N. TRUSTEE SEKITEI TRUST 8 NEWPORT RD., UNIT #8/1 CAMBRIDGE, MA 02139 153-59 KELLY, EMER C. 8 NEWPORT RD., UNIT #8/2 CAMBRIDGE, MA 02140 176-13 LIFSEY, ANGELA 1800 MASS AVENUE, UNIT 80021 CAMBRIDGE, MA 02140

176-13 BOWDEN, MILISSA L. C/O RCG 17 IVALOO ST., SUITE #100 SOMERVILLE, MA 02143 153-59 JI, XIAOAN 8 NEWPORT RD, UNIT #5 CAMBRIDGE, MA 02140 153-59 KENNEDY, CHRISTINE A. V. 8 NEWPORT RD., #8/6 CAMBRIDGE, MA 02140

153-59 MEYER, BABETTE 8 NEWPORT RD., UNIT #7 CAMBRIDGE, MA 02140 153-59 AGGAZZOTTI, STEPHEN 8 NEWPORT RD., #8/8 CAMBRIDGE, MA 02140 153-59 OLEARY, DONAL & ROBY M. FADER 8 NEWPORT RD #8B CAMBRIDGE, MA 02140

153-59 HANANY, AMIHAY 77 MASSACHUSETTS AVE. MIT, ROOM 6-318 CAMBRIDGE, MA 02139 153-59 RACHMUTH, GUY 1783 MASSACHUSETTS AVE. - UNIT# 2 CAMBRIDGE, MA 02140 153-59 WATERS, ANN M. 1783 MASSACHUSETTS AVE., #3 CAMBRIDGE, MA 02140

153-59 RODERICKS, LISA A. 1783 MASS AVE #4 CAMBRIDGE, MA 02140 153-59 ANDRUS, WILLIAM ALEXANDER & JENNY I. ANDRUS 1783 MASS AVE. UNIT #5 CAMBRIDGE, MA 02139 153-59
GUEST, MARIA V. & WILFRED R. RONDEAU, JR
30 WALKER ST.
CAMBRIDGE, MA 02138

153-59 ETKIN, NORA J. 1783 MASS AVE. CAMBRIDGE, MA 02140 153-59 BOURGET, DOROTHY E., TR. THE DOROTHY BOURGET REV LIV TR 1783 MASSACHUSETTS AVE., #8 CAMBRIDGE, MA 02140 153-59 CRONE, GREGORY J. 1783 MASS AVE., #1783B CAMBRIDGE, MA 02140

153-65 FROST STREET LIMITED C/O DAVID H.MASON, ET AL 21 FROST STREET CAMBRIDGE, MA 02140 153-80 CC HRE 1791 MASS AVE LLC 165 AMORY ST CAMBRIDGE, MA 02139 153-81 LANG, PETER 1 FROST TER CAMBRIDGE, MA 02140

153-82 RITTER, ERIC 2 FROST TER CAMBRIDGE, MA 02140 153-83-84 FARRINGTON, SARAH M., SAMUEL F. & JOHN L. FARRINGTON 28 ROSELAND ST., #1 CAMBRIDGE, MA 02140 176-13 GRAZIOSI, ANDREA VIA ISOLA MADRE 3 00141 ROMA, - -- 176-13 CROWLEY, STEPHEN A. 2 ARLINGTON ST., UNIT #1 CAMBRIDGE, MA 02139

176-13 LIU, HONG, TR. OF 1802 MASS AVE REALTY TRUST 1673 CAMBRIDGE ST. CAMBRIDGE, MA 02138

176-13 WFB FUTURAMA RENTALS LLC. C/O RESOURCE CAPITAL RENTALS LLC 17 IVALOO ST. SUITE #100 SOMERVILLE, MA 02143

176-13 SMITH, JULIA 4 ARLINGTON ST., UNIT #6 CAMBRIDGE, MA 02139

176-13 MARGULIS T. N. C/O RCG LLC, 17 IVALOO ST., SUITE#100 SOMERVILLE, MA 02143

176-13
PALMER, DOUGLAS J.,
C/O OXFORD STREET REALTY, INC.
1644 MASS AVE
CAMBRIDGE, MA 02138

176-13 RUHELA, VIJAY & ARUN BHATIA 2 ARLINGTON ST. UNIT#12 CAMBRIDGE, MA 02140

176-13 KEIFER, SUSAN MARGARET 1216 CONGRESSIONAL LANE WILMINGTON, NC 28411

176-13 RABB, INTISAR 2 ARLINGTON ST. UNIT#32 CAMBRIDGE, MA 02140

176-13 HOFFMAN, JANICE, TR. THE JANICE HOFFMAN 2016LIV TRUST 64 BETTS RD BELMONT, MA 02478 176-13 COLLINS, MARGARET R. 2-6 ARLINGTON ST., #2 CAMBRIDGE, MA 02140

176-13 LIU, HUI & KE SHEN 4 ARLINGTON ST. UNIT#1 CAMBRIDGE, MA 02140

176-13 PERDIKOLOGOS, CONSTANTINA & FOTINI PERDIKOLOGOS 1802 MASS AVE., #11 CAMBRIDGE, MA 02139

176-13 BERKELEY, JEROME 4 ARLINGTON ST. UNIT#4/7 CAMBRIDGE, MA 02139

176-13 WEJKSNORA, RUTH & LILA GARROTT C/O D'AMBROSIO, OLIVIA 2-6 ARLINGTON ST 6/1 CAMBRIDGE, MA 02140

176-13 SCHILLER, LAUREN E. 5421 S. CORNELL AVE #9 CHICAGO, IL 60615

176-13 CHU, ANDREW C. 10849 N STERLING ROAD CUPERTINO, CA 95014

176-13 WHITE, ROSEMARY D. & MARY H. WHITE 2 ARLINGTON ST. UNIT#23 CAMBRIDGE, MA 02140

176-13 BOARDMAN, RICHARD B. & LYNNE A. STANTON 2 ARLINGTON ST. UNIT#33 CAMBRIDGE, MA 02140

176-13 WFB FUTURAMA RENTALS LLC. C/O ALEX STEINBERGH & R. STANLEY BOWDEN 17 IVALOO ST. SUITE #100 SOMERVILLE, MA 02143 176-13 SPILKER, HAROLD D. III & KIRSTEN OLSON SPILKER 11 CAMPBELL PARK SOMERVILLE, MA 02144

176-13 THEALL, STEPHEN J. JR. 4 ARLINGTON ST., UNIT #2 CAMBRIDGE, MA 02140

176-13 HUANG, CHUN PI LIN 1800 MASS AVE. UNIT#33 CAMBRIDGE, MA 02140

176-13 CROWLEY, JR. , STEPHEN ANTHONY & ANGELA MARIE BISANTI 2610 MARINE AVE., SW, UNIT A SEATTLE, WA 98116

176-13 LIGRESTI, LEONARDO & SILVA SPRINGOLO VIA MILAZZO 7, 35139 PADOVA, \_ \_

176-13 NEELY, CLAIRE G. 2 ARLINGTON ST #11 CAMBRIDGE, MA 02140

176-13 CHANG, CHRISTINE Z. & PATRICK C. MCLEAN 2-6 ARLINGTON ST., #2/21 CAMBRIDGE, MA 02140

176-13 LEE, HYEJIN 1 EARHART ST #506 CAMBRIDGE, MA 02141

176-13 POWELL, MARTHA 4 ARLINGTON ST. UNIT#10 CAMBRIDGE, MA 02139

176-13 STUART, SEBASTIAN & STEPHEN D. MCCAULEY 4 ARLINGTON ST #21 CAMBRIDGE, MA 02140 176-13 LANDERS, DEBORAH D. 4 ARLINGTON ST., UNIT #22 CAMBRIDGE, MA 02140

176-13 PODBELSKI, JANA J. 334 PROVIDENCE RD SO. GRAFTON, MA 01560

176-13 BOWDEN, SHAREN K. C/O R C G 17 IVALOO ST, STE 100 SOMERVILLE, MA 02143

176-13 JI, XIAOAN & ZHAODIAN JI 4 ARLINGTONST. UNIT#11A CAMBRIDGE, MA 02140

176-13 SHIUE, REN-JYE & CHIH-WEI CHANG 1800 MASSACHUSETTS AVE., #80031 CAMBRIDGE, MA 02140

176-13 LIN, ALEXANDER & CHUN PI LIN HUANG 1800 MASSACHUSETTS AVE. - UNIT 800/5 CAMBRIDGE, MA 02140

176-13 AZABU, LLC 1-3-15 MINAMI AZABU, MINATOKI, \_ \_

176-13 CHAO, HUNG-HSING 1800 MASSACHUSETTS AVE., #11 CAMBRIDGE, MA 02140

153-7 SINGAL, GAURAV & SHIKHA MANGLA 7 FROST ST CAMBRIDGE, MA 02139 176-13 CANNAVA, CHRISTINE M. 4 ARLINGTON ST #31 CAMBRIDGE, MA 02140

176-13 DALTON, KATHY L. 6 ARLINGTON ST #12 CAMBRIDGE, MA 02140

176-13 FREIDBERG, SUSANNE 6 ARLINGTON ST., UNIT #6/31 CAMBRIDGE, MA 02140

176-13 BROMBERGER, SYLVAIN & NANCY L. BROMBERGE 4 ARLINGTON ST., UNIT #12A CAMBRIDGE, MA 02140

176-13 SIMONS, REBECCA L. 1800 MASS AVE, #3 CAMBRIDGE, MA 02140

176-13 DANBERG, SEYMOUR A. TR. DANBERG CAMBRIDGE REALTY TRUST P.O. BOX 425091 CAMBRIDGE, MA 02140

176-13 GOODCHILD, ANDREW, KAYOKO TAZAWA & CITY OF CAMBRIDGE TAX TITLE 1800 MASSACHUSETTS AVE., UNIT 800/9 CAMBRIDGE, MA 02139

176-13 BOWDEN, KRISTEN M. C/O ALEX STEINBERGH & R. STANLEY BOWDEN 17 IVALOO ST., SUITE#100 SOMERVILLE, MA 02143 176-13 BROOKS, JAMES E. 364 SPRING ST PORTLAND, ME 04102

176-13 POPE, WILLARD R. & SYLVIA C. POPE 6 ARLINGTON ST., #21 CAMBRIDGE, MA 02140

176-13 HU, CHIA-LING & CINDY HU 6 ARLINGTON ST., #32 CAMBRIDGE, MA 02140

176-13 PARUCHURI, SRINIVAS S.K. & S.R.A. PARUCHURI 1060 OAKTREE LN BLOOMFIELD HILLS, MI 48304

176-13 TSERLIN, ELINA 1800 MASS AVE. UNIT#4 CAMBRIDGE, MA 02140

176-13
PARUCHURI, ANJUANEYULU
1060 OAKTREE LN
BLOOMFIELD HILLS, MI 48304

176-13 S.R.A. PARUCHURI 1060 OAKTREE LN BLOOMFIELD HILLS, MI 48304

176-13 HARRIS, RICHARD A. & PATRICIA HARRIS 1800 MASS AVE.UNIT#14 CAMBRIDGE, MA 02140



# City of Cambridge 2017 NOV -6 PM 2: 42

MASSACHUSETTS

OFFICE OF THE CITY CLERK CAMBRIDGE, MASSACHUSETTS

BOARD OF ZONING APPEAL

831 Mass Avenue, Cambridge, MA. (617) 349-6100

# **Board of Zoning Appeal Waiver Form**

The Board of Zoning Appeal 831 Mass Avenue Cambridge. MA 02139

Cambriage, MA 02139	
RE: Case # 87A -014892	-2017.
Address: 1791 Mass Ave	1172 Fost Jenace
Owner:	
I	, Owner,,
(Print Owner Name)	(Print Petitioner Name)
Petitioner or Sean Hope	, Petitioner's and/or Owner's
(Print Agent/Represent	
Agent or Representative, hereby waive	es the Petitioner's and/or Owner's right to a
Decision by the Board of Zoning Appea	
	ne time period as required by Section 9 or Section
The second secon	vealth of Massachusetts, Massachusetts General
	09 of the federal Middle Class Tax Relief and Job
	U.S.C. §1455(a), or any other relevant state or
federal regulation or law, as applicable	2, until, 20
Date: 11/6/17	Dister
	Signature
	C - 11
	Dean D. Henre
	Print Name
	□ Owner
	□ Petitioner
	Propositioner's and for Owner's Agent or

Representative

## **40B COMPREHENSIVE PERMIT APPLICATION**

#### FROST TERRACE

## 1781-1791 MASSACHUSETTS AVENUE, CAMBRIDGE 02139

Submitted to: The Board of Zoning Appeal, City of Cambridge

By: CC HRE 1791 Mass Ave Tenant LLC

Date: October 30, 2017

#### **TABLE OF CONTENTS**

- 1) Cover Letter and Narrative
- 2) Comprehensive Permit Application Form
- **3)** Certifications
- 4) Requested Waivers from Local Requirements and Regulations
- 5) Parking and Traffic Assessment (by Vanasse & Associates, Inc.)
- 6) Civil Engineer's Narrative
- 7) Plans
- 8) Materials and Perspectives
- **9)** Photographs
- 10) Locus Map and Assessor Plat
- 11) Evidence of Site Control

# COMPREHENSIVE PERMIT APPLICATION

# FROST TERRACE 1781-1791 MASSACHUSETTS AVENUE, CAMBRIDGE 02139 (FORMERLY 1791 MASSACHUSETTS AVENUE, 1 AND 2 FROST TERRACE)

SECTION 1
COVER LETTER AND NARRATIVE

CC HRE 1791 MASS AVE LLC c/o Capstone Communities LLC 1155 Walnut Street #31 Newton Highlands, MA 02461

October 30, 2017

Board of Zoning Appeal City of Cambridge 831 Massachusetts Avenue Cambridge, MA 02139

Re: Comprehensive Permit Application for Frost Terrace 1781-1791 Massachusetts Avenue, Cambridge, Massachusetts

Dear Board of Zoning Appeal Members:

CC HRE 1791 Mass Ave Tenant LLC ("Applicant"), an affiliate of Capstone Communities LLC (www.capstonecommunities.com) ("Capstone") and Hope Real Estate Enterprises LLC ("Hope"), intend to construct an affordable housing community on three contiguous lots at 1791 Mass Avenue, 1 Frost Terrace and 2 Frost Terrace in Cambridge's Porter Square neighborhood (the "Site"). The resulting residential community, called Frost Terrace, will consist of 40 rental apartment homes with a variety of unit sizes –13 one-bedroom, 14 two-bedroom, and 13 three-bedroom apartments – that will be affordable to individuals and families earning a range of incomes – from 30% to 60% of the area median income (the "Project"). Capstone is a Newton-based developer of mixed income, affordable, and historic apartment communities, and Hope is a Cambridge-based real estate development company with significant zoning consultation and permitting expertise. Capstone and Hope recently opened Port Landing, a newly constructed 100% affordable housing community in the Port/Kendall Square neighborhood of Cambridge.

Capstone and Hope have created separate entities that own/will own the Site/Project and that will develop Frost Terrace. CC HRE 1791 Mass Ave LLC, whose managing members are HRE 1791 Mass Ave LLC (50%, Sean D. Hope sole member) and Capstone 1791 Mass Ave LLC (50%, Jason Korb sole member), purchased the 1791 Mass Ave land and building using loan proceeds from the City of Cambridge Affordable Housing Trust in May 2016. In November 2017, CC HRE 1791 Mass Ave LLC will also be purchasing the land at 1 and 2 Frost Terrace using loan proceeds from the City of Cambridge Affordable Housing Trust.

CC HRE 1791 Mass Ave LLC will enter into a long-term ground lease for the 1791 Massachusetts Avenue land and building and the 1 and 2 Frost Terrace land to CC HRE 1791 Mass Ave Tenant LLC. As the lessee under the ground lease, CC HRE 1791 Mass Ave Tenant LLC will pursue the financing, construction, and operation of the Project and is the Comprehensive Permit Applicant. CC HRE 1791 Mass Ave Tenant LLC is a Limited Dividend Organization under M.G.L. c.40B, §§ 20 through 23. Pursuant to 760 CMR 56, CC HRE 1791 Mass Ave Tenant LLC is applying to the Department of Housing and Community Development, as the Subsidizing Agency, for Project Eligibility under the following subsidy programs: Affordable Housing Trust Fund, DHCD Housing Stabilization Fund (HSF), HUD HOME Program (Rental Production), and the Federal Low Income

<sup>&</sup>lt;sup>1</sup> The new address for the combined Site will be 1781-1791 Massachusetts Avenue, Cambridge, MA 02140.

Housing Tax Credit Program (LIHTC). An affordable housing restriction will be recorded against the land and buildings with a term not less than 30 years<sup>2</sup> and Frost Terrace will comply with the Affirmative Fair Housing Marketing and Resident Selection Plan as required by 760 CMR 56.

#### **Development Proposal**

#### **Existing Site Conditions**

Fronting onto Massachusetts Avenue, the Site is comprised of three contiguous lots at 1791 Massachusetts Avenue, 1 Frost Terrace and 2 Frost Terrace for a total buildable site of approximately 22,000sf. The three parcels historically have shared a right of way along the north property line called Frost Terrace, which provides vehicular, pedestrian and other (utilities, etc.) rights for the three parcels.

The 1791 Massachusetts Avenue parcel is improved with a three-story Second Empire house (William Frost House) built in the late 19<sup>th</sup> century as a single-family residence and currently surrounded by asphalt paving. The house was most recently used as a dentist office by Dr. Wallace Gardner, where he also lived until his death in 2010. Dr. Gardner bequeathed the house to Harvard University, which subsequently sold it to a third party private owner, which later transferred the property to CC HRE 1791 Mass Ave LLC in May 2016. Since 2010, the 1791 Mass Ave house and lot have remained vacant. A tall mature horse chestnut tree sits at the parcel's southeast corner.

The two rear parcels at 1 and 2 Frost Terrace are landlocked and only accessible by Frost Terrace. Each parcel contains an historically preserved single-family Colonial cottage and is owner occupied. The homes were constructed in 1895 for Ms. Helen Frost as rental properties (Ms. Frost lived at 1791 Mass Ave at the time). Each parcel contains grass and landscaped front and rear yards and numerous mature trees. CC HRE 1791 Mass Ave LLC has entered into a Purchase and Sale Agreement with each owner and intends to purchase each property.



1791 Massachusetts Avenue

1 (left) and 2 Frost Terrace

#### **Proposal Summary**

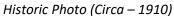
Frost Terrace will include 100% affordable rental housing at 1791 Mass Ave and 1 and 2 Frost Terrace. A total of 40 rental apartments will be constructed. Approximately 68% (27 apartments) will be two and three bedrooms for families, 12 of which will be duplexes (four in each of the three existing houses). Specifically, the proposal includes 13 one-bedroom apartments, 14 two-bedroom apartments, and 13 three-bedroom

<sup>&</sup>lt;sup>2</sup> The development team is proposing that Frost Terrace will be affordable in perpetuity.

apartments. Units average in size from 629 sf (one-bedroom apartments) to 907 sf (two-bedroom apartments) to 1,123 sf (three-bedroom apartments). The high proportion of two- and three-bedroom units will house families.

The rear houses at 1 Frost Terrace and 2 Frost Terrace will be retained and shed dormers will be added to each building at the roof level below the peak. To the interior courtyard between the houses and to the east, a three-story addition will be constructed so that a total of four duplex apartments will be located in each house. Non-contributing additions to the 1791 Mass Ave house will be removed and the building will be relocated toward Massachusetts Avenue and Lesley University's Lunder Arts Center. This move will allow for a larger attached building to be constructed behind the 1791 Mass Ave house. The 1791 Mass Ave building exterior will be renovated, and its exterior detailing recreated. Moving the house closer to Massachusetts Avenue will restore its visual relationship to the historic church structure now owned by Lesley University.







**Current Condition** 



**Proposed Condition** 

A new 4-5 story addition (45'-55' depending on portion, with the higher portion towards the Lunder Center) will be attached to the rear of the existing 1791 Mass Ave house. This addition will contain 27 apartments and will be served by an elevator.

Three accessible surface parking spaces are being proposed on the Project Site. The lower level of the new addition will include enclosed bicycle storage and a children's play and homework area. The play and homework area will include fun and educational games and toys. Frost Terrace's operating budget includes a part-time resident services coordinator who will plan events for families and others in the building and will assist with creating a community tutoring and mentorship program if it is desired by the residents.

Sustainable design strategies include installation of solar panels, storm water management with permeable paving, preserving the Site's mature trees, and installing energy efficient equipment and insulation. The Project is targeting LEED Certification.

Materials have been selected to match the original materials on the houses. The new structures are contemporary while respecting the historic houses and the adjacent buildings.

#### Neighborhood

Situated on the southern edge (less than 0.2 miles from the center) of Porter Square, Frost Terrace will complement an already vibrant mixed-use area of institutional, residential, restaurant and retail uses. Several residential neighborhoods abut Frost Terrace, including the Avon Hill Neighborhood Conservation District west of Porter Square and north of Linnaean Street. The Lower Common neighborhood extends to the west of Massachusetts Avenue and south of Linnaean Street. To the northeast are residential and retail uses along Somerville Avenue, the city boundary with Somerville. To the southeast is the Agassiz neighborhood, which extends south to Kirkland Street to the east of Massachusetts Avenue. Directly to the Site's south, and also fronting on Massachusetts Avenue, is a four-story building that is part of the Newport Road Condominium. This building is approximately 45' in height and contains 42 condominium units.

#### Area Amenities

This Site is very well-served by public transit. The Porter Square MBTA Redline and Commuter Rail stations are less than 0.2 miles from the Site. In addition, three MBTA bus routes are less than 550 feet from the Site, the nearest Hubway station is less than 170 feet from the Site, and the nearest Zipcar space is less than 200 feet from the Site. These various rapid transit options provide access to jobs, services, and amenities throughout Cambridge, Boston, and the suburbs. Additionally, the Site is located within walking distance to the Porter Square Shopping Center, which provides several key family-friendly amenities including a grocery store, pharmacy, hardware store and various other community-serving businesses. In the context of Cambridge's extreme shortage of affordable family housing, Frost Terrace will provide 40 households with access to a desirable, transit oriented, and thriving neighborhood. According to Walkscore.com, the Site's Walk Score is 90, which is considered a Walker's Paradise.

The Site is also within walking distance to a number of public elementary schools and daycare centers including the Maria L Baldwin School (0.2 miles or 8-minute walk), Graham and Parks School (0.2 miles or 8-minute walk) and Maud Morgan Arts (0.3 miles or 7 minutes). Below is a partial list of amenities within 0.5 miles of the Site.

Restaurants		Groceries		Shopping		Shopping (continued)	ì
Half-Shell	0.02 miles	Star Market	0.3 miles	Susanna	0.01 miles	Zoots Dry Cleaning	0.3 miles
Upper Crust Pizzeria	0.02 miles	Montrose Spa	0.3 miles	Clothware	0.02 miles	Emack & Bolio's	0.3 miles
Pho House	0.03 miles	Thistle & Shamrock	0.4 miles	Sudo Shoes	0.03 miles	Healthworks	0.3 miles
The Abbey	0.03 miles	Star Market	0.4 miles	Nomad	0.06 miles	Barefoot Books	0.4 miles
Super Fusion	0.03 miles			Rite Aid	0.06 miles		
Cambridge Country Store	0.03 miles	Parks		The WoWLET BOUTIQUE	0.07 miles		
Simon's Coffee Shop	0.07 miles	Sacramento Field	0.2 miles	Irish Imports	0.08 miles		
Baraka Café	0.1 miles	Alden Play Area	0.2 miles	Bentley Publishers	0.08 miles		
Poke City	0.1 miles	Cocoran Playground	0.4 miles	Utso Tabetan Boutique	0.2 miles		
Tampopo	0.1 miles	Corcoran Field	0.4 miles	Barnes & Noble	0.2 miles		
Changsho	0.1 miles	Rindge Field	0.5 miles	Bank of America	0.2 miles		
Sapporo Ramen	0.1 miles	Farlow Herbarium	0.5 miles	cvs	0.2 miles		
Bourbon Coffee	0.1 miles	Sacrament Field	0.5 miles	Porter Square Books	0.3 miles		
Bruegger's Bagels	0.2 miles	Arsenal Square	0.5 miles	Cumberland Farms	0.3 miles		
Café Rustica	0.2 miles	Law School Yard	0.5 miles	Books By Design	0.3 miles		
Oxford Spa	0.2 miles	Bergin Playground	0.5 miles	Nebia	0.3 miles		
Starbucks	0.2 miles	11		Cambridge Offset Printing	0.3 miles		
Dunkin' Donuts	0.3 miles	Schools		Tags Hardware	0.3 miles		
Panera Bread	0.3 miles	Maria L. Baldwin School	0.2 miles	US Alliance Federal Credit Union	0.3 miles		
Starbucks	0.3 miles	Graham and Parks School	0.3 miles	Cambridge Naturals	0.3 miles		
Café Zing	0.3 miles	John F. Kennedy School	0.3 miles	Michaels	0.3 miles		
Forge Baking Company	0.5 miles	Currier House	0.4 miles	Café Zing	0.3 miles		55

#### **Building Program and Site Design**

The design for 1791 and 1781 Massachusetts Avenue balances a complex set of contextual priorities for the Site which have arisen from analysis, civic meetings, and neighborhood working groups. The design goals are:

- Design and construct a noble, admirable, beautiful, and high quality affordable apartment community—a great place for families to live. 40 apartments, the majority of which are two- and three-bedrooms.
- Be a good urban neighbor, find appropriate density and develop a strong sense of place along Massachusetts Avenue. Respond to height, setback, density and materiality of surrounding buildings.
- Promote the creative reuse and high-quality stewardship of historic resources. Remind us of the past, while connecting to the present and future of Cambridge and Porter Square.
- Use valuable open and green space to create places for people, connections to nature, and light-air buffers. Leverage the urban, transit friendly Site to create places that favor people over vehicles.

The design takes shape as an urban and architectural composition. The composition has four anchoring elements: The William Frost House, a five-story masonry volume, the two rear Frost Terrace houses, and the landscape. A four-story clapboard volume knits together these elements. These elements are positioned to respond to the highly varied site context along each property line. The materials palette further unifies the urban and architectural composition. Inspired by the existing houses and surroundings, the materials used on the Project are warm and residential-scaled.

The first planning move is to relocate the original body of the William Frost House at 1791 Massachusetts Avenue to the northwest and into alignment with the landmarked former North Prospect Church building, now Lesley University's Lunder Arts Center's library, and to rehabilitate most of the original body of the house. Materials will be replaced, in kind, using historic photographs and the remaining architectural details to guide the design. Below is an example of a similar precedent, a Capstone property in Mid-Cambridge. The results are two-fold; through its connection with the church it communicates the residential history of Massachusetts Avenue, and it frees up a significant portion of the Site for the new apartment homes. The residential use of the William Frost House is restored by serving as apartment homes for families.



Similar Precedent - Before



Similar Precedent – After

To the north, a five-story rectangular volume is located along the lot line shared with Lesley University, a building of similar height. This simple volume, clad in a limestone colored masonry, is set back from the Avenue, creating a quiet backdrop to the existing house and the former church building. Deep set windows break down the scale, similar to the treatment of other historic masonry buildings in the area.

At the rear, where the Site abuts a neighborhood of single-family and multi-family homes, the Project retains two additional turn-of-the-century houses while removing more recent additions to free up green space at each corner. The materials of these houses will be retained where possible, and will be replaced inkind where not. The houses will be enhanced with shed dormers and a full height addition to the rear to create family units.

A ribbon-like clapboard element knits together the above elements and most directly responds to the landscape. Its design mirrors the undulating facade of the adjacent Newport Road Condominiums in height, setback and spirit. The success of the proposed elevation as well as the existing elevation of the Newport Road Condominium building is the result of sense of unity and horizontality working together to visually enlarge the landscape. Simplified detailing, such as that shown in the below precedents, will be used to reinforce the horizontal and ensure that the new clapboard element allows the William Frost house to read clearly.



All of the apartments in the new 4-5 story addition will be designed in accordance with the Massachusetts Architectural Access Board 521 CMR 5.00 Group 2B standards, which state that "...at the time of initial construction, full accessibility without need for further modification." In addition, 3 apartments in the new 4-5 story addition will be Group 1 units for individuals with mobility difficulties and 1 apartment will be also be a Group 1 unit for individuals with sensory difficulties.

#### Sustainability

The design for 1791 Massachusetts Avenue will model sensible sustainable design that aligns with affordable housing: lowering utility costs, conserving resources, creating healthy environments, and minimizing waste. In addition to meeting certification requirements, the team will utilize LEED standards to measure and verify building performance. In particular, integration with a commissioning agent early on will be leveraged to ensure efficient systems and a well-built envelope. Low flow fixtures will reduce the amount of water used by the building. Roof space will be used for power generation through photovoltaics. Most of the open space is landscaped, creating a verdant and vibrant environment. This leverages open space for people to enjoy, in a smart-growth neighborhood served by public transit. Specifications for a simple, durable materials palette will emphasize the choice of healthier building materials. These measures will act as quality-of-life improvements for the residents and will be integrated with the management of the property.

#### Affordable Housing

Due to its unit mix and income set asides, Frost Terrace's 40 apartment homes will attract a variety of households. 36 units will be set aside for households that earn at or below 60% of AMI, currently a household income ranging from \$43,440 – 67,020, depending on household size. Four units will be set aside for households that earn at or below 30% of AMI, currently a household income ranging from \$21,720 – \$33,510, depending on household size. Net of utilities and depending on the apartment income restriction, monthly one-bedroom rents are estimated to be \$521 – \$1,103, monthly two-bedroom rents are estimated to be \$619 – \$1,317, and monthly three-bedroom rents are estimated to be \$711 – \$1,517. These rents are approximately 25% of the neighborhood's market rate rents, which are unaffordable to households in this income range.

The proposed income mix provides housing that is affordable to families and individuals earning a range of incomes. The immediate market area shows strong demand for this unit mix as effective vacancy rates are 0%. The demand for affordable units is even more significant than that for market rate apartments. At recently completed Port Landing, 1,386 applicants applied for its 20 apartments prior to the lottery. There are currently over 600 families and individuals on Port Landing's waitlist and numerous additional applications are received weekly.

To the extent permitted by Department of Housing and Community Development, 70% of the apartments will give preference to current Cambridge residents, municipal and school department employees, and employees of local businesses.

#### <u>Transportation and Parking</u>

The site plan proposes three on-site accessible parking spaces that will be dedicated to residents and guests with disability plates or placards. No additional on-site parking is being proposed.

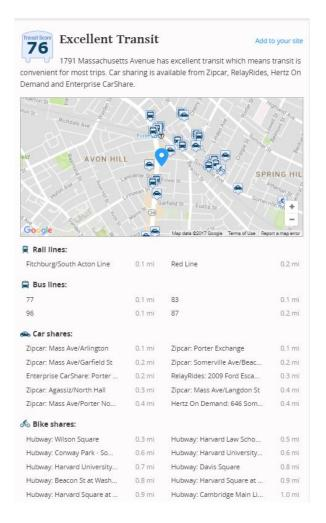
We believe that the Project benefits from this in in the following ways:

- Increased affordable housing units: The creation of at-grade parking would reduce the number of apartments created by encroaching on areas currently slated for units;
- Site Design: Adding underground parking would detract from the urban design goals by adding
  parking access on the most visible part of the Site facing Massachusetts Avenue; in addition, the
  addition of parking would greatly reduce the ability to retain mature trees and add green
  landscaping;
- Low Utilization: Affordable rental developments typically see low parking utilization. At the recently
  completed Port Landing, there are 16 parking spaces for 20 units, and fewer than 11 of those
  spaces are used. At Frost Terrace, the proximity to transit, combined with the planned transit
  benefits, will allow residents access to numerous transportation options beyond traditional car
  ownership;
- Financial impact: Below-grade parking spaces range in cost from \$100,000 to \$150,000 per unit to create. This Project relies on public subsidy funds. The addition of this parking cost may create a Project that is financially infeasible or does not optimize these public funds for the creation of housing.

The Site is a short walk from numerous forms of transit options including the Porter Square Station less than 0.2 miles from the Project that includes the MBTA subway Red Line, Commuter Rail Fitchburg/South Action Line, four Bus Lines (Bus Route #77, 96, 83 and 87) and several car sharing locations. The vehicle ownership

data from Port Landing and other affordable rental buildings in Cambridge suggests approximately half of the households, 20, will have cars. Those residents with or without cars will benefit from Transportation Demand Management (TDM) that will include subsidizing MBTA passes, Hubway memberships, or ride sharing memberships, as further detailed in the attached Parking and Traffic Assessment by Vanasse & Associates, Inc. (VAI) in **Section 5**. In addition, the Project will include the installation of on-site bicycle parking, the installation of screens at a centralized location that will provide live information on transit services, the matching of residents who desire to carpool with other residents, and the providing at move-in information to all residents on all public transportation options within a short distance of the Site.

Below is a map from Walkscore.com highlighting the Site's adjacent transit options:



Additionally, VAI determined the Project's projected parking demand and quantified the availability of onstreet parking within 1/4 of a mile from the Site during peak parking demand hours. In summary, at the time of its study on October 17 and 18, 2017, VAI determined that the peak hour demand was at 7:30pm at which time a total of 139 on-street parking spaces were available within a quarter mile of the Site. This included 62 on-street parking spaces east of Massachusetts Avenue. VAI concludes its report by stating: "a detailed parking survey was completed in the area of the development and based upon this data it can be concluded that there is more than sufficient availability of on-street parking to accommodate the Project."

The development team's parking strategy is also consistent with 11 market-rate multi-family buildings within four blocks of Frost Terrace, totaling over 320 units, that have little or no parking (see below aerial).



Frost Terrace's proximity to several alternative transit options and community serving amenities (schools, pharmacy, grocery store) within walking distance will produce a thriving walkable residential community. Frost Terrace is consistent with smart growth principles and the Cambridge City Council's goal to reduce reliance on vehicle usage while promoting alternative forms of transportation.

#### Evidence of Need for Affordable Housing:

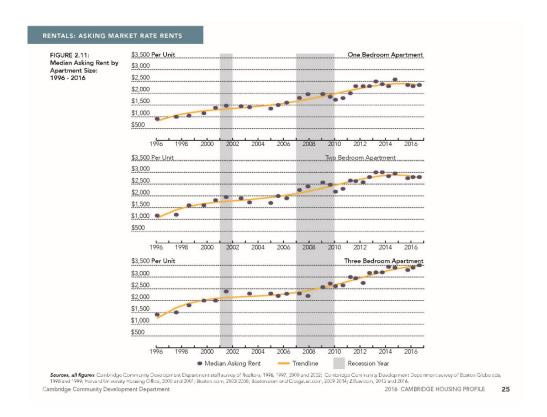
The City of Cambridge historically was the home of immigrants and low and middle-income earners that were vital to Cambridge's glassworks and furniture factories from the 1920's through the 1970's. However, since rent control ended in 1994, Cambridge has experienced an exponential increase in land value, resulting in a disproportionate impact on the availability of affordable housing options for low and middle-income individuals and families.

While the City has dedicated significant financial and other resources to creating and preserving affordable housing, according to the 2016 Cambridge Housing Profile, from 1997 to 2016 Cambridge has experienced a decrease in affordable units as a percentage of total housing units in the City (from 15.4% to 14.7%). The following figure illustrates the dramatic increase in median asking rents in the City from 1996 to 2016. In summary, one-bedroom rents have grown more than 260% and two and three-bedroom rents have increased more than 230%. These increases are four to five times total inflation (53%) for the same 20-year period.

<sup>&</sup>lt;sup>3</sup> Cambridge Housing Profile. City of Cambridge, Massachusetts. Community Development Department. 2016, 30.

<sup>&</sup>lt;sup>4</sup> Ibid., 25.

<sup>&</sup>lt;sup>5</sup> U.S. Bureau of Labor Statistics, "CPI Inflation Calculator." https://data.bls.gov/cgi-bin/cpicalc.pl (accessed October 24, 2017)



The dramatic increase in median rents over the past 20 years has adversely and disproportionately impacted Cambridge's lower income households. HUD defines "cost burdened" households as those who pay more than 30% of their income for housing. According to the U.S. Census Bureau, 46.2% of renters in Cambridge are paying 30% or more of their household income on rent and are therefore considered cost burdened.

Lower and middle income families in Cambridge find it exceptionally difficult to secure family friendly housing throughout the City, but especially near the Site. In 2016, the median price for a 1-3 family home in the Aggassiz neighborhood was \$1,756,500 (the highest in the City), the median condominium price was \$678,000 (the second highest in the City), and the median monthly rent was \$4,710 (the highest in the City). The City's housing stock is also older and many units contain lead based paint hazards, which further constrain families from locating safe, quality housing for their children. In fact, 79.2% of Cambridge's housing inventory was constructed prior to 1980. Upon completion, all of Frost Terrace's apartments will be new or have full letters of lead based paint compliance.

Frost Terrace's apartments will also be available for a significant number of City employees. Based on a review of the City's 2017/2018 salary data (excluding Cambridge Public School salaries), 1,608 employees may qualify for Frost Terrace's apartments.<sup>9</sup> <sup>10</sup> These employees include, but are not limited to, 80

<sup>&</sup>lt;sup>6</sup> U.S. Department of Housing and Urban Development, "Affordable Housing." https://www.hud.gov/program\_offices/comm\_planning/affordablehousing/ (accessed October 24, 2017)

<sup>&</sup>lt;sup>7</sup> U.S. Census Bureau, 2011-2015 American Community Survey 5-Year Estimates

<sup>&</sup>lt;sup>8</sup> 2016 Cambridge Housing Profile. City of Cambridge CDD, 19.

<sup>&</sup>lt;sup>9</sup> Cambridge Open Data. "Budget – Salaries," <a href="https://data.cambridgema.gov/Budget-Finance/Budget-Salaries/ixg8-tyau/data">https://data.cambridgema.gov/Budget-Finance/Budget-Salaries/ixg8-tyau/data</a> (accessed October 26, 2017)

<sup>&</sup>lt;sup>10</sup> Full time employees are assumed to be those that earn at or above \$31,741, calculated based on the City's living wage of \$15.26 per hour and a 40-hour work week. These employees may qualify for Frost Terrace's apartments subject to other household income and household size.

employees of the police department and 396 employees of the Fire Department. With regard to Cambridge public school teachers, there are 23 out of 70 teacher pay grades that may qualify for Frost Terrace's apartments.<sup>11</sup>

Based on an informal October 2017 survey of larger apartment communities in the immediate market area, two-bedroom apartment rents range between \$3,200 and \$3,665. <sup>12</sup> In order to afford these rents and not be cost burdened, a household would need to earn at least \$110,000 – \$125,000 annually. 48% of Cambridge's families and almost 60% of Cambridge households make less than \$100,000, making these units unaffordable to a majority of current Cambridge residents.

Once completed, the Frost Terrace residential community will provide urgently needed affordable housing in an area where a significant number of families and individuals are unable to afford quality housing. Additionally, the high number of three-bedroom apartments (33%) will specifically be occupied by families.

#### **Financing**

If Frost Terrace's Site eligibility application and zoning application are approved, the development team anticipates applying for a complex array of local, state and federal subsidies as well as private investments. The development team will apply to the Massachusetts Department of Housing and Community Development for an allocation of low income housing tax credits as well as additional subsidies.

The City of Cambridge Affordable Housing Trust has committed \$7.18 million in loans to finance the Site acquisitions and certain predevelopment expenses. If Frost Terrace receives its permitting, the development team anticipates applying for additional City funding and for eight Cambridge Housing Authority Section 8 Project Based Vouchers.

#### **Permitting and Community Process**

The development team is proposing to obtain all of Frost Terrace's local approvals through an MGL Chapter 40B comprehensive permit from the Cambridge Board of Zoning Appeals (BZA). Since the City of Cambridge has met its obligations under MGL Chapter 40B, the development team is hereby requesting that the BZA accept this Comprehensive Permit application. Pursuant to 760 CMR 56.05(7), please refer to **Section 4** for a detailed list of requested Waivers from Local Requirements and Regulations.

Over the past six months, the development team has engaged the community through both direct abutter charrettes/working sessions and neighborhood meetings. The development team has maintained a website, <a href="https://www.1791massave.com">www.1791massave.com</a>, that provides updated and detailed information on the proposal. The website includes copies of plans, FAQs, news and events, information on the development team, and contact information for the community to provide feedback and ask questions.

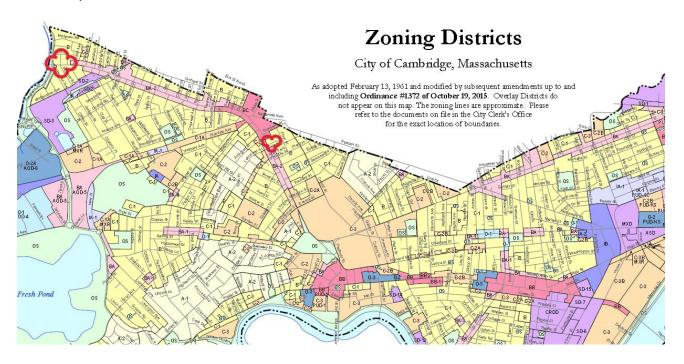
The development team has presented at five community meetings open to the entire community and five design charrettes with direct abutters. The current proposal incorporates a number of design suggestions and feedback received at the community meetings, including but not limited to: (1) retaining mature trees on the Site, (2) locating the new building and 1791 Mass Ave house to the north with setbacks from the

<sup>&</sup>lt;sup>11</sup> Agreement between the Cambridge School Committee and the Cambridge Education Association Units A and B, Effective September 1, 2017 through August 31, 2020. "Appendix A: Salary Schedules September 1, 2017 – August 31, 2020," 57.

<sup>&</sup>lt;sup>12</sup> Forest Court - 16 Forest St. and CHR Cambridge Apartments – 1 Langdon St. (3 bed rents are not posted)

Newport Road Condominiums to preserve light and air to those residences, (3) rehabilitating the existing houses at 1 and 2 Frost Terrace, (4) positioning the five story component to the north of the Site away from the Newport Road Condominiums, and (5) retaining and rehabilitating the existing 1791 Mass Ave house and realigning it with the historic North Prospect Congregational Church, now Lesley University's Lunder Arts Center, to reflect the historic context.

Both the Newport Road Condominiums to the immediate south and the Site have a zoning designation of Residence B. These are the only three Residence B parcels on Massachusetts Avenue in all of Cambridge, except for a small stretch of residential and commercial properties on the Arlington/Cambridge border (see annotated zoning map below). At the Site's location, surrounded by 4-6 story buildings, many with zero lot lines, the Residence B zoning is inconsistent with heights, density and range of commercial, retail, and multifamily uses.



The area along Massachusetts Avenue adjacent to the Site is mixed use and is characterized by mostly four, five and six story brick apartment buildings. In 2011, to construct its Lunder Arts Center, Lesley University successfully petitioned the Cambridge City Council to rezone the two parcels adjacent to the Site's northerly lot line at 1797-1803 Massachusetts Avenue from the low-density Residence B to a high density, mixed-use Business C. The Lunder Arts Center included the construction of a new modern building the corner of Roseland Street and Massachusetts Avenue. The Lunder Arts Center also relocated to the south and rehabilitated the North Prospect Church into a library. The new building and the Church range in height from 45-55', not including rooftop mechanicals or church steeple.

The recent adjacent Business C zoning district to the north of the Site allows for five stories of height consistent with adjacent buildings fronting onto Massachusetts Avenue in Porter Square and other city squares throughout Cambridge. The Agassiz and Avon Hill neighborhoods on streets behind Massachusetts Avenue to the southeast are predominately comprised of lower scale residential buildings, which is reflected in the Residence B zoning. Despite the restrictive residential zoning and lower scale density, both neighborhoods have existing large multifamily developments (both rental and condominium, including the Newport Road Condominiums), which are woven into the neighborhood's fabric. The Frost Terrace proposal

is consistent with the density in this area in that it concentrates its density toward Massachusetts Avenue and Lesley University and it materially retains the lower scale, existing 1 and 2 Frost Terrace houses.

#### **Development Team**

The following development team has been formed to include industry experts ensuring a seamless and successful completion:

#### • Developers:

o Capstone Communities LLC (www.capstonecommunities.com), is a Newton, Massachusetts based real estate development firm experienced in structuring complex financing involving multiple federal and state subsidies. Jason Korb is the principal of Capstone Communities LLC, where he has developed market rate, mixed income, and 100% affordable housing. Since founding Capstone in October 2010, Jason has successfully completed a total of \$36,000,000 of development transactions in Cambridge, Somerville, Arlington, Newton and Brockton Massachusetts. These include converting Brockton's first brick shoe factory into 25 mixed-income apartments, co-developing 20 100% affordable family apartments on a vacant lot in Cambridge's Port neighborhood. Capstone is also join venturing on the rehabilitation and reuse of the historic Hilton's Tent City building in Boston's North Station.

Prior to forming Capstone, Jason was the Vice President of Acquisitions at Beacon Communities LLC, a developer, owner, and manager of over 9,000 apartment homes in the Northeast. At Beacon, Jason was responsible for sourcing new acquisitions and overseeing mixed income, affordable and market rate development and financing opportunities. In his seven years at Beacon, Jason was responsible for developing over 600 apartment homes totaling over \$100M. Prior to joining Beacon in 2004, Jason was a Housing Project Manager at the Fenway Community Development Corporation in Boston. Jason is a former Director of Caritas Communities and a former Vice-Chair of Preservation Massachusetts. Jason received an MS from the Massachusetts Institute of Technology's Center for Real Estate and a BA from the University of Michigan, Ann Arbor. Jason's MIT thesis, The Low Income Housing Tax Credit: HERA, ARRA, and Beyond has been cited by Harvard University's Joint Center for Housing Studies and the US Senate Budget Committee.

- O Hope Real Estate Enterprises LLC, is led by Cambridge based attorney and Real Estate Developer Sean D. Hope who specializes in Zoning and municipal permitting/consulting. Sean was co-developer with Jason Korb of Port Landing a 100% affordable housing development located in The Port/Kendall Square that opened at the end of 2016 providing 20 units of family friendly housing to the Port neighborhood where Sean's family first moved to from the island of Barbados. Sean has also represented developers and property owner on numerous construction projects in Cambridge including new construction, historic preservation and adaptive reuse projects. Prior to entering into private practice in 2008 Sean was an associate member of the Cambridge Board of Zoning Appeal voting on several keys applications including Print Shop Condominiums, an affordable home ownership project developed by CASCAP in 2007. Sean also serves as in-house counsel for Pentecostal Tabernacle in Cambridge and is former member of the Cambridge Historic Society.
- **General Contractor**: *Keith Construction Inc.* (<u>www.keithconstruction.net</u>): Established in 1993, Keith Construction is a full-service construction company experienced with a variety of building types and construction methods. The president is John Keith, whose project experience includes several new

construction and rehabilitation residential projects across New England and is a Who's Who in the affordable housing industry. Keith's client list includes Beacon Communities, Boston Land Company, Caleb Foundation, P.O.A.H., Rosenthal Group, Weston Associates, The Winn Companies, Schochet Associates, The Wishcamper Companies, Rees-Larkin Development, and many others. Keith Construction successfully completed Port Landing in 2016.

• Architect: Bruner/Cott & Associates (Bruner/Cott) (www.brunercott.com): Bruner/Cott is a mid-sized, full service architecture and planning firm, located in the Central Square area of Cambridge, Massachusetts. Founded 45 years ago, Bruner/Cott is dedicated to enhancing the quality of life, economic vigor, and sense of community through thoughtful, sustainable design. As pioneers in transformative reuse, Bruner/Cott strives to recognize the character and value of an existing structure and understand that sustainable design extends beyond the boundaries of a single building. Whether new construction, transformative reuse, historic preservation, or a large-scale planning project, Bruner/Cott makes buildings that communicate with their surroundings, transforming place by creating architecture of enduring value.

Bruner/Cott is committed to its mission of achieving design excellence through collaboration, creativity, and critical thinking, crafting thoughtful design solutions that fulfill their clients' aspirations, and enhancing the human experience while respecting the natural environment. The firm's work has been consistently recognized for design, winning awards for renovation, adaptive reuse, and new construction. In the Cambridge/Boston area, Bruner/Cott recently completed the Lunder Arts Center at Lesley University in Porter Square and The Viridian at 1282 Boylston Street.

• Legal (General and Zoning): Nixon Peabody LLP (www.nixonpeabody.com): Nixon Peabody is a full-service law firm with more than 600 lawyers nationwide and internationally. Our clients range from developers (for-profit and nonprofit), financing institutions and governmental entities to Fortune 100 companies. Nationally recognized in real estate, the firm handles highly complex development and financing transactions involving every class of assets, and has been at the forefront of financing, developing and preserving affordable housing for more than 45 years. In fact, with approximately 25 attorneys and paralegals possessing significant experience working with federal, state and local governmental agencies, NP has one of the largest affordable housing legal teams in the country.

The NP team also handles land use, zoning and permitting for a range of development projects, and is regularly brought into transactions to review site plans and perform zoning analyses. Through this work, the team has developed a comprehensive understanding of the local zoning and permitting processes and the multiple administrative steps that developers face during the course of development, which can include navigating the zoning approval process, obtaining Comprehensive Permit approvals, or establishing zoning overlay district areas and zoning map amendments.

#### Conclusion

Frost Terrace will bring high-quality housing to the Porter Square neighborhood that is affordable to a diverse array of low- and moderate-income households. With immediate proximity to rapid transit and essential community services, the Site can provide critically needed housing in an attractive, sustainable development. Blending historic preservation with modern amenities and green design, Frost Terrace will be sustainable, high-quality family housing in the heart of one of Cambridge's most vibrant neighborhoods.

We look forward to presenting this exciting Project to the Board at your earliest convenience.

Sincerely,

Jason Korb

Managing member of managing member

Sean D. Hope

Managing member of managing member

# 40B COMPREHENSIVE PERMIT APPLICATION CC HRE 1791 MASS AVE LLC, "FROST TERRACE" 1781-1791 MASSACHUSETTS AVENUE, CAMBRIDGE 02139

SECTION 2
COMPREHENSIVE PERMIT APPLICATION FORM

#### COMPREHENSIVE PERMIT APPLICATION

PETITIONER: CC HRE 1791 MASS AVE TENANT LLC

PETITIONER'S ADDRESS: C/O CAPSTONE COMMUNITIES LLC

1155 WALNUT STREET #31

NEWTON HIGHLANDS, MA 02461

NAME, ADDRESS, AND PHONE NUMBER OF CONTACT PERSON:

CAPSTONE 1791 MASS AVE LLC C/O CAPSTONE COMMUNITIES LLC

1155 WALNUT STREET #31

NEWTON HIGHLANDS, MA 02461

ATTN: JASON KORB 617.513.6320

HRE 1791 MASS AVE LLC

C/O HOPE REAL ESTATE ENTERPRISES LLC

**675 MASSACHUSETTS AVENUE** 

CAMBRIDGE, MA 02139 ATTN: SEAN D. HOPE

617.492.0220

LOCATION OF SITE: 1781-1791 MASSACHUSETTS AVENUE, CAMBRIDGE, MA 02140

(CURRENTLY 1791 MASSACHUSETTS AVENUE, 1 FROST TERRACE, 2

FROST TERRACE, CAMBRIDGE, MA 02140)

DESCRIPTION OF PRIECT: SEE **SECTION 2** (COVER LETTER AND NARRATIVE)

SPECIFY LOCAL
REGULATIONS OR
REQUIREMENTS FROM
WHICH RELIEF IS
REQUESTED:

SEE **SECTION 4** REQUESTED WAIVERS FROM LOCAL REQUIREMENTS

AND REGULATIONS

THE PETITIONER IS: A LIMITED DIVIDEND ORGANIZATION

IS THE PROPOSED PROJECT

NEW CONSTRUCTION:

THE PROPOSED PROJECT IS NEW CONSTRUCTION AND REHABILITATION

OF TWO EXISTING SINGLE-FAMILY HOMES

SITE CONTROL: CC HRE 1791 MASS AVE TENANT LLC WILL BE EXECUTING A LONG-TERM

GROUND LEASE WITH CC HRE 1791 MASS AVE LLC (AN AFFILIATE OF CC HRE 1791 MASS AVE TENANT LLC) FOR THE LAND AT 1 AND 2 FROST TERRACE AND FOR THE LAND AND BUILDINGS AT 1791 MASSACHUSETTS AVENUE. CC HRE 1791 MASS AVE LLC CURRENTLY OWNS 1791 MASSACHUSETTS AVENUE AND HAS PURCHASE AND SALE AGREEMENTS WITH THE CURRENT OWNERS

OF 1 AND 2 FROST TERRACE.

SITE ELIGIBILITY: THE PETITIONER IS SIMULTANEOUSLY APPLYING TO DHCD FOR SITE

ELIGIBILITY APPROVAL UNDER THE FOLLOWING SUBSIDIES: AFFORDABLE

HOUSING TRUST FUND, DHCD HOUSING STABILIZATION FUND (HSF), HUD HOME PROGRAM (RENTAL PRODUCTION), AND THE FEDERAL LOW INCOME HOUSING TAX CREDIT PROGRAM (LIHTC).

TOTAL NUMBER DWELLING UNITS PROPOSED: 40
TOTAL NUMBER OF AFFORDABLE RENTAL UNITS: 40
TOTAL NUMBER OF AFFORDABLE HOME OWNERSHIP UNITS: 0

RESIDENT ELIGILIBITY 36 UNITS AT OR BELOW 60% AMI, 4 UNITS AT OR BELOW 30% AMI, STANDARDS: PURSUANT TO THE LOW INCOME HOUSING TAX CREDIT PROGRAM

PLEASE SEE **SECTIONS 6 – 10** FOR A COMPLETE DESCRIPTION OF THE PROPOSED PROJECT, AND EACH OF THE FOLLOWING ITEMS:

- a. <u>Site Development Plans</u> Site development plans showing locations and outlines of proposed buildings, the proposed location and nature of the existing buildings, existing street elevations, traffic patterns and character of open areas, if any, in the neighborhood;
- b. <u>Report on Existing Site Conditions</u> a summary of conditions in the surrounding areas, showing the location and nature of existing buildings, existing street elevations, traffic patterns and character of open areas, if any, in the neighborhood.
- c. <u>Drawings</u> scaled, architectural drawings, including typical floor plans, typical elevations and sections, and identifying construction type and exterior finish. All projects of five or more units must have Site development plans signed by a registered architect;
- d. <u>Building Tabulations</u> a tabulation of proposed buildings by type, size (number of bedrooms, floor area) and ground coverage, and a summary showing the percentage of the tract to be occupied by the buildings by parking and other paved vehicular areas and by open areas; (2 copies)
- e. <u>Subdivision Plan</u> where a subdivision of land is involved, a preliminary subdivision plan; (2 copies)
- f. <u>Utilities Plan</u> a preliminary utilities plan showing the proposed location and types of sewage, drainage, and water facilities, including hydrants.
- g. Dimensional Form- provided with application; (2 copies)
- h. Photographs photographs of Site and existing buildings;
- i. <u>Assessor's Plat</u> available at City of Cambridge, Engineering Department, 147 Hampshire Street, Cambridge, MA;
- j. Ownership Certificates 2 Notarized copies, provided application.

I certify that the information contained herein is true and accurate to the best of my knowledge and belief.

CC HRE 1791 MASS AVE TENANT LLC

By: Capstone 1791 Mass Ave LLC, its managing member

By: Jason Korb, its managing member

By: HRE 1791 Mass Ave LLC, its managing member

By: Sean D. Hope, its managing member

Date: October 30, 2017

## 1781 - 1791 MASSACHUSETTS AVENUE

### **CAMBRIDGE MA 02140**

#### **OCTOBER 27, 2017**

### **COMPREHENSIVE PERMIT**

#### **DRAWING LIST**

GENERAL

G-000 COVER SHEET

**EXISTING CONDITIONS** 

**EXISTING CONDITIONS PLAN** 

CIVI

C-100 CIVIL UTILITY SITE PLAN
C-200 CIVIL OPEN SPACE PLAN

LANDSCAPE LANDSCAPE SITE PLAN

L-101

**ARCHITECTURA** 

A-101 FLOOR PLAN
A-102 FLOOR PLAN

A-103 FLOOR PLANS A-104 FLOOR PLANS

A-301 EXTERIOR ELEVATIONS - 1791 BUILDING

A-302 EXTERIOR ELEVATIONS - 1791 BUILDING
A-303 EXTERIOR ELEVATIONS - 1791 BUILDING

A-304 EXTERIOR ELEVATIONS - 1781 HOUSES

A-401 BUILDING SECTION

#### **ZONING**

	Requirea	Proposea
Building Height	35'-0"	35' , 45' , 55'
Front Setback	15'-0"	22'-0" (Bay found)
Side Setback	7'-6" (Sum of 20)	0' (Keep existing building)
Rear Setback	35'-0"	0' (Keep existing building)
FAR	0.5 (Max), 0.35 (Min)	1.82

#### **SITE & BUILDING**

Area (SF)

**Building Footprint** 

40, 253

**Building GSF** 

First Floor	10, 112
Second Floor	10, 601
Third Floor	9, 385
Fourth Floor	6, 282
Fifth Floor	3, 873
Total Built	40, 253

**Total Parcel Size** 

22,068

FAR Total Built / Parcel Size = 1.82

#### **PARKING**

Bike Parking

	Compact	Standard	Handicapped	Total
Surface Parking	0	0	3	3
Total on Site	0	0	3	3
Required	N/A	N/A	N/A	N/A

41 Long-Term, 4 Short-Term



#### **UNIT MIX**

	1BR	2BR	2BR (DUPLEX)	3BR	3BR (DUPLEX)	
First Floor	1	3	2	1	4	11
Second Floor	5	1	3	1	3	13
Third Floor	2	2		2		6
Fourth Floor	2	2		2		6
Fifth Floor	3	1				4
	13	9	5	6	7	40 UNITS
Percentage (%)	32%		35%		33%	
Average SF	629 SF	(	907 SF	1	1123 SF	

**Project Team** 

OWNER

CC HRE 1791 Mass Ave Tenant LLC

C/O Capstone Communities LLC 1155 Walnut Street #31 Newton Highlands, MA 02461 617 513 6320 C/O Hope Real Estate Enterprises LLC 675 Massachusetts Avenue Cambridge, MA 02139 617 492 0220 ARCHITECT

Bruner/Cott & Associates

99 High Street, 10th Floor

Boston, MA 02110

617 728 7777

CIVIL

BSC Group

803 Summer Street

Boston, MA 02127

617 896 4347

LANDSCAPE

45

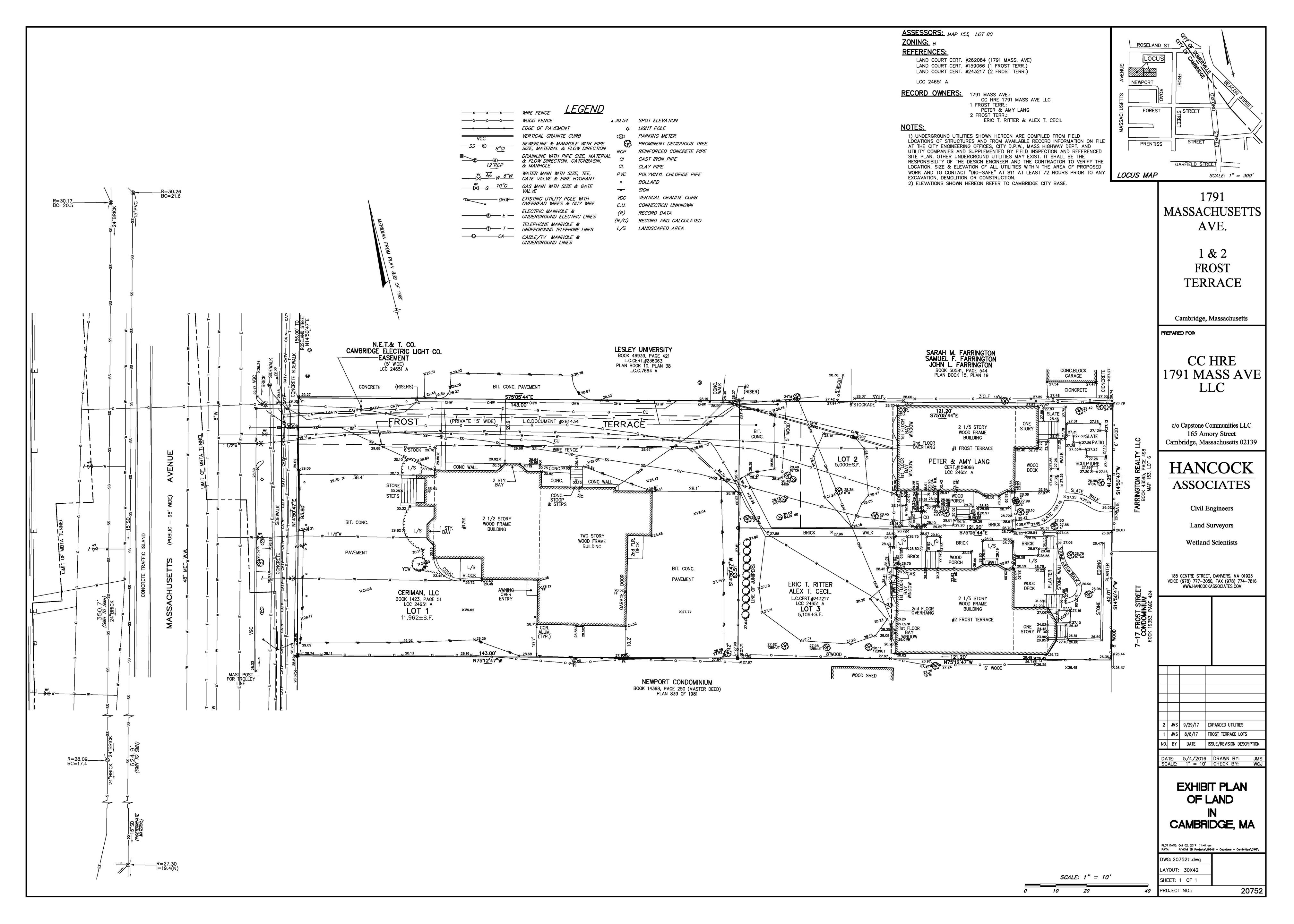
STRUCTURAL ENGINEER

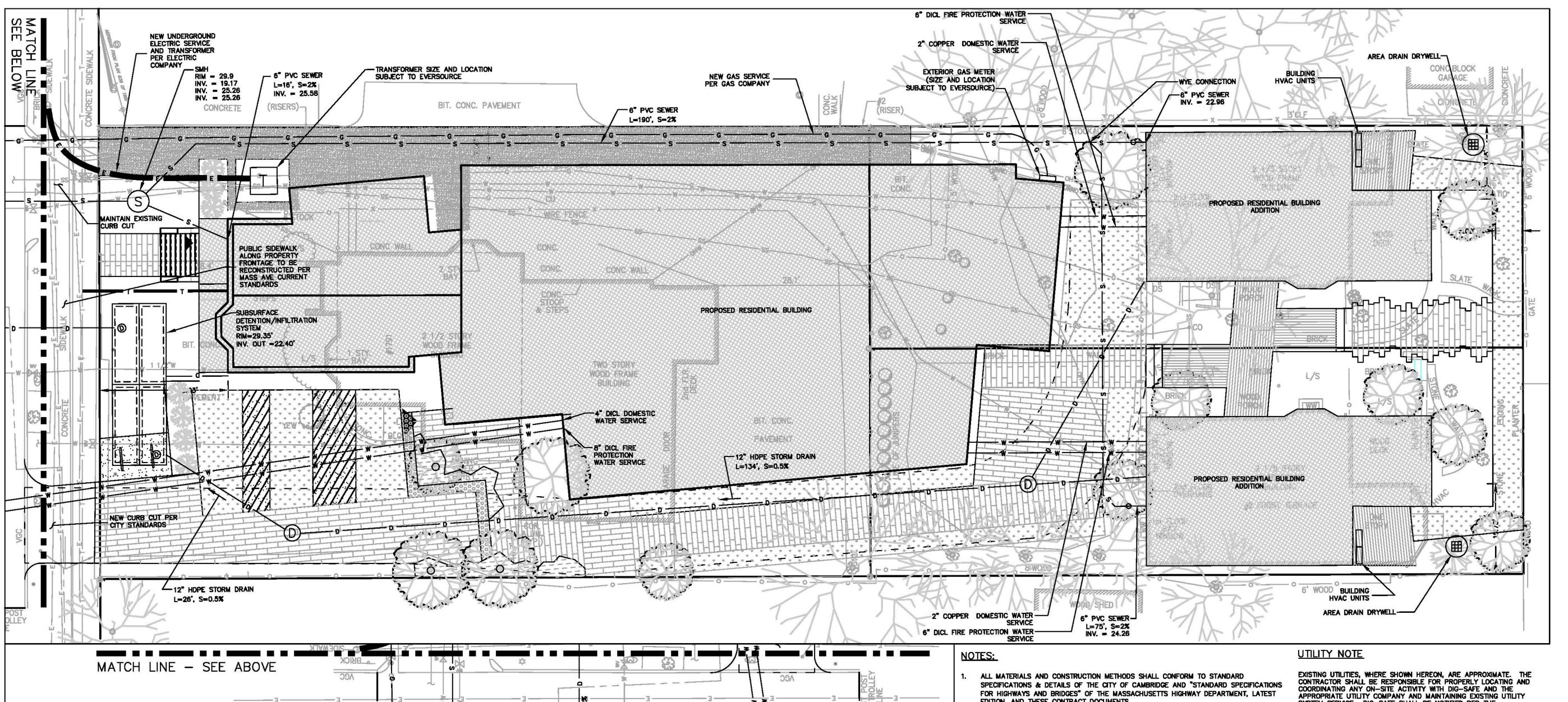
Lemon Brooke LLC

Veitas and Veitas Engineers,

Inc.

31 Oxbow Rd Concord, MA 978 222 3700 639 Granite Street Braintree, MA 02184 781 535 5814





8" DICL FIRE

WATER SERVICE

\_ 4" DICL DOMESTIC WATER SERVICE

PROTECTION

-CUT AND CAP EXISTING

WATER SERVICE

48" MET. W.W.

CONCRETE TRAFFIC ISLAND

LIMIT OF META TUNNEL

St.BEICK

(HMS OI HMS)

CUT AND CAP EXISTING-WATER SERVICE

CONNECTION TO EXISTING 24" -

- 12,bAC -

--- St.BKICK

BRICK CITY SEWER

LIMIT OF MBTA TUNIL

SADDLE CONNECTION TO EXISTING-

15" STORM DRAIN

- EDITION, AND THESE CONTRACT DOCUMENTS.
- ALL DRAINAGE, SEWER AND WATER WORK SHALL BE PERFORMED IN CONFORMANCE WITH THE LATEST CITY OF CAMBRIDGE REQUIREMENTS.
- ALL UNDERGROUND STRUCTURES AND UTILITIES ARE TO BE CAPABLE OF WITHSTANDING H20 WHEEL LOADS.
- UNLESS OTHERWISE INDICATED, CONCRETE SHALL HAVE A MINIMUM COMPRESSIVE STRENGTH OF 4000 PSI AT 28 DAYS.
- ALL EXCAVATIONS SHALL BE THOROUGHLY SECURED ON A DAILY BASIS BY THE CONTRACTOR AT THE COMPLETION OF CONSTRUCTION OPERATIONS.
- CONTRACTOR TO CONSTRUCT ALL PEDESTRIAN WAYS IN ACCORDANCE WITH ADA
- ACCESSIBLE HANDICAP CURB CUTS ARE TO BE INSTALLED AT ALL CROSSWALK LOCATIONS AND WHERE ALL SIDEWALKS INTERSECT ROADWAYS AND/OR DRIVEWAYS AS SHOWN.
- SEE LANDSCAPE PLANS FOR PROPOSED GRADING AND SURFACE CONDITIONS.
- CONTRACTOR SHALL BE RESPONSIBLE FOR THE LOCATING AND CAPPING EXISTING UTILITY SERVICES THAT CURRENTLY SERVICE THE PROPERTIES.
- 10. CONTRACTOR IS RESPONSIBLE FOR COORDINATING WITH ALL PUBLIC UTILITY COMPANIES FOR THE DISCONTINUANCE OF EXISTING UTILITIES AND THE INSTALLATION OF NEW UTILITIES TO SERVICE THE PROJECT.
- PLUMBER IS RESPONSIBLE FOR SEWER AND DRAIN CONNECTIONS WITHIN 10 FEET OF ALL BUILDINGS. REFER TO PLUMBING PLANS.
- 12. RIM ELEVATIONS OF PROPOSED MANHOLES AND ASSOCIATED STRUCTURES ARE APPROXIMATE. FINAL ELEVATIONS ARE TO BE SET FLUSH AND CONSISTENT WITH THE PROPOSED FINISHED GRADES. ADJUST ALL OTHER EXISTING UTILITY CASTINGS FLUSH AND CONSISTENT WITH THE PROPOSED FINISHED GRADES.
- 13. THE CONTRACTOR SHALL FIELD VERIFY THE LOCATION, SIZE, INVERTS AND TYPES OF EXISTING PIPES AT ALL PROPOSED POINTS OF CONNECTION PRIOR TO ORDERING MATERIALS. WHERE AN EXISTING UTILITY IS FOUND TO CONFLICT WITH THE PROPOSED WORK, THE LOCATION, ELEVATIONS AND SIZE OF THE UTILITY SHALL BE ACCURATELY DETERMINED WITHOUT DELAY BY THE CONTRACTOR, AND THE INFORMATION FURNISHED IN WRITING TO THE OWNER'S REPRESENTATIVE FOR THE RESOLUTION OF THE CONFLICT.
- 4. THE CONTRACTOR SHALL MAKE ALL ARRANGEMENTS AND SHALL BE RESPONSIBLE FOR PAYING ANY FEES FOR THE ALTERATION OR ADJUSTMENT OF GAS, ELECTRIC, TELEPHONE, FIRE ALARM, ETC. BY THE UTILITY COMPANIES.
- 15. CONTRACTOR TO VERIFY UTILITY CONNECTIONS TO BUILDING WITH ARCHITECTURAL AND MEP DRAWINGS.
- 16. FINAL DESIGN OF PRIVATE UTILITIES INCLUDING GAS, ELECTRIC, FIRE ALARM AND COMMUNICATIONS SHALL BE PROVIDED BY THE APPROPRIATE UTILITY COMPANY. THE DRY UTILITIES SHOWN HERE ARE SHOWN FOR GENERAL COORDINATION PURPOSES ONLY. 17. THIS PLAN IS FOR PERMITTING ONLY. FINAL DESIGN AND SIZING OF ALL UTILITIES SHALL

BE PERFORMED DURING THE PROJECT FINAL DESIGN PHASE.

SYSTEM SERVICE. DIG-SAFE SHALL BE NOTIFIED PER THE COMMONWEALTH OF MASSACHUSETTS STATUTE CHAPTER 82, SECTION 40, AT 1-888-344-7233. NO GUARANTEE IS IMPLIED OR INTENDED AS TO THE ACCURACY, LOCATION OR THAT ALL UTILITIES AND/OR SUBSURFACE STRUCTURES ARE SHOWN. THE CONTRACTOR SHALL VERIFY SIZE, LOCATION AND INVERTS OR UTILITIES AND STRUCTURES AS REQUIRED PRIOR TO THE START OF CONSTRUCTION.

### 1781-1791

Drawn By

Scale

MASSACHUSETTS

October 27, 2017

As Shown

2.3328.00

Bruner/Cott

www.brunercott.com

Architecture/Urban Design

130 Prospect Street

 $617\ 492\ 8400$ 

**APPLICANT:** 

TENANT LLC

Bruner/Cott & Associates, Inc.

Cambridge, Massachusetts 02139

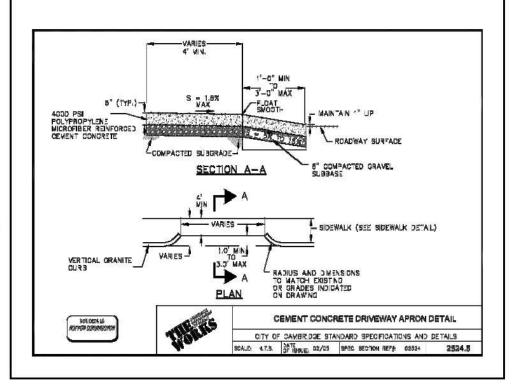
Preservation/Landscape Architecture Space Planning/Interior Design

CC HRE 1791 MASS AVE

AVE

Project Number

1781-1791 Massachusetts Avenue Cambridge, MA 02140

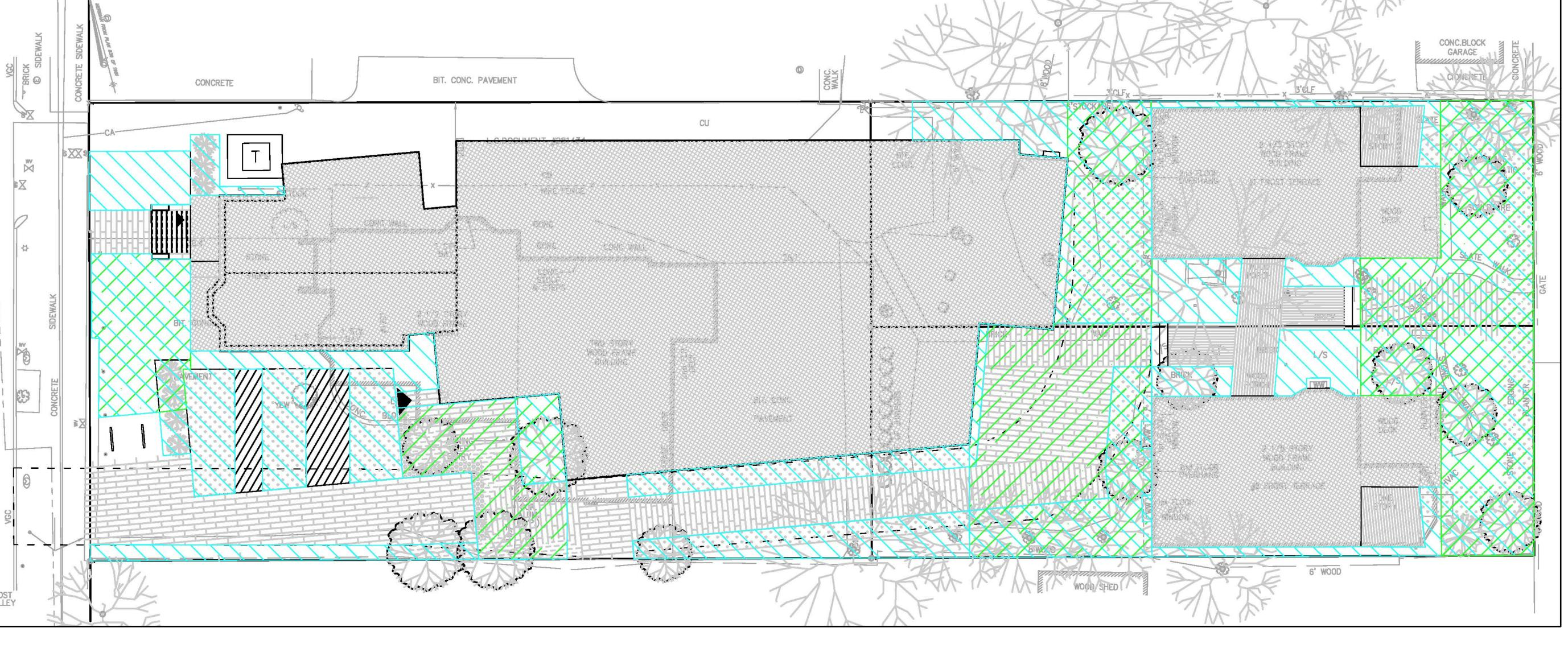


PROPOSED CURB CUT DETAIL NEW CURB CUT SHALL BE CONSTRUCTED IN ACCORDANCE WITH THE CITY OF CAMBRIDGE REGULATIONS.



CIVIL UTILITY SITE PLAN

SCALE: 1" = 10'



#### OPEN SPACE KEY: **PRIVATE** -PERMEABLE OPEN SPACE OPEN SPACE OPEN SPACE THAT IS BOTH PRIVATE AND PERMEABLE PRIVATE OPEN SPACE (PER 5.22.1): 15 FT MINIMUM DIMENSION 10% MAXIMUM SLOPE OPEN SPACE CALCULATIONS: % OF TOTAL LOT AREA REQUIRED/ ALLOWED PROPOSED PRIVATE OPEN SPACE 4,414± S.F. 1,900± S.F. 8.6% (MAX)\* (IMPERMEABLE) PRIVATE OPEN SPACE 4,414± S.F. 2,900± S.F. 13.1% (MIN) (PERMEABLE) TOTAL PRIVATE OPEN SPACE 4,800± S.F. 8,828± S.F. 21.7% TOTAL PERMEABLE OPEN SPACE 6,454± S.F. 0± S.F. 29.0% LOT AREA = 22,068 S.F. 40% OF 22,068 S.F. = 8,828 S.F. 20% OF 22,068 S.F. = 4,414 S.F. 40% OF 22,068 S.F. = 8,828 S.F. REQUIRED PRIVATE OPEN SPACE: REQUIRED PERMEABLE OPEN SPACE: REQUIRED TOTAL OPEN SPACE:

#### \* PER 5.22.3, 50% OF REQUIRED PRIVATE OPEN SPACE MAY BE IMPERMEABLE.

#### Bruner/Cott

Bruner/Cott & Associates, Inc. 130 Prospect Street Cambridge, Massachusetts 02139 617 492 8400 www.brunercott.com

Architecture/Urban Design Preservation/Landscape Architecture Space Planning/Interior Design

APPLICANT: CC HRE 1791 MASS AVE TENANT LLC

Rev	Date	Remo	orks	
	-0:		_	
:				
	-			
Date		October	27,	201
<del>.</del>	;	October	_	
Date Scale Project	t Number	October	As	2017 Showi 328.06

1781-1791 MASSACHUSETTS AVE

1781-1791 Massachusetts Avenue Cambridge, MA 02140

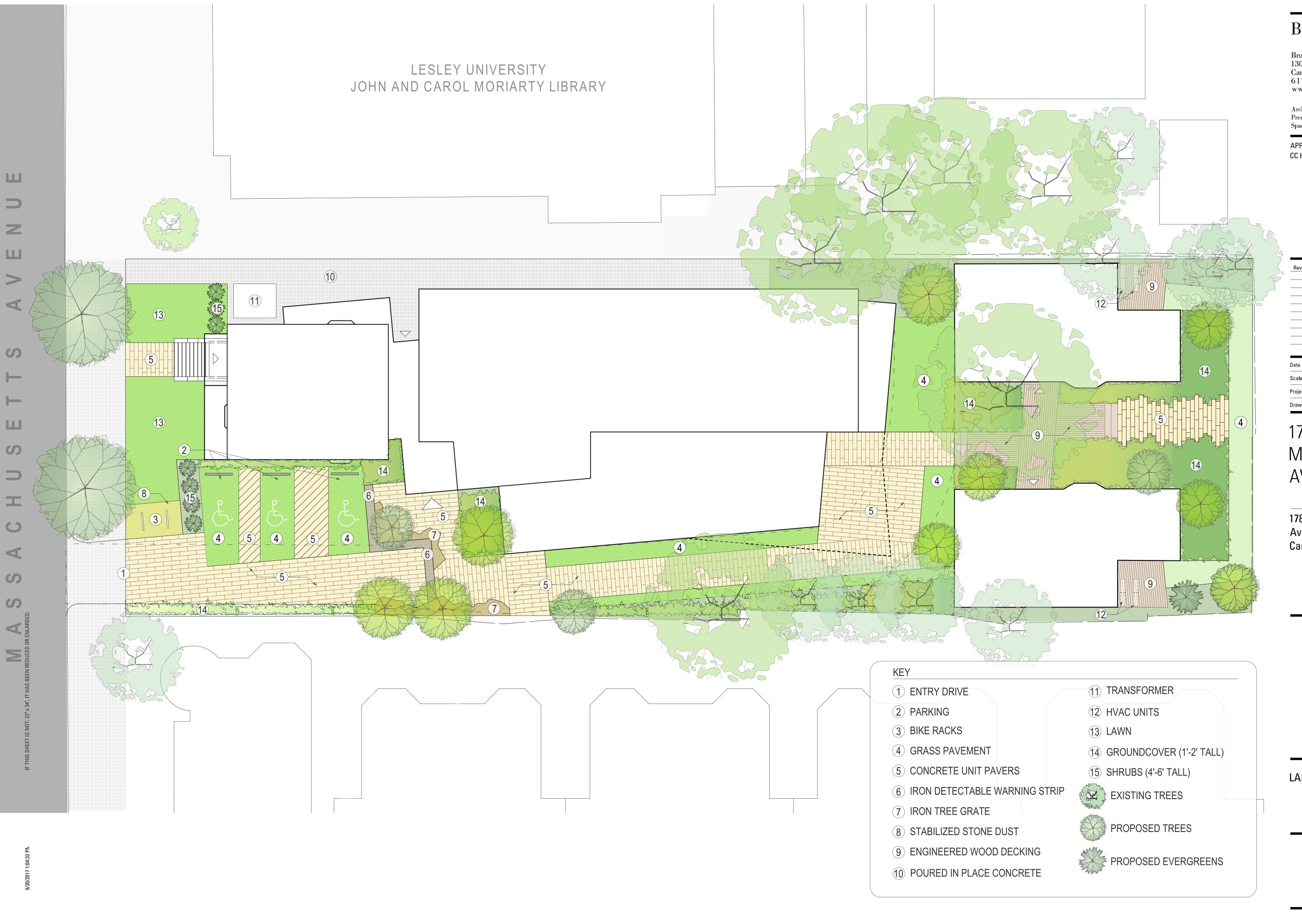


OPEN

SPACE PLAN

SCALE: 1'' = 10'

C - 200



Bruner/Cott

Bruner/Cott & Associates, Inc. 130 Prospect Street Cambridge, Massachusetts 02139 617 492 8400 www.brunercott.com

Architecture/Urban Design Preservation/Landscape Architecture Space Planning/Interior Design

APPLICANT:

CC HRE 1791 MASS AVE TENANT LLC

Date	October 27, 2017
Scale	1"=10'-0"
Project Number	17.011
Drawn By	JB/JK

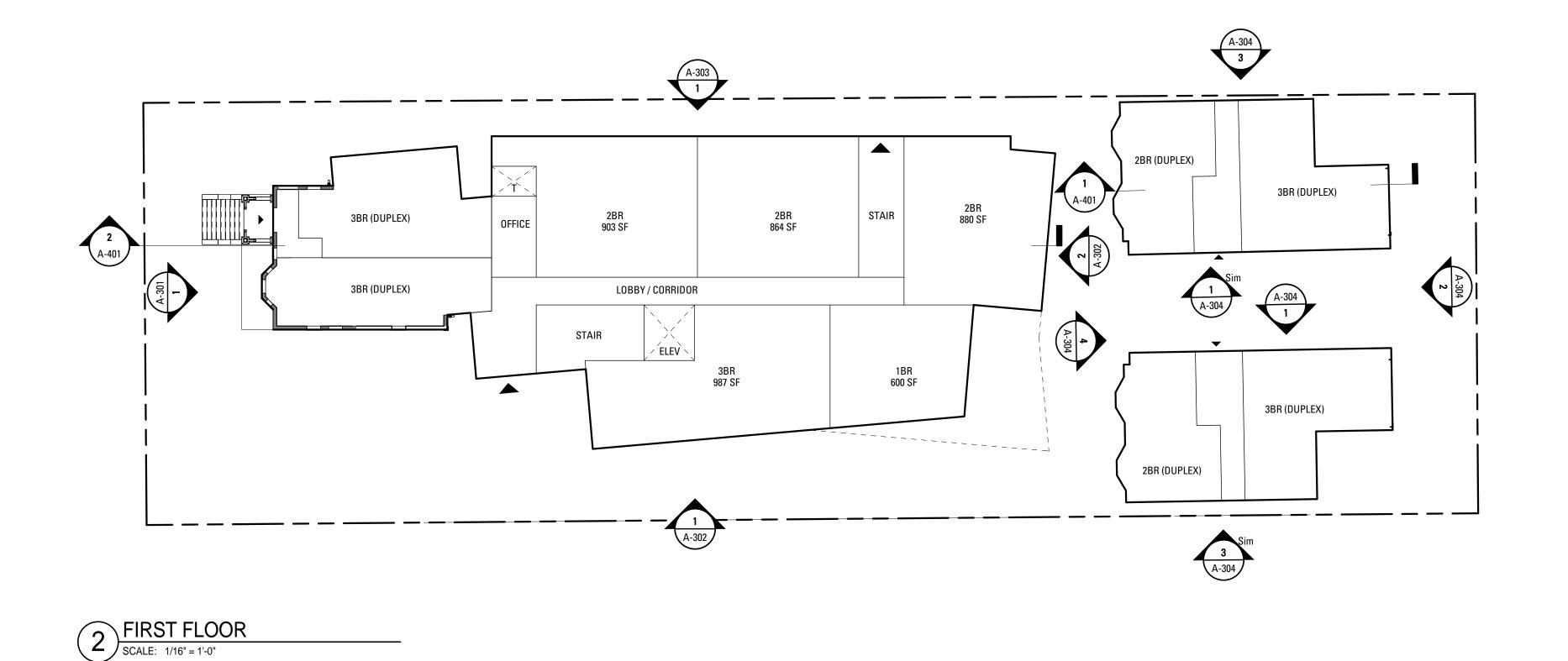
### 1781-1791 MASSACHUSETTS AVE

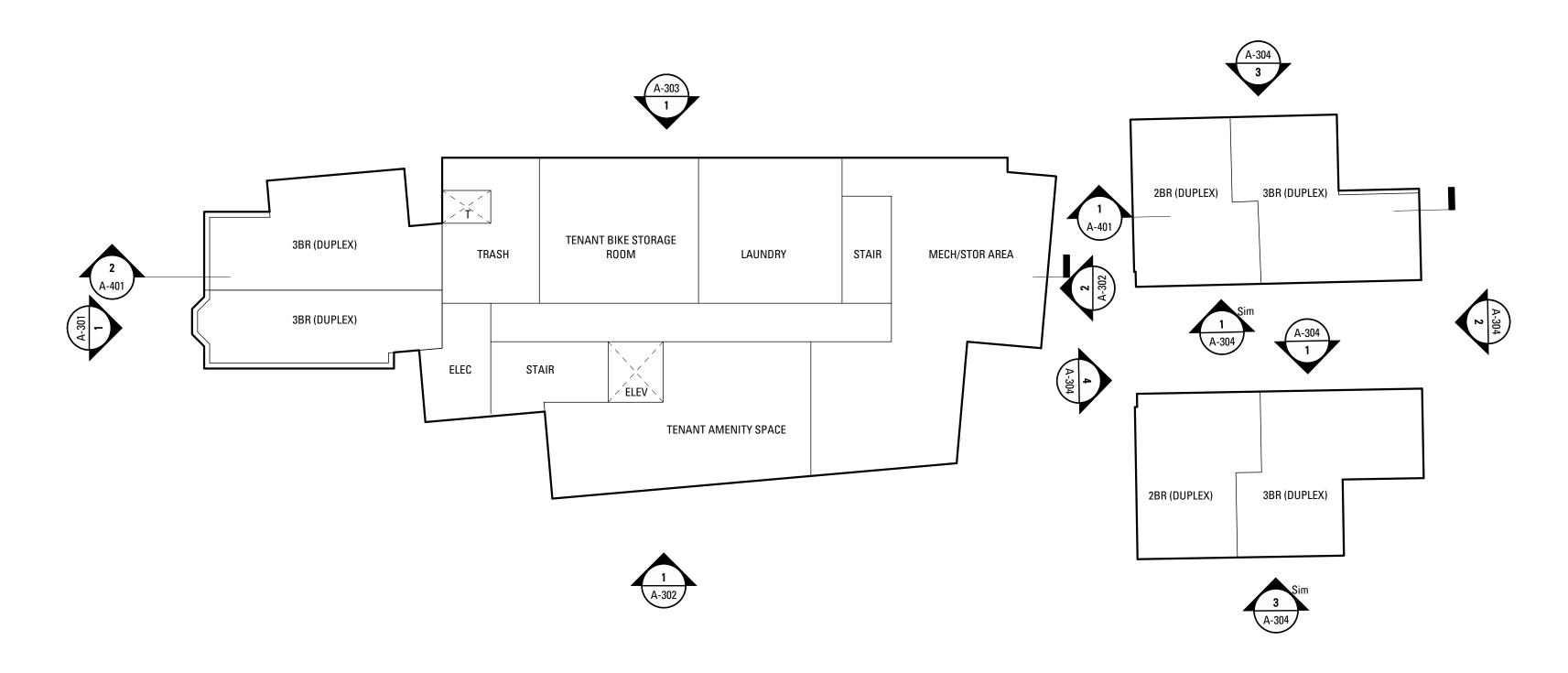
1781-1791 Massachusetts Avenue Cambridge, MA 02140

LANDSCAPE SITE PLAN

L-101







1 LOWER LEVEL

SCALE: 1/16" = 1'-0"

### Bruner/Cott

Bruner/Cott & Associates, Inc. 130 Prospect Street Cambridge, Massachusetts 02139 617 492 8400 www.brunercott.com

Architecture/Urban Design Preservation/Landscape Architecture Space Planning/Interior Design

APPLICANT: CC HRE 1791 MASS AVE TENANT LLC

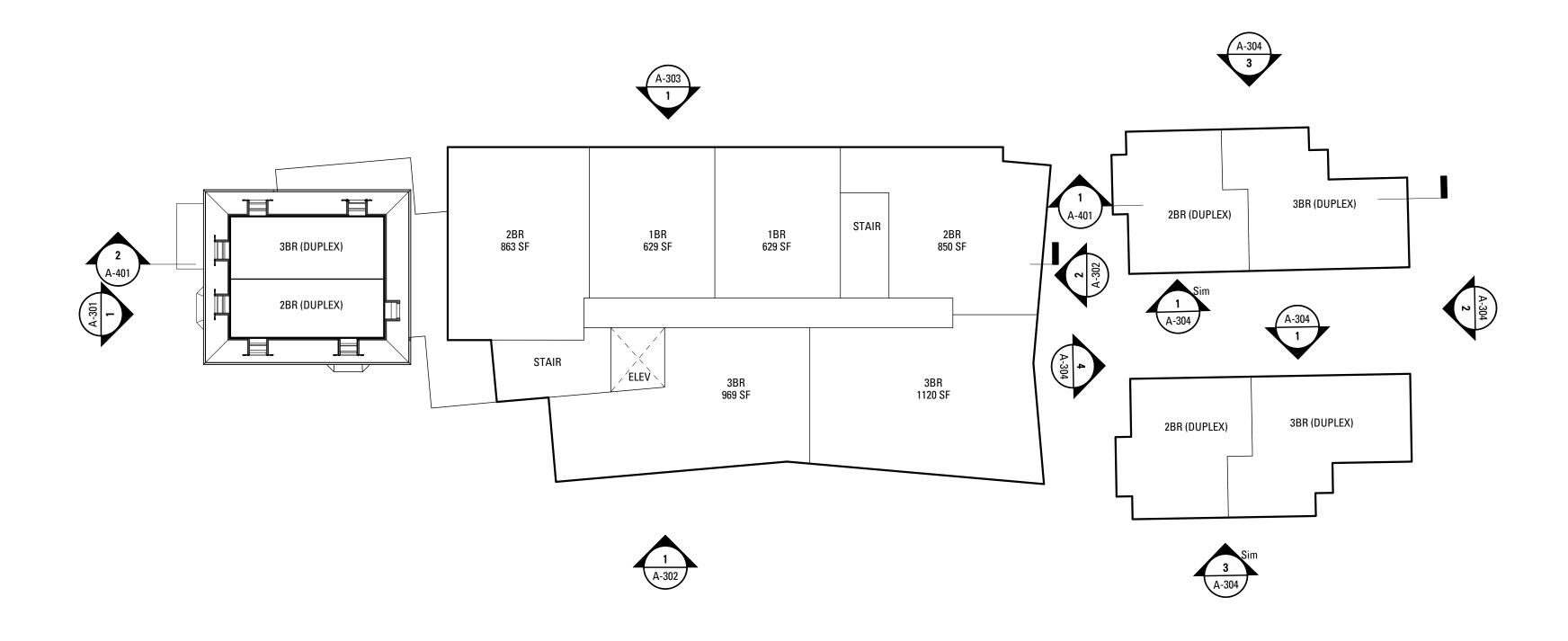
Rev	Date	Remarks
Date		October 27, 2017
Scale		1/16" = 1'-0"
Project I	Number	17.011

### 1781-1791 MASSACHUSETTS AVE

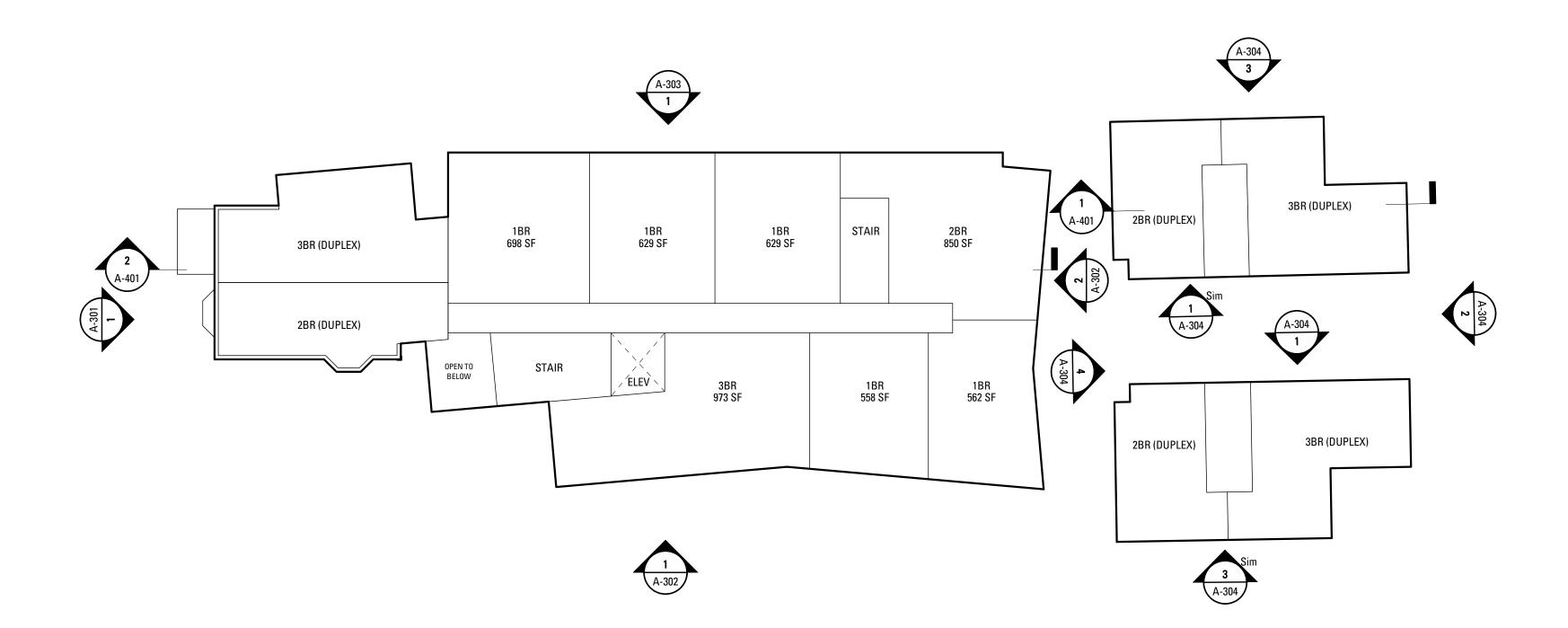
1781-1791 Massachusetts Avenue Cambridge, MA 02140

FLOOR PLANS









### SECOND FLOOR SCALE: 1/16" = 1'-0"

### Bruner/Cott

Bruner/Cott & Associates, Inc. 130 Prospect Street Cambridge, Massachusetts 02139 617 492 8400 www.brunercott.com

Architecture/Urban Design Preservation/Landscape Architecture Space Planning/Interior Design

APPLICANT: CC HRE 1791 MASS AVE TENANT LLC

Rev	Date	Remarks

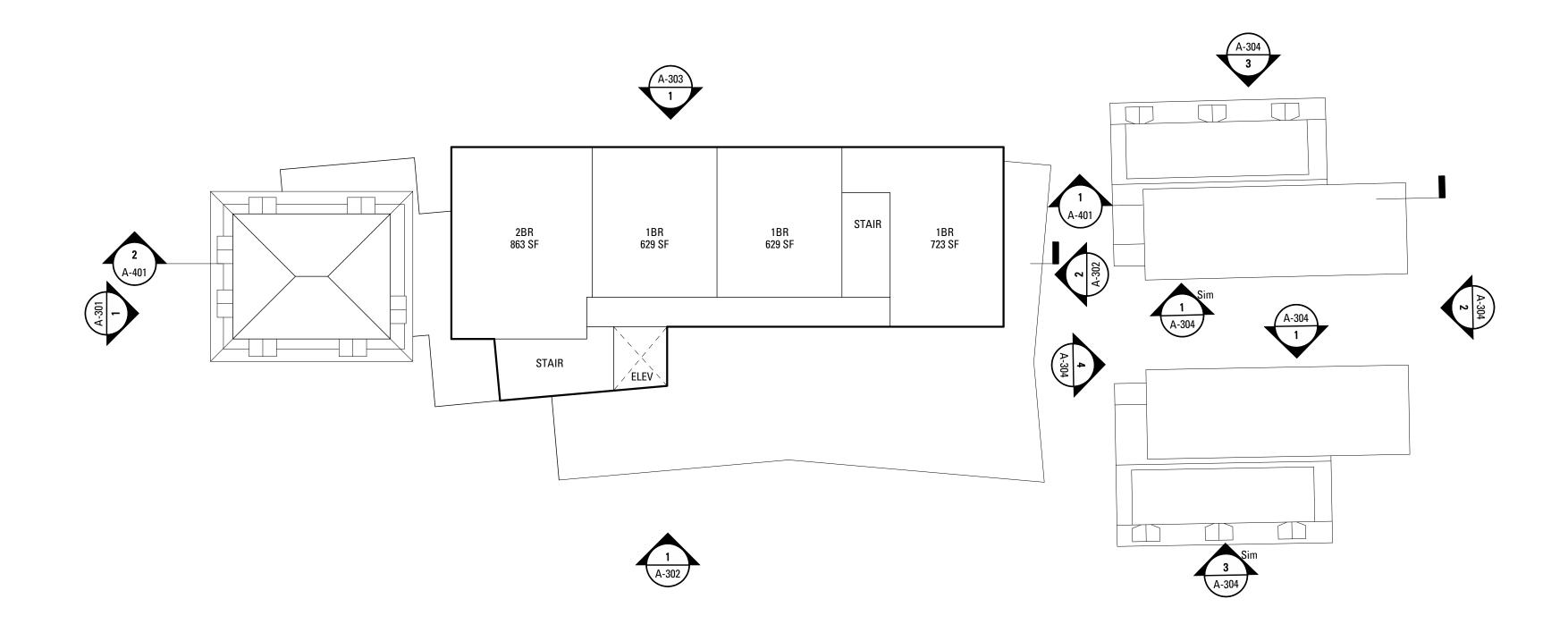
Date	October 27, 2017
Scale	1/16" = 1'-0"
Project Number	17.011
Drawn By	Author

### 1781-1791 MASSACHUSETTS AVE

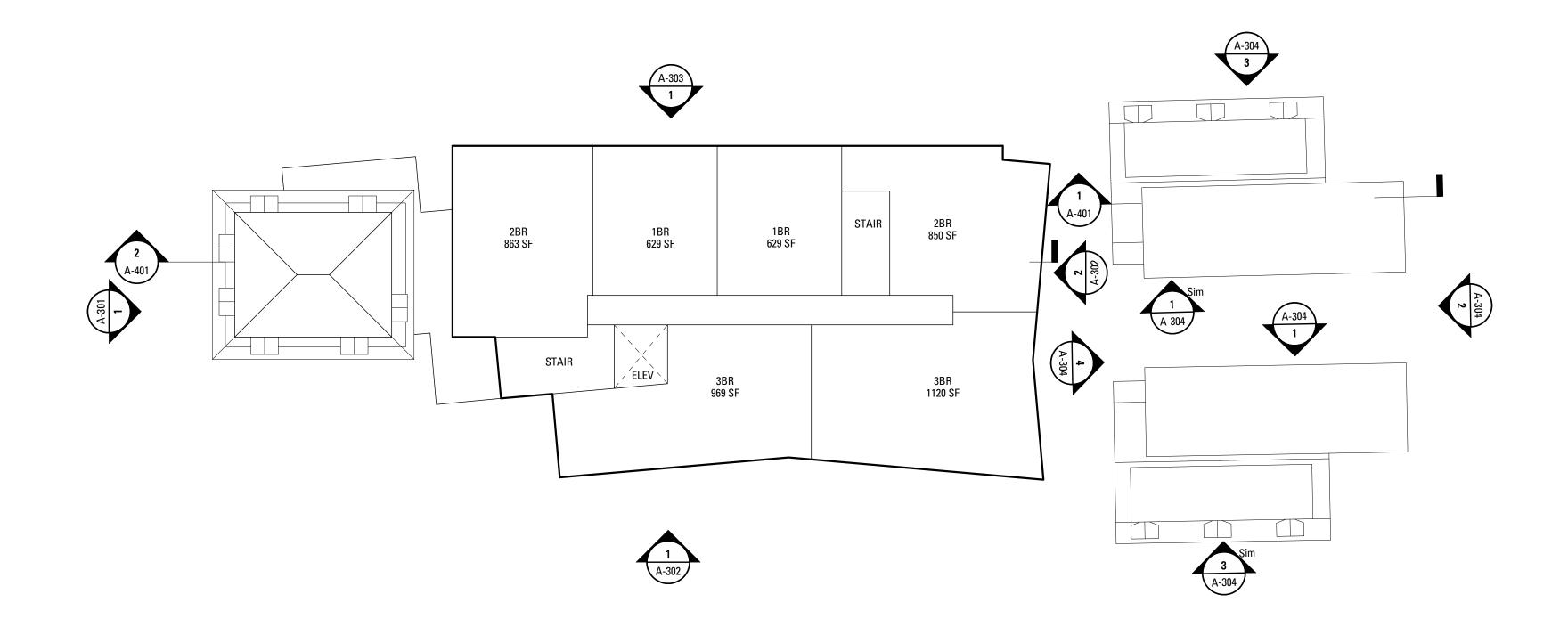
1781-1791 Massachusetts Avenue Cambridge, MA 02140

FLOOR PLANS









FOURTH FLOOR

SCALE: 1/16" = 1'-0"

### Bruner/Cott

Bruner/Cott & Associates, Inc. 130 Prospect Street Cambridge, Massachusetts 02139 617 492 8400 www.brunercott.com

Architecture/Urban Design Preservation/Landscape Architecture Space Planning/Interior Design

APPLICANT: CC HRE 1791 MASS AVE TENANT LLC

nev	Date	nemarks
Date		October 27, 2017

Scale

Project Number

Drawn By

1/16" = 1'-0"

17.011

Author

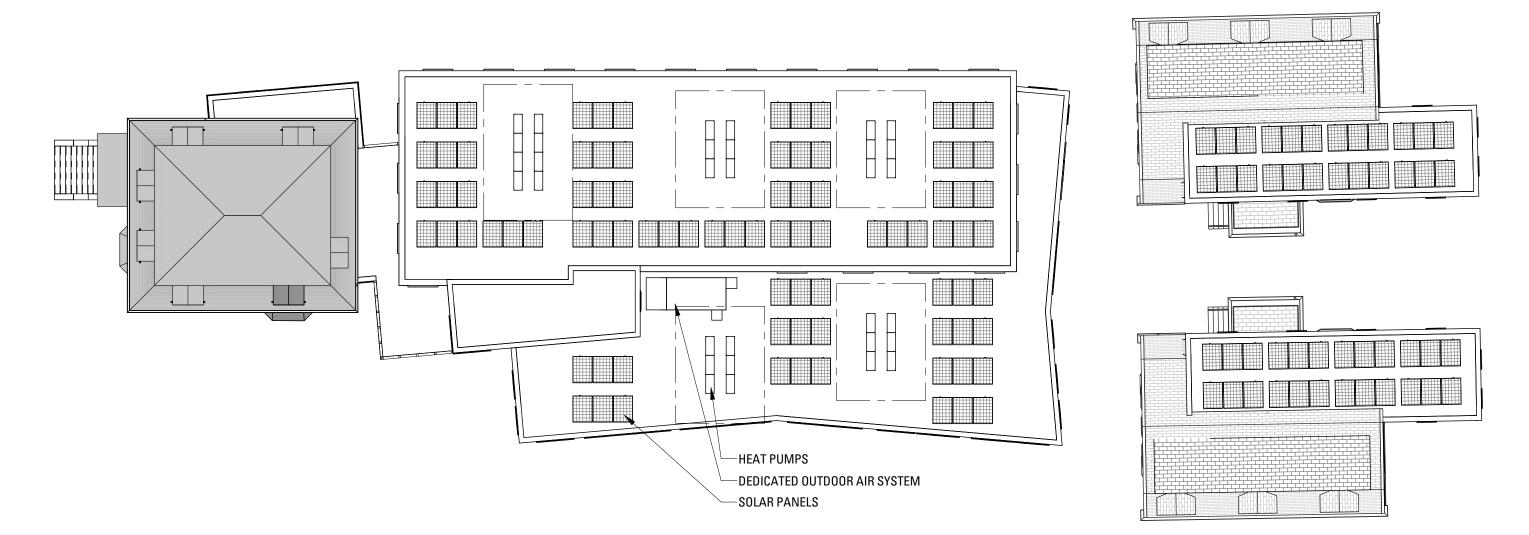
### 1781-1791 MASSACHUSETTS AVE

1781-1791 Massachusetts Avenue Cambridge, MA 02140

FLOOR PLANS







### Bruner/Cott

Bruner/Cott & Associates, Inc. 130 Prospect Street Cambridge, Massachusetts 02139 617 492 8400 www.brunercott.com

Architecture/Urban Design Preservation/Landscape Architecture Space Planning/Interior Design

APPLICANT: CC HRE 1791 MASS AVE TENANT LLC

1100	Duto	Homarks
—		
<u> </u>		
Date		October 27, 2017
Scale		1/16" = 1'-0

Project Number

Drawn By

### 1781-1791 MASSACHUSETTS AVE

17.011

Author

1781-1791 Massachusetts Avenue Cambridge, MA 02140

FLOOR PLANS



### HEAT PUMPS, BEYOND-MTL COPING, TYP MTL COPING, TYP— FIBER GLASS CASEMENT AND FIXED WINDOW W/ MTL TRIM —HEAT PUMPS, BEYOND LOW ROOF (MB) 44'-0" FIFTH FLOOR (MB) 43'-6" NEW RUBBER ROOFING-NEW ASPHALT SHINGLES— DORMER TRIM AND FASCIA— FIBER GLASS SINGLE HUNG WINDOW BRACKET AND EAVE BOARD FIBER CEMENT CLAPBOARD, PTD, TYP FOURTH FLOOR (MB) 32'-4" WINDOW TRIM W/ HEAD CASING-CORNER BOARD— THIRD FLOOR (MB) 21'-8" WOOD CLAPBOARD, PTD, TYP--ALUM. STOREFRONT REPAIRED PORCH-SECOND FLOOR (MB) 11'-0" REPAIRED FRONT DOOR-NEW WOOD WINDOWS, TYP THIS FACADE-FIRST FLOOR (MB) REPAIRED GRANITE FOUNDATION -1801 MASSACHUSETTES AVENUE NIC--1781-1791 MASSSACHUSETTS AVENUE -1783 MASSACHUSETTS AVENUE NIC-

WEST ELEVATION - MASSACHUSETTS AVENUE

SCALE: 1/8" = 1'-0"

#### Bruner/Cott

Bruner/Cott & Associates, Inc. 130 Prospect Street Cambridge, Massachusetts 02139 617 492 8400 www.brunercott.com

Architecture/Urban Design Preservation/Landscape Architecture Space Planning/Interior Design

APPLICANT: CC HRE 1791 MASS AVE TENANT LLC

v Date	Remarks
1	October 27, 2017
e	1/8" = 1'-0"
ect Number	17.011
vn By	Author

### 1781-1791 MASSACHUSETTS AVE

1781-1791 Massachusetts Avenue Cambridge, MA 02140

EXTERIOR ELEVATIONS - 1791 BUILDING

EAST ELEVATION - 1791 BUILDING

SCALE: 1/8" = 1'-0"



SOUTH ELEVATION - 1791 BUILDING

SCALE: 1/8" = 1'-0"

#### Bruner/Cott

Bruner/Cott & Associates, Inc. 130 Prospect Street Cambridge, Massachusetts 02139 617 492 8400 www.brunercott.com

Architecture/Urban Design Preservation/Landscape Architecture Space Planning/Interior Design

APPLICANT: CC HRE 1791 MASS AVE TENANT LLC

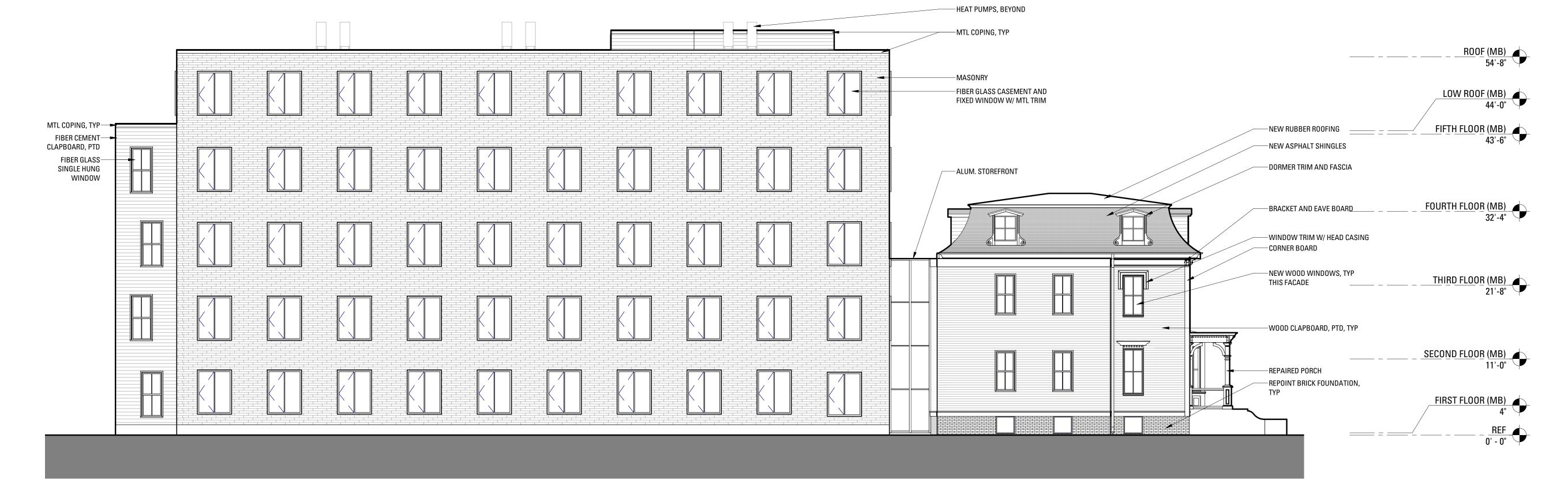
Rev	Date	Remarks
Date		October 27, 2017
Scale		1/8" = 1'-0"
roject	Number	17.011

### 1781-1791 MASSACHUSETTS AVE

#### HOUSING DEVELOPMENT

1781-1791 Massachusetts Avenue Cambridge, MA 02140

EXTERIOR ELEVATIONS - 1791 BUILDING



NORTH ELEVATION - 1791 BUILDING

SCALE: 1/8" = 1'-0"

#### Bruner/Cott

Bruner/Cott & Associates, Inc. 130 Prospect Street Cambridge, Massachusetts 02139 617 492 8400 www.brunercott.com

Architecture/Urban Design Preservation/Landscape Architecture Space Planning/Interior Design

APPLICANT: CC HRE 1791 MASS AVE TENANT LLC

Rev I	Date	Remarks
Date		October 27, 2017
Scale		1/8" = 1'-0"
Project Num	nber	17.011
Drawn Ry		Author

### 1781-1791 MASSACHUSETTS AVE

1781-1791 Massachusetts Avenue Cambridge, MA 02140

EXTERIOR ELEVATIONS -1791 BUILDING

-ASPHALT SHINGLE ROOF (R) 35' - 1" FOURTH FLOOR (R) 32' - 6" FIBER CEMENT— CLAPBOARD THIRD FLOOR (R) 24' - 3" FIBER GLASS SINGLE HUNG WINDOW SECOND FLOOR (R) FIRST FLOOR (R) 4' - 7" W00D-EXISTING WOOD CLAPBOARD CLAPBOARD, PATCH AS NEEDED - REF - 0" - 0"

3 SOUTH ELEVATION - 1781 HOUSES
SCALE: 1/8" = 1'-0"

ROOF (R) 35' - 1" ROOF (R) FOURTH FLOOR (R) 32' - 6" FOURTH FLOOR (R) 32' - 6" FIBER CEMENT-CLAPBOARD, PTD FIBER GLASS SINGLE-HUNG WINDOW -ASPHALT SHINGLE THIRD FLOOR (R) 24' - 3" FIBER GLASS SINGLE— HUNG WINDOW FIBER CEMENT-CLAPBOARD, PTD SECOND FLOOR (R) 14' - 5" SECOND FLOOR (R) 14' - 5" FIBER GLASS SINGLE HUNG-PATCH AS NEEDED WOOD CLAPBOARD,— PTD, TYP FIRST FLOOR (R)
4' - 7"
WOOD CLAPBOARD,—
PTD, TYP EXISTING WOOD CLAPBOARD, PATCH AS NEEDED EXISTING
FOUNDATION, BRICK EXISTING FOUNDATION,

2 EAST ELEVATION - 1781 HOUSES
SCALE: 1/8" = 1'-0"

NORTH ELEVATION - 1781 HOUSES COURTYARD

SCALE: 1/8" = 1'-0"

#### Bruner/Cott

Bruner/Cott & Associates, Inc. 130 Prospect Street Cambridge, Massachusetts 02139 617 492 8400 www.brunercott.com

Architecture/Urban Design Preservation/Landscape Architecture Space Planning/Interior Design

APPLICANT: CC HRE 1791 MASS AVE TENANT LLC

Rev	Date	Remarks
_		
Date		October 27, 2017
Scale		1/8" = 1'-0"

17.011

Author

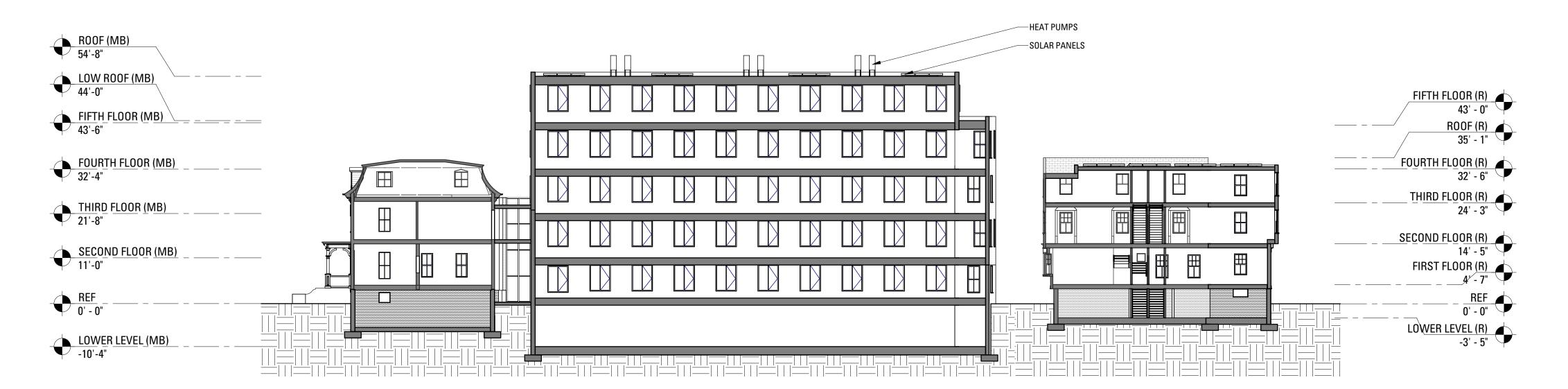
### 1781-1791 MASSACHUSETTS AVE

Project Number

Drawn By

1781-1791 Massachusetts Avenue Cambridge, MA 02140

EXTERIOR ELEVATIONS - 1781 HOUSES



2 EAST-WEST SECTION - MAIN BUILDING
SCALE: 1/16" = 1'-0"

1 EAST-WEST SECTION - REAR BUILDINGS
SCALE: 1/16" = 1'-0"

#### Bruner/Cott

Bruner/Cott & Associates, Inc. 130 Prospect Street Cambridge, Massachusetts 02139 617 492 8400 www.brunercott.com

Architecture/Urban Design Preservation/Landscape Architecture Space Planning/Interior Design

APPLICANT: CC HRE 1791 MASS AVE TENANT LLC

Rev	<u>Date</u>	Remarks
— -		
Date		October 27, 2017
Scale		1/16" = 1'-0
Project N	Number	17.011

### 1781-1791 MASSACHUSETTS AVE

1781-1791 Massachusetts Avenue Cambridge, MA 02140

**BUILDING SECTION** 

### **Existing Neighborhood Materials**



**EXISTING HOUSES** 



EXISTING CHURCH BUILDING



LUNDER ARTS CENTER



NEWPORT ROAD CONDOMINIUMS




1800 & 1812 MASSACHUSETTS AVENUE
































MATERIALS



**MATERIALS** 

1781 - 1791 MASSACHUSETTS AVENUE

### **Proposed Materials Palette**



RESTORE EXISTING **HOUSES** 











FINE SCALE CLAPBOARD






PAINTED CLAPBOARD






WARM, WHITE, MASONRY







**GLASS ENTRANCE** 








SITE








1781 - 1791 MASSACHUSETTS AVENUE


### **Materials Precedents - Warm White Masonry**







### **Materials Precedents - Painted Clapboard**



**MATERIALS** 

1781 - 1791 MASSACHUSETTS AVENUE







ARCHIVAL PHOTO (CIRCA 1910)

**CURRENT CONDITION** 

PROPOSED CONDITION

OCTOBER 27, 2017



VIEW DRIVING NORTH

1781 - 1791 MASSACHUSETTS AVENUE



VIEW ACROSS MASSACHUSETTS AVENUE

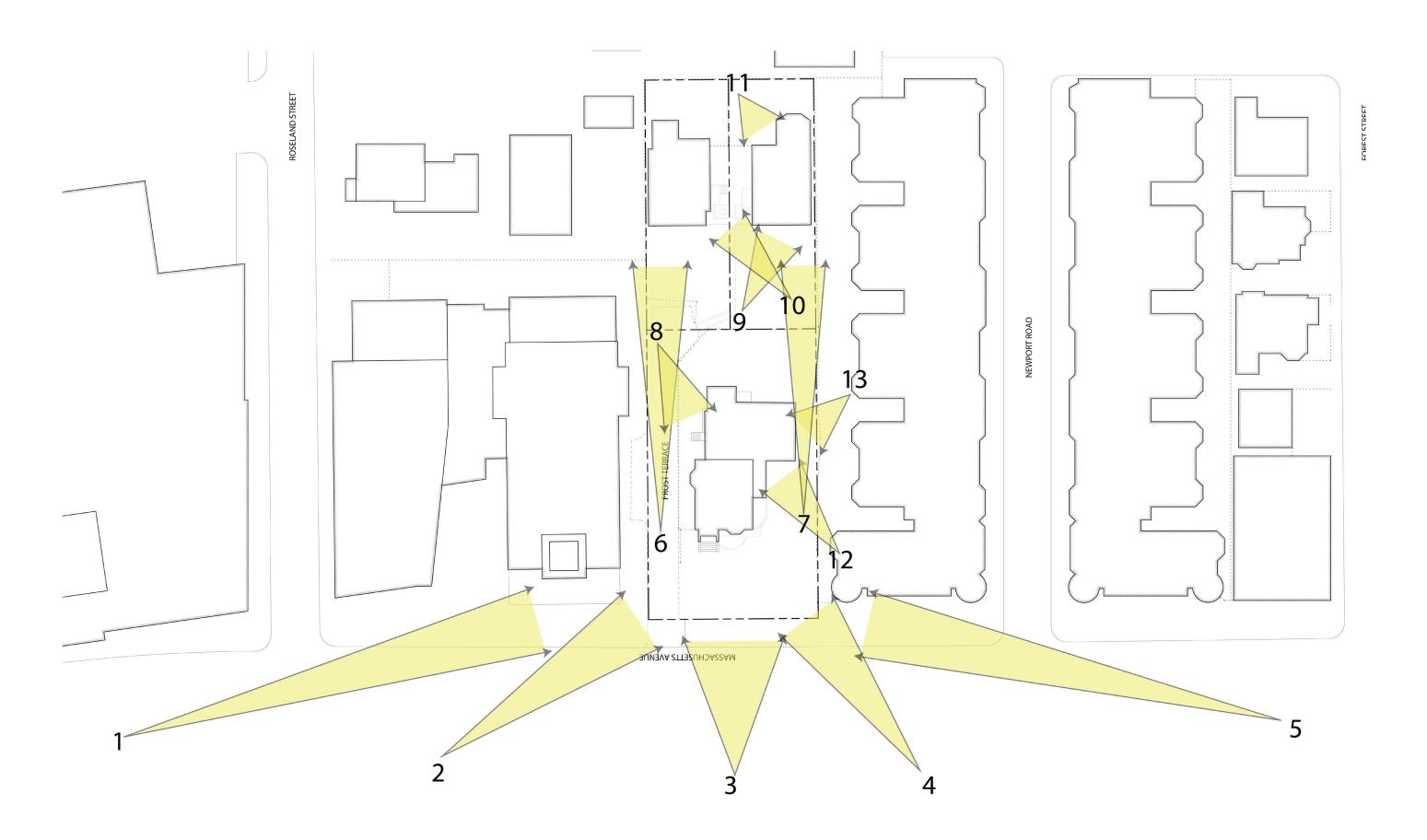
1781 - 1791 MASSACHUSETTS AVENUE



VIEW WALKING SOUTH

1781 - 1791 MASSACHUSETTS AVENUE


OCTOBER 27, 2017



SITE PLAN

1781 + 1791 MASSACHUSETTS AVENUE

OCTOBER 27, 2017






OCTOBER 27, 2017



OCTOBER 27, 2017











OCTOBER 27, 2017



















SITE PHOTOS

OCTOBER 27, 2017





3rd FLOOR 4th FLOOR

OCTOBER 27, 2017



SURROUNDING CONTEXT MAP

1781 + 1791 MASSACHUSETTS AVENUE



SURROUNDING CONTEXT PHOTOS

1781 + 1791 MASSACHUSETTS AVENUE

OCTOBER 27, 2017

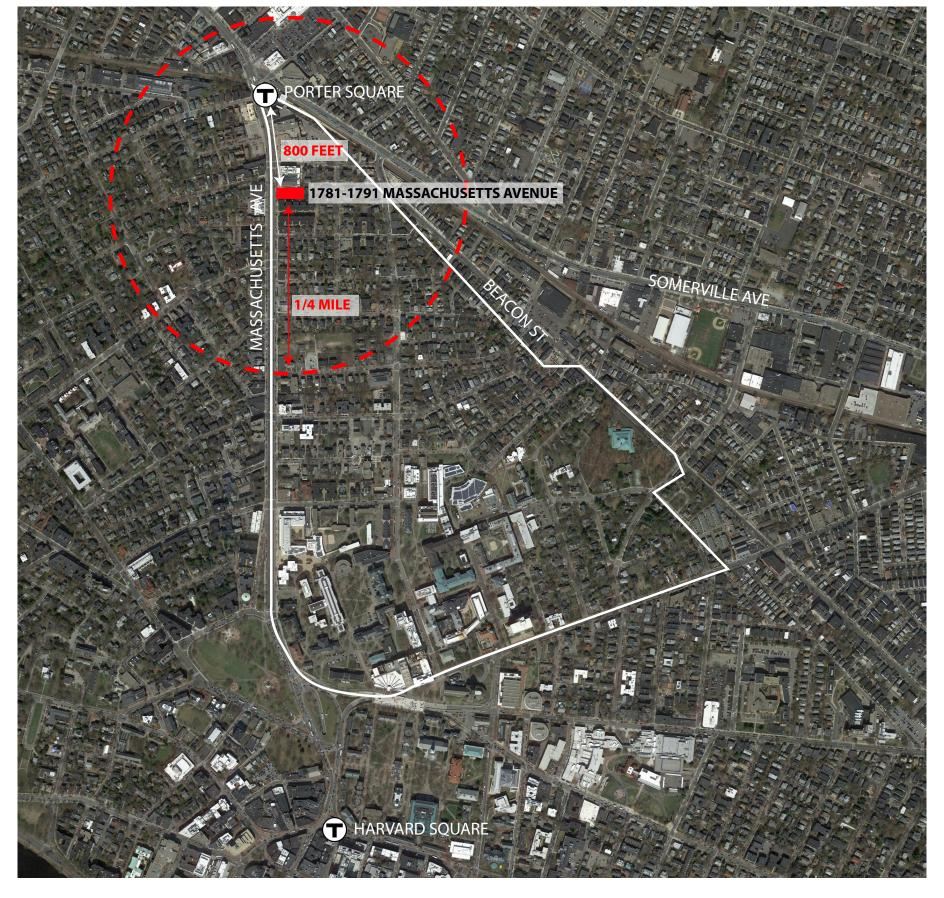


SURROUNDING CONTEXT PHOTOS

1781 + 1791 MASSACHUSETTS AVENUE



SURROUNDING CONTEXT PHOTOS



LOCUS MAP 1781 + 1791 MASSACHUSETTS AVENUE





# **CAMBRIDGE HISTORICAL COMMISSION**

831 Massachusetts Avenue, 2<sup>nd</sup> Floor, Cambridge, Massachusetts 02139 Telephone: 617 349 4683 TTY: 617 349 6112

E-mail: histcomm@cambridgema.gov URL: http://www.cambridgema.gov/Historic

Bruce A. Irving, Chair; Susannah Barton Tobin, Vice Chair; Charles M. Sullivan, Executive Director William G. Barry, Jr., Robert G. Crocker, Joseph V. Ferrara, Chandra Harrington, Jo M. Solet, Members Gavin W. Kleespies, Paula A. Paris, Kyle Sheffield, Alternates

<u>Jurisdictio</u>	n Advice
To the Owner of Property at1791 Massachuse	tts Ave. & 1 and 2 Frost Ter.
The above-referenced property is subject to the jurisdiction reason of the status referenced below:	on of the Cambridge Historical Commission (CHC) by
<ul> <li>Preservation Restriction or Easement</li> <li>X_ Structures are fifty years or more old application for a demolition permit, if II). See the back of this page for define CHC staff has been consulted during will preempt the Demolition Review in a separate transmittal.</li> <li>No jurisdiction: not a designated historold.</li> <li>No local jurisdiction, but the property CHC staff is available for consulted.</li> </ul>	on District Conservation District  crvation District  ion:
The Board of Zoning Appeal advises applicants to compl Conservation District Commission reviews before appear	
If a line indicating possible jurisdiction is checked, the Historical Commission to determine whether a hearin	
CHC staff initialsSLB	Date November 16, 2017
Received by Uploaded to Energov Relationship to project BZA 14892-2017	Date November 16, 2017
cc: Applicant	

Inspectional Services Commissioner

#### **Demolition Delay Ordinance and Application Information**

The Demolition Delay Ordinance (Chapter 2.78, Article II of the Cambridge Municipal Code) was adopted by the City Council in 1979 to afford public review of demolition permit applications for potentially significant buildings. When the Historical Commission determines that a building is significant and should be preserved, demolition will be delayed for up to six months so that solutions can be sought to preserve the building indefinitely. The Ordinance covers all buildings over 50 years old, city-wide. The Historical Commission archives provide dates of construction for all properties in the City.

Demolition is defined in the ordinance as "the act of pulling down, destroying, removing or razing a building or commencing the work of total or substantial destruction with the intent of completing the same." The Inspectional Services Commissioner has provided further guidelines to outline what actions require a demolition permit. In addition to complete demolition of a building, the following actions may require a demolition permit,

- removal of a roof,
- removal of one side of a building,
- gutting of a building's interior to the point where exterior features (windows, etc.) are impacted, and
- removal of more than 25% of a structure.

Please contact the building inspector or a staff member of the Historical Commission if you have questions about whether a demolition permit is required for a particular project.

Demolition permit applications can be obtained from the Inspectional Services Department. The completed application should be submitted to the Historical Commission, where the staff will review the application. If the Executive Director of the Historical Commission makes an initial determination that the building is significant, a public hearing will be scheduled with Historical Commission. If the staff makes an initial determination that the building is not significant, the application is released for further review by the Building Commissioner.

More information about the demolition permit application procedures is available on the Historical Commission's web site or by calling or dropping by the Historical Commission office.

July 2003

Cambridge Historical Commission 831 Massachusetts Ave., 2<sup>nd</sup> Fl. Cambridge, MA 02139 Ph: 617/349-4683 or TTY: 617/349-6112 http://www.cambridgema.gov/Historic

# LIST OF REQUESTED EXEMPTIONS/ EXCEPTIONS/WAIVERS FROM THE APPLICABLE CITY OF CAMBRIDGE ORDINANCES AND REGULATIONS for CC HRE 1791 MASS AVE TENANT LLC

(As of October 31, 2017)

# **ZONING ORDINANCE – CHAPTER 17 OF MUNICIPAL CODE**

	Section	Provision	Requested Exemption/Exception/Waivers
1.	§ 4.30 Table of Use Regulations and §4.31(g)	Multifamily dwelling is Prohibited in Residence B Zoning District.	The Applicant seeks zoning relief to allow the proposed Multifamily Development.
2.	§ 5.11 Development Standards – General Regulations	No building or structure shall be built nor shall any existing building or structure be enlarged which does not conform to the regulations as to maximum ratio of floor area and lot areas, minimum lot sizes, minimum lot area for each dwelling unit or equivalent, minimum lot width, minimum dimensions of front, side and rear yards and maximum height of structures.	The Applicant seeks zoning relief to allow the proposed Multifamily Development as shown on the Plans. Specific requests are set forth below.  A Comprehensive Permit may provide all local permits and approvals per M.G.L. c. 40B.
3.	§ 5.13	In the case of multiple buildings on a lot, the minimum distance between such buildings shall not be less than the sum of the heights of the buildings divided by six, or ten feet, whichever is greater.	The Applicant seeks zoning relief to allow the three (3) separate buildings with the building separation distances as shown on the Plans. The proposed building separation distances are less than the required 15.5'.  A Comprehensive Permit may provide all local permits and approvals per M.G.L. c. 40B.

-	Section	Provision	Requested Exemption/Exception/Waivers
4.	§ 5.22.1 and § 5.22.3; §5.31 and Table 5-1 - Table of Dimensional Requirements – Residential Districts	Private open space shall be provided and shall be a percentage of the lot area as set forth in Section 5.31.  An area designated as private open space must have both a width and a length of at least 15', except for balconies, and may not have a slope greater than 10%.	The Applicant seeks zoning relief to allow the proposed Multifamily Development as shown on the Plans.  The proposed private open space has a width and length of less than 15', as shown on the Plans.
		With the exception of balcony areas, private open space shall be accessible to all occupants of a building; not less than ½ of the required private open space shall be provided at ground level or within 10' of the level of the lowest floor used for residential purposes.	All private open space is located at ground level.
		In the Residence B Zoning District, at least 50% of the required Private open space shall meet all of the requirements of Section 5.22.1. At least 50% of the required Private open space shall meet the definition of Permeable Open Space	At least 50% of the provided Private open space will be Permeable Open Space (as shown on the Plans); however, as described above, the proposed Multifamily Development does not meet the required Private open space requirement.
		and shall not be subject to the dimensional limitations of Section 5.22.1 as applied to Private open space.	A Comprehensive Permit may provide all local permits and approvals per M.G.L. c. 40B.
5.	§ 5.31 and Table 5-1 - Table of Dimensional Requirements – Residential Districts	Maximum Ratio of Floor Area to Lot Area = 0.5. This applies to the first 5,000 sf of lot area.  For those portions of any lot exceeding 5,000 sf, the applicable Maximum Ratio of Floor Area to Lot Area shall be 0.35 for all permitted residential uses.	To waive the requirement for a dimensional variance and to allow the proposed Multifamily Development as shown on the Plans. The existing Ratio of Floor Area to Lot Area is approximately 0.64 and the proposed Ratio of Floor Area to Lot Area is approximately 1.82.
6.	§ 5.31 and Table 5-1 - Table of Dimensional Requirements – Residential Districts	Minimum Lot Area for Each Dwelling Unit = 2,500 sf. This applies to the first 5,000 sf of lot area.  For those portions of any lot exceeding 5,000 sf, the applicable Minimum Lot Area for Each Dwelling Unit shall be 4,000 sf.	To waive the requirement for a dimensional variance and to allow the proposed Multifamily Development as shown on the Plans. The proposed 40 dwelling units cannot comply with the Minimum Lot Area for Each Dwelling Unit requirement.
7.	§ 5.31 and Table 5-1 - Table of Dimensional Requirements – Residential Districts	Minimum Side Yard = 7'6" (sum of 20)	To waive the requirement for a dimensional variance and to allow the proposed Multifamily Development as shown on the Plans. The smallest existing side yard setback is approximately 1.22'; the smallest proposed side yard setback will be approximately 1.22'.

	Section	<u>Provision</u>	Requested Exemption/Exception/Waivers
8.	§ 5.31 and Table 5-1 - Table of Dimensional Requirements — Residential Districts	Minimum Rear Yard = 25' or 25' plus one additional foot of rear yard for each four feet that the depth of the lot exceeds 100', up to a maximum of 35'.	To waive the requirement for a dimensional variance and to allow the proposed Multifamily Development as shown on the Plans. The existing rear yard setback is approximately 18' instead of the required 35'; the proposed rear yard setback will be approximately 18'.
9.	§ 5.31 and Table 5-1 - Table of Dimensional Requirements – Residential Districts	Maximum Height = 35'	To waive the requirement for a dimensional variance and to allow the proposed Multifamily Development as shown on the Plans. The proposed building heights vary between 35'-55'.
10.	§5.53 – Special Dimensional Regulations	In Residence B districts only one structure containing a principal residential use shall be allowed on a lot except as set forth below:  1. More than one structure containing a principal residential use shall be allowed on a lot provided all portions of all structures are located no farther than 75' from any street line to which the lot abuts. However, those elements of a structure that are permitted to extend into required yards as set forth in Section 5.24.2, may extend in a similar manner beyond the 75' limit.  2. By Special Permit from the Planning Board provided the Board makes certain findings.	To waive this requirement and to allow the proposed Development as shown on the Plans.  The Applicant seeks zoning relief to allow the proposed Multifamily Development with three (3) structures and requests that the Board of Zoning Appeals grant such relief instead of the Planning Board. A Comprehensive Permit may provide all local permits and approvals per M.G.L. c. 40B.
11.	§6.36.1 – Schedule of Parking and Loading Requirements	In Residence B district, multifamily dwellings are not allowed; therefore, Section 6.36.1(g) states that there is no applicable requirement for off-street parking for multifamily dwellings in the Residence B district.	Although there is no technical requirement for off- street parking in the Residence B district for a multifamily use, to allow the proposed Multifamily Dwelling with three (3) proposed off-street parking spaces as shown on the Plans.
12.	§6.42 – Design and Maintenance of Off- Street Parking Facilities – Dimensions for Off- Street Parking Spaces	Aisle Width of 22' required.	To waive the requirement for a dimensional variance and to allow the proposed Multifamily Development as shown on the Plans. The proposed aisle width will be approximately 14'.
13.	§6.43.3(c) – Design and Maintenance of Off-Street Parking Facilities – Access for Off-Street Parking Facilities	No more than one curb cut per lot for lots with less than one hundred feet (100') of frontage shall be allowed.	To waive the requirement for a dimensional variance and to allow the proposed Multifamily Development as shown on the Plans. The proposed Multifamily Development will have two curb cuts although the frontage is less than 100'. The second curb cut will be for emergency vehicles only and was requested by City officials.

	<u>Section</u>	<u>Provision</u>	Requested Exemption/Exception/Waivers
14.	§6.43.4(c) – Design and Maintenance of Off-Street Parking Facilities – Driveways	Grade and design of driveway shall provide a clear view to the driver of any car exiting from the facility, or traffic on the street and of pedestrians.	Due to the request from the abutters to the south, the proposed Multifamily Development includes a fence that may compromise the clear view from the driveway to Massachusetts Avenue when looking south. To waive the requirement for a variance and to allow the proposed Multifamily Development as shown on the Plans.
15.	§6.44.1(a) and (b) – Design and Maintenance of Off- Street Parking Facilities – Setbacks	No on grade open parking space shall be located within 10' of that portion of a building wall containing windows of habitable or occupiable rooms at basement or first story.	To waive the requirement for a dimensional variance and to allow the proposed Multifamily Development as shown on the Plans, including the location of the proposed parking spaces.
		No on grade open parking space or driveway shall be located within 5' of any side or rear property line.	To waive the requirement for a dimensional variance and to allow the proposed Multifamily Development as shown on the Plans, including the location of the proposed parking spaces.
16.	§6.104 and §6.105	Bicycle Parking requirements	To waive the specific requirements regarding number of bicycle parking spaces, location of said spaces and design/configuration of said spaces, all as shown on the Plans.
			A Comprehensive Permit may provide all local permits and approvals per M.G.L. c. 40B.
17.	§8.22.2 - Nonconformance	Changes, extensions or alterations to pre-existing nonconforming structures requires Special Permit.	In the event any of the proposed changes to the pre- existing nonconforming structures could be altered or enlarged pursuant to Section 8.22.2(c), to waive the requirement for a Special Permit and to allow the Board of Zoning Appeal to grant all necessary relief for the proposed Multifamily Development.
			A Comprehensive Permit may provide all local permits and approvals per M.G.L. c. 40B.
18.	Article 22 – Sustainable Design and Development	Requires specific narrative of each LEED requirement.	To allow the Applicant to submit a LEED checklist without specific narratives for each requirement.
L			

# **MUNICIPAL CODE**

	Section	<u>Provision</u>	Requested Exemption/Exception/Waivers and Notes
1.	Chapter 12.04.020 - Street Numbers	The City Council shall assign numbers to houses.	To waive the requirements of this provision of the Municipal Code so that no separate approval is required from the City Council. To allow the Board of Zoning Appeals to delegate the task of assigning house number(s) for the proposed Multifamily Development to the Building Department, to be completed prior to issuance of Certificates of Occupancy. A Comprehensive Permit may provide all local permits and approvals per M.G.L. c. 40B.
2.	Chapter 12.12.010 – Street Excavations	No excavation in a public way or disturbance of any sidewalk without a license from the Superintendent of Streets or approval from the City Council.	To waive the requirements of this provision of the Municipal Code so that no separate approval is required from the Superintendent of Streets and/or the City Council. To allow the Board of Zoning Appeals to allow any necessary excavation or disturbance of any public way or sidewalk needed for the construction and operation of the Multifamily Development, as shown on the Plans. A Comprehensive Permit may provide all local permits and approvals per M.G.L. c. 40B.
3.	Stretch Energy Code - Chapter 51, Section N1106.1	Stretch Energy Code as adopted by the City of Cambridge requires compliance with specific Energy Rating Indexes.	To exempt the existing structures from the requirements of the Stretch Energy Code.  To waive the requirements of this provision to allow the proposed Multifamily Development to apply the requirements of LEED New Construction Version 4.

### **MEMORANDUM**

TO:

Mr. Jason Korb

Sean Hope, Esq.

CC HRE 1791 Mass Ave Tenant LLC

c/o Capstone Communities LLC

1155 Walnut Street #31

Newton Highlands, MA 02461

FROM: F. Giles Ham, P.E. and

Jennifer Conners

Vanasse & Associates, Inc.

35 New England Business Center Drive

FGX

Suite 140

Andover, MA 01810

(978) 474-8800

DATE:

October 31, 2017

RE:

7760 - Cambridge-MA

SUBJECT:

Parking and Traffic Assessment - Proposed Residential Development

1791 Massachusetts Avenue, Cambridge, Massachusetts

Vanasse & Associates, Inc. (VAI) has completed a Parking and Traffic Assessment of a proposed 40-unit 100% affordable residential development located at 1791 Massachusetts Avenue in Cambridge, Massachusetts (Project). Contained within this memorandum is a parking supply and demand analysis within a quarter mile radius of site, estimated trip generation by mode split and a recommended a Travel Demand Management plan (TDM) for the proposed project.

#### PARKING SUPPLY AND DEMAND ANALYSIS

A comprehensive field inventory of the existing parking supply within approximately a quarter-mile radius of the Project was conducted in October 2017. Figure 1 depicts the study area. The field inventory consisted of on-street parking by quantity and type (handicapped, permit only and regulations). In conducting the parking analysis, the study area was subdivided into nineteen (19) distinct parking zones, west and east of Massachusetts Avenue, in order to identify parking trends occurring within the study area. Figure 2 identifies the total parking supply in the area which totals 1,001 parking spaces. Figure 3 depicts the residential permit parking spaces only which consists of 471 spaces west of Massachusetts Avenue and 356 spaces east of Massachusetts Avenue.

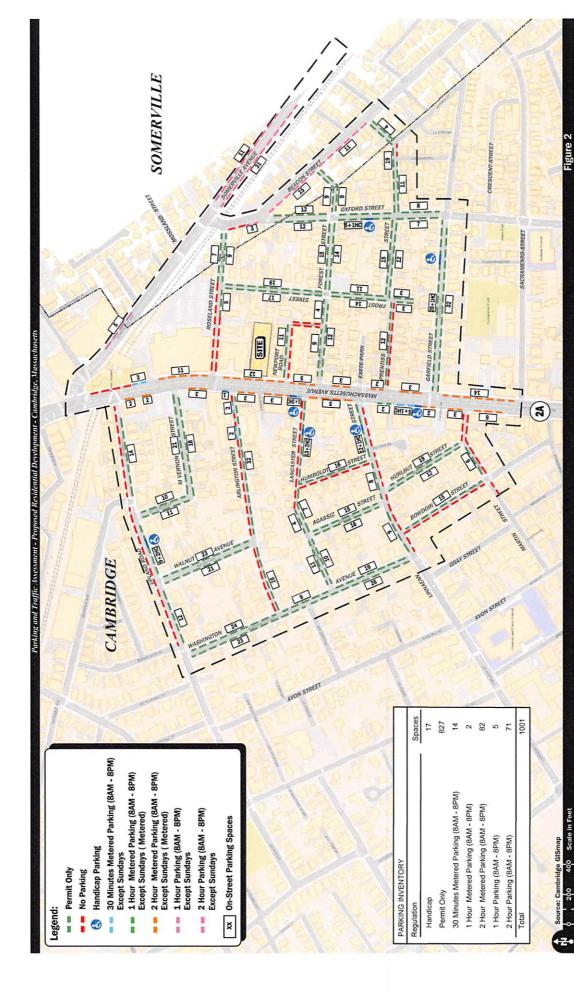
In order to determine the availability of parking spaces, a parking demand survey was conducted during a typical weekday (October 17, 2017) between the hours of 10:30 AM and 9:00 PM and again at 4:00 AM. The parking observations were completed in 90-minute intervals during each observation period and identified the number of vacant spaces within the parking survey area. Table 1 and Figure 4 summarize the parking demand observations for the available resident parking.





Vanasse & Associates, Inc.

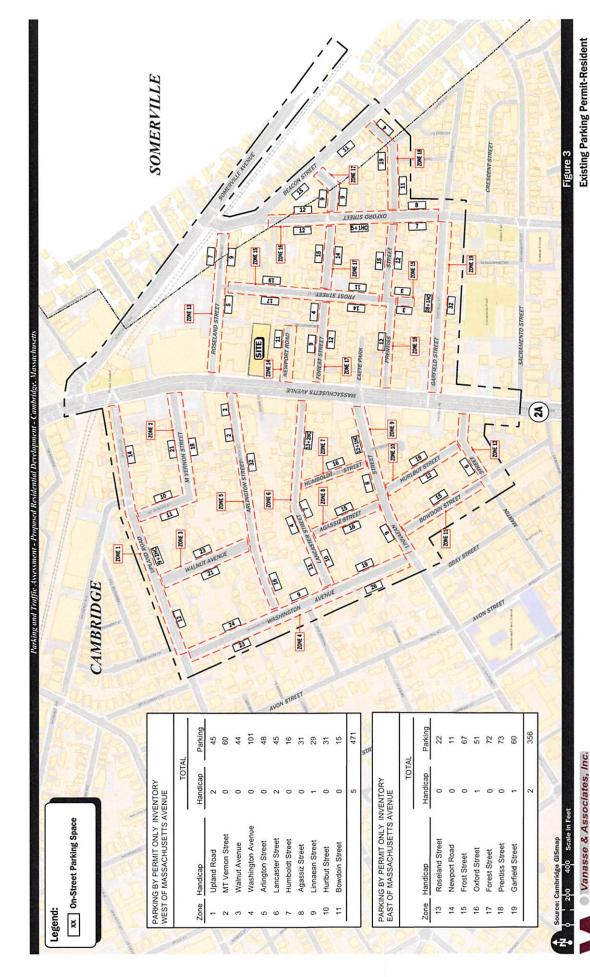
Copyright © 2017 by VAI. All Rights Reserved.



**Existing Parking Supply** 

Transportation Er

Vanasse & Associates, Inc.
Transportation Engineers & Planners



**Existing Parking Permit-Resident** 

242



# Figure 4

Parking Analysis Tuesday, October 17, 2017

Table 1 CAMBRIDGE PARKING DEMAND OBSERVATIONS OCTOBER 17, 2017

				Vaca	nt Spa	ces						
	Zone	Location	Parking Supply	10:30 AM	12:00 PM	1:30 PM	3:00 PM	4:30 PM	6:00 PM	7:30 PM	9:00 PM	4:00 AM
	1	Upland Road	45	4	7	7	6	8	7	2	2	9
	2	MT Vernon Street	60	2	2	8	4	12	9	0	9	10
۵	3	Walnut Avenue	44	12	7	4	6	6	4	3	6	9
l nue	4	Washington Avenue	101	40	58	51	63	46	47	36	39	42
¥	5	Arlington Street S	48	16	17	16	13	9	9	9	4	4
tts	Washington Avenue  Washington Avenue  Arlington Street S  Lancaster Street  Humboldt Street  Agassiz Street  Linnaean Street  Hurlbut Street  Bowdoin Street  Martin Street  Martin Street		45	12	10	16	18	17	20	13	15	14
l ase	7	Humboldt Street	16	3	6	2	4	3	0	1	2	2
ach	8	Agassiz Street	31	10	6	6	3	14	9	3	4	1
lass	9	Linnaean Street	29	16	14	12	13	12	12	8	11	8
≥ ≥	10	Hurlbut Street	31	10	4	7	3	6	2	1	3	2
stc	11	Bowdoin Street	15	15	15	15	6	4	3	1	0	2
× ×	12	Martin Street	6	0	1	1	2	1	1	0	2	1
SUBTOTA	L		471	140	147	145	141	138	123	77	97	104
etts	13	Roseland Street	22	18	18	11	6	7	1	2	14	14
)snc	14	Newport Road	11	3	7	3	8	5	2	1	1	2
sact	15	Frost Street	67	12	21	11	13	22	8	10	9	5
of Massachusetts ue	16	Oxford Street	51	25	23	28	23	24	27	20	13	7
_ ~ o	17	Forest Street	72	20	13	13	24	23	18	10	12	5
East of Avenue	18	Prentiss Street	73	15	20	20	21	18	15	10	8	6
East Aven	19	Garfield Street	60	19	9	14	16	22	13	9	15	21
SUBTOTA	L		356	112	111	100	111	121	84	62	72	60
TOTAL			827	252	258	245	252	259	207	139	169	164

As shown in Table 1 and Figure 4 the peak hour demand occurs at 7:30 PM when 77 spaces were vacant west of Massachusetts Avenue and 62 spaces were vacant east of Massachusetts Avenue. In total 139 spaces were available at 7:30 PM.

The Project has proposed only 3 handicap spaces on-site and all other parking will be on-street. By not providing parking, the Project impact will be minimized as auto ownership will be discouraged. Auto ownership is expected at 0.50 vehicles per unit or 20 vehicles. Zoning requires one space per unit. Typical residential peak parking occurs after 10:00PM. Based upon the above, there is more than adequate on-street parking to accommodate the Project.



#### **PROPOSED SITE TRIP GENERATION**

Traffic volumes expected to be generated by the Project were determined by using the ITE *Trip Generation*<sup>1</sup> manual and utilized Land Use Code (LUC 230), Apartment, with 40 units. It is expected that a significant portion of the residents of the Project will utilize alternative modes of transportation other than automobiles. Based upon the U.S. Census the total mode split of the Project is estimated as follows: 50 percent automobile trips; 21 percent transit; 21 percent pedestrian; 8 percent bicycle/other trips.

The Project trip generation by mode is summarized in Table 2.

Table 2
PROJECT TRIP GENERATION SUMMARY

					Person Tr	rips			
Time Period/Direction	Vehicle Trips <sup>a</sup> (A)	Vehicle Occupancy Rate <sup>b</sup> (B)	Person Trips (C = A*B)	Transit Trips <sup>c</sup>	Walk Trips <sup>d</sup>	Bicycle/ Others Trips <sup>e</sup>	Total Person Trip (D)	Auto Person Trips (E=C-D)	New Vehicle Trips (F=E/B)
Average Weekday Daily:	262	1.08	282	59	59	23	141	141	132
Weekday Morning Peak Hour: Entering Exiting Total	5 15 20	1.08 1.08 1.08	5 <u>16</u> 21	1 <u>3</u> 4	1 <u>3</u> 4	0 <u>1</u>	2 <u>7</u> 9	3 9 12	3 <u>8</u> 11
Weekday Evening Peak Hour: Entering Exiting Total	16 10 26	1.08 1.08 1.08	17 <u>11</u> 28	4 2 6	4 2 6	1 1 2	9 <u>5</u> 14	8 6 14	7 6 13

<sup>\*</sup>Based on ITE LUC 220 Apartments, for 40 units.

As can be seen in Table 2, the Project is expected to generate approximately 132 new vehicle trips on an average weekday (66 entering/66 exiting), with approximately 11 new vehicle trips (3 entering/8 exiting) expected during the weekday morning peak-hour. During the weekday evening peak hour, the Project is expected to generate approximately 13 new vehicle trips (7 entering/6 exiting).



<sup>&</sup>lt;sup>b</sup>Source: United States Census 2000

Estimated 21 percent of total person trips.

dEstimated 21 percent of total person trips.

Estimated 8 percent of total person trips.

<sup>&</sup>lt;sup>1</sup>Trip Generation, 10th Edition; Institute of Transportation Engineers; Washington, DC; 2017.

#### TRANSPORTATION DEMAND MANAGEMENT (TDM)

Reducing the amount of traffic generated by the Project is an important component of the development plan. The goal of the TDM plan is to reduce the use of Single Occupant Vehicles by encouraging car/vanpooling, bicycle commuting, the use of public transportation and pedestrian travel. The following measures will be implemented as a part of the proposed project management team in an effort to reduce the number of vehicle trips generated:

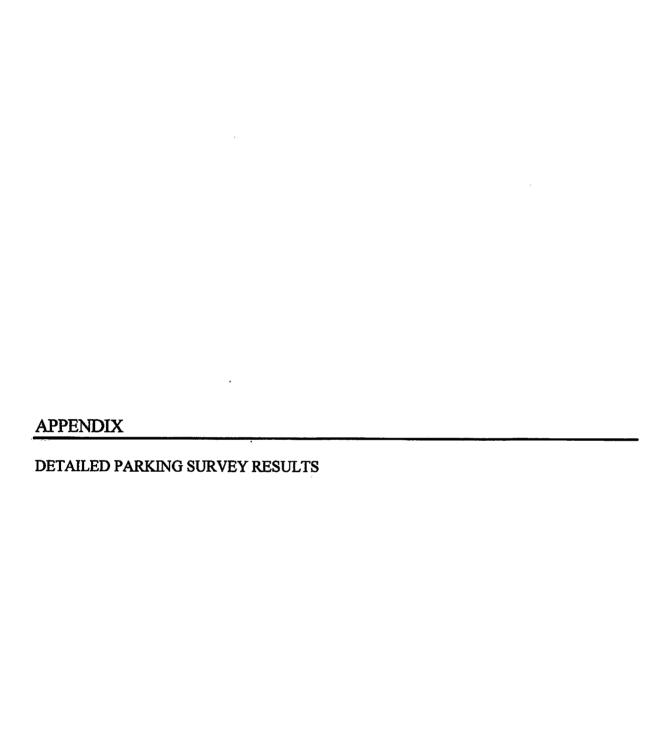
- In order to encourage the use of public transportation, the property management team will make available public transportation schedules, which will be posted in a centralized location for residents.
- In order to encourage car/vanpooling, the property management team will coordinate with MassRIDES and the Charles River Transportation Management Association (CRTMA) to identify car/vanpool resources that may be available to residents. This information will be posted in a centralized location.
- The property management team will investigate joining the CRTMA. The CRTMA could provide a ridematching program among the residents.
- The property management team will provide information on available pedestrian and bicycle facilities in the vicinity of the project site. This information will be posted in a centralized location.
- Bicycle racks and a bicycle "Fix-it" station will be provided on-site.
- Annually, upon initial move-in and lease renewal, residents will be offered the choice of: (1) annual HUBWAY membership (including one-time discounted helmet through Hubway), (2) \$90 credit for ride share service; (3) 1-month adult MBTA Monthly LinkPass, and/or (4) 3-month Student or Senior Monthly LinkPass. This will be provided PER RESIDENT (not per household) on an annual basis.

The above strategies will encourage non-auto travel by the residents.

#### **SUMMARY**

In summary, a detailed parking survey was completed in the area of the Project and based upon this data it can be concluded that there is more than sufficient availability of on-street parking to accommodate the Project. The Project proponent is committed to implementing a Travel Demand Management plan which promotes alternatives modes of transportation and will minimize the Project's impact on available on-street parking and traffic in the area.





**Existing Parking Supply** 

Copyright @ 2017 by VAI. All Rights Reserved.

Vanasse & Associates, Inc.

- 1 Permit Only
- 30 Minuts Metered Parking (BAM 8PM) Except Sundays
   1 Hour Metered Parking (BAM 8PM) Except Sundays
- 2 Hour Metered Paring (BAM SPM) Except Sundays
  3 IO Minuts Parking (BAM BPM) Except Sundays
  5 I Hour Parking (BAM BPM) Except Sundays
  7 I Hour Parking (BAM BPM) Except Sundays
  7 Hour Parking (BAM BPM) Except Sundays

## **PARKING SUPPLY**

Vanasse & Associates, Inc. (VAI) Tuesday, October 17, 2017

	7 2 Hotel Parently (south - 67m) Except Surpays					10:30 AM		РМ	1:30 P	M	3:00 P	M	4:30 P	M	6:00 PM		7:30 PM		9:00 PM		4:00 AM	
			Total		Space	es	Space	es	Space	es	Space	es	Space	es	Space	:s	Space	es .	Space	es	Space	es
Zone	Location	н.с	Parking	Regulation	Vacant	н.с	Vacant	н.с	Vacant	н.с	Vacant	н.с	Vacant	н.с	Vacant	н.с	Vacant	н.с	Vacant	н.с	Vacant	н.с
1	Massachussets Avenue E	0	3	2	3	0	2	0	2	0	2	0	3	0	1	0	1	0	3	0	3	0
2	Massachussets Avenue E	0	11	4	2	0	2	0	2	0	1	0	3	0	0	0	0	0	6	0	10	0
3	Massachussets Avenue E	0	12	4	3	0	0	0	4	0	2	0	3	0	0	0	1	0	10	0	12	0
4	Massachussets Avenue E	0	5	4	0	0	0	0	0	0	0	0	2	0	0	0	0	0	2	0	4	0
5	Massachussets Avenue E	0	5	4	1	0	0	0	1	0	1	0	2	0	0	0	1	0	2	0	5	0
6	Massachussets Avenue E	0	3	4	2	0	1	0	0	0	0	0	1	0	0	0	0	0	1	0	2	0
7	Massachussets Avenue E	0	14	4	6	0	5	0	6	0	3	0	2	0	2	0	0	0	1	0	14	0
8	Massachussets Avenue W	0	6	4	1	0	1	0	2	0	4	0	2	0	0	0	0	0	1	0	6	0
9	Massachussets Avenue W	1	5	4	1	1	0	0	1	0	2	0	1	0	1	1	0	0	0	1	4	1
10	Massachussets Avenue W	0	5	2	1	0	1	0	3	0	2	0	2	0	0	0	0	0	1	0	5	0
11	Massachussets Avenue W	0	2	3	1	0	1	0	1	0	2	0	1	0	1	0	0	0	0	0	2	0
12	Massachussets Avenue W	0	6	4	0	0	2	0	0	0	2	0	0	0	0	0	0	0	1	0	6	0
13	Massachussets Avenue W	1	1	2	1	0	1	0	1	0	1	0	1	0	0	0	0	1	1	1	1	0
14	Massachussets Avenue W	0	9	4	1	0	1	0	0	0	1	0	1	0	0	0	0	0	0	0	6	0
15	Massachussets Avenue W	0	1	2	1	0	0	0	1	0	1	0	0	0	0	0	0	0	0	0	1	0
16	Massachussets Avenue W	0	2	4	0	0	0	0	1	0	0	0	0	0	0	0	0	0	0	0	2	0
17	Massachussets Avenue W	0	4	4	2	0	0	0	2	0	0	0	1	0	0	0	0	0	1	0	3	0
18	Upland Road S	0	14	1	0	0	1	0	0	0	0	0	3	0	2	0	0	0	0	0	3	0
19	Upland Road S	2	19	1	1	0	1	1	1	0	3	1	1	2	0	2	1	2	0	2	3	1
20	Upland Road S	0	12	1	3	1	5	0	6	0	3	0	4	0	5	0	1	0	2	0	3	0
21	MT Vernon Street N	0	21	1	0	0	2	0	3	0	3	0	5	0	3	0	0	0	6	0	4	0
22	MT Vernon Street E	0	10	1	0	0	0	0	0	0	0	0	1	0	2	0	0	0	2	0	3	0
23	MT Vernon Street S	0	18	1	1	0	0	0	3	0	0	0	5	0	3	0	0	0	1	0	3	0
24	MT Vernon Street W	0	11	1	1	0	0	0	2	0	1	0	1	0	1	0	0	0	0	0	0	0
25	Walnut Avenue E	0	23	1	10	0	4	0	3	0	5	0	5	0	3	0	2	0	6	0	7	0
26	Walnut Avenue W	0	21	1	2	0	3	0	1	0	1	0	1	0	1	0	1	0	0	0	2	0
27	Washington Avenue E	0	24	1	19	0	19	0	18	0	19	0	11	0	14	0	14	0	15	0	17	0
28	Washington Avenue E	0	9	1	7	0	9	0	7	0	7	0	6	0	6	0	3	0	3	0	3	0
29	Washington Avenue E	0	19	1	2	0	7	0	5	0	7	0	5	0	5	0	1	0	1	0	2	0
30	Washington Avenue W	0	26	1	6	0	9	0	8	0	15	0	12	0	11	0	5	0	9	0	7	0
31	Washington Avenue W	0	23	1	6	0	14	0	13	0	15	0	12	0	11	0	13	٥	11	0	13	0
32	Arlington Street N	0	4	2	4	0	4	0	2	0	3	0	4	0	3	0	2	0	2	0	2	0
33	Arlington Street S	0	32	1	6	0	5	0	6	0	5	0	3	0	0	0	3	0	0	0	0	0
34	Arlington Street S	0	16	1	10	0	12	0	10	0	8	0	6	0	9	0	6	0	4	0	4	0
35	Lancaster Street N	0	4	1	0	0	0	0	2	0	2	0	2	0	2	0	0	0	0	0	0	0
36	Lancaster Street N	0	11	1	5	0	4	0	4	0	6	0	6	0	8	0	7	0	8	0	7	0
37	Lancaster Street S	0	10	1	5	0	3	0	6	0	5	0	5	0	5	0	3	0	3	0	3	0
38	Lancaster Street S	0	7	1	<u> </u>	0	0	0	2	0	2	0	1	0	2	0	2	0	3	0	2	0

- 1 Permit Cinhy

- 2 30 Minuts Metered Parking (BAM 8PM) Except Sundays
  3 1 Hour Metered Parking (BAM 8PM) Except Sundays
  4 2 Hour Metered Parking (BAM 8PM) Except Sundays

- Nour Perking (BAM BPM) Except Sundays
   Hour Perking (BAM BPM) Except Sundays
   Hour Perking (BAM BPM) Except Sundays
   Hour Perking (BAM BPM) Except Sundays

# **PARKING SUPPLY**

Vanasse & Associates, Inc. (VAI) Tuesday, October 17, 2017

/ 2 mour raising journey arm/ saccht someths			10:30 AM		12:00 PM		1:30 PM		3:00 P	M	4:30 PM		6:00 PM		7:30 PM		9:00 PM		4:00 A	M		
			Total	tal		es	Space	25	Space	:S	Space	2S	Space	es e	Space	25	Spaces		Spaces		Spaces	
Zone	Location	н.с	Parking	Regulation	Vacant	н.с	Vacant	н.с	Vacant	н.с	Vacant	н.с	Vacant	н.с	Vacant	н.с	Vacant	н.с	Vacant	н.с	Vacant	н.с
39	Lancaster Street S	2	13	1	2	0	3	0	2	1	3	1	3	1	3	0	1	0	1	0	2	0
40	HumBoldt Street E	0	16	1	3	0	6	0	2	0	4	0	3	0	0	0	1	0	2	0	2	0
41	Agassiz Street E	0	15	1	5	0	4	0	5	0	2	0	6	0	6	0	1	0	2	0	1	0
42	Agassiz Street W	0	16	1	5	0	2	0	1	0	1	0	8	0	3	0	2	0	2	0	0	0
43	Linnaean Street N	1	12	1	5	0	1	0	1	0	5	0	2	0	4	0	0	0	3	0	1	0
44	Linnaean Street N	0	8	1	2	0	4	0	2	0	1	0	1	0	0	0	0	0	2	0	1	0
45	Linnaean Street N	0	9	1	9	0	9	0	9	0	7	0	9	0	8	0	8	0	6	0	6	0
46	<b>Hurlbut Street E</b>	0	19	1	7	0	2	0	5	0	1	0	4	0	0	0	0	0	2	0	1	0
47	Huribut Street W	0	12	1	3	0	2	0	2	0	2	0	2	0	2	0	1	0	1	0	1	0
48	Bowdoin Street	0	15	1	15	0	15	0	15	0	6	0	4	0	3	0	1	0	0	0	2	0
49	Martin Street N	0	6	1	0	0	1	0	1	0	2	0	1	0	1	0	0	0	2	0	1	0
50	Somerville Avenue N	0	5	6	1	0	2	0	2	0	2	0	2	0	1	0	5	0	5	0	5	0
51	Somerville Avenue N	0	11	7	1	0	4	0	3	0	6	0	6	0	11	0	8	0	9	0	9	0
52	Somerville Avenue S	0	31	7	5	0	8	0	10	0	8	0	7	0	11	0	10	0	13	0	13	0
53	Roseland Street N	0	7	1	7	0	7	0	3	0	1	0	2	0	0	0	0	0	3	0	4	0
54	Roseland Street S	0	9	1	9	0	9	0	3	0	1	0	1	0	1	0	2	0	5	0	4	0
55	Roseland Street S	0	6	1	2	0	2	0	5	0	4	0	4	0	0	0	0	0	6	0	6	0
56	Newport Road N	0	11	1	3	0	7	0	3	0	8	0	5	0	2	0	1	0	1	0	2	0
57	Frost Street W	0	17	1	1	0	2	0	1	0	1	0	4	0	0	0	0	0	2	0	1	0
58	Frost Street W	0	14	1	3	0	5	0	2	0	4	0	4	0	3	0	3	0	4	0	1	0
59	Frost Street W	0	3	1	2	0	2	0	2	0	1	0	1	0	2	0	1	0	1	0	1	0
60	Frost Street E	0	3	1	1	0	1	0	0	0	1	0	1	0	1	0	1	0	0	0	0	0
61	Frost Street E	0	11	1	3	0	5	٥	5	0	3	0	4	0	2	0	1	0	1	0	1	0
62	Frost Street E	0	19	1	2	0	6	0	1	0	3	0	8	0	0	0	4	0	1	0	1	0
63	Oxford Street W	0	3	7	0	0	0	0	0	0	0	0	0	0	0	0	0	0	0	0	0	0
64	Oxford Street W	0	12	1	3	0	2	0	2	0	2	0	2	0	6	0	3	0	2	0	0	0
65	Oxford Street W	1	5	1	4	0	5	0	3	0	3	1	5	0	3	0	2	0	11	0	1	0
66	Oxford Street W	0	7	1	5	0	1	0	6	0	4	0	3	0	3	0	2	0	2	0	1	0
67	Oxford Street E	0	8	1	3	0	5	0	7	0	6	0	7	0	6	0	6	0	7	0	4	0
68	Oxford Street E	0	7	1	5	0	5	0	2	0	3	0	4	0	2	0	0	0	0	0	0	0
69	Oxford Street E	0	12	1	5	0	5	0	8	0	5	0	3	0	7	0	7	0	1	0	1	0
70	Beacon Street W	0	15	7	4	0	2	0	2	0	1	0	2	0	2	0	4	0	3	0	4	0
71	Beacon Street W	0	11	7	3	0	4	0	6	0	6	0	1	0	0	0	3	0	1	0	2	0
72	Forest Street N	0	9	1	6	0	2	0	3	0	3	0	4	0	4	0	2	0	1	0	1	0
73	Forest Street N	0	15	1	3	0	1	0	3	0	4	0	5	0	5	0	2	0	2	0	1	0
74	Forest Street N	0	4	1	1	0	1	0	1	0	1	0	0	0	1	0	0	0	0	0	0	0
75	Forest Street N	0	9	1	1	0	1	0	1	0	1	0	1	0	1	0	1	0	1	0	0	0
76	Forest Street S	0	12	1	3	0	2	0	1	0	4	0	2	0	0	0	0	0	0	0	0	0

REGULATION LEGEND:

- 1 Permit Only
- 1 Permit Only
  2 30 Minuts Metered Parking (BAM BPM) Except Sundays
  3 1 Hour Metered Parking (BAM BPM) Except Sundays
  4 2 Hour Metered Parking (BAM BPM) Except Sundays
  5 30 Minuts Parking (BAM BPM) Except Sundays
  6 1 Hour Parking (BAM BPM) Except Sundays
  7 2 Hour Parking (BAM BPM) Except Sundays

# **PARKING SUPPLY**

Vanasse & Associates, Inc. (VAI) Tuesday, October 17, 2017

						10:30 AM		12:00 PM		1:30 PM		M	4:30 PM		6:00 PM		7:30 PM		9:00	M	4:00 AM	
			Total		Spac	es	Space	es	Space	Spaces		Spaces		Spaces		es	Spaces		Spaces		Spaces	
Zone	Location	н.с	Parking	Regulation	Vacant	н.с	Vacant	н.с	Vacant	н.с	Vacant	н.с	Vacant	н.с	Vacant	н.с	Vacant	н.с	Vacant	н.с	Vacant	н.с
77	Forest Street S	0	14	1	1	0	1	0	0	0	6	0	7	0	4	0	2	0	4	0	0	0
78	Forest Street S	0	9	1	5	0	5	0	4	0	5	0	4	0	3	0	3	0	4	0	3	0
79	Prentiss Street N	0	19	1	7	0	7	0	4	0	7	0	3	0	2	0	2	0	1	0	2	0
80	Prentiss Street N	0	15	1	0	0	1	0	1	0	1	0	2	0	2	0	2	0	1	0	0	0
81	Prentiss Street N	0	12	1	3	0	2	0	6	0	4	0	6	0	6	0	3	0	2	0	1	0
82	Prentiss Street S	0	15	1	2	0	5	0	3	0	2	0	0	0	1	0	0	0	0	0	0	0
83	Prentiss Street S	0	12	1	3	0	5	0	6	0	7	0	7	0	4	0	3	0	4	0	3	0
84	Garfield Street N	1	28	1	5	0	5	0	8	0	6	0	10	0	5	0	3	0	6	0	7	0
85	Garfield Street S	0	32	1	14	0	4	0	6	0	10	0	12	0	8	0	6	0	9	0	14	0
		9	1001		296	2	299	1	297	1	302	3	306	3	240	3	174	3	232	4	285	2