PERKINS — EASTMAN

TOBIN MONTESSORI AND VASSAL LANE UPPER SCHOOLS PROJECT

Human by Design

**JULY 2020** 

# COMMUNITY PRESENTATION



#### **AGENDA**

**COMMUNITY MEETING - JULY 2020** 

- Welcome
- Project Schedule
- COVID-19 impacts
  - Design
  - Traffic
- Parking Ramp & Site
- Building Interior
- Building Exterior



#### **SPEAKING TODAY**



Louis DePasquale Manager City of Cambridge



Lisa Peterson
Deputy City Manager
City of Cambridge



Sean O'Donnell
Principal
Perkins Eastman



Omar Calderon-Santiago
Principal
Perkins Eastman



Carolyn Day
Senior Associate
Perkins Eastman



Dan Arons
Principal
Perkins Eastman

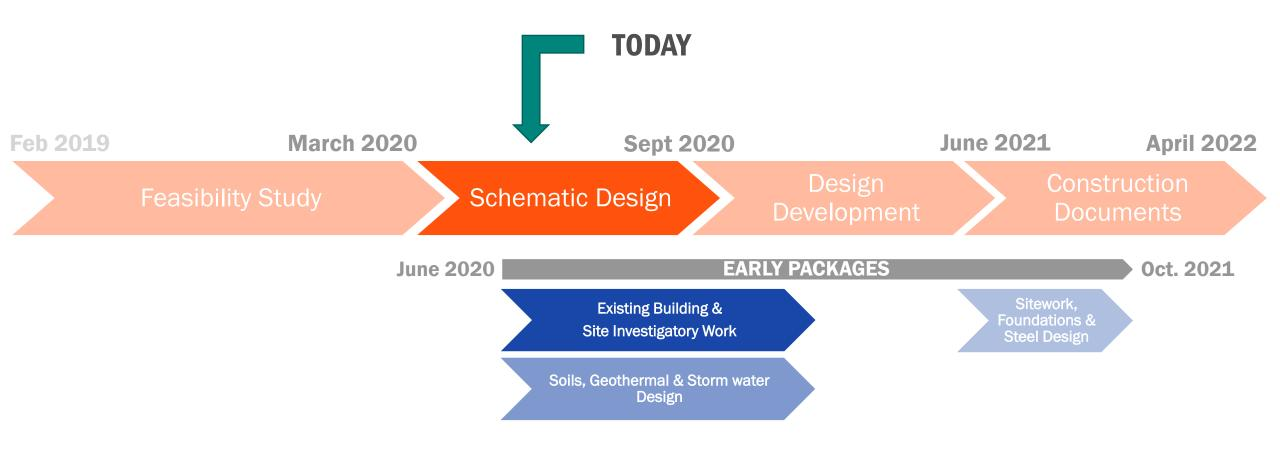


Kris Bradner
Principal
Traverse Landscape

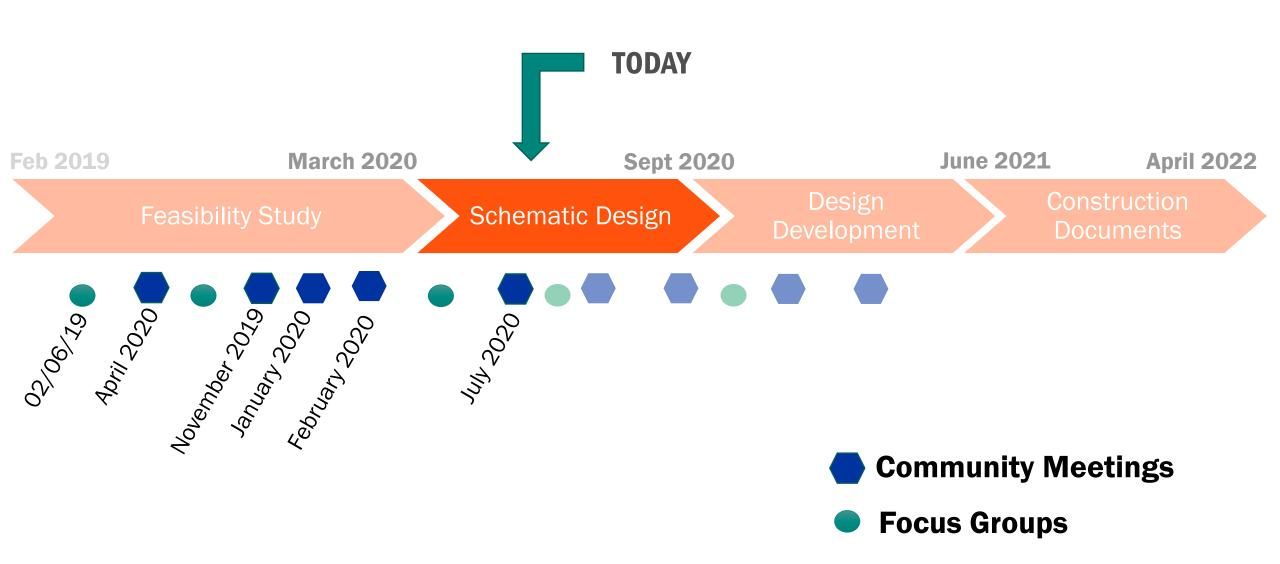
# SINGEWE LAST WET

## **CURRENT DESIGN SCHEDULE**

PROJECT PHASES



# CURRENT DESIGN SCHEDULE MEETINGS



# COVID-19 IMPACTS OVERVIEW

#### What has changed?

- Building will be occupied through the next school year
- Demolition and remediation will begin later, once school is vacated
- Revised plan for traffic studies
- Feasibility Study Report draft review was delayed, now complete

#### What hasn't changed?

- Building design schedule on track (construction schedule under review)
- Focus group meetings held with teachers
- Regular Programming and Building committee meetings continue

#### **DESIGN CONSIDERATIONS**

**COVID-19 IMPACTS** 



Building Ventilation



Air Filtration



Operable Windows



Material Selections



Touchless Technologies



Hand Washing Stations



Restroom Layouts



Student Traffic Flows

#### TRANSPORTATION ASSESSMENT

**COVID-19 IMPACTS** 

- Comprehensive analysis, working with Traffic, Parking & Transportation department
- Looks at existing infrastructure and anticipated impacts
- Includes vehicle, pedestrian, and bicycle access and circulation
  - Reduced traffic due to COVID-19 stay at home order
  - Alternative method uses anonymous cellphone location data collected previously





#### **TRAFFIC & PARKING**

WHAT NEEDS TO BE STUDIED


# Parking & Transportation Demand Management (PTDM) Plan

- National model, required when adding non-residential parking
- Looks to improve access, reduce congestion and reduce air pollution
- Goal to increase safety by promoting walking bicycling, and public transit

#### **Key Elements of PTDM include**

- Single-occupancy vehicle mode-share commitment
- Comprehensive Transportation Demand Management (TDM) measures
- Annual Single Occupancy Vehicle surveys
- Biennial car and bicycle counts
- Status of TDM measures

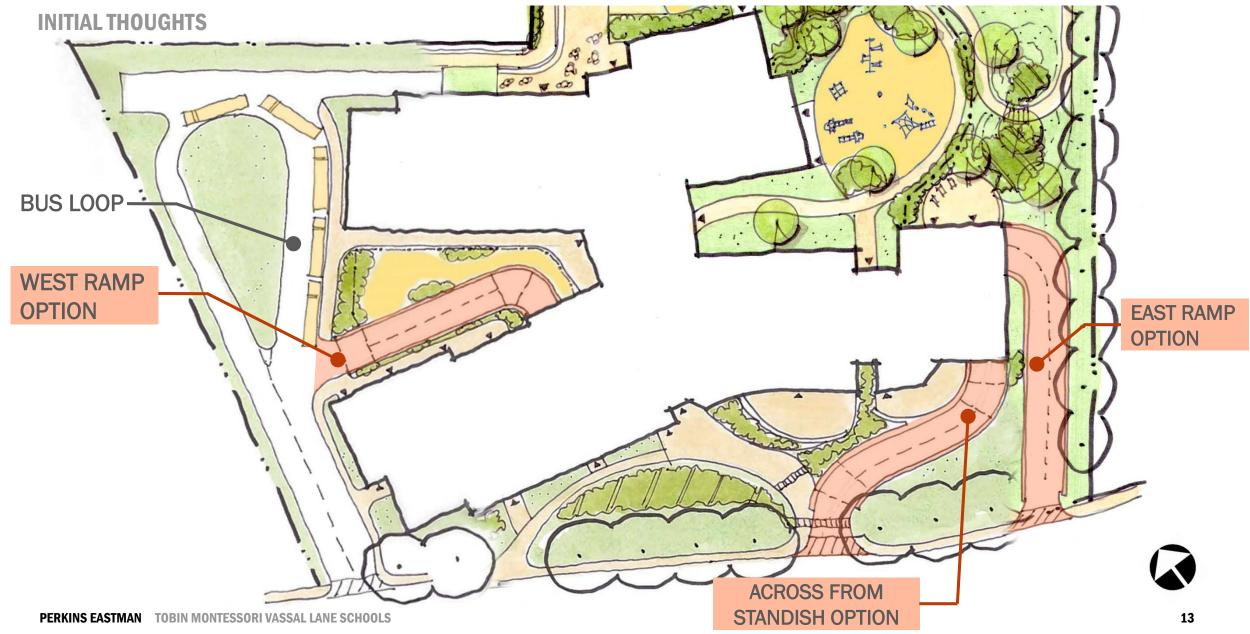
# SIE



#### **SITE PLAN**



#### **PARKING RAMP POSSIBILITIES**



#### **EAST RAMP**

#### Pros

- Separates buses and cars
- Vehicles are away from entrance
- No program compromises

#### Cons

- Closest to Alpine neighbors
- Requires tree removal
- Difficult left turn



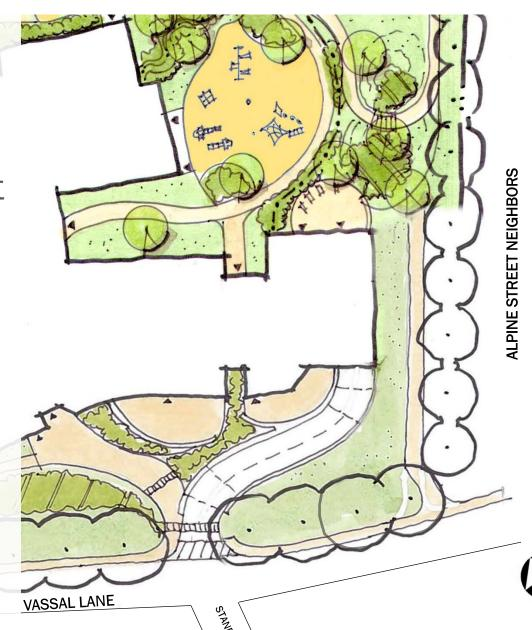
#### **ACROSS FROM STANDISH RAMP**

#### Pros

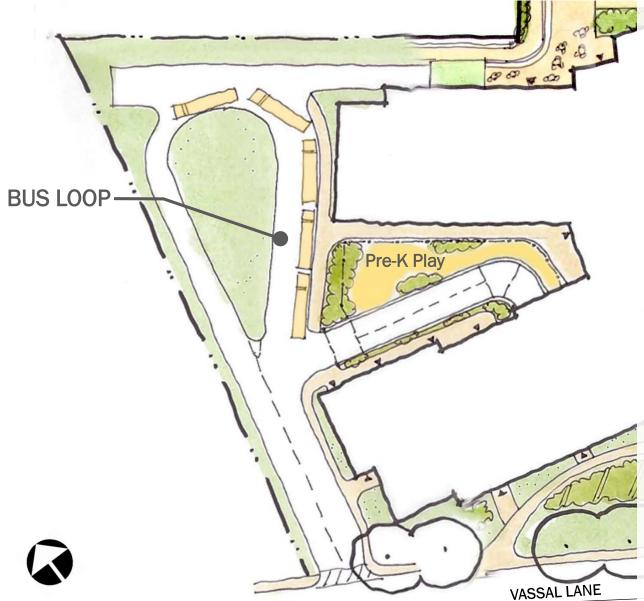
- Separates buses and cars
- Uses existing intersection & curb cut
- Preserves and protects trees
- Shape slows traffic
- More intuitive crossing

#### Cons

Divides green space



#### **WEST RAMP**



#### Pros


- One driveway on site
- Keeps traffic closer to Fresh Pond
- Uses existing curb cut

#### Cons


- Mixes buses and cars
- Reduces preschool playground
- Disconnects preschool classrooms from playground
- Difficult to fit with program

#### **SITE OPPORTUNITIES**

- Tree Preservation and Protection
- Importance of Tree Canopy
- PreservationPlan
- New Trees







#### **SITE PROGRAM ELEMENTS**

**RECREATIONAL AREAS** 











#### **SITE PROGRAM ELEMENTS**

**PLAYGROUNDS** 















#### **SITE PROGRAM ELEMENTS**

**OUTDOOR LEARNING/GARDENING** 













#### **SITE IDEAS PREVIEW**

- Storm water management as a learning tool
- Sustainable soils and biomass
- Engaging neighbors and community








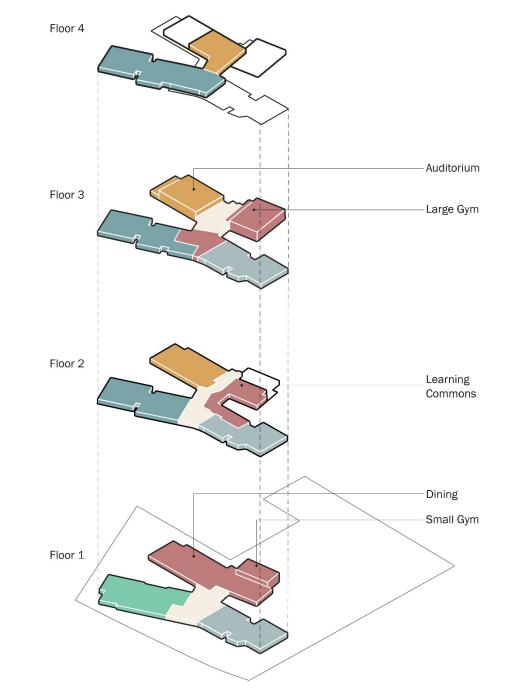








#### **STACKING DIAGRAM**



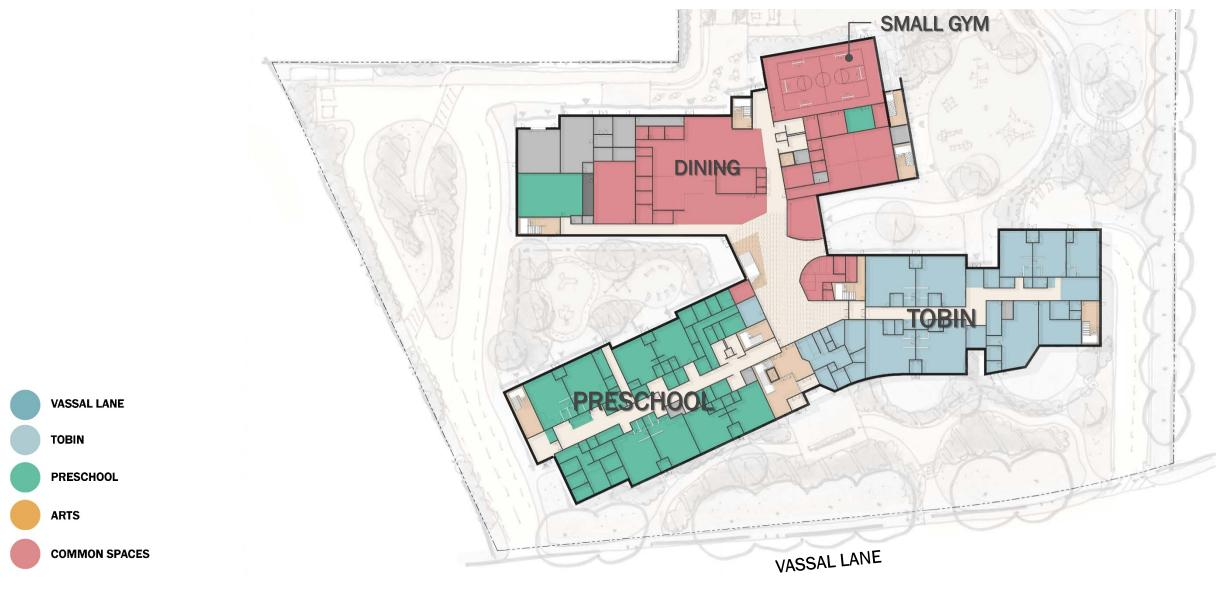
TOBIN PRESCHOOL

VASSAL LANE

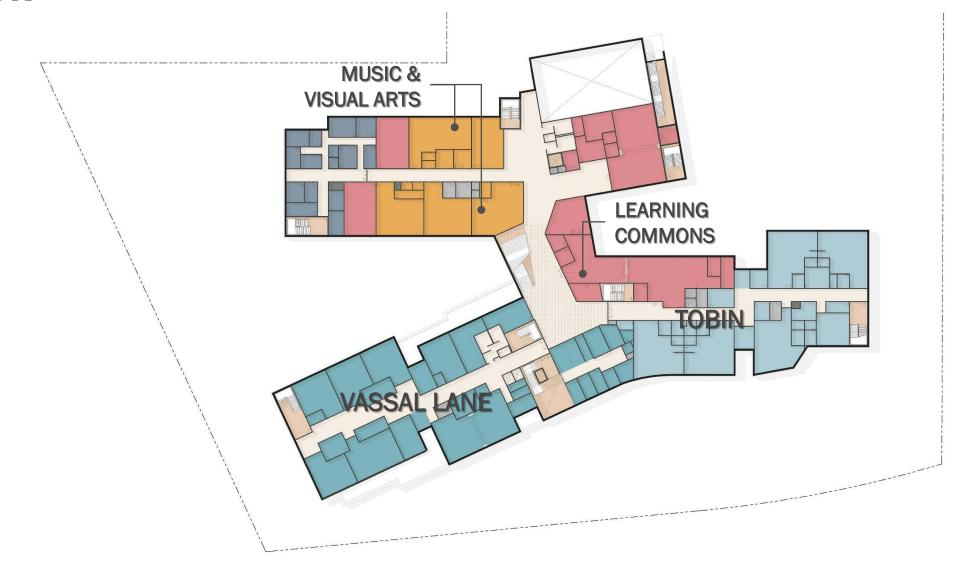
ARTS

COMMON SPACES

#### **FIRST FLOOR**



#### **SECOND FLOOR**



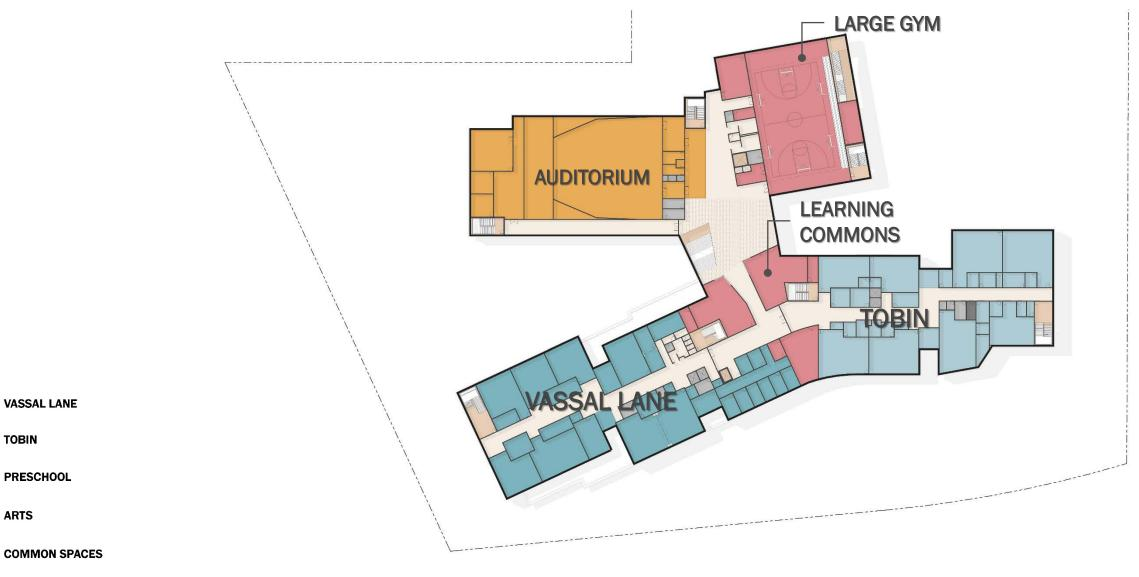
TOBIN
PRESCHOOL
ARTS

**COMMON SPACES** 

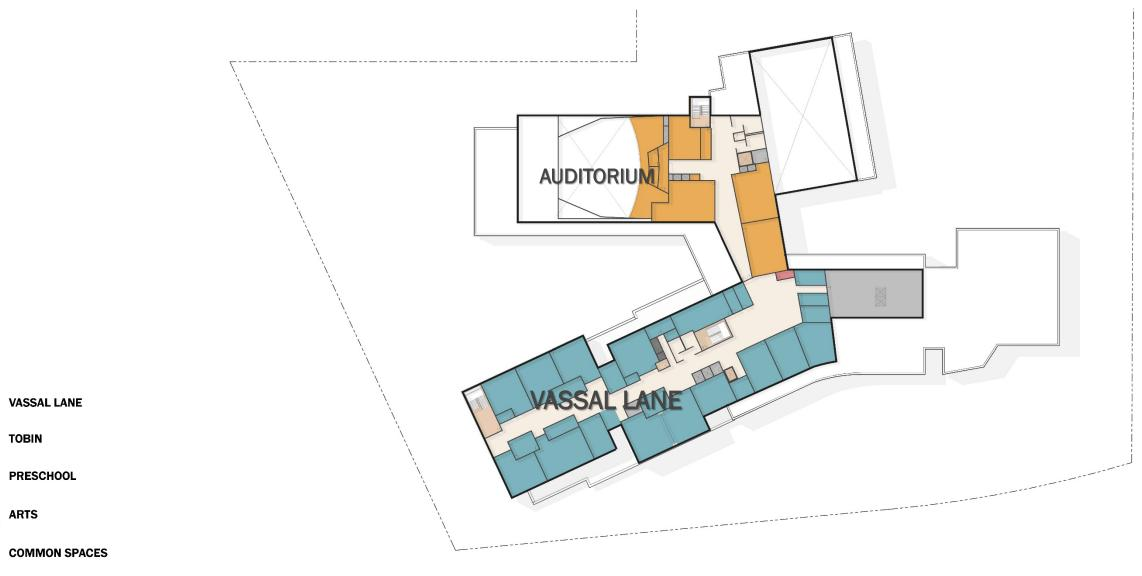
#### **THIRD FLOOR**

TOBIN

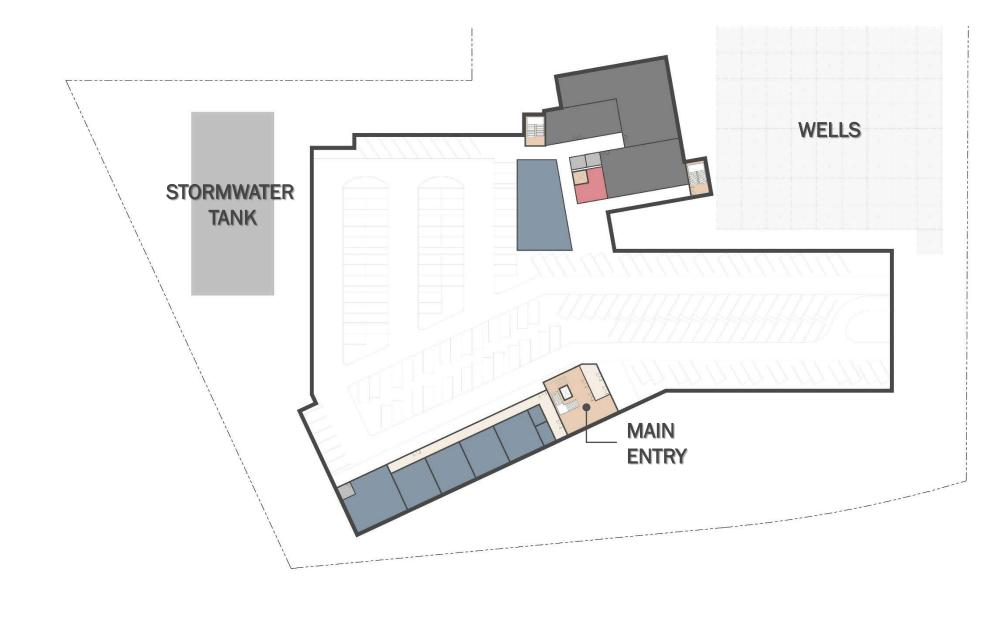
**ARTS** 



#### **FOURTH FLOOR**




### **GARAGE**



TOBIN
PRESCHOOL
ARTS

COMMON SPACES



SOLAR SHADING





ZERO ON-SITE GREENHOUSE GAS EMMISSION.



**ENERGY** 

RECOVERY

**SYSTEMS** 

MAXIMIZE ON-SITE



RENEWABLE

NET ZERO GOALS



LOW-FLOW **PLUMBING FIXTURES & HEAT PUMPS** 

**ON-SITE** STORMWATER **MANAGEMENT** 





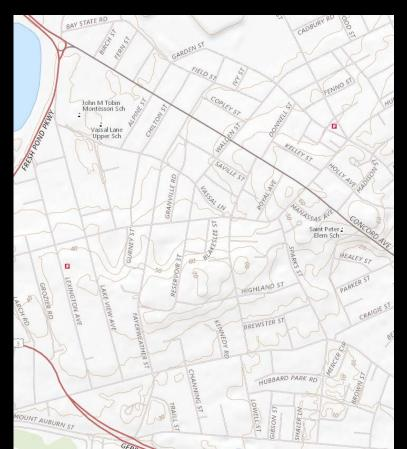


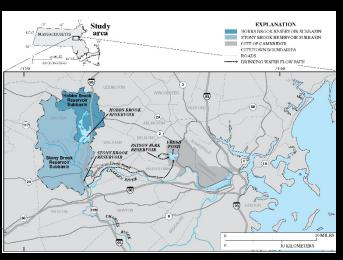


## **A BIT OF HISTORY**

**NATURAL HISTORY** 

The topography of the vicinity.

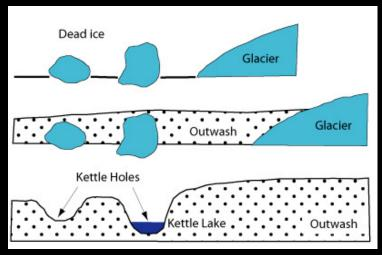




Fresh pond, a kettle lake left behind.



Artist depiction of the earth during the last ice age.



## **A BIT OF HISTORY**

#### **PATTERNS OF USE**

The site could have looked like this around the turn of the century. Drying brick sheds dotted the low lying, clay covered landscape.







Ballast brick.



The site was industrialized during the discovery of clay deposits.

## **A BIT OF HISTORY**

#### **MORE RECENT TRANSFORMATION**

Montessori students, agency and self guided inquiry using every available surface as a place for learning.







Illustrative image of a clay quarry.



Prior to "The Tobin" appearance on the site was used as a city waste site.





## **SOURCING THE MATERIALS**



- 1 Industrial past.
- 2 Materials "of the land"
- 3 A virgin landscape
- 4 Water resources







# **SOURCING THE MATERIALS**



- 1 Ultra high performance concrete panel horizontal
- 2 Regional stone
- 3 Ultra high performance concrete panel vertical
- 4 Masonry alternates







# **SITE PLAN**




## **AERIAL VIEW**



### **CONCEPT**

#### **RESPONSE TO NEIGHBORING SCALE**



ANIMATION FOUND IN COMMUNITY MEETING PRESENTATION VIDEO

# PV ROOF TRELLIS



- Bloomberg Center, Cornell
  Tech Campus NYC
- Bloomberg Center, Cornell
  Tech Campus NYC
- Tata Innovation Center, Cornell
  Tech Campus NYC
- Bloomberg Center, Cornell
  Tech Campus NYC



We are finding that by targeting an efficient, low energy utilization combined with 100,000 sf of solar panels, zero net energy is within what is possible on the site.



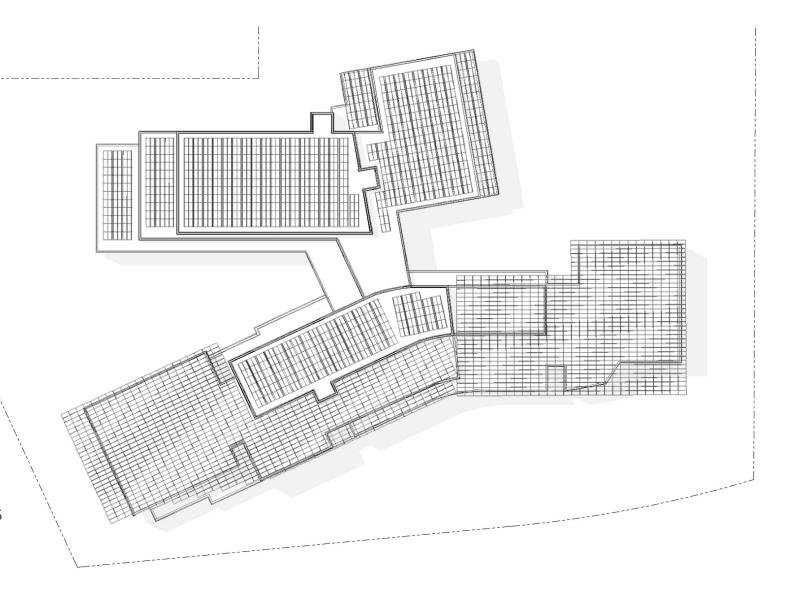


### **ROOF TOP**

#### **CURRENT GOAL - 65% BUILDING LOAD**

#### Solar Panel Summary -

- 41,700 SF of Solar Panels mounted on 5 degrees tilted continuous wing
- 28,500 SF of Solar Panels mounted on roof at 10 degrees east/west





## **EXTERIOR CONCEPTS**

**RESPONSIVENESS TO DAYLIGHT** 





### **SOLAR ANALYSIS**

**PROJECT GOALS** 



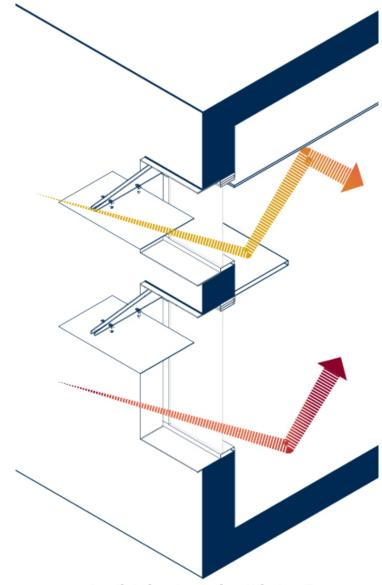
Annual Sunlight Exposure (ASE) **ASE** <10%

GLASS OVERALL 30%


≥ 300 lux < 300 lux










**Daylighting Analysis - Window Treatment** 











**CITY OF CAMBRIDGE** 

TOBIN MONTESSORI AND VASSAL LANE UPPER SCHOOLS PROJECT
JULY 2020

PERKINS— EASTMAN

Human by Design

COMMUNITY PRESENTATION

