


City of Cambridge Community Development Department

Development Log

July - September 2019



City of Cambridge Community Development Department Development Log April - June 2019



The Development Log provides an active record of large-scale development projects occurring in the City of Cambridge. The Log, updated on a quarterly basis, is distributed to City departments and the public to keep them posted of development progress, from permitting through construction to completion.

Criteria for inclusion in the Log include:

- Commercial projects totaling over 30,000 square feet;
- Any other commercial project that falls under the jurisdiction of the Incentive Zoning Ordinance;
- Any other commercial project that falls under the jurisdiction of the Parking and Transportation Demand Management Ordinance;
- Residential projects of eight or more units that are new construction or rehab/renovation projects that alter the existing use either by adding to or subtracting from the existing number of units or square footage;
- Any other residential project subject to the Inclusionary Zoning Ordinance;
- Municipal projects in which one or more City departments have an interest that is considered significant;
- Any project that has a significant impact on the neighborhood in which it is located.

Projects meeting the criteria are categorized by **Project Stage**, which include:

- *Permitting*: Project under review by Community Development and/or Board of Zoning Appeal.
- Permit Granted or As of Right: Development received Special Permit from the Planning Board or BZA, Comprehensive Permit, Large Project Review conducted with Community Development, or is As of Right.
- *Building Permit Granted*: Development received Building Permit for structure (foundation permit alone does not meet definition).
- *Complete*: Project received Certificate of Occupancy (CO) or Temporary CO.

Notes on other topics included in the Development Log:

- Address / Name: Includes the primary street address of the project and any name by which it is commonly known.
- Affordable Units: Number of affordable housing units included in the development. This value is not shown for developments with inclusionary housing units until the number of affordable units is determined, prior to issuance of a building permit. However the number of affordable units is included for city-financed developments both during the permitting process and while permitted and awaiting construction. "TBD" indicates that the number of affordable units is "to be determined".
- Gross Floor Area: Includes only the gross floor area of the project under development. Other gross floor area may exist on the parcel, in either existing or prospective buildings, that affects the floor-to-area ratio (FAR) reported.
- Neighborhood: Cambridge is divided into thirteen neighborhoods for planning purposes. For more information see: <u>http://www.cambridgema.gov/CDD/planud/neighplan.aspx</u>.
- Parking Spaces: Includes both on-site and off-site spaces assigned to uses found in the project; to avoid double counting on-site spaces assigned to projects reported elsewhere are reported under those projects. Where on-site parking is shared with other developments or parking associated with the project is located off-site additional information about parking is stated in the Notes field.
- *Permit Type*: refers to the type of development approval required:
 - Special Permit: Project required a special permit granted by the Planning Board.
 - *Board of Zoning Appeals*: Project requires a special permit and/or variance granted by the Board of Zoning Appeals.
 - *Comprehensive Permit*: Project permitted under Chapter 40B provisions for development of affordable housing.
 - Large Project Review: Projects subject to Large Project Review provisions in Article 19 of the Zoning Ordinance.
 - As of Right: Projects that do not require a major development approval and that otherwise meet the criteria for inclusion in the development Log.

- *Project Type:* refers to the type of construction called for by the project. Project Types include
 - o New Construction
 - *Alteration:* Includes the rehabilitation of an existing building.
 - o Addition
 - o *Alteration/Addition:* Combines alteration of an existing building with an addition.
 - *Change of Use:* Used where the a change of use requires a special permit, such as the repurposing of an existing building
 - *Master Plan:* Used for approved development that has not been allocated to a specific building.
- Zoning: Refers to the primary zoning under which the project is proceeding. For more information about zoning in Cambridge see: <u>https://www.cambridgema.gov/CDD/zoninganddevelopment/Zoning</u>

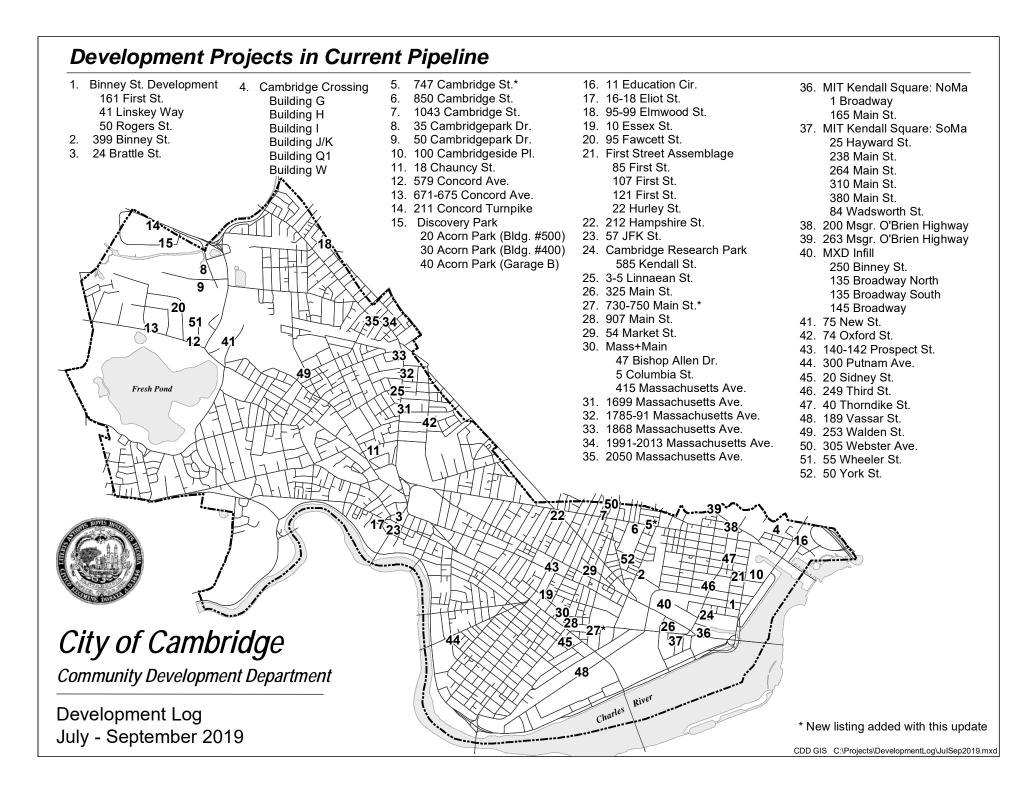
Disclaimer: All information that is presented here is accurate to the best of our knowledge at the time of publication. All information stated is subject to revision or retraction at any time.

This document is found at: https://www.cambridgema.gov/CDD/developmentlog

Both current and historical data about projects found in the Development Log are now available to the public in tabular format in the Planning section of the City's Open Data web site. You can view and search data without establishing an account. If you wish to save your work or make comments an account is required. With this edition of the Development Log there are five tables and two associated maps. "Current Edition" tables contain data from the projects listed in the most recent edition. The data in these tables will be changed each time the Log is updated. Note that there are two Current Edition tables, one with project level data and another enumerating individual uses by project. Each table has an associated map. To download a copy of the data found here visit the Planning Category of the City's Open Data Portal: https://data.cambridgema.gov/browse?category=Planning

Forward any questions or comments about the Development Log to:

Cliff Cook, Senior Planning Information Manager Cambridge Community Development Department 344 Broadway, Cambridge, MA 02139 Phone: (617) 349-4656 Fax: (617) 349-4669 E-mail: <u>ccook@cambridgema.gov</u>



Development Log - Project Summary

Project Stage: Permitting

Address / Name:	747 Cambridge	Street / Polish Club					Bldg. Permit:	N/A
Neighborhood:	Wellington Har	rington	Special Permit:	N/A	Lot Area (SF):	0	Gross Floor Area by	v Use (SF):
Developer:	747 Cambridge	St , LLC	All Housing Units:	9	Floor-Area Ratio:	0.00	Community	1,500
Permit Type:	Board of Zonin	g Appeals	Affordable Units:	TBD	Parking:	9	Center: Residential:	9,951
Project Type:	New Construct	ion	Zoning:	BA/C-1			Total GFA:	
Notes:	Includes demo	lition of current club	building.				Total GFA.	11,451
Subtotals:	All Units: 9	Parking Spaces:	9				Gross Floor Area b	y Use (SF):
							Community Center:	1,500

Total GFA: **11,451**

9,951

Residential:

A . I. I / N							
	135 Broadway North / MXD Infill					Bldg. Permit:	N/A
Neighborhood:	East Cambridge	Special Permit:	PB315	Lot Area (SF):	91,845	Gross Floor Area	by Use (SF):
Developer:	Boston Properties	All Housing Units:	70	Floor-Area Ratio:	6.27	Residential:	70,000
Permit Type:	Planning Board Special Permit	Affordable Units:	TBD	Parking:	See note	Retail:	1,300
Project Type:	New Construction	Zoning:	MXD			Total GFA:	71,300
Notes:	FAR for entire MXD Infill project. F Cambridge Center parking facilitie		rking space	es per unit from exi	sting		
Address / Name:	135 Broadway South / MXD Infill					Bldg. Permit:	N/A
Neighborhood:	East Cambridge	Special Permit:	PB315	Lot Area (SF):	91,845	Gross Floor Area	by Use (SF):
Developer:	Boston Properties	All Housing Units:	355	Floor-Area Ratio:	6.27	Residential:	350,000
Permit Type:	Planning Board Special Permit	Affordable Units:	TBD	Parking:	See note	Total GFA:	350,000
Project Type:	New Construction	Zoning:	MXD				
Notes:	FAR for entire MXD Infill project. F Cambridge Center parking facilitie		rking space	es per unit from exi	sting		
Address / Name:	Cambridge Crossing Remaining N	laster Plan				Bldg. Permit:	N/A
Neighborhood:	East Cambridge	Special Permit:	PB179	Lot Area (SF):	1,690,876	Gross Floor Area	by Use (SF):
Developer:	DivcoWest	All Housing Units:	1321	Floor-Area Ratio:	2.52	Mixed Use:	823,448
Permit Type:	Planning Board Special Permit	Affordable Units:	TBD	Parking:	See note	Office/R&D:	902,049
Project Type:	New Construction	Zoning: NP/PUD-	6/PUD-4A			Residential:	1,152,056
Notes:	FAR for Cambridge development	• •	•	-		Retail:	4,601
	Boston to be determined. Affordal determined.		n, parking	spaces, and retain	GFA LU DE	Total GFA:	2,882,154

Address / Name:	1043-1059 Cambridge Street / Univ	versity Monument Si	te			Bldg. Permit:	N/A
Neighborhood:	Wellington Harrington	Special Permit:	PB336	Lot Area (SF):	15,686	Gross Floor Area	by Use (SF):
Developer:	418 Real Estate	All Housing Units:	18	Floor-Area Ratio:	1.86	Residential:	24,892
Permit Type:	Planning Board Special Permit	Affordable Units:	TBD	Parking:	13	Total GFA:	24,892
Project Type:	New Construction	Zoning:	BA/C-2B				
Notes:	Incldues demolition of existing wa	arehouse and retail s	structures				
Address / Name:	50 Cambridgepark Drive					Bldg. Permit:	N/A
Neighborhood:	North Cambridge	Special Permit:	PB338	Lot Area (SF):	79,321	Gross Floor Area	by Use (SF):
Developer:	Hanover Company	All Housing Units:	294	Floor-Area Ratio:	3.95	Residential:	314,691
Permit Type:	Planning Board Special Permit	Affordable Units:	TBD	Parking:	188	Retail:	6,992
Project Type:	New Construction	Zoning:	O2-A/AOD-6			Total GFA:	321,683
Notes:	Includes 123,000 SF transfer of de additional 123 units. Existing strue						
Address / Name:	605-609 Concord Avenue / Concor	d Wheeler Phase II				Bldg. Permit:	N/A
Neighborhood:	Cambridge Highlands	Special Permit:	PB319	Lot Area (SF):	21,666	Gross Floor Area	by Use (SF):
Developer:	Acorn Holdings	All Housing Units:	49	Floor-Area Ratio:	2.66	Residential:	53,551
Permit Type:	Planning Board Special Permit	Affordable Units:	TBD	Parking:	68	Retail:	4,128
Project Type:	New Construction	Zoning:	BA/AOD-5			Total GFA:	57,679
Notes:	Includes demolition of existing ba commercial spaces.	nk branch building.	Parking comp	orises 49 residential	and 19		

Address / Name:	16-18 Eliot Street					Bldg. Permit:	N/A
Neighborhood:	West Cambridge	Special Permit:	PB300	Lot Area (SF):	6,964	Gross Floor Area	by Use (SF):
Developer:	16-18 Eliot LLC	All Housing Units	: 15	Floor-Area Ratio:	3.47	Residential:	11,935
Permit Type:	Planning Board Special Permit	Affordable Units:	TBD	Parking:	0	Total GFA:	11,935
Project Type:	Addition	Zoning:	BB/HSOD				
Notes:	FAR includes 12,262 SF of existin	g retail space not in	cluded in proj	ect area.			
Address / Name:	95-99 Elmwood Street					Bldg. Permit:	N/A
Neighborhood:	North Cambridge	Special Permit:	PB308	Lot Area (SF):	17,535	Gross Floor Area	by Use (SF):
Developer:	95-99 Elmwood Street LLC	All Housing Units	: 34	Floor-Area Ratio:	2.24	Residential:	35,294
Permit Type:	Planning Board Special Permit	Affordable Units:	TBD	Parking:	34	Retail:	480
Project Type:	New Construction	Zoning:	BA-2/NMAOD			Total GFA:	35,774
Notes:	Existing auto repair facility will be	demolished.					
Address / Name:	161 First Street / Binney St. Alexa	ndria Master Plan				Bldg. Permit:	N/A
Neighborhood:	East Cambridge	Special Permit:	PB243	Lot Area (SF):	40,000	Gross Floor Area	by Use (SF):
Developer:	Alexandria Real Estate	All Housing Units	None	Floor-Area Ratio:	3.75	Office/R&D:	30,087
Permit Type:	Planning Board Special Permit	Affordable Units:	None	Parking:	See note	Total GFA:	30,087
Project Type:	Alteration	Zoning:	IA-1/PUD-3A				
Notes:	18 parking spaces at 75/125 Binne Street, which will consist of a new			s. Shared site with	50 Rogers		

Address / Name:	22 Hurley Street / First Street Asse	emblage Parc	el C				Bldg. Permit:	N/A
Neighborhood:	East Cambridge	Special Pe	rmit: P	B231A	Lot Area (SF):	76,227	Gross Floor Area b	y Use (SF):
Developer:	Urban Spaces LLC	All Housing	g Units:	18	Floor-Area Ratio:	2.35	Residential:	18,502
Permit Type:	Planning Board Special Permit	Affordable	Units:	2	Parking:	See note	Total GFA:	18,502
Project Type:	New Construction	Zoning:	IA-1/BA/P	UD-4B				
Notes:	FAR includes earlier phases at 15 garage spaces and 23 surface spa				• ·	ase. 100		
Address / Name:	57 JFK Street						Bldg. Permit:	N/A
Neighborhood:	West Cambridge	Special Pe	rmit:	PB296	Lot Area (SF):	17,357	Gross Floor Area b	y Use (SF):
Developer:	Raj Dhanda	All Housing	g Units:	None	Floor-Area Ratio:	3.53	Office/R&D:	18,351
Permit Type:	Planning Board Special Permit	Affordable	Units:	None	Parking:	0	Total GFA:	18,351
Project Type:	Addition	Zoning:	BB	HSOD				
Notes:	FAR includes existing building no project to proceed.	t included in	project area.	Structu	ural work underway	to enable		
Address / Name:	3-5 Linnaean Street / Basement U	nits					Bldg. Permit:	N/A
Neighborhood:	Neighborhood 9	Special Pe	rmit:	PB329	Lot Area (SF):	24,153	Gross Floor Area b	y Use (SF):
Developer:	Wullow Land Corporation	All Housing	g Units:	5	Floor-Area Ratio:	2.10	Residential:	50,701
Permit Type:	Planning Board Special Permit	Affordable	Units:	TBD	Parking:	0	Total GFA:	50,701
Project Type:	Alteration	Zoning:	C-;	2/BA-2				
Notes:	Conversion of existing underutiliz building.	ed basement	space into h	ousing.	GFA includes entir	e existing		

Address / Name:	41 Linskey Way / Binney St. Alexa	ndria Master Plan				Bldg. Permit:	N/A
Neighborhood:	East Cambridge	Special Permit:	PB243	Lot Area (SF):	9,625	Gross Floor Area b	oy Use (SF):
Developer:	Alexandria Real Estate	All Housing Units:	None	Floor-Area Ratio:	1.68	Office/R&D:	10,000
Permit Type:	Planning Board Special Permit	Affordable Units:	None	Parking:	15	Retail:	6,189
Project Type:	Addition/Alteration	Zoning:	IA-1/PUD-3A			Total GFA:	16,189
Notes:	Also known as 219 Second St. Pa	arking provided at 50)/60 Binney St	. Garage.			
Address / Name:	165 Main Street / NoMa - Phase 4	Residential Tower				Bldg. Permit:	N/A
Neighborhood:	East Cambridge	Special Permit:	PB302	Lot Area (SF):	74,736	Gross Floor Area b	oy Use (SF):
Developer:	МІТ	All Housing Units:	295	Floor-Area Ratio:	5.55	Office/R&D:	305,074
Permit Type:	Planning Board Special Permit	Affordable Units:	TBD	Parking:	150	Retail:	8,195
Project Type:	New Construction	Zoning:	O-3A, PUD-3			Total GFA:	313,269
Notes:	FAR includes existing One Broad and retail. Parking includes 150 s Broadway.						
Address / Name:	325 Main Street / MXD Infill/Google	e Building/Former C	oop Site			Bldg. Permit:	N/A
Neighborhood:	East Cambridge	Special Permit:	PB315	Lot Area (SF):	28,823	Gross Floor Area b	oy Use (SF):
Developer:	Boston Properties	All Housing Units:	None	Floor-Area Ratio:	13.00	Office/R&D:	343,123
Permit Type:	Planning Board Special Permit	Affordable Units:	None	Parking:	278	Retail:	33,000
Project Type:	New Construction	Zoning:	MXD			Total GFA:	376,123
Notes:	Includes demolition of existing of Cambridge Center garage through	-	-	op. Parking added to	o exsiting		

Address / Name:	380 Main Street / MIT Kendall Squ	are Building	6				Bldg. Permit:	N/A
Neighborhood:	MIT / Area 2	Special Pe	ermit:	PB303	Lot Area (SF):	4,971	Gross Floor Area b	by Use (SF):
Developer:	MIT	All Housin	g Units:	None	Floor-Area Ratio:	4.48	Retail:	13,200
Permit Type:	Planning Board Special Permit	Affordable	Units:	None	Parking:	See note	Total GFA:	13,200
Project Type:	New Construction	Zoning:	С-3В М	XD/PUD 5				
Notes:	Permanent street address yet to b for entire MIT Kendall Square Sol	-		-		rage. FAR		
Address / Name:	730-750 Main Street						Bldg. Permit:	N/A
Neighborhood:	The Port/Area IV	Special Pe	ermit:	N/A	Lot Area (SF):	65,211	Gross Floor Area b	by Use (SF):
Developer:	МІТІМСО	All Housin	g Units:	None	Floor-Area Ratio:	3.13	Office/R&D:	197,495
Permit Type:	Planning Board Special Permit	Affordable	Units:	None	Parking:	123	Retail:	6,594
Project Type:	Addition/Alteration	Zoning:		IB			Total GFA:	204,089
Notes:	Updating of existing buildings to Includes 14,598 addition and crea previously occupied by Polaroid.							
Address / Name:	200 Msgr. O'Brien Highway / Asce	nd Mass RM	D				Bldg. Permit:	N/A
Neighborhood:	East Cambridge	Special Pe	ermit:	PB342	Lot Area (SF):	5,415	Gross Floor Area b	by Use (SF):
Developer:	Ascend Mass LLC	All Housin	g Units:	None	Floor-Area Ratio:	0.96	Retail:	5,415
Permit Type:	Planning Board Special Permit	Affordable	Units:	None	Parking:	5	Total GFA:	5,415
Project Type:	Reg. Marijuana Dispensary	Zoning:		BA				
Notes:	Existing retail space being conve	rted to regist	ered marij	uana dispe	nsary.			

Address / Name:	263 Msgr. O'Brien Highway / Some	erbridge Hotel				Bldg. Permit:	N/A
Neighborhood:	East Cambridge	Special Permit:	N/A	Lot Area (SF):	15,490	Gross Floor Area b	oy Use (SF):
Developer:	Somerbridge Hotel LLC	All Housing Units:	None	Floor-Area Ratio:	1.50	Hotel:	21,796
Permit Type:	Board of Zoning Appeals	Affordable Units:	None	Parking:	23	Total GFA:	21,796
Project Type:	New Construction	Zoning:	SD-1	Hotel Rooms:	120		
Notes:	Project partially located in Somer	ville. Includes demoli	tion of existi	ng structure.			
Address / Name:	2 North First Street / Cambridge C	rossing Bldg I				Bldg. Permit:	N/A
Neighborhood:	East Cambridge	Special Permit:	PB179	Lot Area (SF):		Gross Floor Area b	oy Use (SF):
Developer:	DivcoWest	All Housing Units:	475	Floor-Area Ratio:	2.66	Residential:	371,066
Permit Type:	Planning Board Special Permit	Affordable Units:	TBD	Parking:	238	Retail:	26,036
Project Type:	New Construction	Zoning:	NP/PUD-6			Total GFA:	397,102
Notes:	FAR for overall Cambridge Crossi	ing development. Str	eet address to	o be determined by	DPW.		
Address / Name:	140-142 Prospect Street					Bldg. Permit:	N/A
Neighborhood:	The Port/Area IV	Special Permit:	N/A	Lot Area (SF):	6,220	Gross Floor Area b	oy Use (SF):
Developer:	Islamic Society of Cambridge	All Housing Units:	5	Floor-Area Ratio:	1.23	Residential:	7,640
Permit Type:	Board of Zoning Appeals	Affordable Units:	0	Parking:	5	Total GFA:	7,640
Project Type:	New Construction	Zoning:	O-1				

Address / Name:	585 Third Street / Constellation Th	neatre/Cambridge Res	search Park			Bldg. Permit:	N/A
Neighborhood:	East Cambridge	Special Permit:	PB141	Lot Area (SF):	35,865	Gross Floor Area I	by Use (SF):
Developer:	Constellation	All Housing Units:	None	Floor-Area Ratio:	2.09	Theater:	75,000
Permit Type:	Planning Board Special Permit	Affordable Units:	None	Parking:	See note	Total GFA:	75,000
Project Type:	New Construction	Zoning:	O-3/PUD-3				
Notes:	Parking provided in Cambridge Re	esearch Park pooled	facility.				
Address / Name:	40 Thorndike Street / Courthouse	Redevelopment				Bldg. Permit:	N/A
Neighborhood:	East Cambridge	Special Permit:	PB288	Lot Area (SF):	59,788	Gross Floor Area I	by Use (SF):
Developer:	Leggat McCall	All Housing Units:	48	Floor-Area Ratio:	7.97	Office/R&D:	452,237
Permit Type:	Planning Board Special Permit	Affordable Units:	48	Parking:	362	Residential:	24,066
Project Type:	Addition/Alteration	Zoning:	BB			Retail:	15,000
Notes:	Redevelopment of former Middles 270 spaces leased at First St Gara			ncludes 92 spaces o	on-site and	Total GFA:	491,303
Address / Name:	84 Wadsworth Street / MIT Kendal	I Square Building 2				Bldg. Permit:	N/A
Neighborhood:	MIT / Area 2	Special Permit:	PB303	Lot Area (SF):	69,711	Gross Floor Area I	by Use (SF):
Developer:	МІТ	All Housing Units:	None	Floor-Area Ratio:	4.48	Office/R&D:	300,000
Permit Type:	Planning Board Special Permit	Affordable Units:	None	Parking:	278	Retail:	18,000
Project Type:	New Construction	Zoning: C-3B	MXD/PUD 5			Total GFA:	318,000
Notes:	Permanent street address to be as project area including retained bu	• •	R for entire M	IIT Kendall Square S	SoMa		

Address / Name:	55 Wheeler Stre	et / Abt Associates	Site					Bldg. Permit:	N/A
Neighborhood:	Cambridge High	lands	Special I	Permit:	PB330	Lot Area (SF):	249,518	Gross Floor Area	by Use (SF):
Developer:	55-9 Wheels Ow	ner LLC	All Hous	ing Units:	525	Floor-Area Ratio:	2.26	Residential:	563,609
Permit Type:	Planning Board	Special Permit	Affordab	le Units:	TBD	Parking:	448	Total GFA:	563,609
Project Type:	New Construction	on	Zoning:	01	I/AOD4				
Notes:	Project includes	replacement of exi	sting offic	ce complex.					
Subtotals:	All Units: 3,527	Parking Spaces:	2,351	Hotel Rooms	: 120			Gross Floor Area	by Use (SF):
								Hotel:	21,796
								Mixed Use:	823,448
								Office/R&D:	2,558,416
								Residential:	3,048,003
								Retail:	149,130
								Theater:	75,000
								Total GFA:	6,675,793

Address / Name:	20 Acorn Park / 500 Discovery Par	k/Discovery Park Ma	ster Plan			Bldg. Permit: BLD	C-057679-2017		
Neighborhood:	North Cambridge	Special Permit:	PB198	Lot Area (SF):	1,154,420	Gross Floor Area b	y Use (SF):		
Developer:	Bulfinch Company	All Housing Units:	None	Floor-Area Ratio:	0.61	Office/R&D:	132,000		
Permit Type:	Planning Board Special Permit	Affordable Units:	None	Parking:	See note	Total GFA:	132,000		
Project Type:	New Construction	Zoning:	SD-4						
Notes:	FAR is for entire Discovery Park d inventory.	levelopment. Parking	j to be allocat	ted from Discovery	Park				
Address / Name:	30 Acorn Park / 400 Discovery Par	k/Discovery Park Ma	ster Plan			Bldg. Permit: BLD	C-057678-2017		
Neighborhood:	North Cambridge	Special Permit:	PB198	Lot Area (SF):	1,154,420	Gross Floor Area b	y Use (SF):		
Developer:	Bulfinch Company	All Housing Units:	None	Floor-Area Ratio:	0.61	Office/R&D:	126,618		
Permit Type:	Planning Board Special Permit	Affordable Units:	None	Parking:	See note	Total GFA:	126,618		
Project Type:	New Construction	Zoning:	SD-4						
Notes:	FAR is for entire Discovery Park d inventory.	levelopment. Parkinç	j to be allocat	ted from Discovery	Park				
Address / Name:	399 Binney Street / 1 Kendall Squa	are Addition				Bldg. Permit: BLD	C-057636-2017		
Neighborhood:	Wellington Harrington	Special Permit:	PB310	Lot Area (SF):	152,868	Gross Floor Area b	y Use (SF):		
Developer:	DivcoWest	All Housing Units:	None	Floor-Area Ratio:	1.13	Office/R&D:	169,950		
Permit Type:	Planning Board Special Permit	Affordable Units:	None	Parking:	225	Retail:	2,550		
Project Type:	New Construction	Zoning:	IA-1 ECHO			Total GFA:	172,500		
Notes:		ddition to One Kendall Square development. FAR includes parking garage parcel. All parking ovided in existing garage. Demolition of existing 29,200 SF building.							

Address / Name:	24 Brattle Street / 1 JFK Street/Ab	bott Building/Corco	ran Building			Bldg. Permit:	30291
Neighborhood:	West Cambridge	Special Permit:	PB334	Lot Area (SF):	15,850	Gross Floor Area b	oy Use (SF):
Developer:	Regency Centers	All Housing Units:	None	Floor-Area Ratio:	4.00	Office/R&D:	33,941
Permit Type:	Planning Board Special Permit	Affordable Units:	None	Parking:	0	Retail:	37,506
Project Type:	Addition/Alteration	Zoning:	BB			Total GFA:	71,447
Notes:	Total project area is 71,447 but ap leaving 63,400 square feet counte	-	emption of bas	sement space from	GFA,		
Address / Name:	1 Broadway / NoMa - Existing Buil	lding Phases 1-3, 5				Bldg. Permit: -0600	80-2017/17488
Neighborhood:	East Cambridge	Special Permit:	PB302	Lot Area (SF):	41,536	Gross Floor Area b	oy Use (SF):
Developer:	МІТ	All Housing Units:	295	Floor-Area Ratio:	5.55	Other:	14,040
Permit Type:	Planning Board Special Permit	Affordable Units:	TBD	Parking:	See note	Retail:	26,200
Project Type:	New Construction	Zoning:	O-3A, PUD-3			Total GFA:	40,240
Notes:	FAR includes existing One Broad supermarket, loading dock, Main Parking is in reconfigured existing	Street retail update.	Phase 5 is ne	w Broad Canal buil			
Address / Name:	145 Broadway / MXD Infill/Akamai	Building				Bldg. Permit: BLD	C-061774-2017
Neighborhood:	East Cambridge	Special Permit:	PB315	Lot Area (SF):	56,760	Gross Floor Area b	y Use (SF):
Developer:	Boston Properties	All Housing Units:	None	Floor-Area Ratio:	6.27	Office/R&D:	443,731
Permit Type:	Planning Board Special Permit	Affordable Units:	None	Parking:	457	Retail:	10,037
Project Type:	New Construction	Zoning:	MXD			Total GFA:	453,768
Notes:	Also known as 11 Cambridge Cen space parking garage includes ma						

Address / Name:	35 Cambridgepark Drive					Bldg. Permit: BLD	C-058169-2017
Neighborhood:	North Cambridge	Special Permit:	PB314	Lot Area (SF):	106,095	Gross Floor Area b	y Use (SF):
Developer:	Davis Companies/TDC Development	All Housing Units:	None	Floor-Area Ratio:	1.75	Office/R&D:	177,274
Permit Type:	Planning Board Special Permit	Affordable Units:	None	Parking:	331	Retail:	7,500
Project Type:	Alteration/Enlargement	Zoning:	AOD6			Total GFA:	184,774
Notes:	Addition to existing office building parking from 351 to 331 spaces. E			e. Development will	reduce		
Address / Name:	100 Cambridgeside Place / Cambr	idgeside Galleria Of	fice Conversio	on		Bldg. Permit:	33363
Neighborhood:	East Cambridge	Special Permit:	PB66	Lot Area (SF):	267,821	Gross Floor Area b	y Use (SF):
Developer:	New England Development	All Housing Units:	None	Floor-Area Ratio:	3.20	Office/R&D:	140,000
Permit Type:	Planning Board Special Permit	Affordable Units:	None	Parking:	See note	Total GFA:	140,000
Project Type:	Change of Use	Zoning:	BA/PUD-4				
Notes:	Amendment that allows owner to space. No change to building stru		f Cambridgeis	sde Galleria Mall to	office		
Address / Name:	18-26 Chauncy Street / Basement	Housing				Bldg. Permit: BLDI	M-071904-2018
Neighborhood:	Neighborhood 9	Special Permit:	PB311	Lot Area (SF):	28,027	Gross Floor Area b	y Use (SF):
Developer:	Chestnut Hill Realty	All Housing Units:	9	Floor-Area Ratio:	2.87	Residential:	11,152
Permit Type:	Planning Board Special Permit	Affordable Units:	1	Parking:	0	Total GFA:	11,152
Project Type:	Alteration	Zoning: C	-2/A-1/BAOD				
Notes:	Conversion of existing basement is for entire existing building.	space to add reside	ntial units to e	existing 98 unit buil	ding. FAR		

Address / Name:	671-675 Concord Avenue					Bldg. Permit: BLD	/ I-072847-2018
Neighborhood:	Cambridge Highlands	Special Permit:	N/A	Lot Area (SF):	48,186	Gross Floor Area b	y Use (SF):
Developer:	HRI	All Housing Units:	98	Floor-Area Ratio:	2.89	Residential:	124,027
Permit Type:	Comprehensive Permit	Affordable Units:	98	Parking:	67	Total GFA:	124,027
Project Type:	New Construction	Zoning:					
Notes:	Includes replacement of commerci	al structures.					
Address / Name:	201-203 Concord Turnpike / Lanes	& Games				Bldg. Permit: BLD	<i>I</i> I-070311-2018
Neighborhood:	North Cambridge	Special Permit:	PB326	Lot Area (SF):	166,468	Gross Floor Area b	y Use (SF):
Developer:	Criterion Development Partners	All Housing Units:	320	Floor-Area Ratio:	1.95	Residential:	324,440
Permit Type:	Planning Board Special Permit	Affordable Units:	44	Parking:	239	Total GFA:	324,440
Project Type:	New Construction	Zoning:	SP-4A				
Notes:	Includes demolition of existing mo	tel and bowling alle	y.				
Address / Name:	95 Fawcett Street					Bldg. Permit: BLD	/ -054801-2017
Neighborhood:	Cambridge Highlands	Special Permit:	PB309	Lot Area (SF):	20,522	Gross Floor Area b	y Use (SF):
Developer:	95 Fawcett LLC	All Housing Units:	44	Floor-Area Ratio:	2.58	Residential:	52,852
Permit Type:	Planning Board Special Permit	Affordable Units:	5	Parking:	44	Total GFA:	52,852
Project Type:	New Construction	Zoning:	O-1/AOD-4				
Notes:	Existing warehouse demolished.						

Address / Name:	107 First Street / First Street Asser	nblage Parc	el B				Bldg. Permit:	19116
Neighborhood:	East Cambridge	Special Pe	ermit:	PB231A	Lot Area (SF):	76,227	Gross Floor Area by	/ Use (SF):
Developer:	Urban Spaces LLC	All Housin	g Units:	118	Floor-Area Ratio:	2.35	Residential:	102,423
Permit Type:	Planning Board Special Permit	Affordable	Units:	14	Parking:	See note	Retail:	14,800
Project Type:	New Construction	Zoning:	IA-1/B	A/PUD-4B			Total GFA:	117,223
Notes:	FAR includes prior phases. 142 sp St/Parcel A. 100 garage spaces an							
Address / Name:	212 Hampshire Street / Ryles						Bldg. Permit:	32832
Neighborhood:	Mid-Cambridge	Special Pe	ermit:	N/A	Lot Area (SF):	4,322	Gross Floor Area by	/ Use (SF):
Developer:	212 Hampshire St LLC c/o Ninoj Pradhan	All Housin	g Units:	8	Floor-Area Ratio:	2.10	Residential:	4,320
Permit Type:	Board of Zoning Appeals	Affordable	Units:	TBD	Parking:	0	Retail:	4,899
Project Type:	Alteration/Change of Use	Zoning:		BA			Total GFA:	9,219
Notes:	Proposal to add 8 units at site of f	ormer Ryles	Jazz club					
Address / Name:	25 Hayward Street / SoMa Garage	- MIT Kendal	I Square				Bldg. Permit: BLDC	-053887-2017
Neighborhood:	MIT / Area 2	Special Pe	ermit:	PB303	Lot Area (SF):	0	Gross Floor Area by	/ Use (SF):
Developer:	МІТ	All Housin	g Units:	None	Floor-Area Ratio:	4.48	Parking Garage:	0
Permit Type:	Planning Board Special Permit	Affordable	Units:	None	Parking:	See note	Total GFA:	0
Project Type:	New Construction	Zoning:	С-3В М	XD/PUD 5				
Notes:	Includes 1,121 space subsurface of Includes replacement of existing s Square SoMa project area includir	urfaces lots	and acad					

Address / Name:	222 Jacobs Street / Cambridge Cr	ossing Bldg J/K				Bldg. Permit: BLD	C-057377-2017	
Neighborhood:	East Cambridge	Special Permit:	PB179	Lot Area (SF):	42,461	Gross Floor Area b	by Use (SF):	
Developer:	DivcoWest	All Housing Units:	None	Floor-Area Ratio:	2.66	Office/R&D:	357,378	
Permit Type:	Planning Board Special Permit	Affordable Units:	None	Parking:	334	Retail:	14,055	
Project Type:	New Construction	Zoning:	NP/PUD-6			Total GFA:	371,433	
Notes:	FAR for overall Cambridge Crossi parcel located in Somerville not in		tion of 611,0	00 SF building and	related			
Address / Name:	238 Main Street / MIT Kendall Squ	are Building 3/18 Hay	ward St			Bldg. Permit: BLD	C-078181-2019	
Neighborhood:	MIT / Area 2	Special Permit:	PB303	Lot Area (SF):	60,594	Gross Floor Area by Use (SF):		
Developer:	MIT	All Housing Units:	None	Floor-Area Ratio:	4.48	Office/R&D:	346,673	
Permit Type:	Planning Board Special Permit	Affordable Units:	None	Parking:	See note	Retail:	33,528	
Project Type:	New Construction	Zoning: C-3B	MXD/PUD 5			Total GFA:	380,201	
Notes:	Permanent street address to be as Street. Parking at 25 Hayward Stre area including retained buildings.	eet garage. FAR for e						
Address / Name:	292 Main Street / MIT Kendall Squ	are Building 4				Bldg. Permit: BLD	C-065869-2017	
Neighborhood:	MIT / Area 2	Special Permit:	PB303	Lot Area (SF):	89,129	Gross Floor Area b	by Use (SF):	
Developer:	MIT	All Housing Units:	454	Floor-Area Ratio:	4.48	Institutional:	405,538	
Permit Type:	Planning Board Special Permit	Affordable Units:	0	Parking:	See note	Retail:	20,608	
Project Type:	New Construction	Zoning: C-3B	MXD/PUD 5			Total GFA:	426,146	
Notes:	454 graduate student units. Project street address to be assigned by I Kendall Square SoMa project area	DPW. Parking at 25 H	ayward Stree					

Address / Name:	314 Main Street / MIT Kendall Squa	are Building 5				Bldg. Permit: BLD	C-077288-2018	
Neighborhood:	MIT / Area 2	Special Peri	mit: PB303	Lot Area (SF):	36,002	Gross Floor Area b	y Use (SF):	
Developer:	МІТ	All Housing	Units: None	Floor-Area Ratio:	4.48	Office/R&D:	359,252	
Permit Type:	Planning Board Special Permit	Affordable L	Jnits: None	Parking:	See note	Retail:	12,858	
Project Type:	New Construction	Zoning:	C-3B MXD/PUD 5			Total GFA:	372,110	
Notes:	Includes demolition of existing lov for entire MIT Kendall Square SoM				arage. FAR			
Address / Name:	907 Main Street					Bldg. Permit: BLD	C-053436-2017	
Neighborhood:	The Port/Area IV	Special Peri	mit: PB324	Lot Area (SF):	9,436	Gross Floor Area b	y Use (SF):	
Developer:	Patrick Barrett	All Housing	Units: None	Floor-Area Ratio:	3.14	Hotel:	24,237	
Permit Type:	Planning Board Special Permit	Affordable L	Jnits: None	Parking:	0	Retail:	5,623	
Project Type:	Alteration/Change of Use	Zoning:	BB	Hotel Rooms:	67	Total GFA:	29,860	
Notes:	Conversion/rehab of existing build Advisory Committee provided Larg Board.							
Address / Name:	54 Market Street / Squirrelwood					Bldg. Permit: 3229	4/32295/32298	
Neighborhood:	The Port/Area IV	Special Peri	mit: N/A	Lot Area (SF):	59,638	Gross Floor Area b	y Use (SF):	
Developer:	Just-A-Start Corporation	All Housing	Units: 23	Floor-Area Ratio:	1.36	Residential:	24,852	
Permit Type:	Comprehensive Permit	Affordable L	Jnits: 23	Parking:	See note	Total GFA:	24,852	
Project Type:	New Construction	Zoning:	C-1					
Notes:		nstruction of new units at Linwood Court site. Project adds 4 parking spaces to pool. There I be 45 spaces for 88 units, including nearby Squirrel Brand Apartments.						

Address / Name:	1699 Massachusetts Avenue / Cha	ingsho Parking	Lot			Bldg. Permit: BLDN	1-055098-2017	
Neighborhood:	Agassiz	Special Perm	nit: N/A	Lot Area (SF):	13,044	Gross Floor Area b	y Use (SF):	
Developer:	Lotus Harvard Enterprise	All Housing l	Jnits: 17	Floor-Area Ratio:	2.26	Residential:	15,335	
Permit Type:	Board of Zoning Appeals	Affordable U	nits: 2	Parking:	20	Retail:	1,638	
Project Type:	New Construction	Zoning:	BA-2/B/NMAOD			Total GFA:	16,973	
Notes:	Project includes 16 units in multif bldg permit in August 2018. Form			t rear of parcel. Sing	gle family			
Address / Name:	1785-91 Massachusetts Avenue / I	Frost Terrace				Bldg. Permit: //3391	8/34026/34030	
Neighborhood:	Agassiz	Special Perm	nit: N/A	Lot Area (SF):	22,068	Gross Floor Area by Use (SF):		
Developer:	Capstone Communities LLC	All Housing L	Jnits: 40	Floor-Area Ratio:	1.82	Residential:	40,253	
Permit Type:	Comprehensive Permit	Affordable U	nits: 40	Parking:	3	Total GFA:	40,253	
Project Type:	New Construction/Alteration	Zoning:	В					
Notes:	Project includes rehab of existing	residential stru	uctures.					
Address / Name:	1991-2013 Massachusetts Avenue	/ St. James De	velopment			Bldg. Permit: BLDN	1-076394-2018	
Neighborhood:	North Cambridge	Special Perm	nit: PB241	Lot Area (SF):	58,194	Gross Floor Area b	y Use (SF):	
Developer:	Oaktree Development	All Housing l	Jnits: 46	Floor-Area Ratio:	1.75	Institutional:	19,273	
Permit Type:	Planning Board Special Permit	Affordable U	nits: 5	Parking:	64	Residential:	72,287	
Project Type:	Addition	Zoning:	BA-2/NMAOD			Retail:	2,539	
Notes:	64 total spaces on-site include 46 James Church. FAR includes exis			nd 18 spaces for ad	jacent St.	Total GFA:	94,099	

Address / Name:	415 Massachusetts Avenue / Mass	9 Main				Dida Darmiti DI D	0 074000 0040
Address / Marrie.	415 Massachusells Avenue / Mass					Bldg. Permit: BLD	C-071299-2018
Neighborhood:	The Port/Area IV	Special Permit:	PB321	Lot Area (SF):	38,773	Gross Floor Area b	oy Use (SF):
Developer:	Watermark Central Venture	All Housing Units:	225	Floor-Area Ratio:	6.50	Residential:	179,255
Permit Type:	Planning Board Special Permit	Affordable Units:	45	Parking:	125	Retail:	17,279
Project Type:	New Construction	Zoning:	BB/BA/C-1			Total GFA:	196,534
Notes:	86 parking spaces below grade on sharing. 14,479 GFA retail exempt				ar-		
Address / Name:	181 Morgan Avenue / Cambridge C	rossing Bldg Q1				Bldg. Permit:	43776
Neighborhood:	East Cambridge	Special Permit:	PB179	Lot Area (SF):	14,799	Gross Floor Area b	oy Use (SF):
Developer:	DivcoWest	All Housing Units:	None	Floor-Area Ratio:	2.66	Office/R&D:	10,318
Permit Type:	Planning Board Special Permit	Affordable Units:	None	Parking:	0	Retail:	8,533
Project Type:	New Construction	Zoning:	NP/PUD-6			Total GFA:	18,851
Notes:	FAR for overall Cambridge Crossin	ng development.					
Address / Name:	75-77 New Street					Bldg. Permit: BLDI	M-058523-2017
Neighborhood:	Neighborhood 9	Special Permit:	PB286	Lot Area (SF):	49,256	Gross Floor Area b	oy Use (SF):
Developer:	AbodeZ Acorn LLC	All Housing Units:	93	Floor-Area Ratio:	1.95	Residential:	92,800
Permit Type:	Planning Board Special Permit	Affordable Units:	11	Parking:	94	Total GFA:	92,800
Project Type:	New Construction	Zoning:	IA-1				
Notes:	Includes demolition of existing wa	rehouse.					

Address / Name:	101/111 North First Street / Cambr	idge Crossing Bldg \	N			Bldg. Permit:	21038/21042
Neighborhood:	East Cambridge	Special Permit:	PB179	Lot Area (SF):	20,743	Gross Floor Area	a by Use (SF):
Developer:	DivcoWest	All Housing Units:	None	Floor-Area Ratio:	2.66	Retail:	17,559
Permit Type:	Planning Board Special Permit	Affordable Units:	None	Parking:	0	Total GFA:	17,559
Project Type:	New Construction	Zoning:	NP/PUD-6				
Notes:	FAR for overall Cambridge Crossi	ng development.					
Address / Name:	300 Putnam Avenue					Bldg. Permit:	33213
Neighborhood:	Cambridgeport	Special Permit:	N/A	Lot Area (SF):	23,851	Gross Floor Area	a by Use (SF):
Developer:	Biotech Realty Investors	All Housing Units:	7	Floor-Area Ratio:	0.98	Residential:	8,415
Permit Type:	Planning Board Special Permit	Affordable Units:	None	Parking:	7	Total GFA:	8,415
Project Type:	New Construction	Zoning:	BA-3/C-1				
Notes:	Includes demolition of existing bu	ilding. Also known	as 357-363 Al	llston Street.			
Address / Name:	50 Rogers Street / Binney St. Alex	andria Master Plan				Bldg. Permit:	22027
Neighborhood:	East Cambridge	Special Permit:	PB243	Lot Area (SF):	40,000	Gross Floor Area	a by Use (SF):
Developer:	Alexandria Real Estate	All Housing Units:	136	Floor-Area Ratio:	3.75	Residential:	132,231
Permit Type:	Planning Board Special Permit	Affordable Units:	44	Parking:	102	Total GFA:	132,231
Project Type:	Addition/Alteration	Zoning:	A-1/PUD-3A				
Notes:	Shared site with 161 First Street, v	which will consist of	a renovated	office building.			

Address / Name:	20 Sidney Street / Old Star Market	Location				Bldg. Permit:	21341/32399
Neighborhood:	Cambridgeport	Special Permit:	N/A	Lot Area (SF):	89,697	Gross Floor Area	a by Use (SF):
Developer:	Forest City	All Housing Units:	None	Floor-Area Ratio:	2.51	Office/R&D:	31,365
Permit Type:	As of Right	Affordable Units:	None	Parking:	See note	Total GFA:	31,365
Project Type:	Change of Use	Zoning:					
Notes:	Converstion of Star Market location removed existing retail fit out. Per through existing pool.				-		
Address / Name:	249 Third Street					Bldg. Permit: BL	DM-066649-2017
Neighborhood:	East Cambridge	Special Permit:	PB301	Lot Area (SF):	26,918	Gross Floor Area	a by Use (SF):
Developer:	Equity Residential	All Housing Units:	84	Floor-Area Ratio:	2.67	Residential:	70,377
Permit Type:	Planning Board Special Permit	Affordable Units:	12	Parking:	59	Retail:	1,540
Project Type:	New Construction	Zoning:	IA-1 ECHO			Total GFA:	71,917
Notes:	2 parking spaces on site and 57 a	ccomodated at exist	ing parking fa	acility at 195 Binney	v Street.		
Address / Name:	189 Vassar Street / New MIT Unde	rgraduate Dormitory				Bldg. Permit: BL	DC-076869-2018
Neighborhood:	MIT / Area 2	Special Permit:	PB332	Lot Area (SF):	765,106	Gross Floor Area	a by Use (SF):
Developer:	MIT	All Housing Units:	16	Floor-Area Ratio:	1.53	Institutional:	155,978
Permit Type:	Planning Board Special Permit	Affordable Units:	None	Parking:	See note	Total GFA:	155,978
Project Type:	New Construction	Zoning:	SD-6				
Notes:	FAR based on larger parcel. 450 u apartments. 372 space garage & 3 parking for this building.						

Address / Name:	350 Water Street / Cambridge Cros	ssing Bldg G				Bldg. Permit:	25148
Neighborhood:	East Cambridge	Special Permit:	PB179	Lot Area (SF):	58,562	Gross Floor Area b	y Use (SF):
Developer:	DivcoWest	All Housing Units:	None	Floor-Area Ratio:	2.66	Office/R&D:	450,895
Permit Type:	Planning Board Special Permit	Affordable Units:	None	Parking:	361	Total GFA:	450,895
Project Type:	New Construction	Zoning:	NP/PUD-6				
Notes:	FAR for overall Cambridge Crossi Boston both to be determined. 400 be assigned to a building.						
Address / Name:	450 Water Street / Cambridge Cros	ssing Bldg H				Bldg. Permit:	26076
Neighborhood:	East Cambridge	Special Permit:	PB179	Lot Area (SF):	56,805	Gross Floor Area b	y Use (SF):
Developer:	DivcoWest	All Housing Units:	None	Floor-Area Ratio:	2.66	Office/R&D:	365,110
Permit Type:	Planning Board Special Permit	Affordable Units:	None	Parking:	328	Total GFA:	365,110
Project Type:	New Construction	Zoning:	NP/PUD-6				
Notes:	FAR for overall Cambridge Crossi Boston both to be determined. 16 residential parking spaces for Sie	spaces located at Bl	dg. G garage	. Site also includes 1			
Address / Name:	305 Webster Avenue / Columbia A	uto Parts Site				Bldg. Permit: BLD	C-064166-2017
Neighborhood:	Wellington Harrington	Special Permit:	PB316	Lot Area (SF):	18,140	Gross Floor Area b	y Use (SF):
Developer:	M & H Realty Trust	All Housing Units:	35	Floor-Area Ratio:	2.10	Residential:	35,964
Permit Type:	Planning Board Special Permit	Affordable Units:	4	Parking:	35	Retail:	1,546
Project Type:	New Construction	Zoning:	ВА			Total GFA:	37,510
Notes:	Project includes demolition of exist	sting auto parts supr	ly building				

Subtotals:	All Units: 2,068	Parking Spaces:	4,474	Hotel Rooms:	67	Gross Floor Area by I	Use (SF):
						Hotel:	24,237
						Institutional:	580,789
						Office/R&D:	3,144,505
						Other:	14,040
						Parking Garage:	0
						Residential:	1,290,983
						Retail:	240,798
						Total GFA:	5,295,352

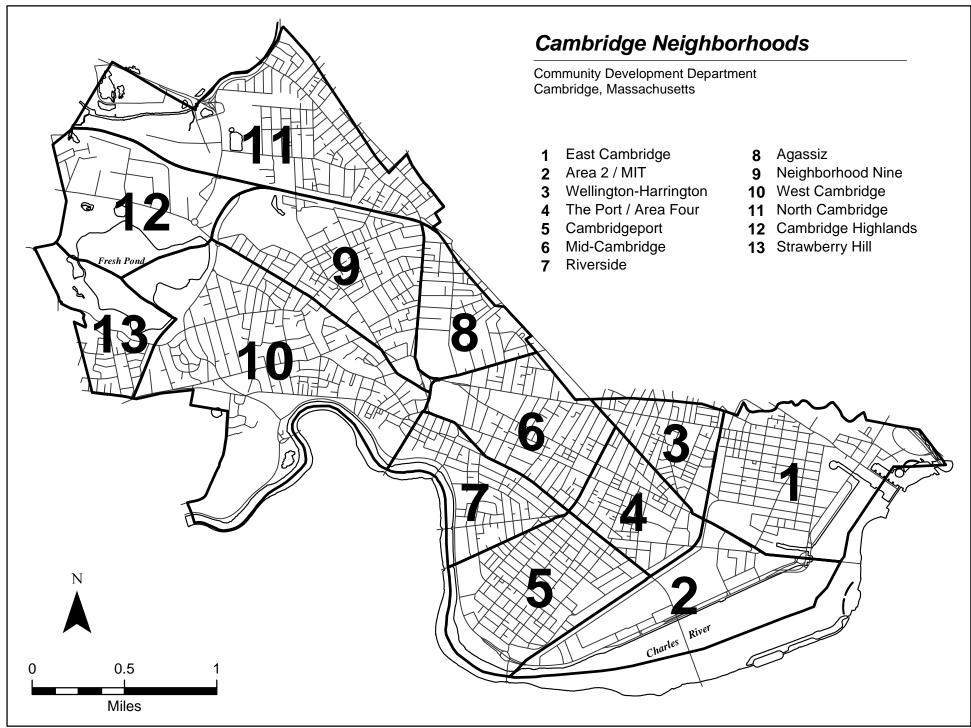
Address / Name:	40 Acorn Park / Garage B/Discove	ry Park Master Plan				Bldg. Permit: BLDC	-072303-2018	
Neighborhood:	North Cambridge	Special Permit:	PB198	Lot Area (SF):	1,154,420	Gross Floor Area by	/ Use (SF):	
Developer:	Bulfinch Company	All Housing Units:	None	Floor-Area Ratio:	0.61	Parking Garage:	141,745	
Permit Type:	Planning Board Special Permit	Affordable Units:	None	Parking:	380	Total GFA:	141,745	
Project Type:	New Construction	Zoning:	SD-4					
Notes:	Above ground garage not counted buildings at Discovery Park.	d toward Discovery Pa	rk FAR. Pa	rking services mult	iple			
Address / Name:	47 Bishop Allen Drive / Mass & Ma	iin				Bldg. Permit: BLDM	-064722-2017	
Neighborhood:	The Port/Area IV	Special Permit:	PB320	Lot Area (SF):	11,893	Gross Floor Area by Use (SF)		
Developer:	Watermark Central Venture	All Housing Units:	23	Floor-Area Ratio:	2.10	Residential:	24,531	
Permit Type:	Planning Board Special Permit	Affordable Units:	3	Parking:	12	Total GFA:	24,531	
Project Type:	New Construction	Zoning:	BA/C-1					
Notes:	12 parking spaces located off-site	at 65 Bishop Allen Dri	ve.					
Address / Name:	850 Cambridge Street / King Open	School Complex				Bldg. Permit: BLDC	-059462-2017	
Neighborhood:	Wellington Harrington	Special Permit:	PB323	Lot Area (SF):	527,492	Gross Floor Area by	/ Use (SF):	
Developer:	City of Cambridge	All Housing Units:	None	Floor-Area Ratio:	0.47	Institutional:	233,862	
Permit Type:	Planning Board Special Permit	Affordable Units:	None	Parking:	105	Total GFA:	233,862	
Project Type:	New Construction	Zoning:	C-1					
Notes:	Replacement of King Open Schoo includes two school buildings, lib Department.							

Address / Name:	5 Columbia Street / Mass & Main					Bldg. Permit: BLD	C-068516-2018
Neighborhood:	The Port/Area IV	Special Permit:	PB321	Lot Area (SF):	2,776	Gross Floor Area b	oy Use (SF):
Developer:	Watermark Central Venture	All Housing Units:	60	Floor-Area Ratio:	6.50	Residential:	65,000
Permit Type:	Planning Board Special Permit	Affordable Units:	13	Parking:	See note	Total GFA:	65,000
Project Type:	New Construction	Zoning:	BB/BA/C-1				
Notes:	Parking included with 415 Massac	nusetts Avenue. FAI	R for entire p	roject.			
Address / Name:	11 Education Circle / EF Building 3	including Student H	lousing			Bldg. Permit: BLD	C-071000-2018
Neighborhood:	East Cambridge	Special Permit:	PB328	Lot Area (SF):	125,000	Gross Floor Area b	by Use (SF):
Developer:	EFEKTRA Schools, Inc	All Housing Units:	148	Floor-Area Ratio:	2.40	Institutional:	228,354
Permit Type:	Planning Board Special Permit	Affordable Units:	0	Parking:	110	Total GFA:	228,354
Project Type:	New Construction	Zoning:					
Notes:	Current use is as DCR storage yard dorm rooms. Not subject to inclus	-		nts and 144 underg	raduate		
Address / Name:	6-10 Essex Street					Bldg. Permit: BLD	C-054470-2017
Neighborhood:	The Port/Area IV	Special Permit:	PB285	Lot Area (SF):	34,744	Gross Floor Area b	by Use (SF):
Developer:	3 MJ Associates LLC	All Housing Units:	46	Floor-Area Ratio:	3.27	Residential:	48,319
Permit Type:	Planning Board Special Permit	Affordable Units:	5	Parking:	24	Retail:	4,014
Project Type:	New Construction	Zoning:	BB/CSOD			Total GFA:	52,333
Notes:	FAR includes existing building on	parcel.					

Address / Name:	121 First Street / First Street Asse	mblage Parcel A				Bldg. Permit: BLD	C-052710-2017
Neighborhood:	East Cambridge	Special Permit:	PB231A	Lot Area (SF):	16,500	Gross Floor Area b	y Use (SF):
Developer:	Urban Spaces LLC	All Housing Units	S: None	Floor-Area Ratio:	2.35	Office/R&D:	46,891
Permit Type:	Planning Board Special Permit	Affordable Units:	None	Parking:	52	Retail:	9,800
Project Type:	New Construction	Zoning: IA	-1/BA/PUD-4B			Total GFA:	56,691
Notes:	FAR includes earlier phases at 15 Parking includes 10 spaces on sit structure.						
Address / Name:	85 First Street / First Street Assen	nblage Parcel D				Bldg. Permit: BLDC	C-072867-2017
Neighborhood:	East Cambridge	Special Permit:	PB231A	Lot Area (SF):	76,227	Gross Floor Area b	y Use (SF):
Developer:	Urban Spaces LLC	All Housing Units	S: None	Floor-Area Ratio:	2.35	Retail:	9,800
Permit Type:	Planning Board Special Permit	Affordable Units:	None	Parking:	11	Total GFA:	9,800
Project Type:	New Construction	Zoning: IA	-1/BA/PUD-4B				
Notes:	FAR includes earlier phases at 15 Project replaces existing commer		Streets and 4	buildings in this ph	ase.		
Address / Name:	165 Main Street / NoMa - Phase 4	Podium				Bldg. Permit: BLDC	C-075743-2018
Neighborhood:	East Cambridge	Special Permit:	PB302	Lot Area (SF):	74,736	Gross Floor Area b	y Use (SF):
Developer:	МІТ	All Housing Units	S: None	Floor-Area Ratio:	5.55	Residential:	0
Permit Type:	Planning Board Special Permit	Affordable Units:	None	Parking:	See note	Total GFA:	0
Project Type:	New Construction	Zoning:	O-3A, PUD-3				
Notes:	FAR includes existing One Broad Project is podium for Phase 4 nev Formerly 1 Broadway.						

Address / Name:	1868 Massachusetts Avenue / Gou	ırmet Express Redevel	opment			Bldg. Permit: BLDC	-021553-2014
Neighborhood:	Neighborhood 9	Special Permit:	N/A	Lot Area (SF):	13,325	Gross Floor Area b	y Use (SF):
Developer:	1868 Mass Ave LLC	All Housing Units:	None	Floor-Area Ratio:	1.24	Hotel:	32,485
Permit Type:	Large Project Review	Affordable Units:	None	Parking:	32	Retail:	2,363
Project Type:	New Construction	Zoning:	BC/C-1	Hotel Rooms:	50	Total GFA:	34,848
Notes:	Existing retail building demolished Lesley University. Was planned fo		es include	15 spaces to be use	d by		
Address / Name:	2050 Massachusetts Avenue / Rus	sell Apartments/North	Cambridge	Senior Center		Bldg. Permit: BLDC	-065301-2017
Neighborhood:	North Cambridge	Special Permit:	N/A	Lot Area (SF):	15,234	Gross Floor Area b	y Use (SF):
Developer:	Cambridge Housing Authority	All Housing Units:	1	Floor-Area Ratio:	2.90	Residential:	171
Permit Type:	Comprehensive Permit	Affordable Units:	1	Parking:	0	Total GFA:	171
Project Type:	Alteration	Zoning:	BA-2				
Notes:	Infill project will insert floor into to No change to existing parking.	wo story space to crea	te an additi	onal unit in existing	building.		
Address / Name:	253 Walden Street / Masse Hardwa	are Parking Lot and Wa	rehouse			Bldg. Permit: BLDC	-046326-2016
Neighborhood:	Neighborhood 9	Special Permit:	N/A	Lot Area (SF):	14,102	Gross Floor Area b	y Use (SF):
Developer:	Eric Hoagland	All Housing Units:	27	Floor-Area Ratio:	2.43	Residential:	32,716
Permit Type:	As of Right	Affordable Units:	3	Parking:	27	Retail:	1,549
Project Type:	New Construction	Zoning:	BA-4			Total GFA:	34,265
Notes:	Includes demolition of existing wa	arehouse.					

Address / Name:	50 York Street / St	t. Patricks						Bldg. Permit: BLDM-	065327-2017
Neighborhood:	Wellington Harrin	ngton	Special F	Permit:	N/A	Lot Area (SF):	32,535	Gross Floor Area by	Use (SF):
Developer:	Just-A-Start		All Housi	ng Units:	16	Floor-Area Ratio:	0.71	Residential:	22,417
Permit Type:	Comprehensive F	Permit	Affordabl	e Units:	16	Parking:	See note	Total GFA:	22,417
Project Type:	New Construction	n	Zoning:		C-1				
Notes:	-	6 unit affordable r 91 comprehensive		-		fire in 2016 under ed across developr	nent with		
Subtotals:	All Units: 321	Parking Spaces:	781	Hotel Rooms:	50			Gross Floor Area by	Use (SF):
								Hotel:	32,485
								Institutional:	742,716
								Office/R&D:	46,891
								Parking Garage:	141,745
								Residential:	1,059,143
								Retail:	76,326
								Total GFA:	2,099,306



Development Log - Projects by Neighborhood

Neighborhood 1 - East Cambridge	Primary Use	Developer	Project Stage
1 Broadway / NoMa - Existing Building Phases 1-3, 5	Retail	MIT	Bldg. Permit Granted
145 Broadway / MXD Infill/Akamai Building	Office/R&D	Boston Properties	Bldg. Permit Granted
135 Broadway North / MXD Infill	Residential	Boston Properties	Permit Granted/AOR
135 Broadway South / MXD Infill	Residential	Boston Properties	Permit Granted/AOR
Cambridge Crossing Remaining Master Plan	Residential	DivcoWest	Permit Granted/AOR
100 Cambridgeside Place / Cambridgeside Galleria Office Conversion	Office/R&D	New England Development	Bldg. Permit Granted
11 Education Circle / EF Building 3 including Student Housing	Institutional	EFEKTRA Schools, Inc	Complete
107 First Street / First Street Assemblage Parcel B	Residential	Urban Spaces LLC	Bldg. Permit Granted
121 First Street / First Street Assemblage Parcel A	Office/R&D	Urban Spaces LLC	Complete
161 First Street / Binney St. Alexandria Master Plan	Office/R&D	Alexandria Real Estate	Permit Granted/AOR
85 First Street / First Street Assemblage Parcel D	Retail	Urban Spaces LLC	Complete
22 Hurley Street / First Street Assemblage Parcel C	Residential	Urban Spaces LLC	Permit Granted/AOR
222 Jacobs Street / Cambridge Crossing Bldg J/K	Office/R&D	DivcoWest	Bldg. Permit Granted
41 Linskey Way / Binney St. Alexandria Master Plan	Office/R&D	Alexandria Real Estate	Permit Granted/AOR
165 Main Street / NoMa - Phase 4 Podium	Residential	MIT	Complete
165 Main Street / NoMa - Phase 4 Residential Tower	Office/R&D	MIT	Permit Granted/AOR
325 Main Street / MXD Infill/Google Building/Former Coop Site	Office/R&D	Boston Properties	Permit Granted/AOR
181 Morgan Avenue / Cambridge Crossing Bldg Q1	Office/R&D	DivcoWest	Bldg. Permit Granted

Neighborhood 1 - East Cambridge	Primary Use	Developer	Project Stage
200 Msgr. O'Brien Highway / Ascend Mass RMD	Retail	Ascend Mass LLC	Permit Granted/AOR
263 Msgr. O'Brien Highway / Somerbridge Hotel	Hotel	Somerbridge Hotel LLC	Permit Granted/AOR
101/111 North First Street / Cambridge Crossing Bldg W	Retail	DivcoWest	Bldg. Permit Granted
2 North First Street / Cambridge Crossing Bldg I	Residential	DivcoWest	Permit Granted/AOR
50 Rogers Street / Binney St. Alexandria Master Plan	Residential	Alexandria Real Estate	Bldg. Permit Granted
249 Third Street	Residential	Equity Residential	Bldg. Permit Granted
585 Third Street / Constellation Theatre/Cambridge Research Park	Theater	Constellation	Permit Granted/AOR
40 Thorndike Street / Courthouse Redevelopment	Office/R&D	Leggat McCall	Permit Granted/AOR
350 Water Street / Cambridge Crossing Bldg G	Office/R&D	DivcoWest	Bldg. Permit Granted
450 Water Street / Cambridge Crossing Bldg H	Office/R&D	DivcoWest	Bldg. Permit Granted
Neighborhood 2 - MIT / Area 2	Primary Use	Developer	Project Stage
25 Hayward Street / SoMa Garage - MIT Kendall Square	Parking Garage	МІТ	Bldg. Permit Granted
238 Main Street / MIT Kendall Square Building 3/18 Hayward St	Office/R&D	МІТ	Bldg. Permit Granted
292 Main Street / MIT Kendall Square Building 4	Institutional	MIT	Bldg. Permit Granted
314 Main Street / MIT Kendall Square Building 5	Office/R&D	MIT	Bldg. Permit Granted
380 Main Street / MIT Kendall Square Building 6	Retail	MIT	Permit Granted/AOR
189 Vassar Street / New MIT Undergraduate Dormitory	Institutional	MIT	Bldg. Permit Granted

Neighborhood 2 - MIT / Area 2	Primary Use	Developer	Project Stage
84 Wadsworth Street / MIT Kendall Square Building 2	Office/R&D	MIT	Permit Granted/AOR
Neighborhood 3 - Wellington Harrington	Primary Use	Developer	Project Stage
399 Binney Street / 1 Kendall Square Addition	Office/R&D	DivcoWest	Bldg. Permit Granted
1043-1059 Cambridge Street / University Monument Site	Residential	418 Real Estate	Permit Granted/AOR
747 Cambridge Street / Polish Club	Residential	747 Cambridge St , LLC	Permitting
850 Cambridge Street / King Open School Complex	Institutional	City of Cambridge	Complete
305 Webster Avenue / Columbia Auto Parts Site	Residential	M & H Realty Trust	Bldg. Permit Granted
50 York Street / St. Patricks	Residential	Just-A-Start	Complete
Neighborhood 4 - The Port/Area IV	Primary Use	Developer	Project Stage
47 Bishop Allen Drive / Mass & Main	Residential	Watermark Central Venture	Complete
5 Columbia Street / Mass & Main	Residential	Watermark Central Venture	Complete
6-10 Essex Street	Residential	3 MJ Associates LLC	Complete
730-750 Main Street	Office/R&D	MITIMCO	Permit Granted/AOR
907 Main Street	Hotel	Patrick Barrett	Bldg. Permit Granted
54 Market Street / Squirrelwood	Residential	Just-A-Start Corporation	Bldg. Permit Granted
415 Massachusetts Avenue / Mass & Main	Residential	Watermark Central Venture	Bldg. Permit Granted
140-142 Prospect Street	Residential	Islamic Society of Cambridge	Permit Granted/AOR
Neighborhood 5 - Cambridgeport	Primary Use	Developer	Project Stage
300 Putnam Avenue	Residential	Biotech Realty Investors	Bldg. Permit Granted

Neighborhood 5 - Cambridgeport	Primary Use	Developer	Project Stage
20 Sidney Street / Old Star Market Location	Office/R&D	Forest City	Bldg. Permit Granted
Neighborhood 6 - Mid-Cambridge	Primary Use	Developer	Project Stage
212 Hampshire Street / Ryles	Residential	212 Hampshire St LLC c/o Ninoj Pradhan	Bldg. Permit Granted
Neighborhood 8 - Agassiz	Primary Use	Developer	Project Stage
1699 Massachusetts Avenue / Changsho Parking Lot	Residential	Lotus Harvard Enterprise	Bldg. Permit Granted
1785-91 Massachusetts Avenue / Frost Terrace	Residential	Capstone Communities LLC	Bldg. Permit Granted
Neighborhood 9 - Neighborhood 9	Primary Use	Developer	Project Stage
18-26 Chauncy Street / Basement Housing	Residential	Chestnut Hill Realty	Bldg. Permit Granted
3-5 Linnaean Street / Basement Units	Residential	Wullow Land Corporation	Permit Granted/AOR
1868 Massachusetts Avenue / Gourmet Express Redevelopment	Hotel	1868 Mass Ave LLC	Complete
75-77 New Street	Residential	AbodeZ Acorn LLC	Bldg. Permit Granted
253 Walden Street / Masse Hardware Parking Lot and Warehouse	Residential	Eric Hoagland	Complete
Neighborhood 10 - West Cambridge	Primary Use	Developer	Project Stage
24 Brattle Street / 1 JFK Street/Abbott Building/Corcoran Building	Retail	Regency Centers	Bldg. Permit Granted
16-18 Eliot Street	Residential	16-18 Eliot LLC	Permit Granted/AOR
57 JFK Street	Office/R&D	Raj Dhanda	Permit Granted/AOR

Neighborhood 11 - North Cambridge	Primary Use	Developer	Project Stage
20 Acorn Park / 500 Discovery Park/Discovery Park Master Plan	Office/R&D	Bulfinch Company	Bldg. Permit Granted
30 Acorn Park / 400 Discovery Park/Discovery Park Master Plan	Office/R&D	Bulfinch Company	Bldg. Permit Granted
40 Acorn Park / Garage B/Discovery Park Master Plan	Parking Garage	Bulfinch Company	Complete
35 Cambridgepark Drive	Office/R&D	Davis Companies/TDC Development	Bldg. Permit Granted
50 Cambridgepark Drive	Residential	Hanover Company	Permit Granted/AOR
201-203 Concord Turnpike / Lanes & Games	Residential	Criterion Development Partners	Bldg. Permit Granted
95-99 Elmwood Street	Residential	95-99 Elmwood Street LLC	Permit Granted/AOR
1991-2013 Massachusetts Avenue / St. James Development	Residential	Oaktree Development	Bldg. Permit Granted
2050 Massachusetts Avenue / Russell Apartments/North Cambridge Senior Center	Residential	Cambridge Housing Authority	Complete
Neighborhood 12 - Cambridge Highlands	Primary Use	Developer	Project Stage
605-609 Concord Avenue / Concord Wheeler Phase	Residential	Acorn Holdings	Permit Granted/AOR
671-675 Concord Avenue	Residential	HRI	Bldg. Permit Granted
95 Fawcett Street	Residential	95 Fawcett LLC	Bldg. Permit Granted
55 Wheeler Street / Abt Associates Site	Residential	55-9 Wheels Owner LLC	Permit Granted/AOR