PERKINS — EASTMAN

Human by Design

**CITY OF CAMBRIDGE** 

**TOBIN MONTESSORI AND VASSAL LANE UPPER SCHOOLS PROJECT** 

DECEMBER 2020

COMMUNITY PRESENTATION



# AGENDA DECEMBER 2020 COMMUNITY PRESENTATION

Project overview



Carolyn Day
Senior Associate
Perkins Eastman

Traffic update



Sean Manning
Principal
Vanasse Hangen Brustlin

Public art process



Hilary Zelson
Public Art Administrator
Cambridge Arts Council

Building design update



Caitlin Gilman
Associate
Perkins Eastman



**Carmen Torres** *Perkins Eastman* 

**Building walkthrough** 



Omar Calderon-Santiago Principal Perkins Eastman

Community feedback



Louis DePasquale
Manager
City of Cambridge

#### **DESIGN PROCESS**

14 MONTHS

#### 6 MONTHS

#### 6 MONTHS

**10 MONTHS** 

#### Feasibility Study

- Establish Program
- Establish Building Organization & Form

# Schematic Design

- Begin Building& Site Design
- Choose Structure & Mechanical Systems
- Traffic Studies

# Design Development

- Refine Design
- Choose Products
- Begin Details

## Construction Documents

- Document Design
- CreateConstructionDetails

#### **CROSSROADS**

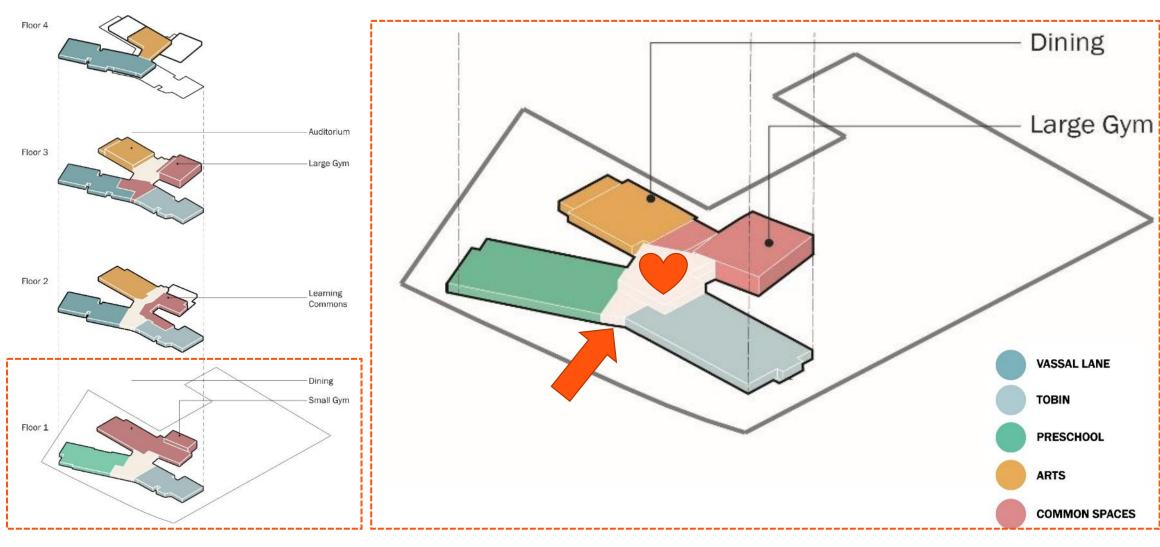
RELATIONSHIP BETWEEN THE PARTS

- All entries organized around "Heart of School"
  - Pedestrian entrances facing Vassal Lane and Concord Ave
  - Car arrival below grade
  - Bus arrival from west
- Short travel distances
- Easy to separate wings
  - Increased security
  - Weekend/evening use can be segregated

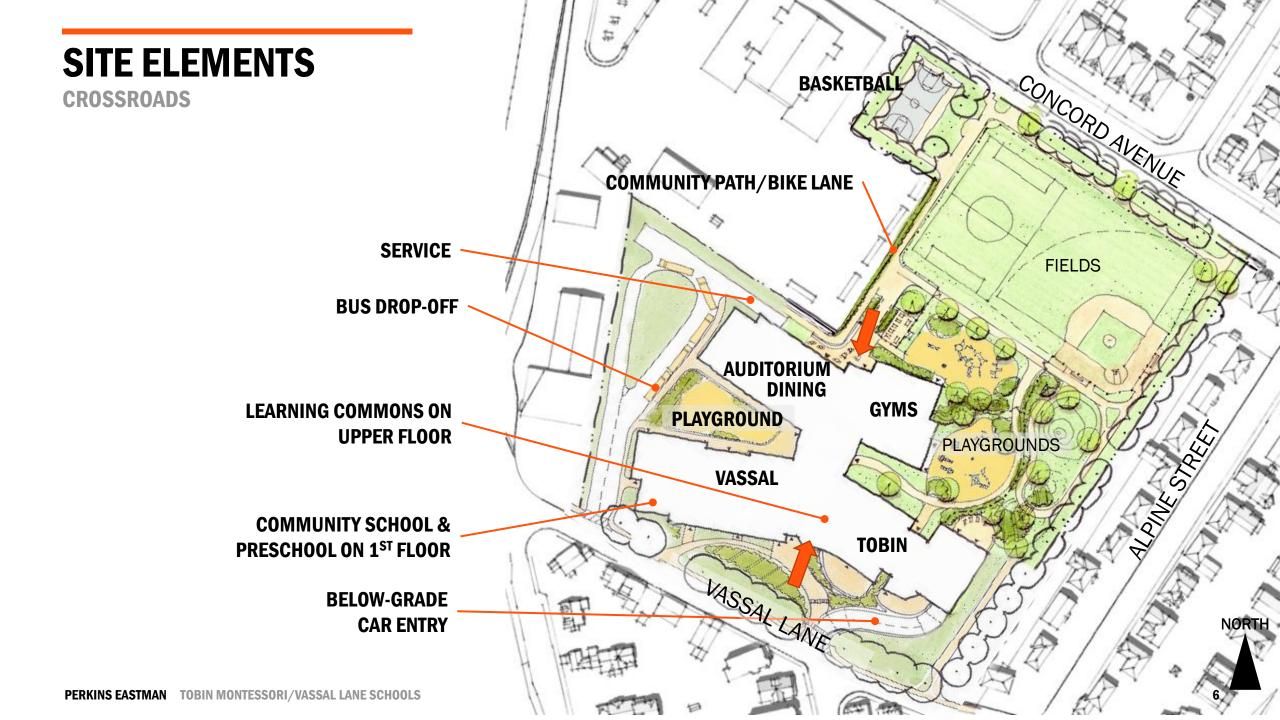


### **STACKING DIAGRAMS**

#### **CROSSROADS**



NOTE: Mechanical penthouses and rooftop terraces not shown PERKINS EASTMAN TOBIN MONTESSORI/VASSAL LANE SCHOOLS





#### **AGENDA**

- Progress Update on Traffic Assessment
- Mitigation and Improvement Actions
  - Site Planning
  - Off-Site / Neighborhood
- Next Steps



#### PROGRESS UPDATE ON TRAFFIC ASSESSMENT

- Comprehensive traffic assessment has been developed by VHB in collaboration with TP&T
- TP&T has found the traffic assessment is in-line with typical TIS guidelines and although it doesn't require certification, TP&T believes it is in accurate and fair assessment of the project



#### **MITIGATION + IMPROVEMENT ACTIONS**

**SITE PLANNING** 





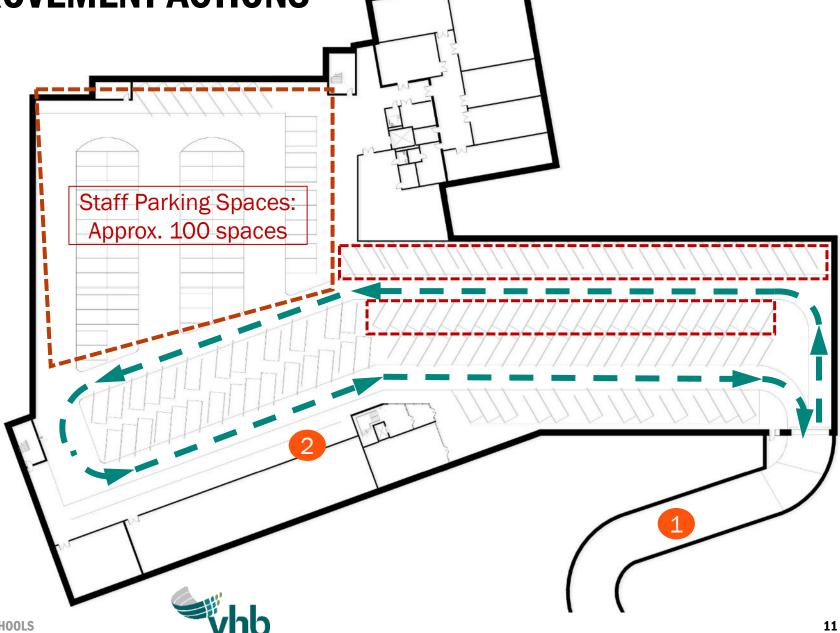
### **MITIGATION + IMPROVEMENT ACTIONS**

**SITE PLANNING** 

1 Sub-grade parking across from Standish

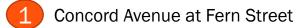
2 Student drop-off / pick-up

Parent/Student Drop-off / Pick-up
Travel Patterns



### **MITIGATION + IMPROVEMENT ACTION OPPORTUNITIES**

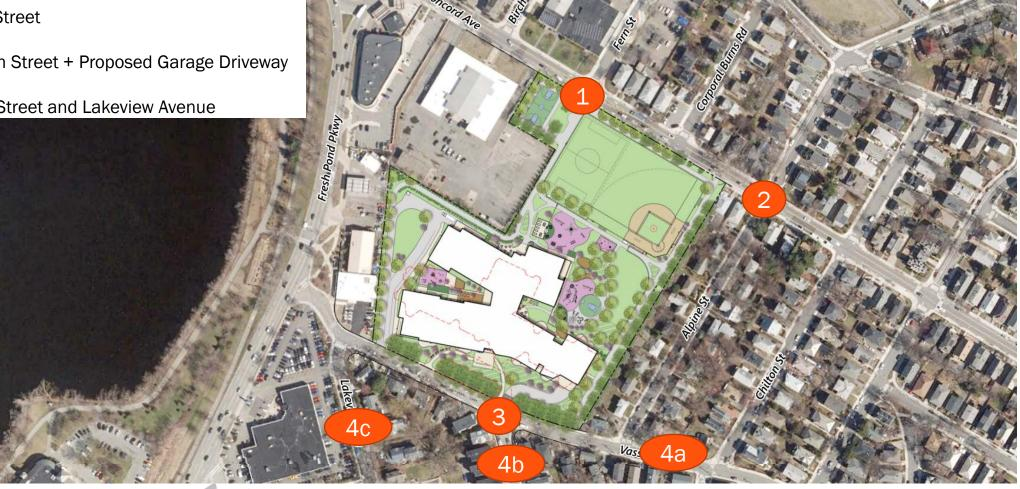
#### **OFF-SITE / NEIGHBORHOOD**



Concord Ave at Alpine Street

Vassal Lane at Standish Street + Proposed Garage Driveway

Vassal Lane, Standish Street and Lakeview Avenue



### POTENTIAL RRFB TREATMENT

#### Rapid rectangular flashing beacon (RRFB)

- LED lights flash only when the pedestrian push button is activated to warn drivers that a pedestrian is present in the crosswalk
- Lights flash only for time needed to safely cross the street turn off



RRFB East Boston, MA



#### RADAR EMBEDDED SCHOOL ZONE FLASHERS

- Radar alerts drivers to their current speed in comparison to the posted speed limit to try to slow speeds and create driver awareness
- School zone flashers would alert drivers of a set 20 mph speed limit within a school zone with flashing yellow beacons when in effect





### **HIGH VISIBILITY CROSSWALK MARKINGS**

- Wide retroreflective, textured pavement markings extended to face of curb
- Use inlay tape and thermoplastic tape rather than paint





#### TRANSPORTATION COLLABORATION

**MOVING FORWARD** 

- >TP&T reviews and approves Traffic Assessment prior to Planning Board review
- >PTDM Plan includes:
  - Single-occupancy vehicle mode-share reduction commitment
  - Transit Subsidies up to 65% or \$60/month
  - Gold Level Hubway Membership
  - Other transportation demand management (TDM) measures
  - Annual monitoring and reporting



#### TRANSPORTATION COLLABORATION

**MOVING FORWARD** 

- >PTDM Plan includes:
  - Employee Transportation Coordinator
  - Preferential Carpool Spaces
  - Bike/Walk incentives
    - Covered bicycle parking in garage and new Bluebikes station
    - Showers and changing rooms provided
    - Two shared use paths through site
    - Crossing officer



Hilary Zelson Public Art Administrator Cambridge Arts Council



# PUBLICART PROCESS



### **STEPS IN THE PROCESS**



	2019				2020				2021				2022				2023				2024			
	Winter	Spring	Summer	Fall																				
SUBMISSIONS:  Art jury formed, selects finalists  Community meetings  Site Committee formed and finalized																								
FINALISTS (VIRTUAL):  Finalists' proposal development  Community feedback on proposals  Site Committee interviews & selects finalists																								
ARTISTS' CONTRACTS:  Artists' contracts  Artists engage with community;  Detailed design development with stakeholders;  Public Art Commission feedback																								
FABRICATION																								

#### **OUTDOOR ART SPACES**

**OVERALL SITE** 



Omar Calderon-Santiago Principal Perkins Eastman



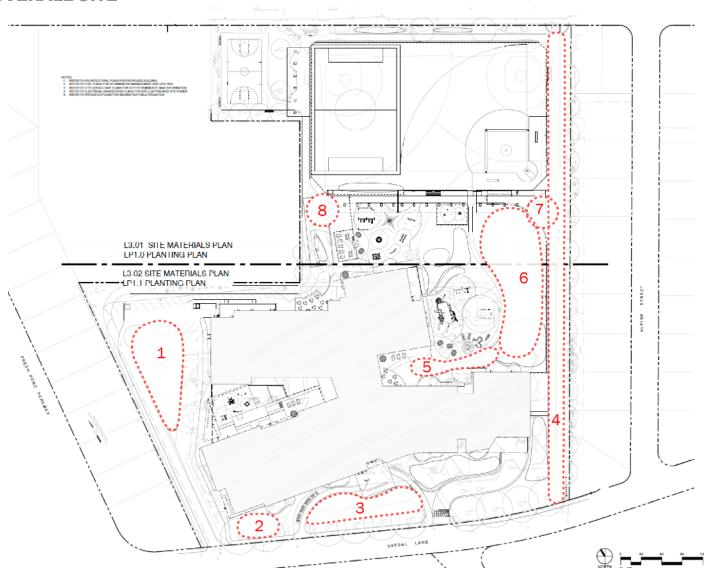
## ART AS AN ENGAGING LEARNING EXPERIENCE

#### Some considerations:

- Hands-on, real world learning experiences
- Joyful, culturally responsive learning experiences
- Interpretive installations exploring wellness at all scales
- Interpretive experiences of the history of the place

#### **OUTDOOR ART SPACES**

**OVERALL SITE** 



### ART AS AN ENGAGING LEARNING EXPERIENCE

#### Some considerations:

- Hands-on, real world learning experiences
- Joyful, culturally responsive learning experiences
- Interpretive installations exploring wellness at all scales
- Interpretive experiences of the history of the place



Caitlin Gilman Associate Perkins Eastman



# BUILDING DESIGN

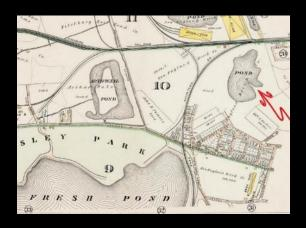




### **A BIT OF HISTORY**

#### **TIMELINE OF TRANSFORMATION**







#### **Last Ice Age – Kettle Lakes**



Fresh pond, a kettle lake left behind.

#### Clay Deposits - Industrialization



Site was quarried to create manufactured ballast bricks.

#### **Waste Collection Point**



The site was used as a city waste site.

### **A BIT OF HISTORY**

#### **MORE RECENT TRANSFORMATION**



Montessori students, agency and self guided inquiry using every available surface as a place for learning.

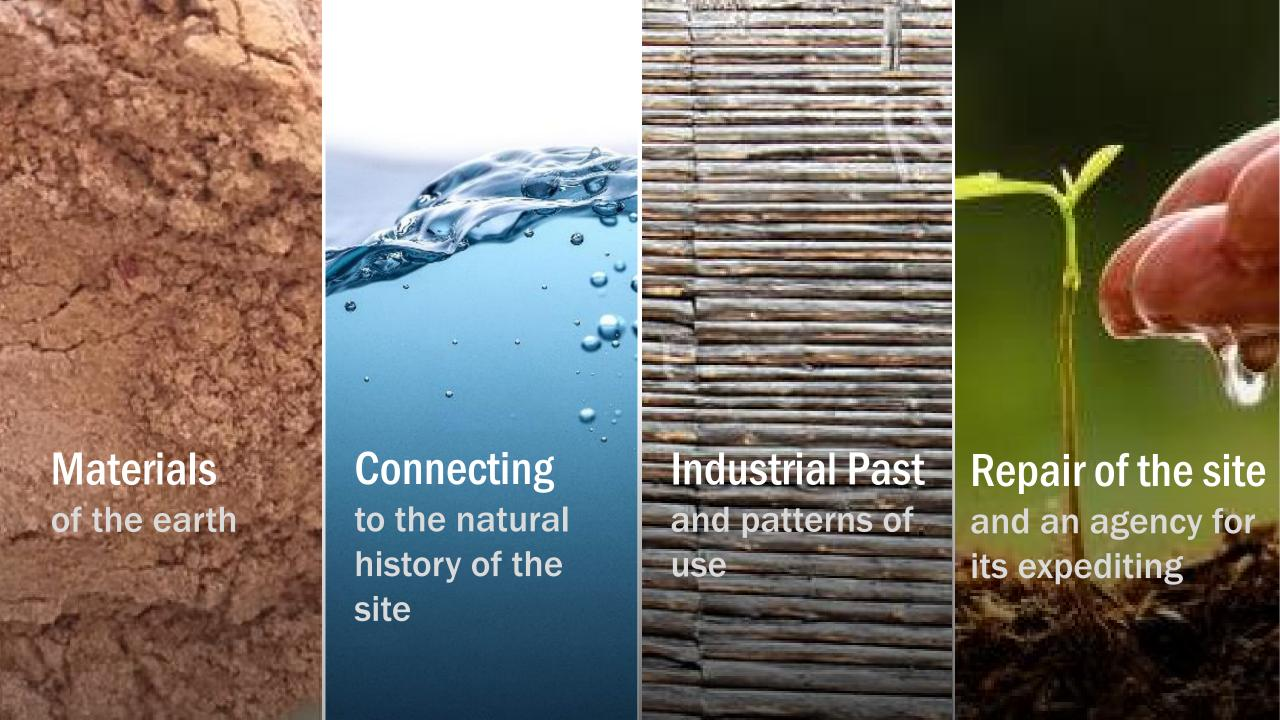
#### **Tobin Montessori School**



**TOBIN MONTESSORI VASSAL LANE SCHOOLS** 







### **ELEMENTS**







# **EARTH** ASPIRATIONS



Education that grew from a clay pit

Ties to Montessori teaching philosophy



# WATER ASPIRATIONS



History

Stormwater

Geothermal









# AIR ASPIRATIONS



Indoor air quality

Occupant comfort, health and wellness

**Outdoor connection** 







# FIRE ASPIRATIONS

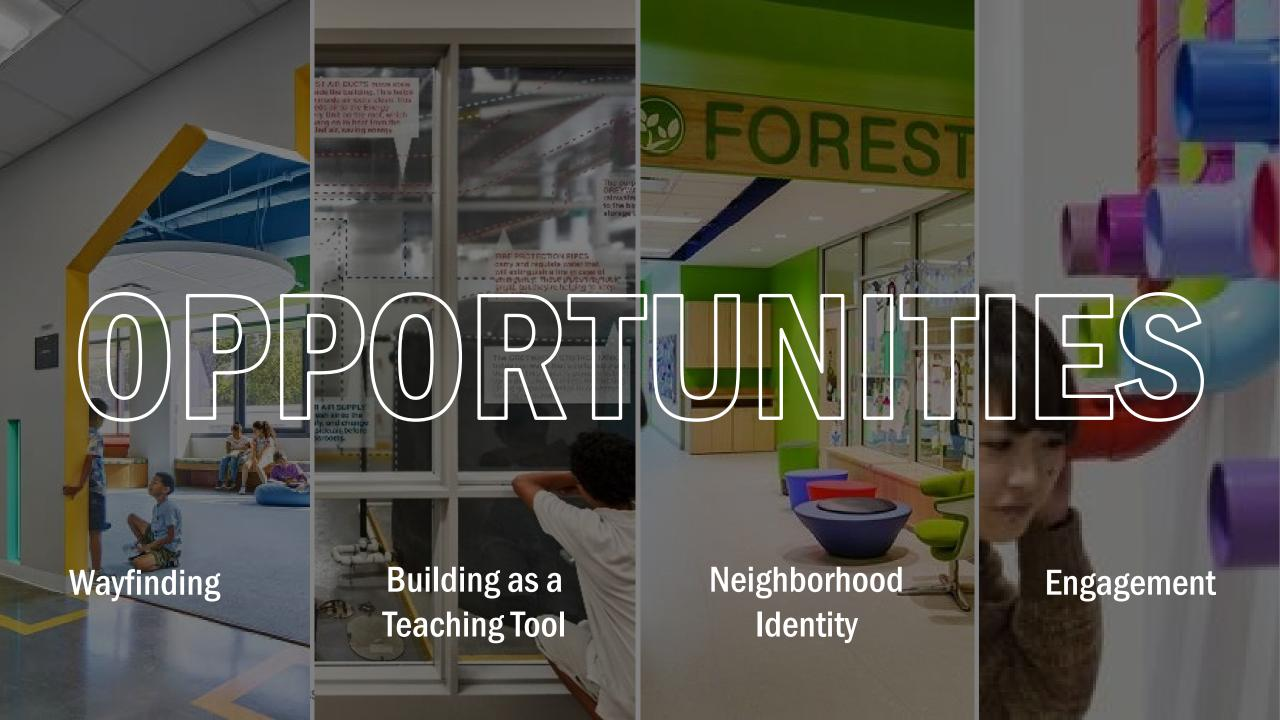


Solar energy and Net Zero goals

Nurturing and shaping school education

**Daylighting** 

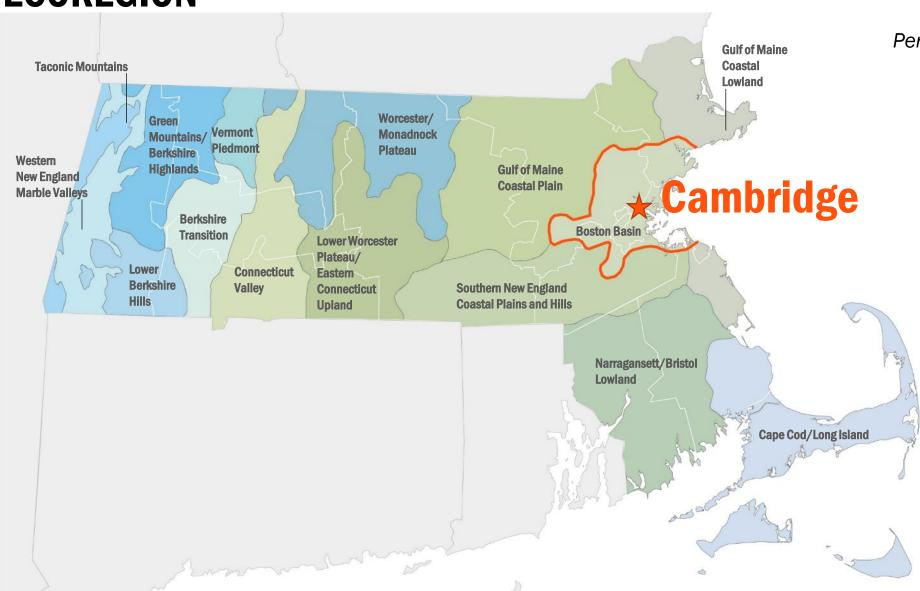




**ECOREGION** 

Carmen Torres
Designer
Perkins Eastman





Source: Griffith, G.E., Omernik, J.M., Bryce, S.A., Royte, J., Hoar, W.D., Homer, J.W., Keirstead, D., Metzler, K.J., and Hellyer, G. "Ecoregions of New England (Poster)", U.S. Geological Survey (2009) Web & Bplant.org

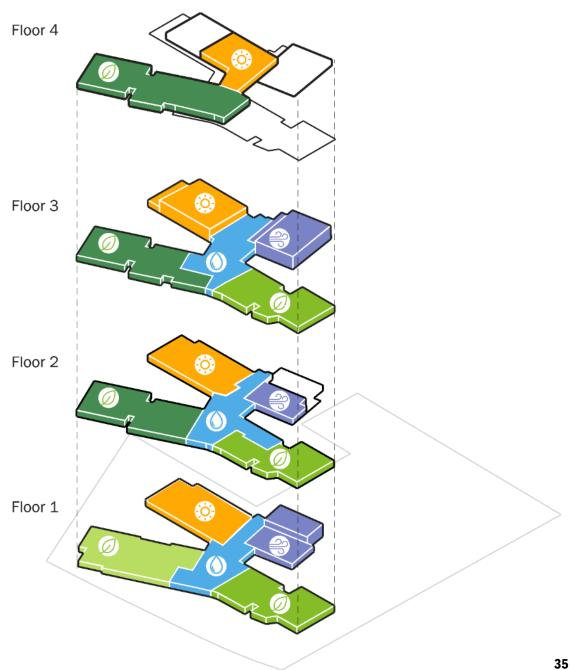
### **ORGANIZATION**







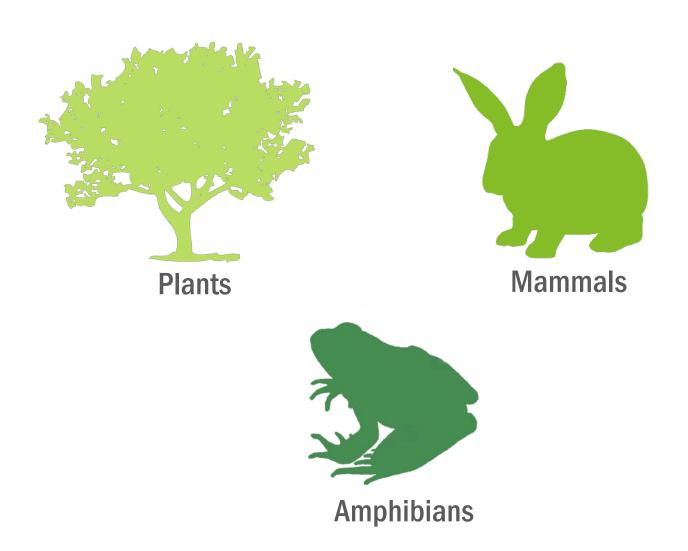








### **EXAMPLES OF OPPORTUNITIES**



# **EARTH** ECOREGION











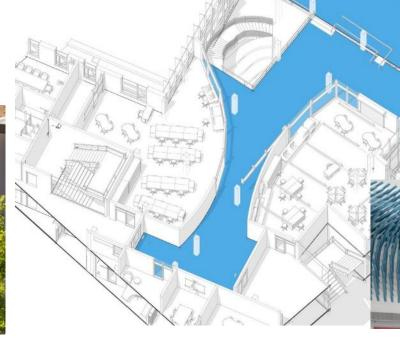
# WATER ECOREGION













# AIR ECOREGION















# FIRE ECOREGION









# PLEASE REFER TO VIDEO FOR THIS PORTION OF THE PRESENTATION





**CITY OF CAMBRIDGE** 

**TOBIN MONTESSORI AND VASSAL LANE UPPER SCHOOLS PROJECT**DECEMBER 2020

PERKINS — EASTMAN

Human by Design

COMMUNITY PRESENTATION

