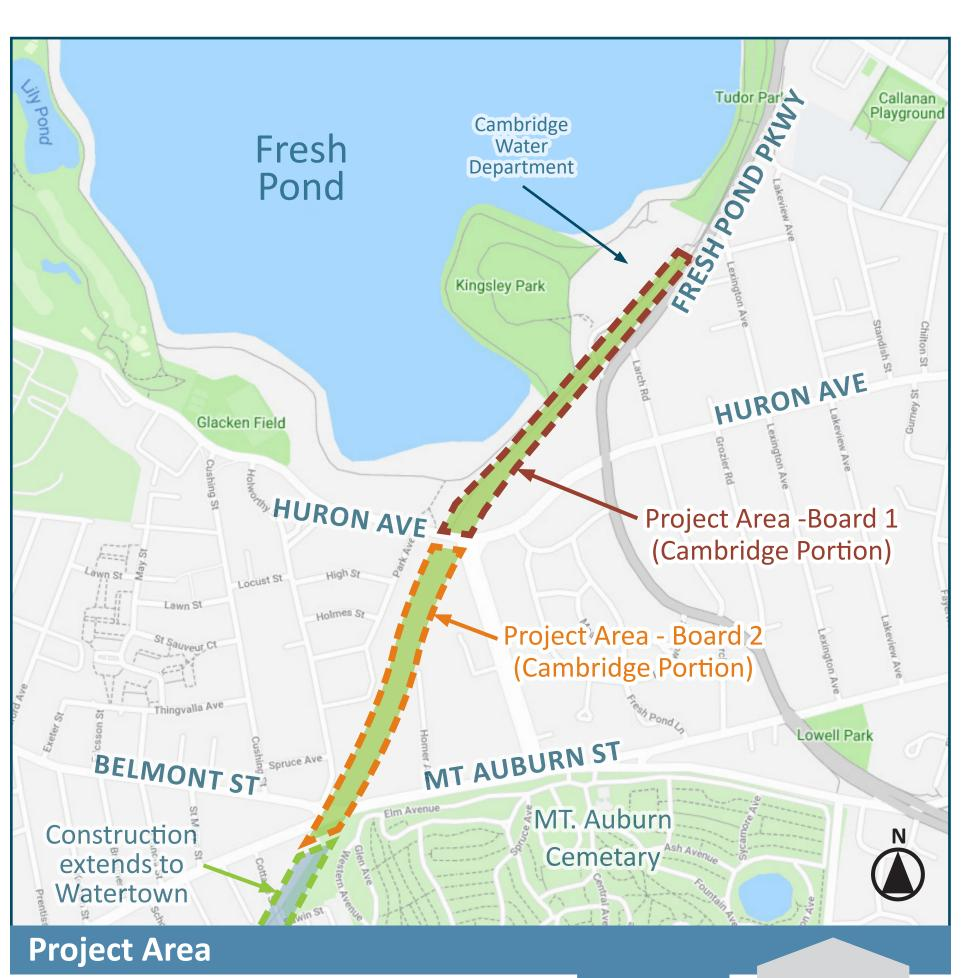
# BELMONT STREET/HOLWORTHY STREET TO HURON AVENUE UNDERPASS (PROPERTY OWNED BY DCR)







The Watertown-Cambridge Greenway, a multi-use pathway along the former Boston & Maine Railroad Line in Watertown and Cambridge, is currently under construction. Once complete, this Greenway will extend from the Arlington St./Nichols Avenue/Crawford St. intersection in Watertown to the entrance of the Cambridge Water Department on Fresh Pond, for a total of 1.25 miles.

The purpose of this project is to **enhance pedestrian and bicycle movement** in Cambridge and Watertown, while **providing an alternative travel option for commuters and recreational users.** This multi-use Greenway will provide an important regional connection linking the Charles River Path System, the Minuteman Bikeway, the Alewife Greenway, and the Mystic River Reservation into an interconnected off-road pathway network.


The Commonwealth of Massachusetts Department of Conservation and Recreation (DCR) led the design and public engagement process and the Massachusetts Department of Transportation (MassDOT) is overseeing the construction of the project.

- To create an access at Holworthy Street a spur of the pathway will be constructed with accessibility standards including a retaining wall and proposed railing. This spur will require clearing on the west side of the proposed pathway from Mount Auburn Street going north.
- To accommodate the pathway with surface drainage going north from Holworthy Place to Huron Avenue there will need to be trees removed.
- 126 new trees will be planted in this section in addition to hundreds of understory shrubs, groundcover, ferns, and vines. New trees in this section include (Common Name):
  - Red Maple
  - 2 Shadblow Serviceberry
  - 2 Yellow Birch
  - 1 Pignut Hickory
  - 2 Shagbark Hickory
- 4 Eastern Redbud
- 5 Eastern White Cedar
- 2 Eastern Red Cedar
- 4 American Beech
- 6 American Holly
- 3 Tuliptree
- 2 Black Tupelo

- Hop Hornbeam
- 2 Common Witchhazel
- 4 White Spruce
- 17 Black Spruce
- Red Pine
- 6 Pitch Pine

- 6 Eastern White Pine
- 1 White Oak
- 3 Swamp White Oak
- Pin Oak
- Red Oak
- 1 Scarlet Oak

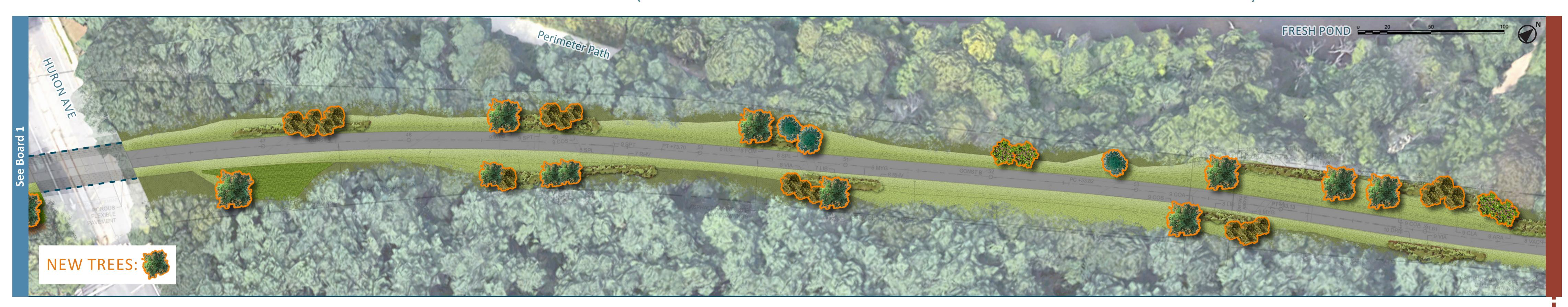








# HURON AVENUE TO CAMBRIDGE WATER DEPARTMENT (CITY OF CAMBRIDGE PROPERTY WITH DCR EASEMENT)





- To accommodate the pathway with surface drainage, swales, detention basins going north from Huron Avenue to the entrance of the Water Treatment Plant trees will be removed.
- Some areas that conflict with the pathway will be cleared, and trees that are not healthy and pose a safety hazard will be removed. These include small clusters of Red Oaks located along the former railroad at Huron Ave., a small cluster of Black Walnut, a few Norway Maples located along the former railroad approaching the Water Treatment Plant on the west side.
- Several large White Pines are dead along the east side of the pathway. The tops of trees, or large branches from the tops of trees, will be removed, leaving stubs or lateral branches that will no longer pose a hazard.
- The City Arborist determined that the large Oak near the maintenance building located between the existing multiuse path and the proposed pathway was in a state of such decay that it poses a safety hazard and should be removed.
- 69 new trees will be planted in this section in addition to hundreds of understory plants and 2 large wetland plant areas.

### New trees in this section include (Common Name):

- Speckled Alder
- Shadblow Serviceberry
- Black Birch

- 2 Pignut Hickory
- 6 Eastern Redbud
- 2 Eastern White Cedar
- 4 American Beech

3 Common Witchhazel

4 Black Tupelo

- Shubert Choke Cherry
  - Pitch Pine 10 Sassafras
- 3 Pin Oak

**Construction Timeline** 

Mobilization - August 2018

Construction- Fall 2018 thru Summer 2020

Completion- June 2020

## For More Information:

www.cmbridgema.gov/CDD/Projects Watertown-Cambridge Greenway

# Donny Dailey,

MassDOT Liaison-Highway Division DonnyDailey2@dot.state.me.us / 617.945.4272

#### Jennifer Letourneau,

Cambridge Public Works Project Manager jletourneau@cambridgema.gov / 617.349.4680

## Kate Riley,

Community Relations kriley@cambridgema.gov / 617.349.4870

# Watertown - Cambridge Greenway Project



2 Scarlet Oak

