City of Cambridge Community Development Department

Pedestrian Committee Meeting









December 17, 2020



Meeting Agenda

- 1. Zoom meeting protocols, minutes
- 2. Grand Junction Path
- 3. CambridgeSide Development
- 4. Tobin/Vassal Lane Schools Project
- 5. MIT Volpe Development
- 6. Other Project Updates
- 7. Public Comment
- 8. Subcommittees
- 9. Other Announcements



Minute taker: ?

Committee Member Instructions

- Committee members may speak and show webcam video
 - Use "Raise Hand" button to help manage discussion
 - *9 to Raise Hand by phone
- Please stay muted unless speaking
 - *6 to mute/unmute by phone





Public Comment Instructions

- Members of the public are muted and cannot show webcam video
- Public can write questions or ask for assistance in Q&A window at any time
 - Questions may be submitted at any time and will be addressed as time allows, during discussion/comment periods
- During the Public Comment period, use the "Raise Hand" button to signal you have a question/comment. A staff member will then enable you to unmute yourself.
 - *9 to Raise Hand by phone
 - *6 to Mute/Unmute by phone
- Please be respectful! Participants will be removed for inappropriate behavior

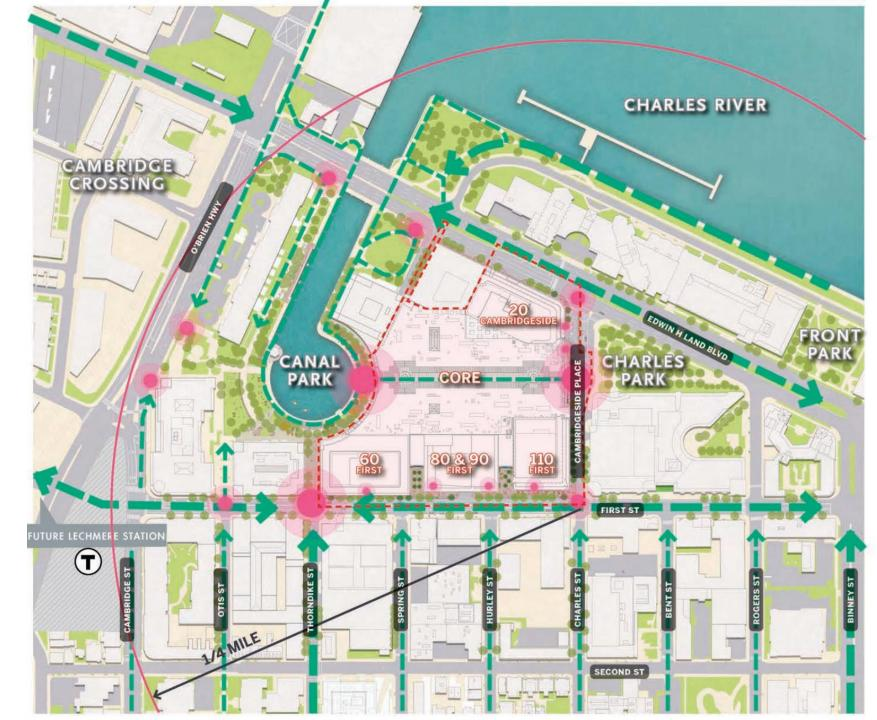


Minutes

Grand Junction Path

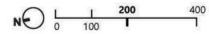
Bill Deignan, Community Development Dept

CambridgeSide Development



Connectivity Plan Pedestrian Circulation Plan

PUD-8 Special Permit CambridgeSide Cambridge, MA VOLUME II EXHIBIT CP.1



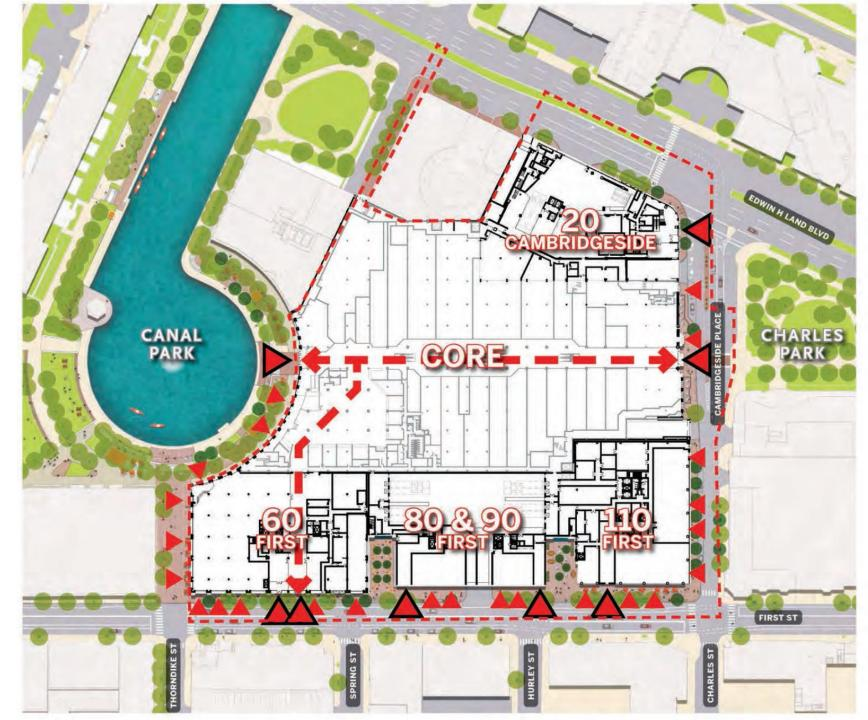
Legend

PUD-8 DEVELOPMENT PARCEL

ENTRY POINTS

- PEDESTRIAN CIRCULATION





Connectivity Plan Pedestrian Access Plan

PUD-8 Special Permit CambridgeSide Cambridge, MA

VOLUME II EXHIBIT CP.2

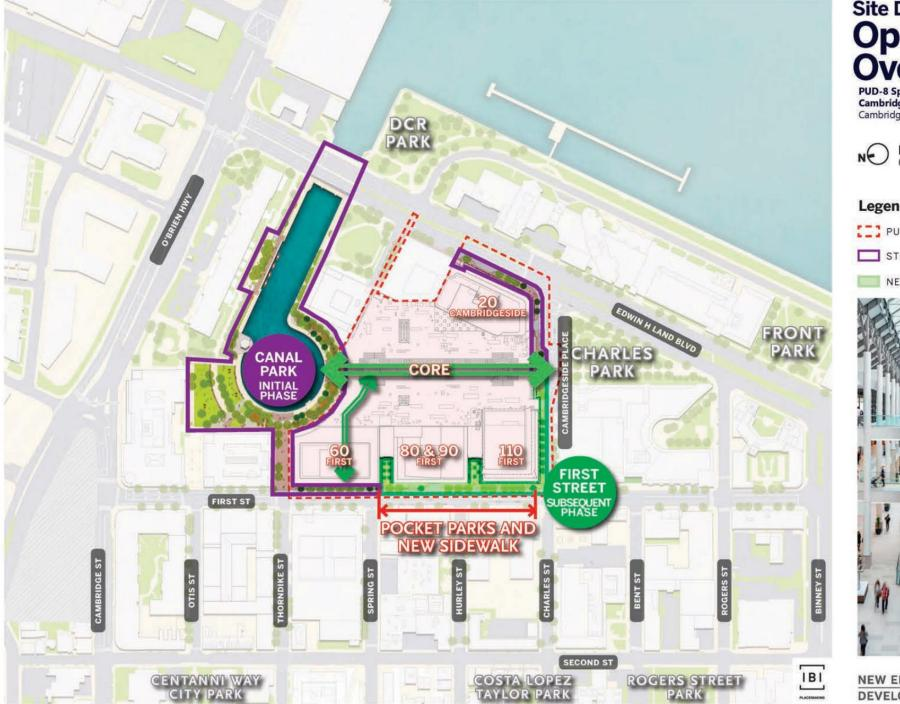
NO L 1 100 200 0 50 1 1

Legend

PEDESTRIAN ENTRY

PEDESTRIAN PATH


NEW ENGLAND DEVELOPMENT ELKUS MANFREDI ARCHITECTS



Site Development Plan Open Space Overview

PUD-8 Special Permit CambridgeSide Cambridge, MA

VOLUME II EXHIBIT SDP.14



Legend


PUD-8 DEVELOPMENT PARCEL

STREETSCAPE AND CANAL PARK

NEW SIDEWALK AND POCKET PARKS










ΪВІ


Open Space Plan Landscape Plan OPPORTUNITIES DIAGRAM : BRIDGE

PUD-8 Special Permit CambridgeSide Cambridge, MA










Open Space Plan Landscape Plan OPPORTUNITIES DIAGRAM : LANDSCAPE

PUD-8 Special Permit CambridgeSide Cambridge, MA

NO

SUPPLEMENT EXHIBIT 10









Open Space Plan Landscape Plan OPPORTUNITIES DIAGRAM : HARDSCAPE

PUD-8 Special Permit CambridgeSide Cambridge, MA

NO

SUPPLEMENT EXHIBIT 11







Open Space Plan Conceptual Illustrations


Lower Canal

PUD-8 Special Permit CambridgeSide Cambridge, MA

VOLUME II EXHIBIT OSP.5









Open Space Plan Conceptual Illustrations Great Lawn

INITIAL PHASE

PUD-8 Special Permit CambridgeSide Cambridge, MA

VOLUME II EXHIBIT OSP.6







NEW ENGLAND DEVELOPMENT ELKUS MANFREDI ARCHITECTS CS



















Open Space Plan Conceptual Illustrations First Street INITIAL PHASE PUD-8 Special Permit CambridgeSide Cambridge, MA

VOLUME II EXHIBIT OSP.10





Ground Floor & Activation Plan Streetscape View 80 & 90 FIRST STREET PUD-8 Special Permit CambridgeSide Cambridge, MA VOLUME II EXHIBIT AP.7











Ground Floor & Activation Plan Streetscape View 60 FIRST STREET

PUD-8 Special Permit CambridgeSide Cambridge, MA

VOLUME II EXHIBIT AP.5









Ground Floor & Activation Plan Streetscape View

110 FIRST STREET

PUD-8 Special Permit CambridgeSide Cambridge, MA VOLUME II EXHIBIT AP.9















Open Space Plan Conceptual Illustrations Site Paving

PUD-8 Special Permit CambridgeSide Cambridge, MA

VOLUME II EXHIBIT OSP.12















Open Space Plan Conceptual Illustrations Site Furnishings

PUD-8 Special Permit CambridgeSide Cambridge, MA

VOLUME II EXHIBIT OSP.13







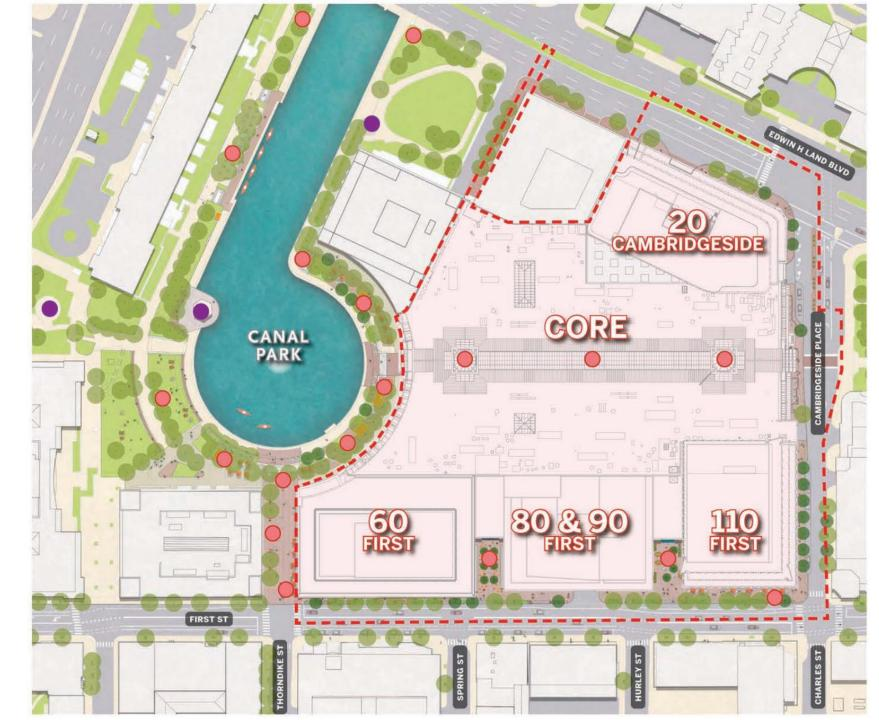


Open Space Plan Conceptual Illustrations Site Lighting PUD-8 Special Permit CambridgeSide Cambridge, MA **VOLUME II** EXHIBIT OSP.14



Іві

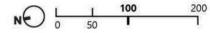
PLACEMAKING



Open Space Plan Conceptual Illustrations

Art and Activity Plan

PUD-8 Special Permit
CambridgeSide
Cambridge, MAVOLUME II
EXHIBIT OSP.15

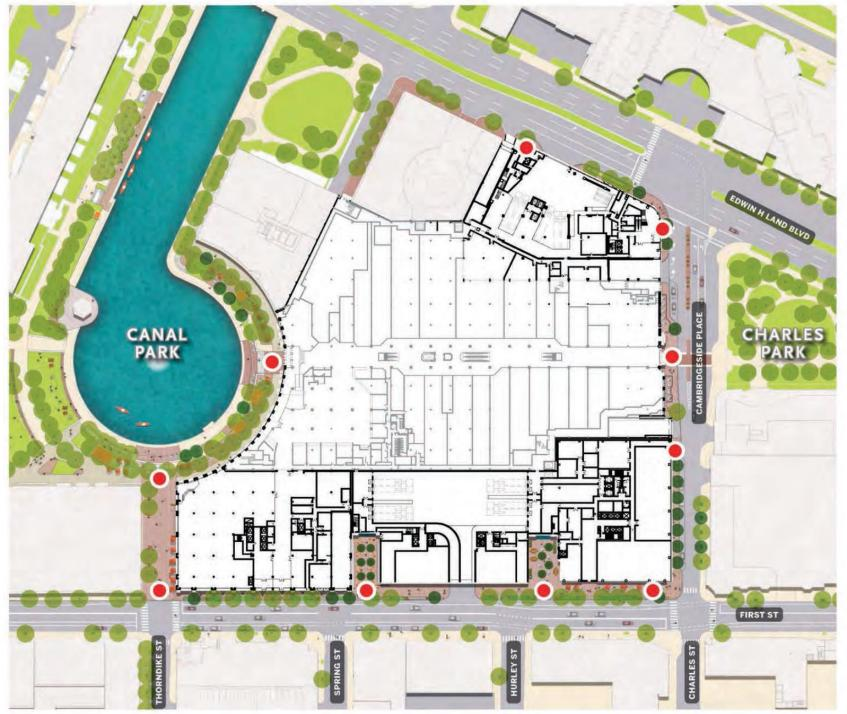


Legend

PUD-8 DEVELOPMENT PARCEL
ART / ACTIVITY LOCATION
EXISTING ART







Comprehensive Signage Plan Conceptual Wayfinding Signage Plan PUD-8 Special Permit CambridgeSide Cambridge, MA

VOLUME II EXHIBIT CSP.5

CONCEPTUAL LOCATION OF WAYFINDING SIGNAGE

NEW ENGLAND DEVELOPMENT ELKUS MANFREDI ARCHITECTS



Comprehensive Signage Plan Examples of Conceptual Signage PUD-8 Special Permit CambridgeSide Cambridge, MA

Ine

EXHIBIT CSP.6

Free Standing SITE, WAYFINDING, AND DIRECTORY



Tobin and Vassal Lane Schools

MITIGATION + IMPROVEMENT ACTIONS

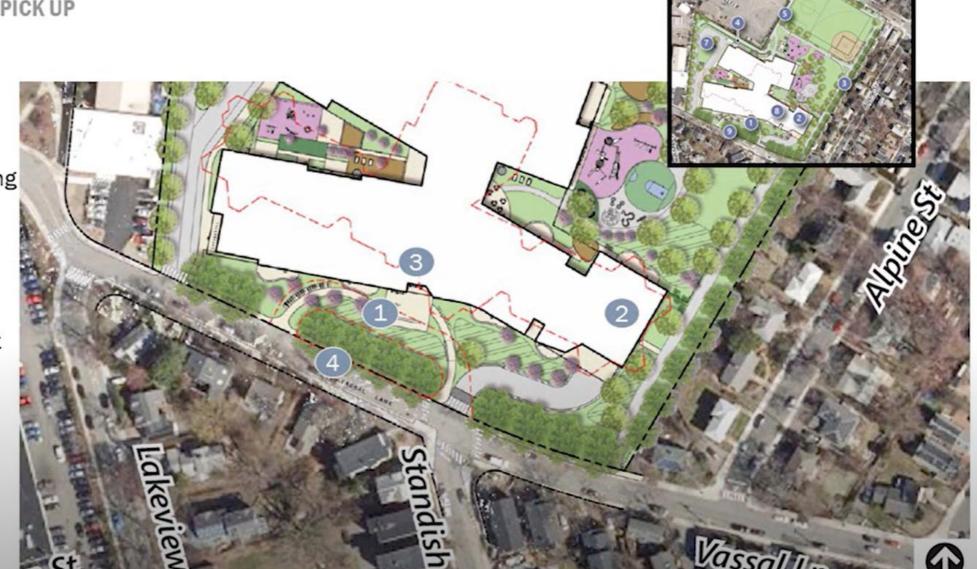
SITE PLANNING



AREA IMPROVEMENTS

STUDENT DROP OFF AND PICK UP

- Bike and bike share parking
- Below grade parking
- 3 Parent drop-off/ pick-up separated from busses
 - 4 Eliminate on-street drop-off





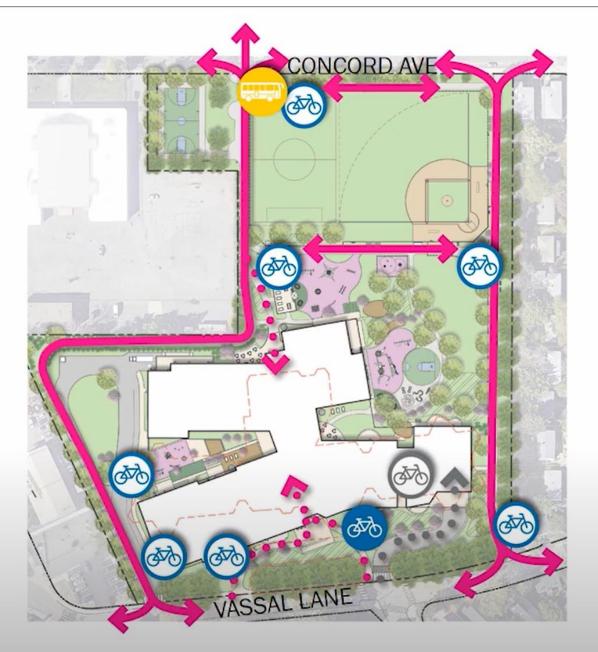
AREA IMPROVEMENTS

VASSAL LANE IMPROVEMENTS

- 1 School zone flashers
- 2 Sidewalk and pedestrian improvements
- 3 Traffic calming measures
- 4 Safety measures at Standish intersection



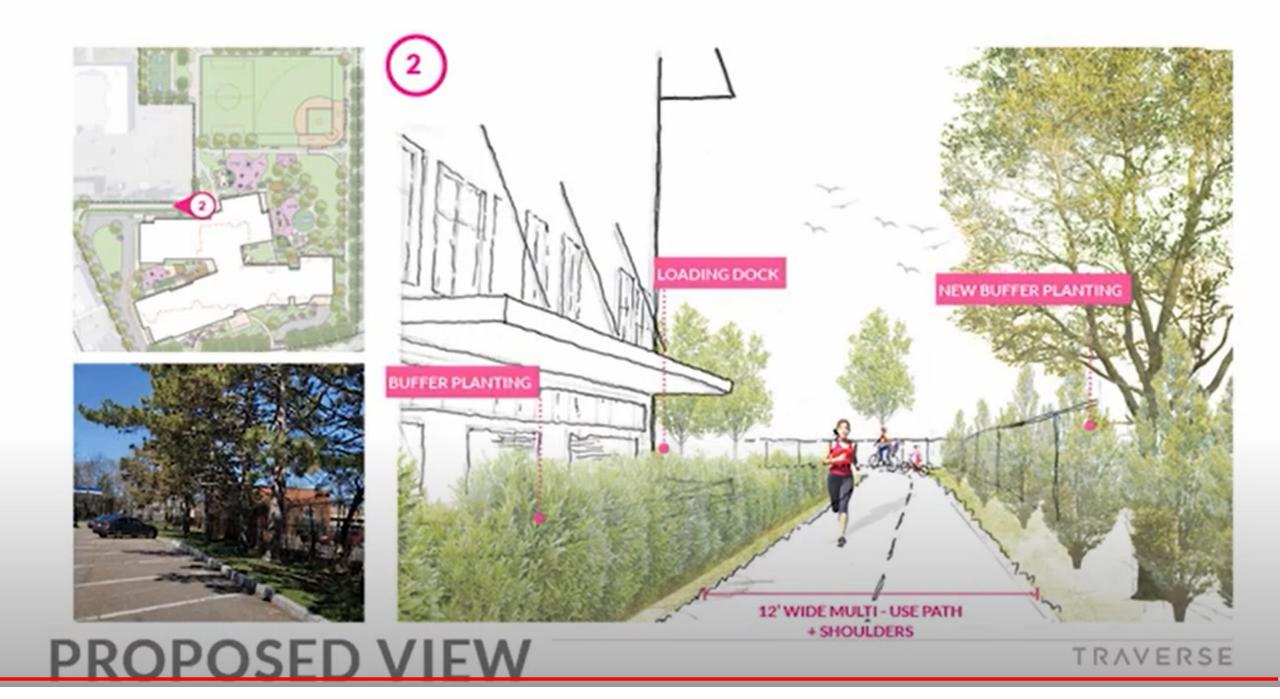


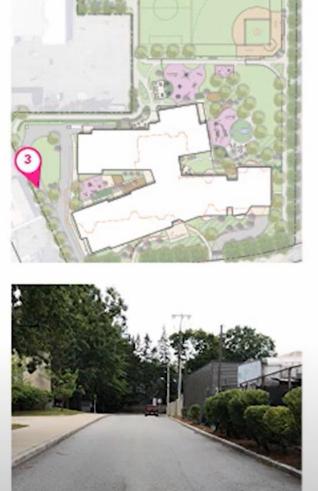




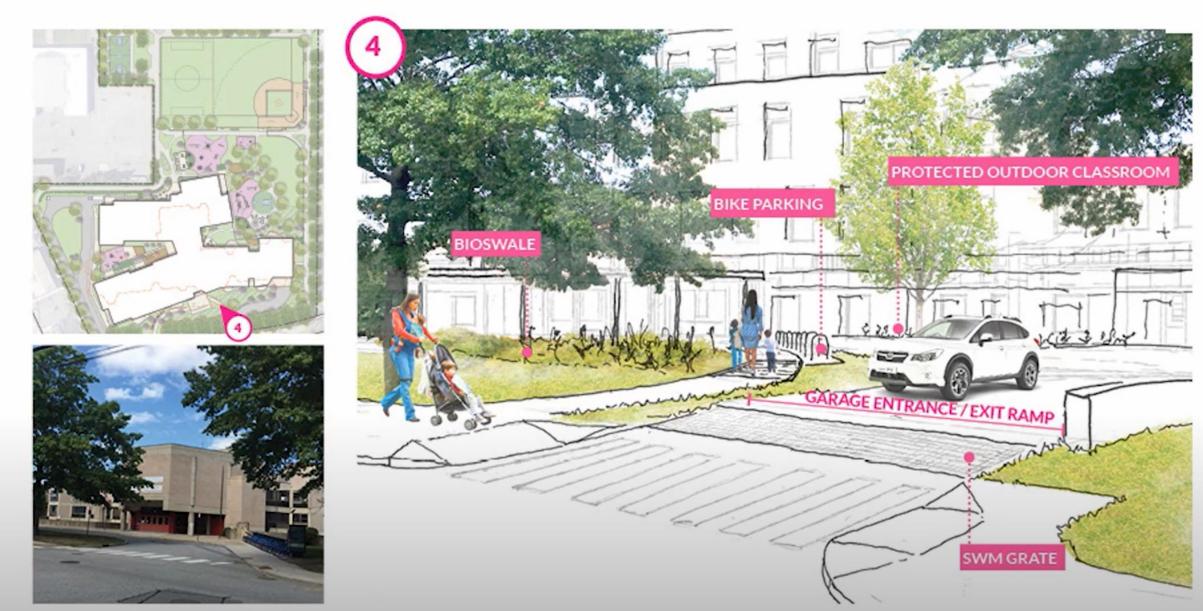
PEDESTRIAN + BIKE PATHS

















MIT Volpe Development

Public comment

Public Comment Instructions

- Use the "Raise Hand" button to signal you have a question/comment. A staff member will then enable you to unmute yourself.
 - *9 to Raise Hand by phone
- Questions can also be submitted using the Q&A button.



Subcommittee Work

Other Announcements

