
### CITY OF CAMBRIDGE | OCTOBER 11, 2023 LINEAR PARK REDESIGN PROJECT







## COMMITTEE ON PUBLIC PLANTING

#### PARK DESIGN UPDATES





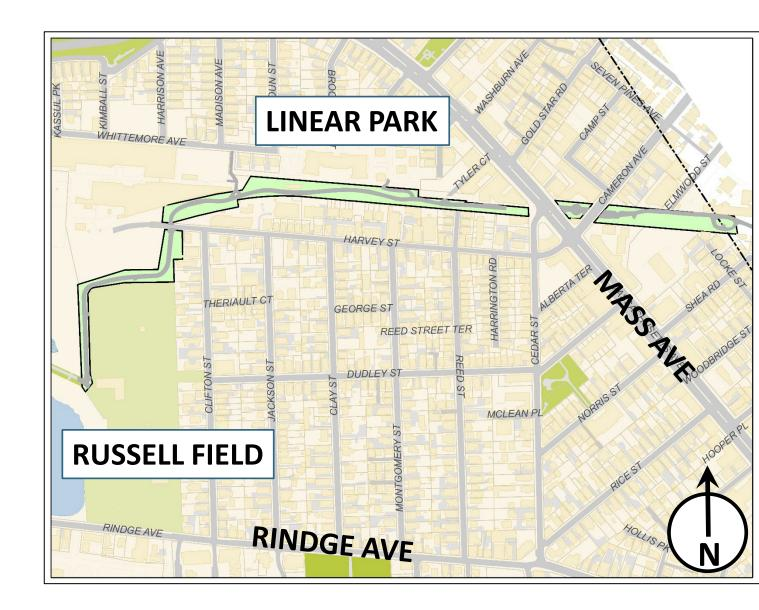


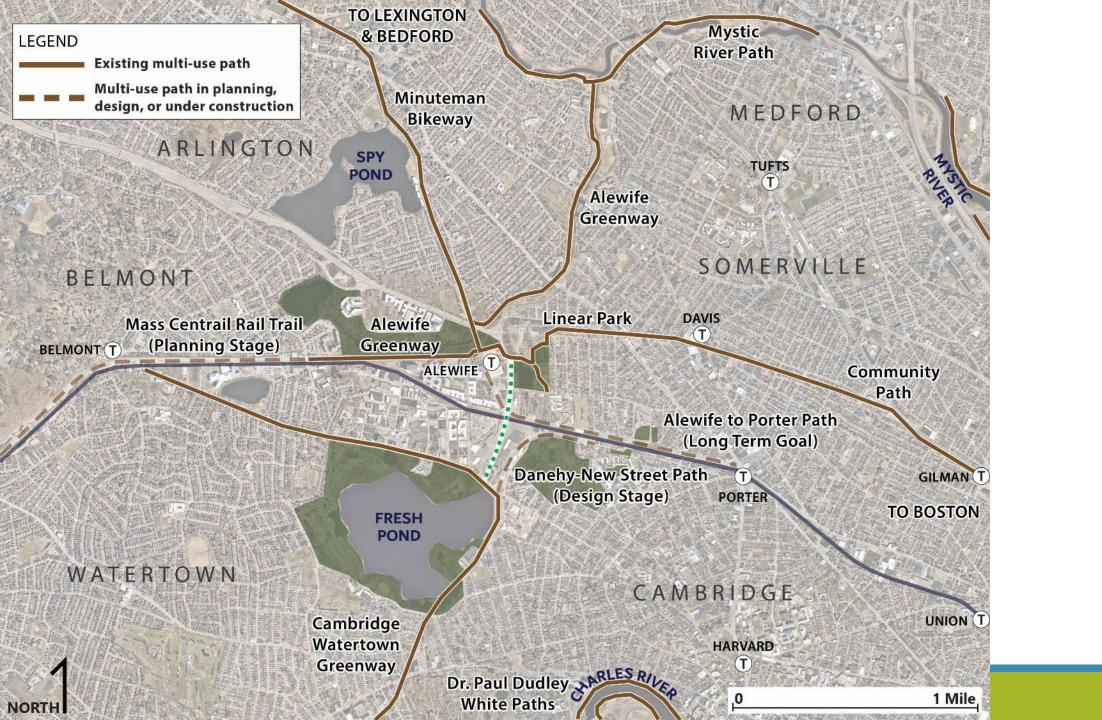


### PROJECT BACKGROUND

## **Linear Park Redesign**

- Renovation of Linear Park from Russell Field to Somerville-Cambridge line
- New path surface, trees and understory plantings, lighting, drainage, signage, seating, and opportunities for play
- Public art & placemaking







### **PUBLIC ENGAGEMENT**

### Public meetings

- Public Meeting 1: May 2022
- Public Meeting 2: November 2022
- Public Meeting 3: June 2023

### In person events

- > Site walk 1: May 2022
- Site walk 2: June 2022
- Paint the Path event: June 2022
- Park Design Tabling Event: June 2023







## Key responses to 2022 open-ended survey questions

~615 responses, over 2,000 open ended comments

### 1. What works well about Linear Park?

- > The park and path itself as a place to walk, bike, and exercise
- > Shade, trees, proximity to Alewife Station, Mass Ave and Davis Square

#### 2. What does not work well about Linear Park?

- Crowded, narrow, need more space for different users
- Lack of benches

### 3. It would be great if the Linear Park project included:

- More trees and enhanced landscaping
- Drinking fountains, benches, and tables



### **PROJECT VISION**

# The Linear Park Redesign project will reimagine a beloved and highly used community park and multi-use pathway.

The **outcomes** of a redesigned Linear Park are:

- To be an inclusive space and accommodating of all users
- Create an engaging community open space
- Strengthen neighborhood connections
- Be a resilient and biodiverse
   landscape suited for a changing
   climate

To enhance the experience of path users and park visitors, we will:


- Include playful and creative features
- Add new seating for all to enjoy
- Widen and differentiate paths of travel, where space allows



### **PROJECT GOALS**

## **Linear Park Project Goals**

- Widen the path where space allows for the high volume and mix of different users
- Add a variety of new seating and opportunities for natural play
- Establish stronger community access
- Retain tree canopy, add additional trees and understory plantings
  - Design park and pathway to minimize root zone impacts
  - Establish better soil and growing conditions
  - Minimize tree removals wherever possible with effort at transplanting





## PLANT PALETTE

## **Landscape Character**









## MATERIALS PALETTE


- Granite
- Goshen
- Stone dust surface













## PLAY PALLETTE

## Natural material for play









## STONE

- Play
- Explore off the main path
- Retain slope











## **PATH AMENITIES**

## **New Lighting**

- Install city parks standard (CREE)
- Many existing poles along Linear Park in poor condition





**Toomey Park in East Cambridge** 



## **PATH AMENITIES**

## Other Path Furniture


- Variety of seating types
  - Swinging bench like at Trolley Sq
  - Clustered seating,Cambridge Common
- Trash and recycling containers
- Water fountain & bottle filler station
- Emergency call boxes















## **Top Priority is to Maintain Healthy & Mature Canopy**

Proposed removals include:

Location	# of Removals	Caliper Inches	Reasoning	Species
Tyler Court to Cedar Street	5	12" x 5	<ul> <li>Poor condition</li> <li>Hollow, signs of rot and decay</li> </ul>	Cherry



A decaying Cherry tree planned for removal



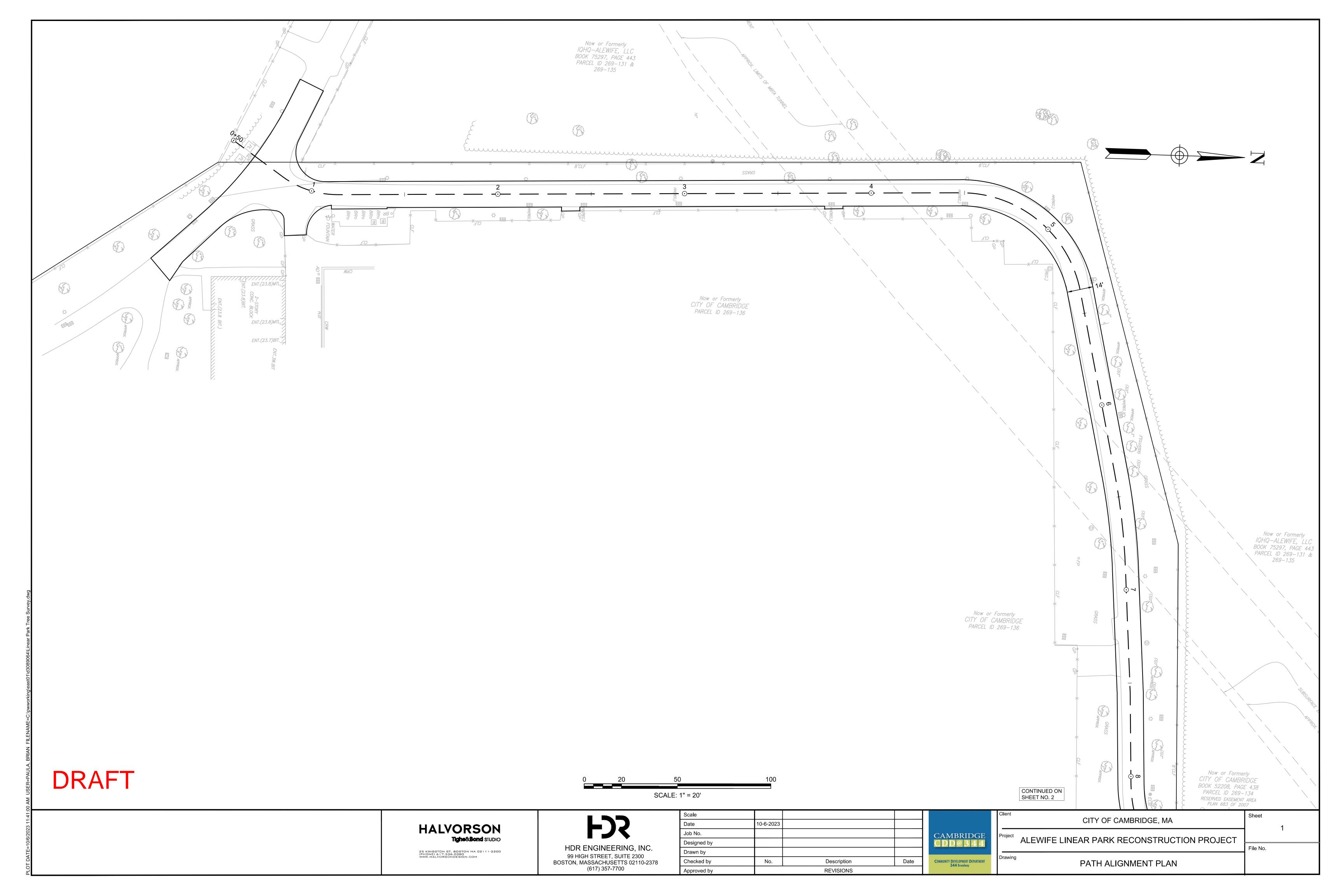
## PROPOSED PLANTING PLAN

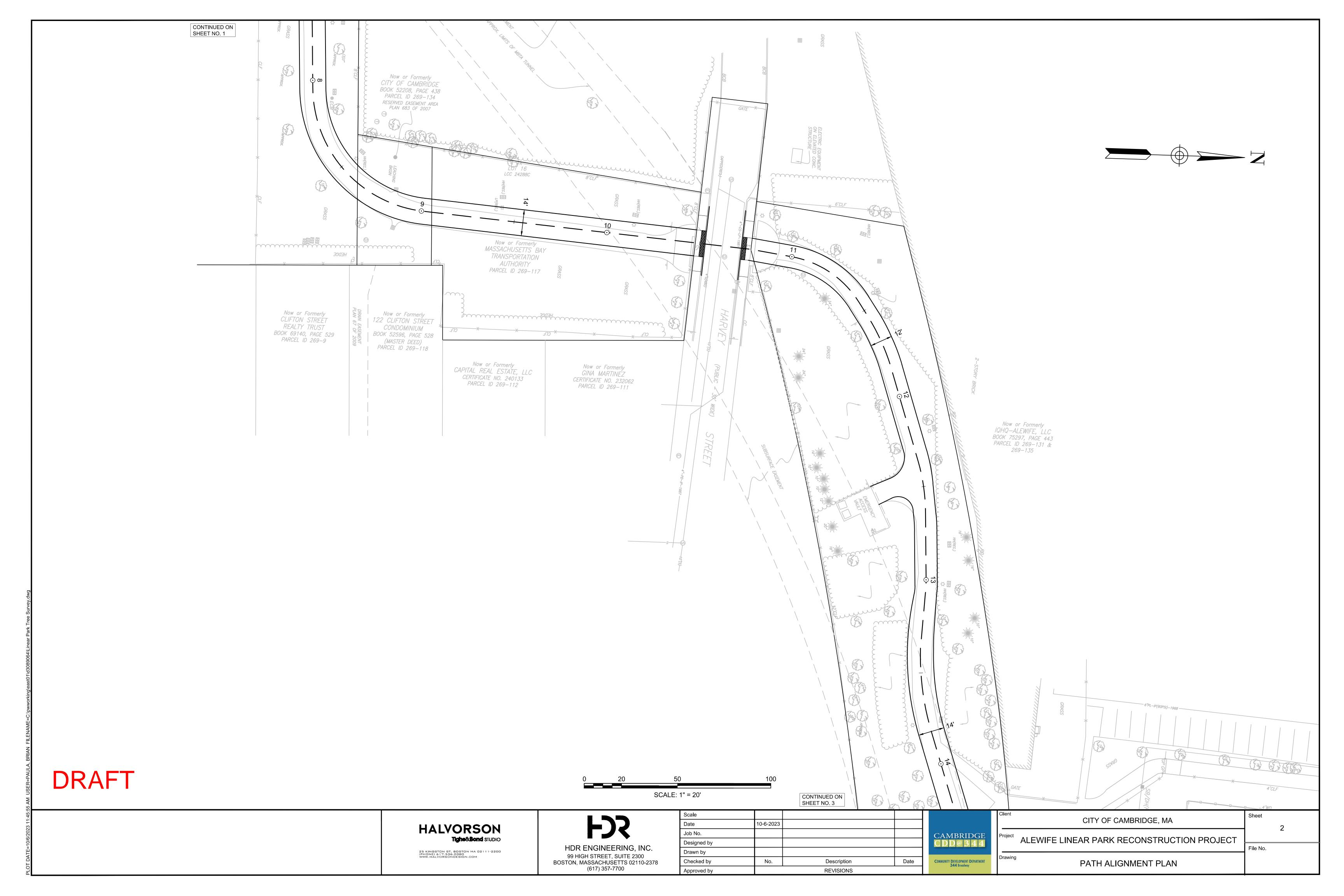
## Top Priority is to Add Additional Tree Canopy

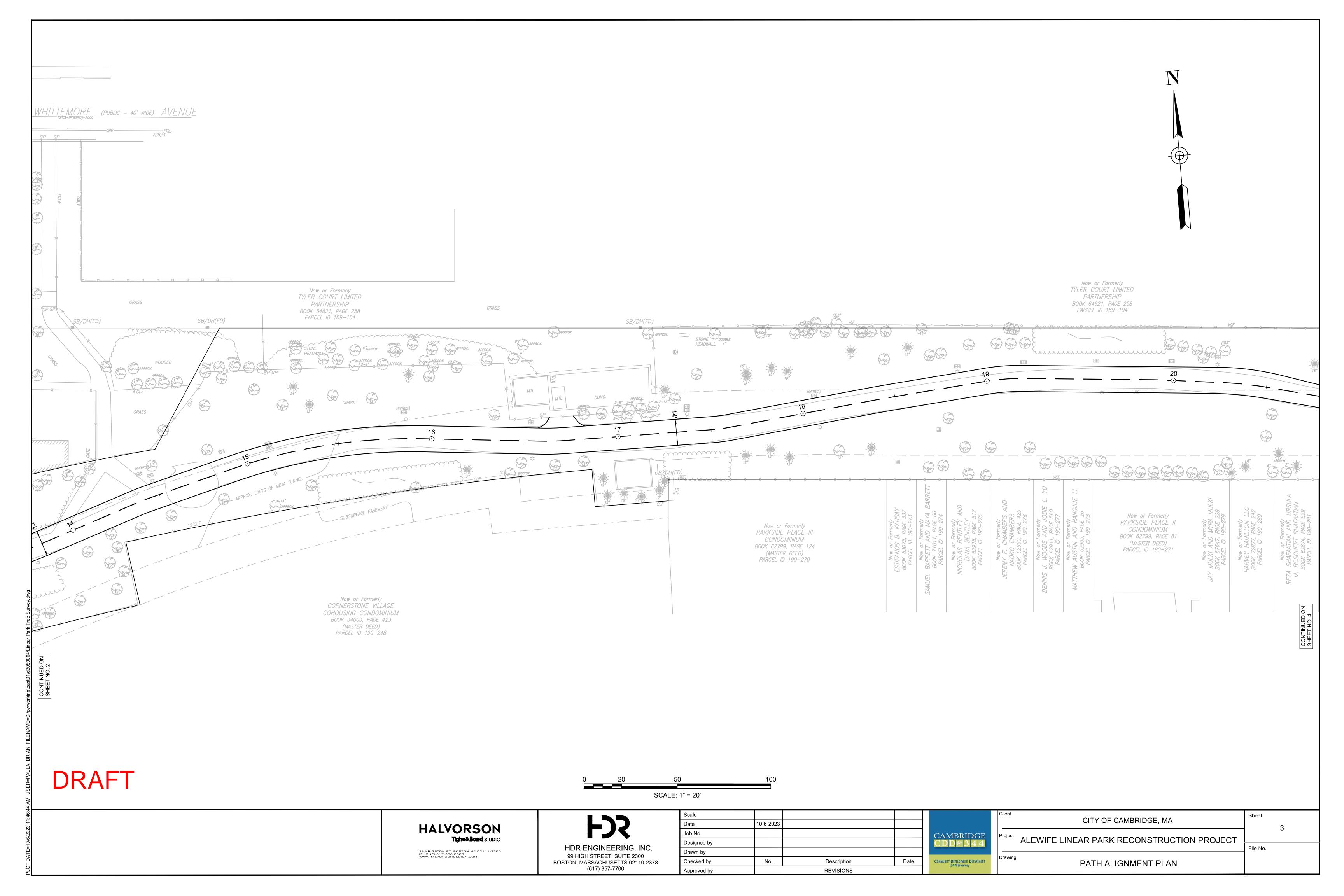
- We estimate that we'll plant between 120 and 150 trees as part of the Linear Park redesign process
- That's roughly 200-300 new caliper inches

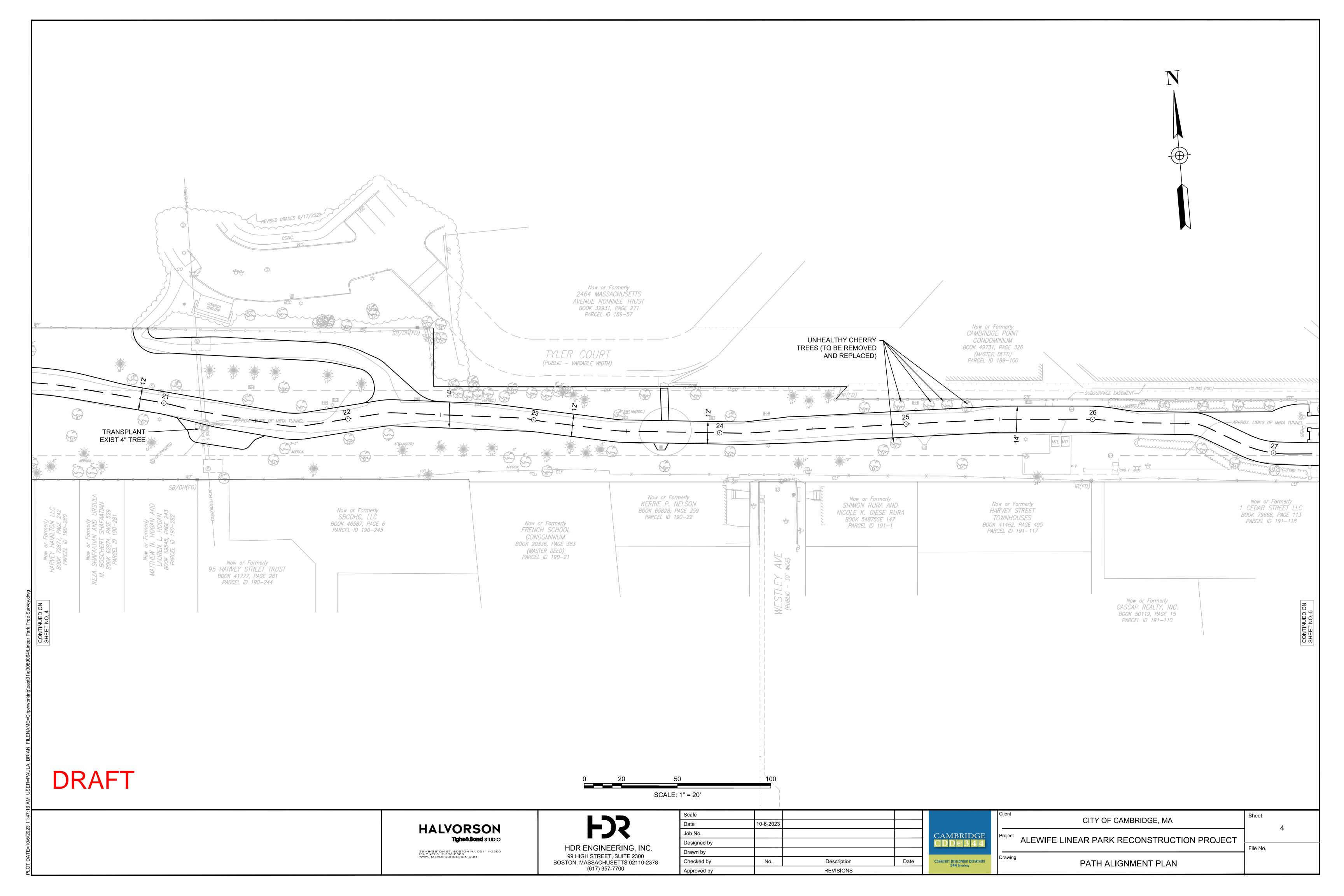


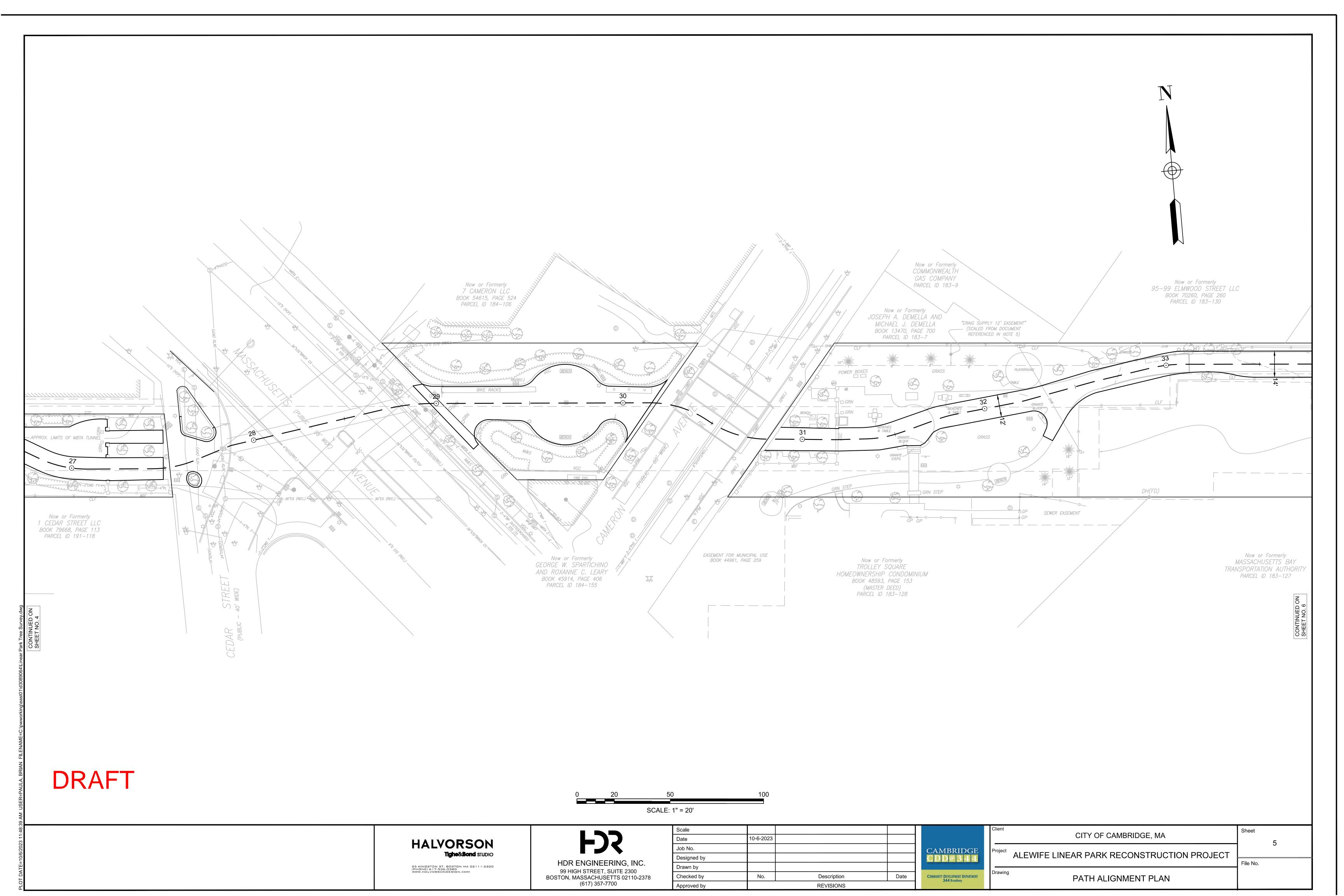
Photo showing a Miyawaki forest in Danehy Park

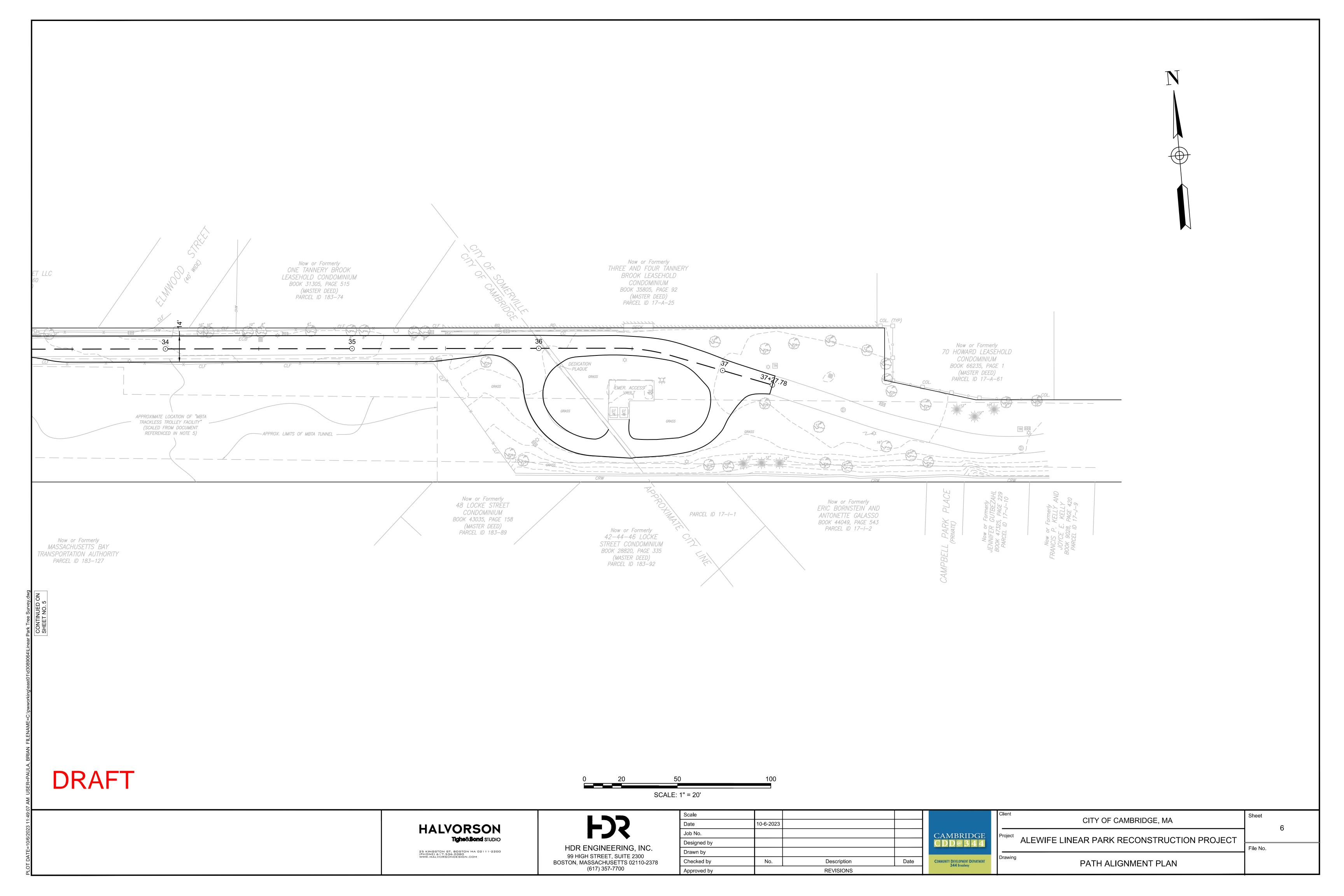















### **THANK YOU**



#### COMMUNITY DEVELOPMENT DEPARTMENT

#### **Charlie Creagh, AICP**

Transportation Project Planner ccreagh@cambridgema.gov

#### **Gary Chan**

Neighborhood Planner gchan@cambridgema.gov

#### **Bill Deignan**

Transportation Program Manager wdeignan@cambridgema.gov

#### **DEPARTMENT OF PUBLIC WORKS**

#### **Kevin Beuttell**

Supervising Landscape Architect kbeuttell@cambridgema.gov

#### TRAFFIC, PARKING & TRANSPORTATION

Stephen Meuse, PE

Street Design Project Manager smeuse@cambridgema.gov