

CITY OF CAMBRIDGE | JUNE 8, 2023 LINEAR PARK REDESIGN PROJECT







PUBLIC MEETING #3

ADVANCED DESIGN MEETING









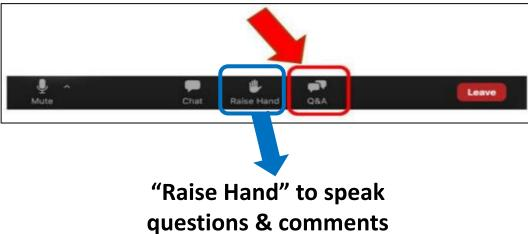
Q and A

Public Input

- At the bottom center of the Zoom window:
 - Use the "Q&A" button to submit written questions and comments during the presentation
 - Use the "Raise Hand" button to request to speak at the end of the presentation
 - We will unmute you
 - You'll have 2 minutes to speak your comments and ask questions at the end of the presentation
- Technical support Bill Deignan / wdeignan@cambridgema.gov

Camb.ma/LinearPark

"Q&A" to submit typed questions & comments






AGENDA

Welcome!

- 1. Project background and schedule
- Feedback from Public Meeting #2
- 3. Linear Park advanced design plans
- 4. Questions & feedback

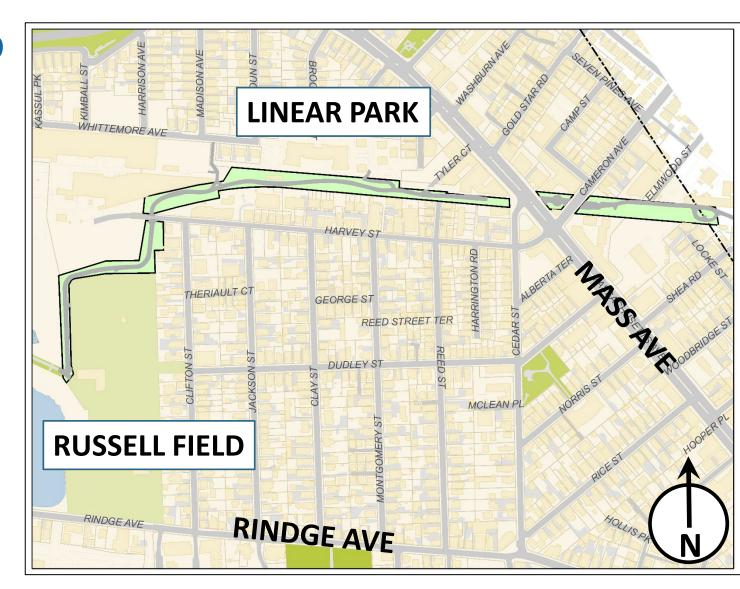




PROJECT BACKGROUND

Linear Park Redesign

- Renovation of Linear Park from Russell Field to Somerville-Cambridge line
- New path surface, trees and understory plantings, lighting, drainage, signage, seating, and opportunities for play
- Public art & placemaking





PROJECT SCHEDULE

Linear Park Redesign

Late Fall 2022: Conceptual

Design

Winter 2023: Preliminary Design

Spring-Summer 2023: Final

Design

Late 2023: Out to Bid





PAST PUBLIC ENGAGEMENT

Key responses to 2022 open-ended survey questions


- What works well about Linear Park?
 - > The park and path itself as a place to walk, bike, and exercise
 - > Shade, trees, proximity to Alewife Station, Mass Ave and Davis Square
- 2. What does not work well about Linear Park?
 - Crowded, narrow, need more space for different users
 - Lack of benches
- 3. It would be great if the Linear Park project included:
 - More trees and enhanced landscaping
 - Drinking fountains, benches, and tables



PAST PUBLIC ENGAGEMENT

Public Site Walk

May 5th and June 4th, 2022



Paint the Path Event

June 18th, 2022

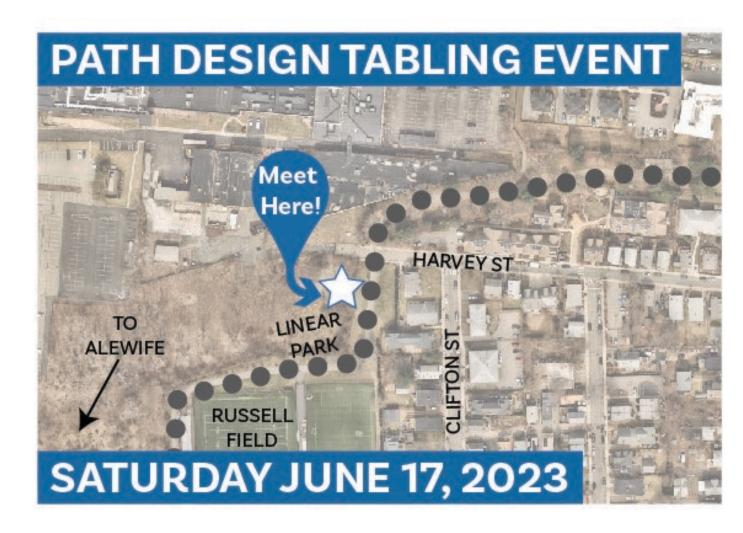




UPCOMING PUBLIC ENGAGEMENT

Linear Park Tabling Event

- Saturday, June 17^{th.} 10am noon
- Grass area between Russell Field and Harvey Street
- See the concept roll plans, learn more about the project
- RAIN DATE: Thursday, June 22, 3pm-5pm





LINEAR PARK REDESIGN PROJECT VISION

The Linear Park Redesign project will reimagine a beloved and highly used community park and multi-use pathway.

The **outcomes** of a redesigned Linear Park are:

- To be an inclusive space and accommodating of all users
- Create an engaging community open space
- Strengthen neighborhood connections
- Be a resilient and biodiverse landscape suited for a changing climate

To enhance the experience of path users and park visitors, we will:


- Include playful and creative features
- Add new seating for all to enjoy
- Widen and differentiate paths of travel, where space allows



PROJECT GOALS

Linear Park Project Goals

- Widen the path where space allows for the high volume and mix of different users
- Add a variety of new seating and opportunities for natural play
- Establish stronger community access
- Retain tree canopy, add additional trees and understory plantings
 - Design park and pathway to minimize root zone impacts
 - Establish better soil and growing conditions
 - Minimize tree removals wherever possible with effort at transplanting







PLANT PALETTE

Landscape Character









MATERIALS PALETTE


- Granite
- Goshen
- Stone dust surface














PLAY PALLETTE

Natural material for play









STONE

- Play
- Explore off the main path
- Retain slope











PATH AMENITIES

New Lighting

- Install city parks standard (CREE)
- Many existing poles along Linear Park in poor condition





Toomey Park in East Cambridge



PATH AMENITIES

Other Path Furniture

- Variety of seating types
 - Swinging bench like at Trolley Sq
 - Clustered seating,Cambridge Common
- Trash and recycling containers
- Water fountain & bottle filler station
- Emergency call boxes



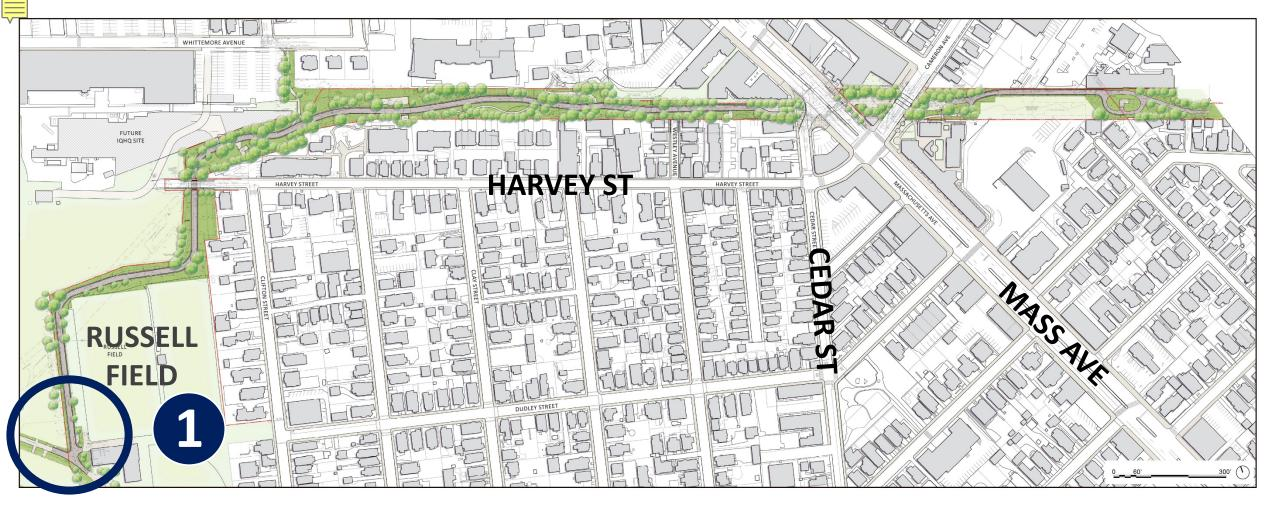








LINEAR PARK ADVANCED DESIGN PLANS



1. Russell Fieldhouse corner



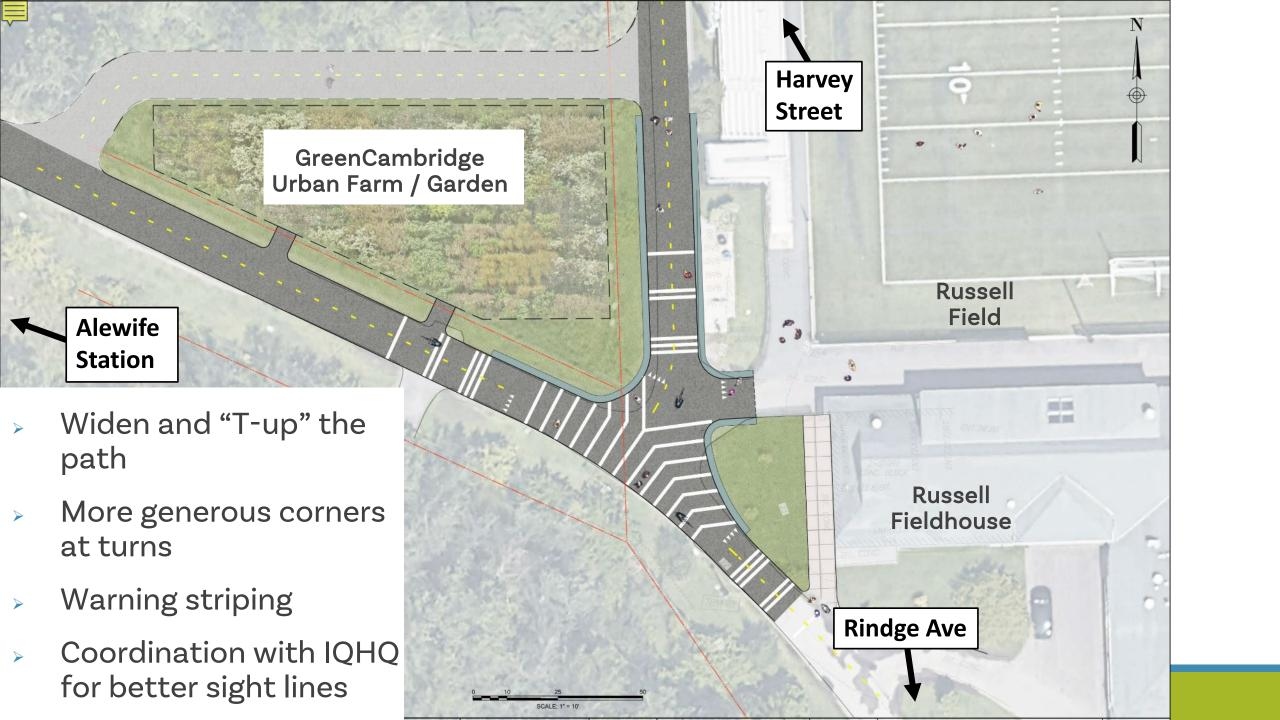


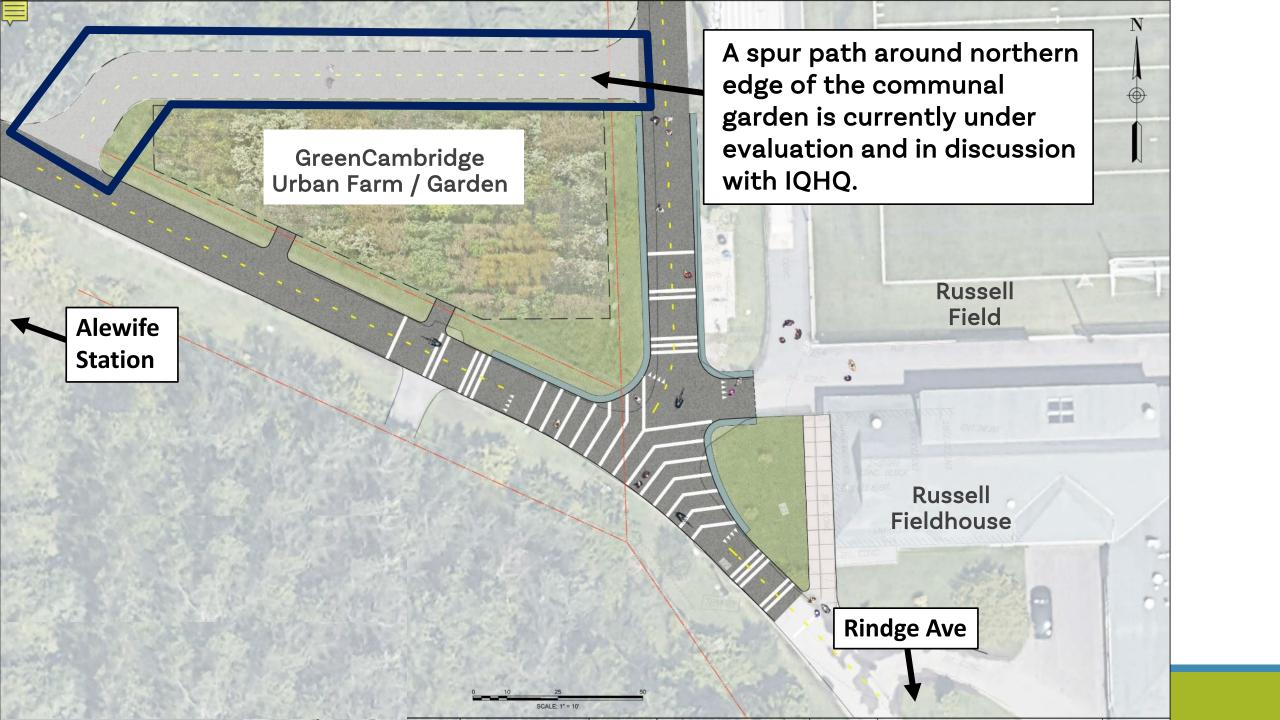
1. RUSSELL FIELDHOUSE CORNER

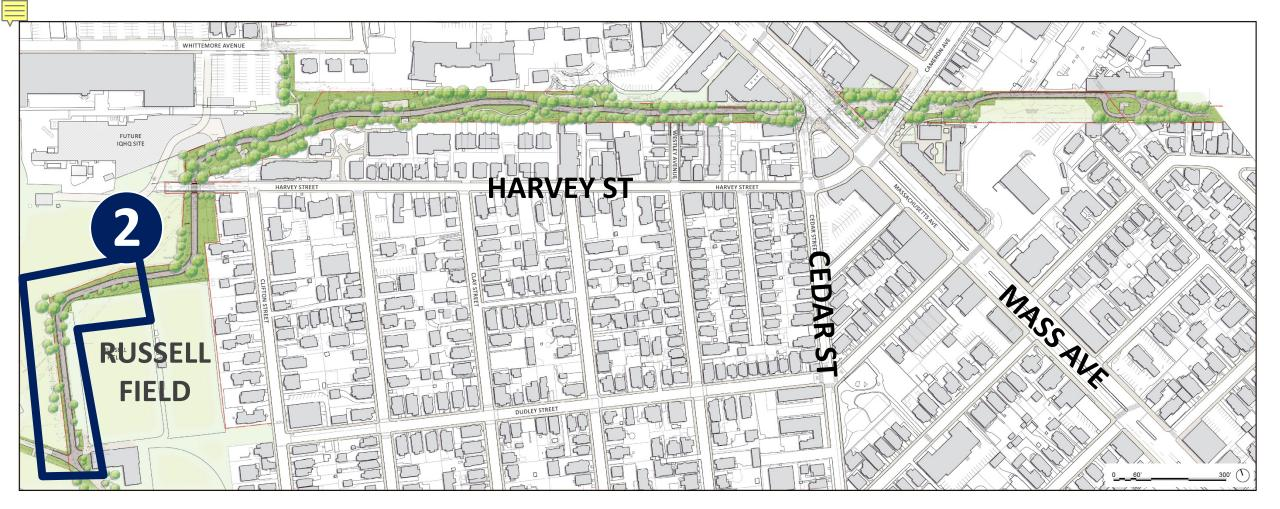
Existing Conditions

- > Tight turning radius
- Short sight lines
- High number of path users



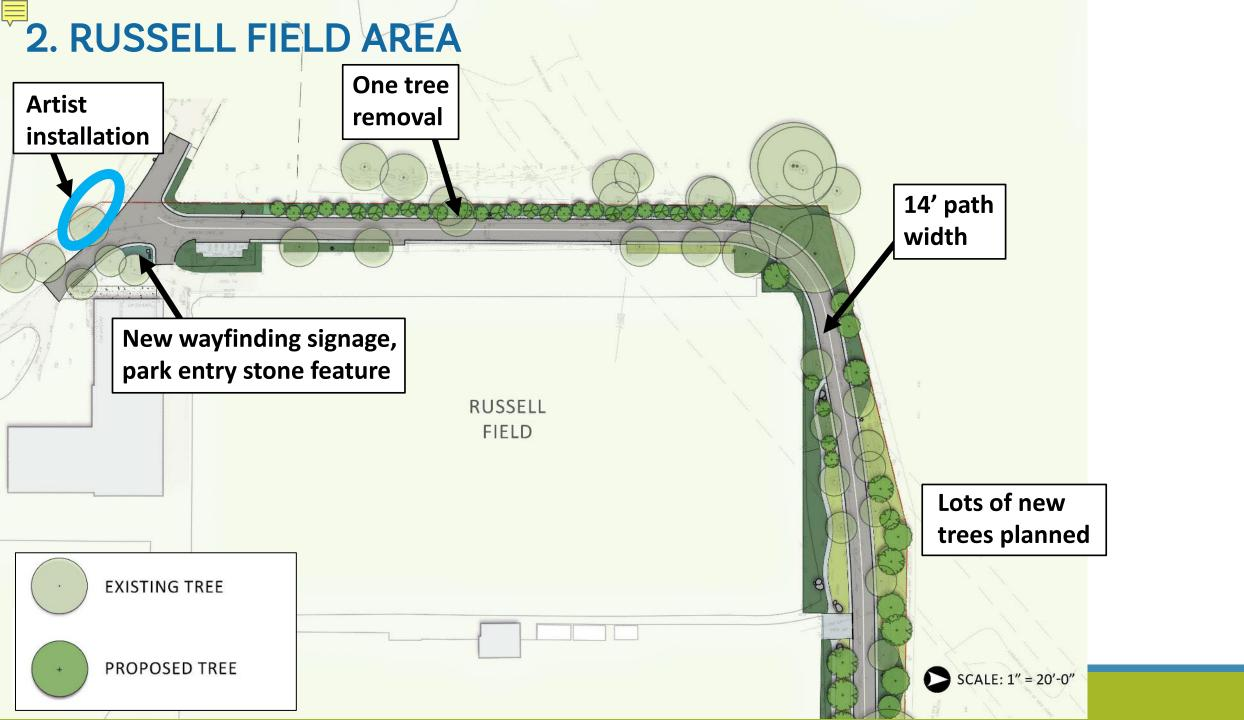






2. Russell Field area

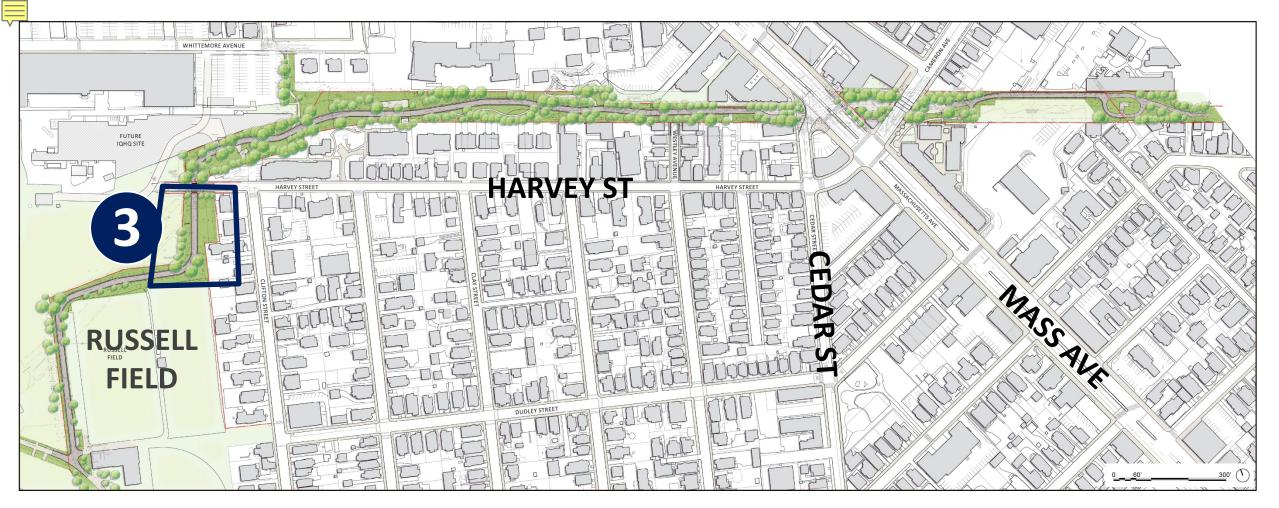






EXAMPLE STONE ENTRY MARKER

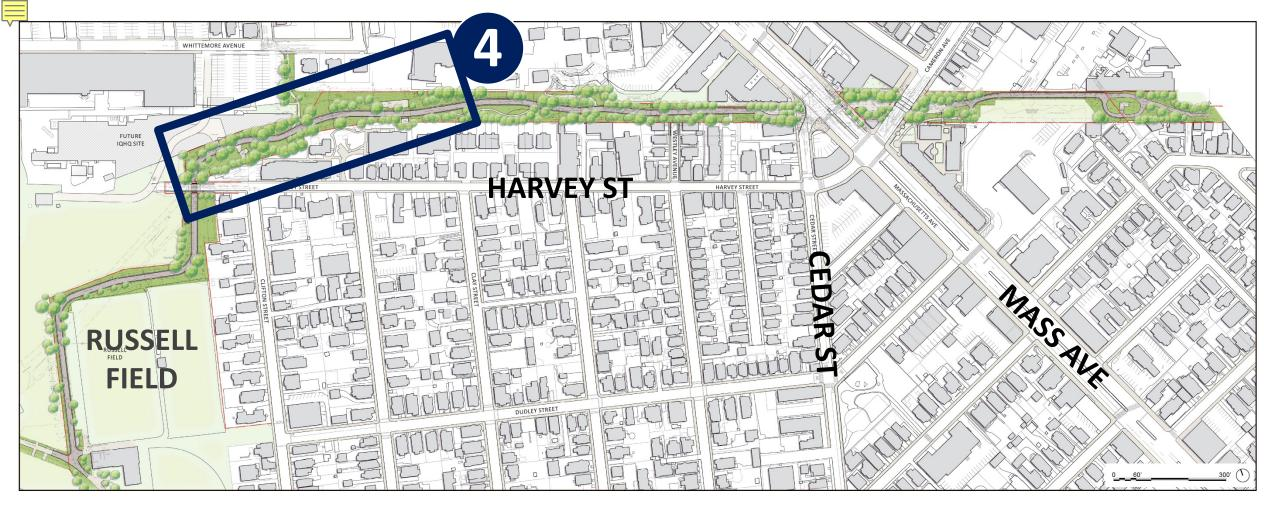




3. Russell Field area to Harvey Street

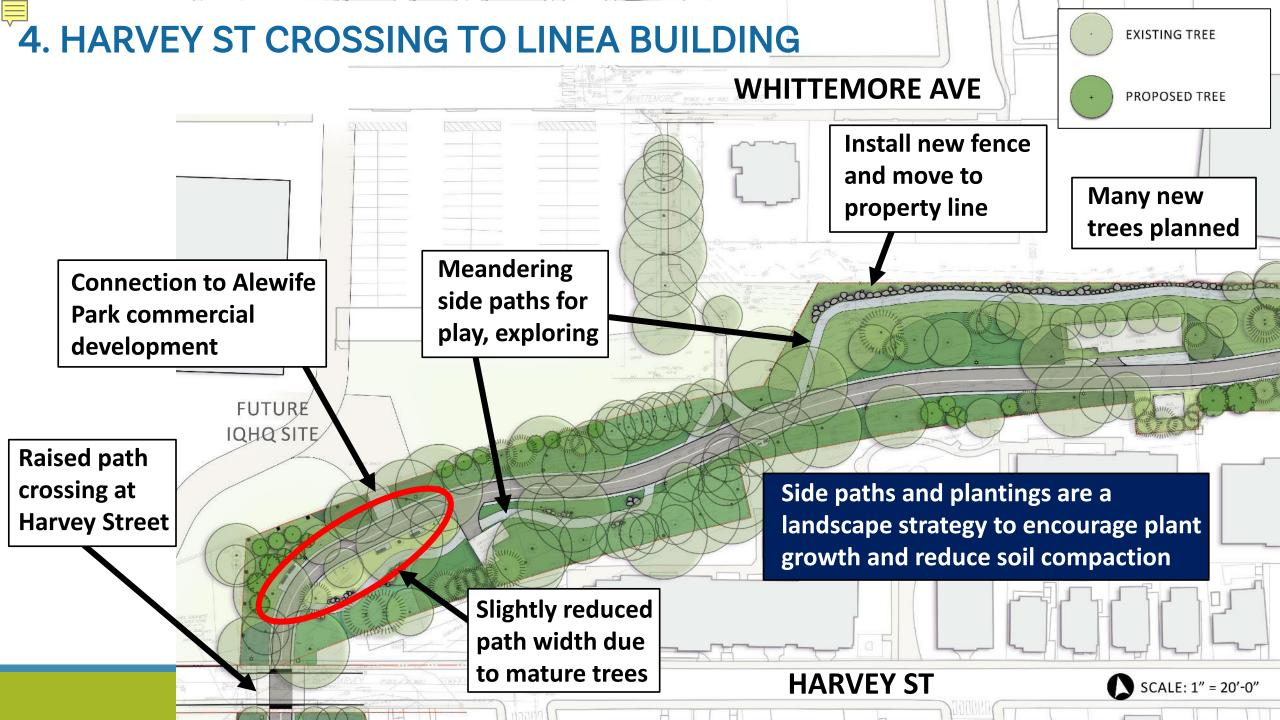


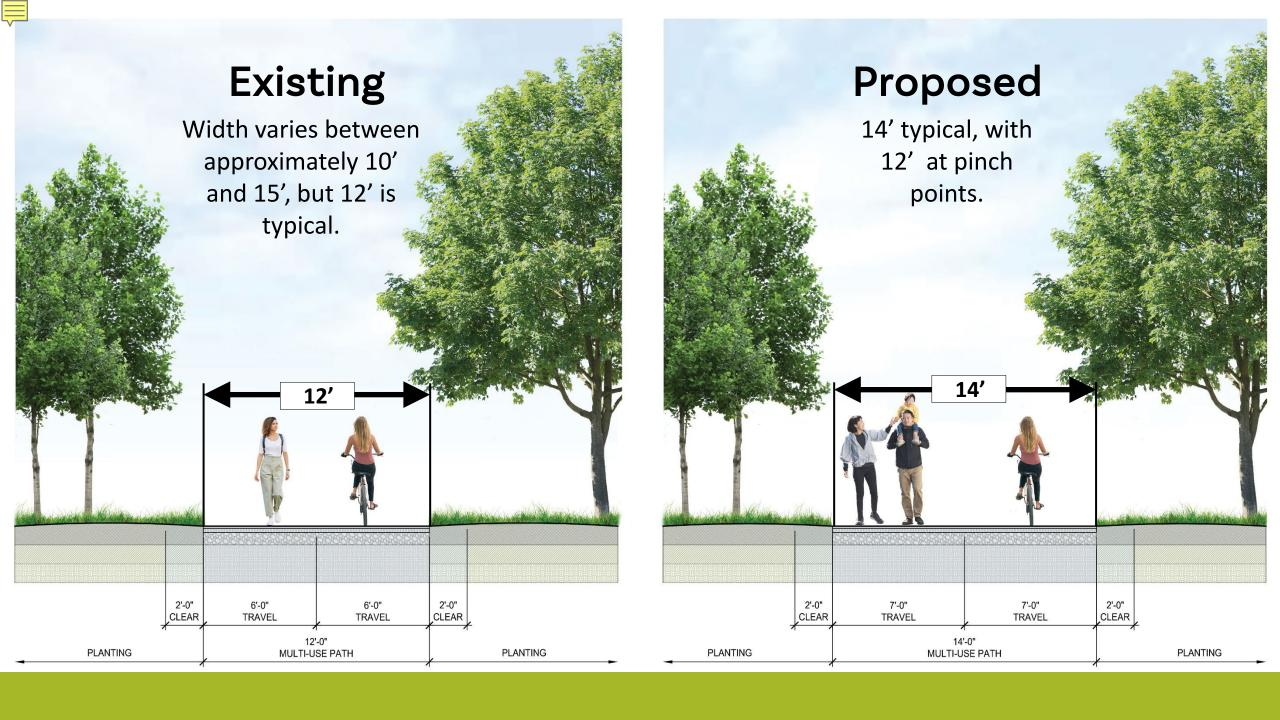


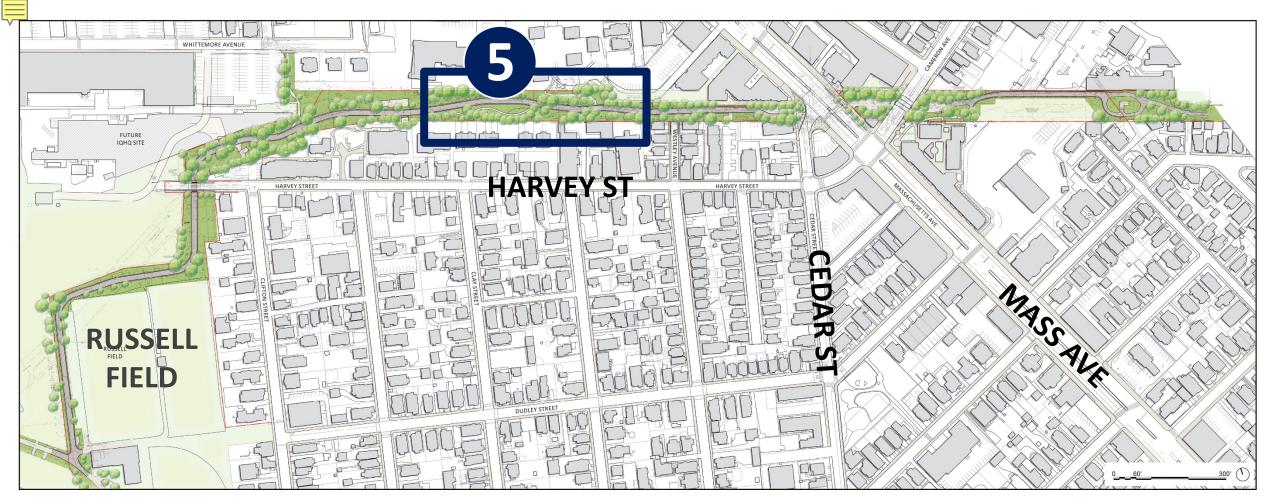


4. Harvey St Crossing to Linea Building



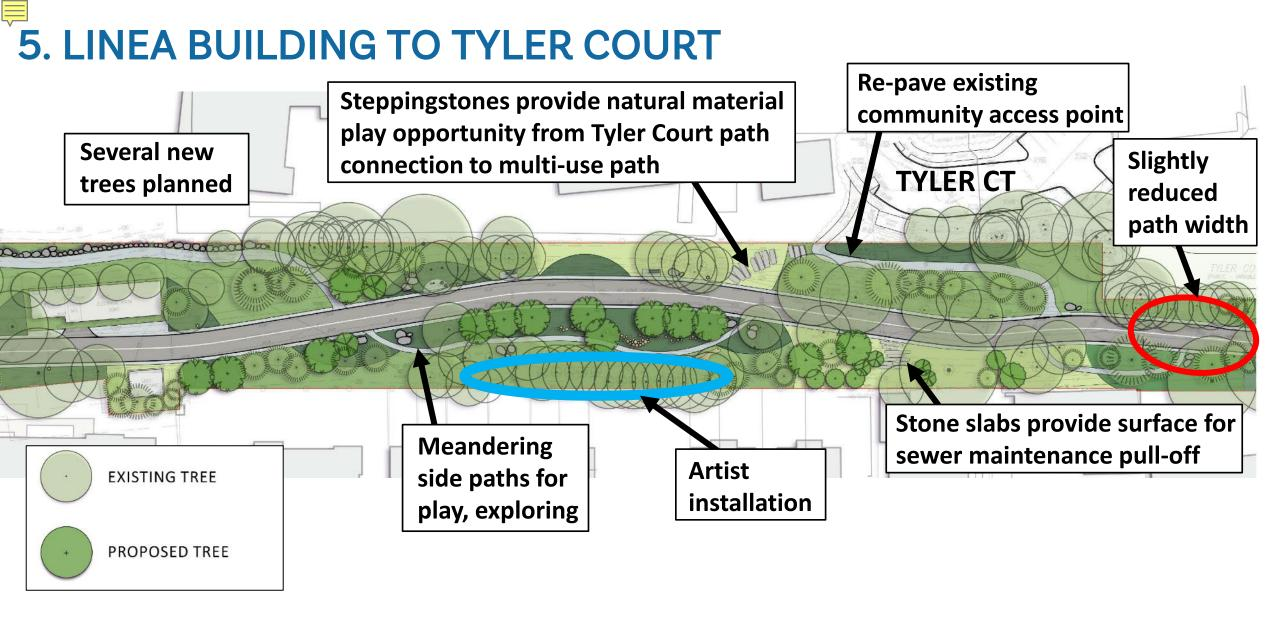







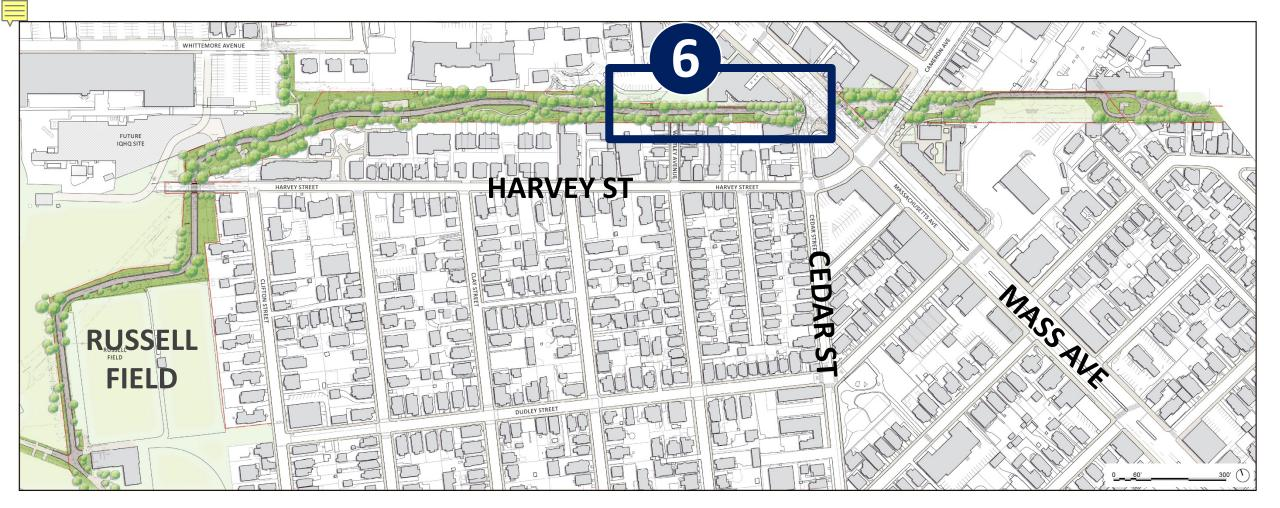
5. Linea Building to Tyler Court







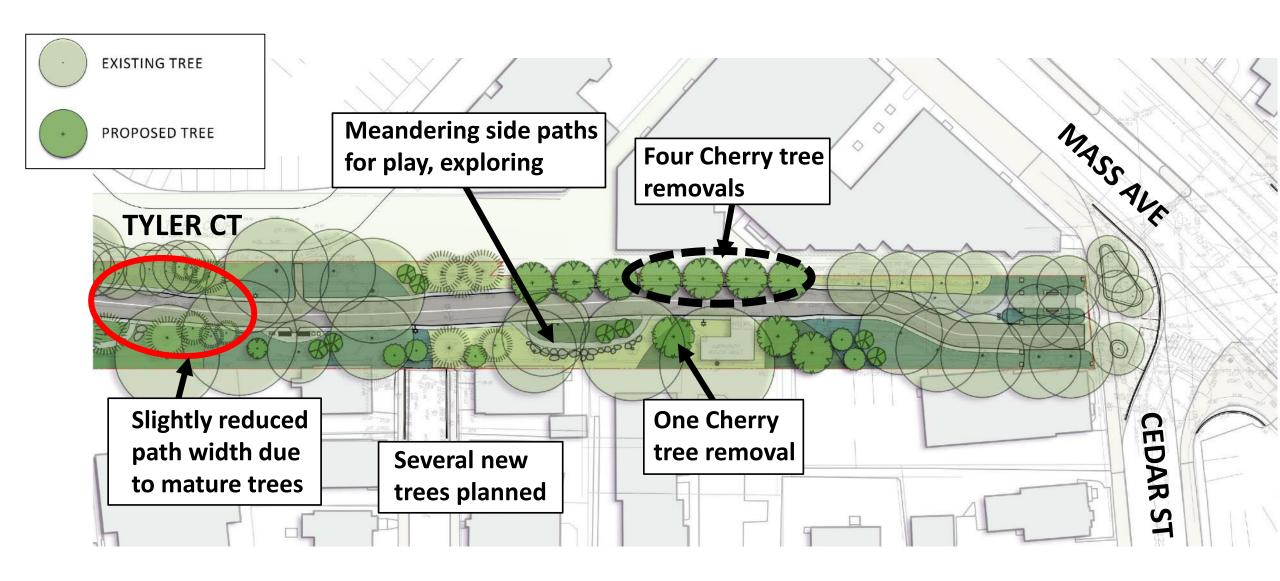




6. Tyler Court to Cedar Street



6. TYLER COURT TO CEDAR STREET

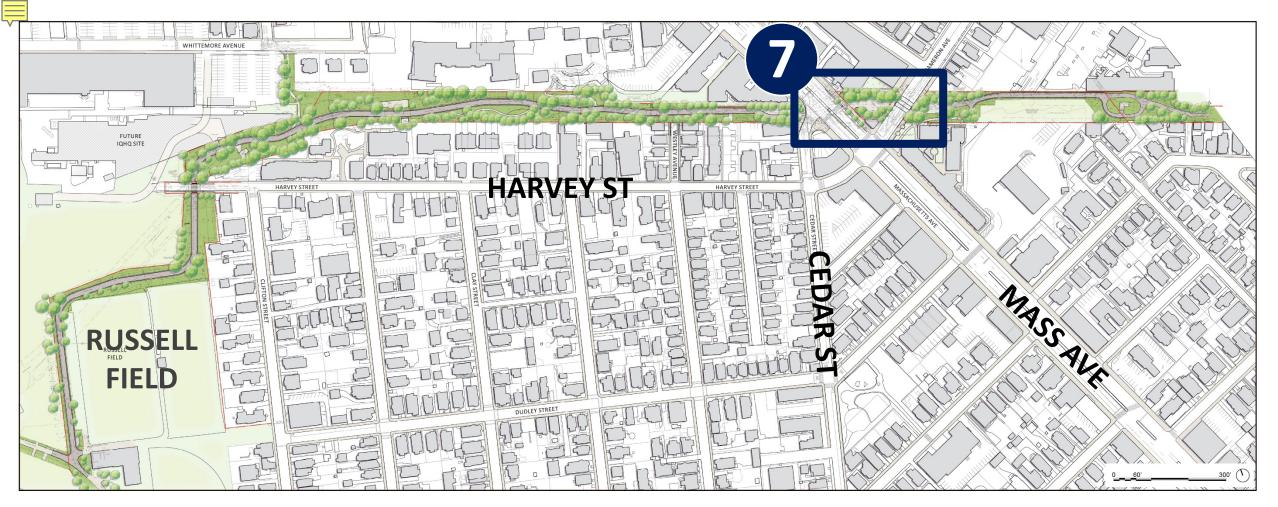




Community Access Points

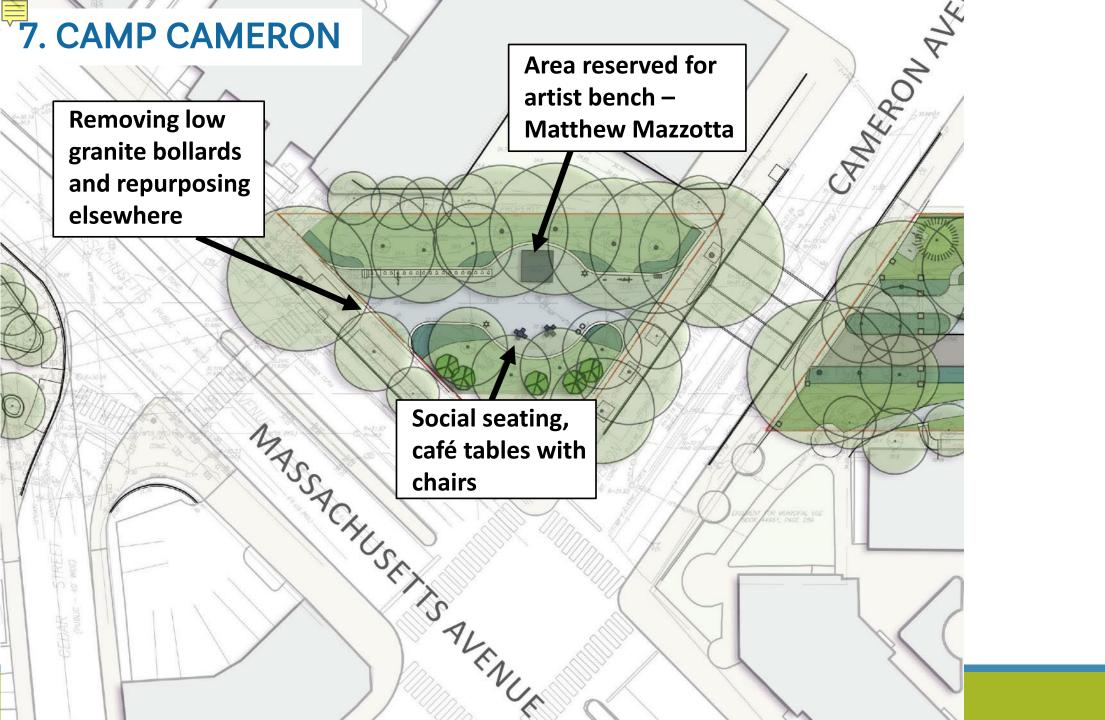
- City not currently pursuing a community access point at Westley Ave at this time
 - Narrow width of the road
 - Strong resident opposition
 - Perceived safety
- Well-lit and well-established Linear Park entrance exists about 3 blocks away on Cedar Street

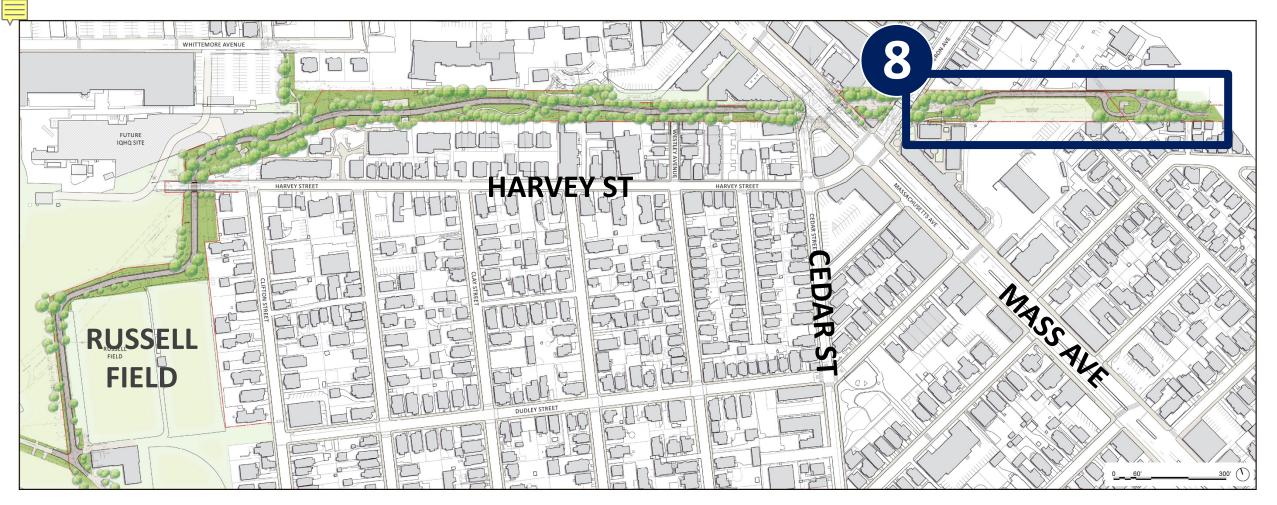




7. Camp Cameron

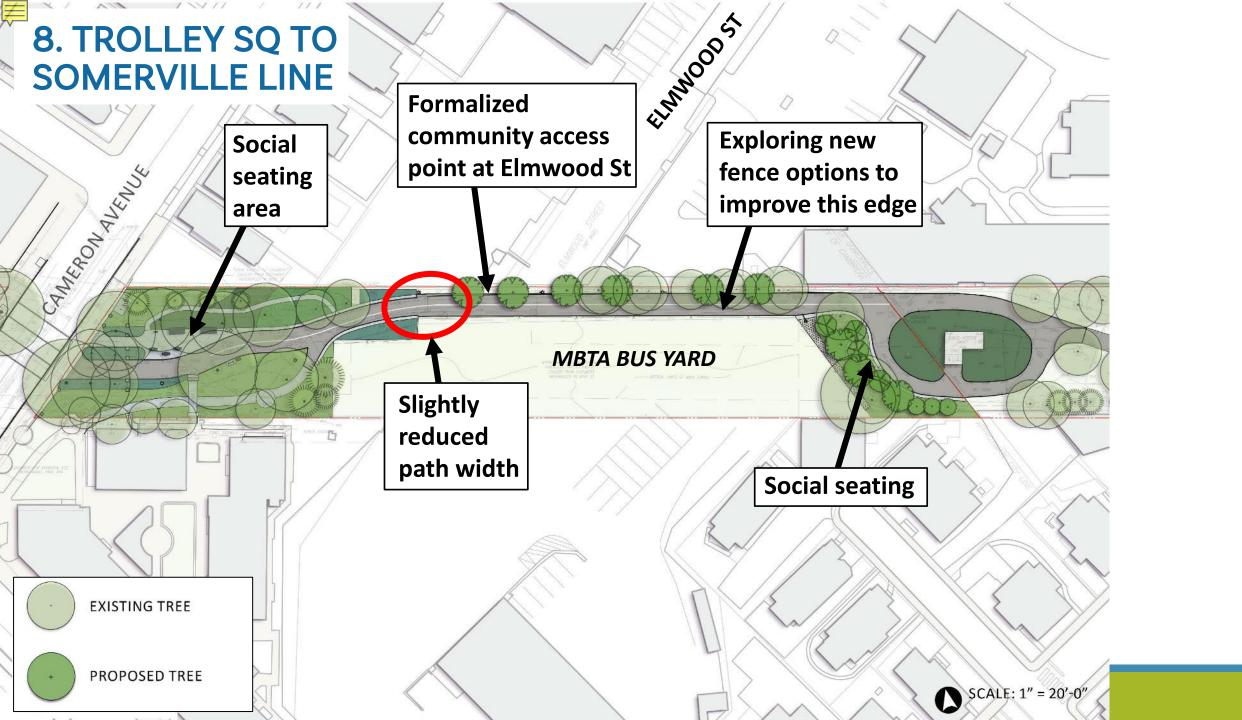






8. Trolley Square to Somerville line







Top Priority is to Maintain Healthy & Mature Canopy

Proposed removals include:

Location	# of Removals	Caliper Inches	Reasoning	Species
Russell Field Area	1	6"	 Too close to widened path Transplanting unlikely to be successful due to existing slope where tree is planted 	Red Maple
Tyler Court to Cedar Street	5	12" x 5	Poor conditionHollow, signs of rot and decay	Cherry



A decaying Cherry tree planned for removal



PROPOSED PLANTING PLAN

Top Priority is to Add Additional Tree Canopy

- We estimate that we'll plant between 120 and 150 trees as part of the Linear Park redesign process
- That's roughly 200-300 new caliper inches



Photo showing a Miyawaki forest in Danehy Park



NEXT STEPS

Additional Ways to Engage

- Tabling event between Russell Field and Harvey Street on Saturday, June 17, 10am - noon
- Comment on project web page at: <u>camb.ma/linearpark</u>
- In-person open house event in November or December
- Construction documents out to bid in January 2024
- Plans for Linear Park closures, temporary path detours



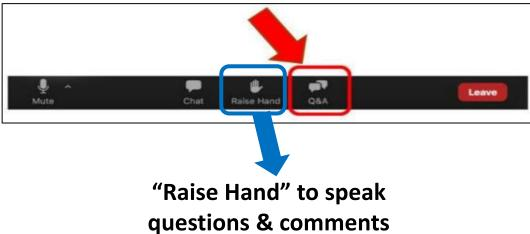
Q and A

Public Input

- At the bottom center of the Zoom window:
 - Use the "Q&A" button to submit written questions and comments during the presentation
 - Use the "Raise Hand" button to request to speak at the end of the presentation
 - We will unmute you
 - You'll have 2 minutes to speak your comments and ask questions at the end of the presentation
- Technical support Bill Deignan / wdeignan@cambridgema.gov


Camb.ma/LinearPark

"Q&A" to submit typed questions & comments





THANK YOU



COMMUNITY DEVELOPMENT DEPARTMENT

Charlie Creagh, AICP

Transportation Project Planner ccreagh@cambridgema.gov

Gary Chan

Neighborhood Planner gchan@cambridgema.gov

Bill Deignan

Transportation Program Manager wdeignan@cambridgema.gov

DEPARTMENT OF PUBLIC WORKS

Kevin Beuttell

Supervising Landscape Architect kbeuttell@cambridgema.gov

TRAFFIC, PARKING & TRANSPORTATION

Stephen Meuse, PE Street Design Project Manager smeuse@cambridgema.gov