City of Cambridge Community Development Department

PUBLIC MEETING #2

Feasibility Study of a Pedestrian & Bicycle Crossing of the Fitchburg MBTA Rail Line



CambridgeMA.gov/FitchburgCrossing



Public Comment on Zoom Webinar



You will join the meeting with video and microphone off.



Public comment period will use the "raise hand" feature. We will provide more instruction then.




You can **type written questions or comments**in the Zoom Q&A Panel.



Please limit comments to 2 minutes or less.

Bottom Panel of Zoom Screen



Ask a Question

Public Comment Instructions

- Computer & mobile devices: Use the "Raise Hand" button to signal you have a question/comment. On a keyboard, tap Alt + Y or Option + Y
- Phone-only enter * 9 to Raise Hand
- A staff member will enable you to speak, then you have to unmute before speaking.
- Keep comments to 2 minutes or less.





You can call in to this meeting on a phone:

- 301 715 8592
- Meeting ID: 830 9863 1844



Meeting Purpose & Process

Purpose

 The meeting will update the public on design options since the last meeting, and based on this work, discuss the city's intention to move forward with the overcrossing bridge concept. Next steps will be discussed and how the community can continue to provide ideas on the project.

Process

- Explain the underpass options studied, and engineering and property constraints.
- The format is a digital presentation with a slide deck and time for questions and answers.

Meeting Outcome

Outcome

- Identify and explain opportunities to provide ongoing input and review of the project
- Hear ideas on an overcrossing bridge concept
- Provide information about the federal grant application process





Agenda

Welcome!

- 1. Schedule and Goals
- Background, Regional Context,Study Area
- 3. Updates Since Public Meeting #1
- 4. Federal Grant Application
- 5. Next Steps & Q and A





Schedule

Schedule

- Fall 2022: Start review of property and technical issues.
- Spring 2023: Develop crossing options.
- Spring-Summer 2023: Public engagement begins and confirm design direction.
- Fall 2023: Submit federal grant
 application for design. Set up next steps
 so design can begin with \$600k ARPA
 funds and hopefully beyond with
 federal funds.
- 2023-2024: Hear grant decision and continue public engagement, and work with stakeholders on design.



Background & Goals

Goals of the crossing feasibility study include:

- Create a convenient, comfortable, safe and accessible crossing between Rindge Avenue area and Danehy Park and beyond
- Improve resident connections to green spaces and retail offerings



Carlton Street Footbridge Brookline, MA



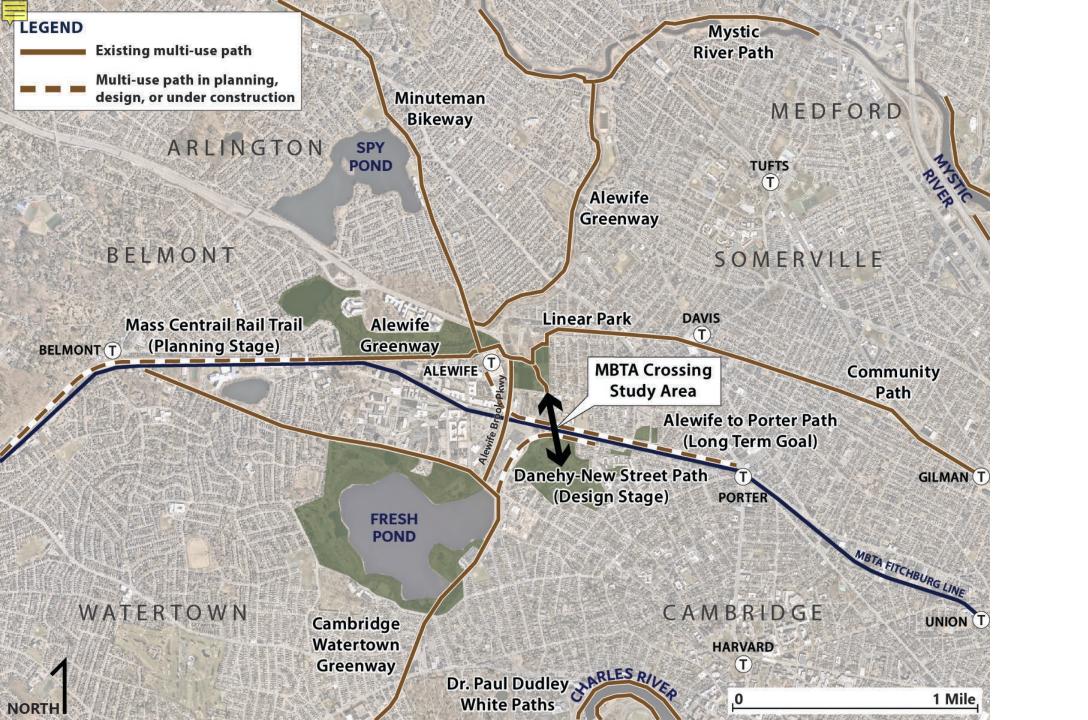
Regional Context

The next slide has a map showing the important path connections in the region

- Watertown-Cambridge Greenway
- Danehy-New Street Path (in design)
- Linear Park
- Minuteman Bikeway
- Alewife Greenway paths



The Watertown-Cambridge Greenway Watertown, MA



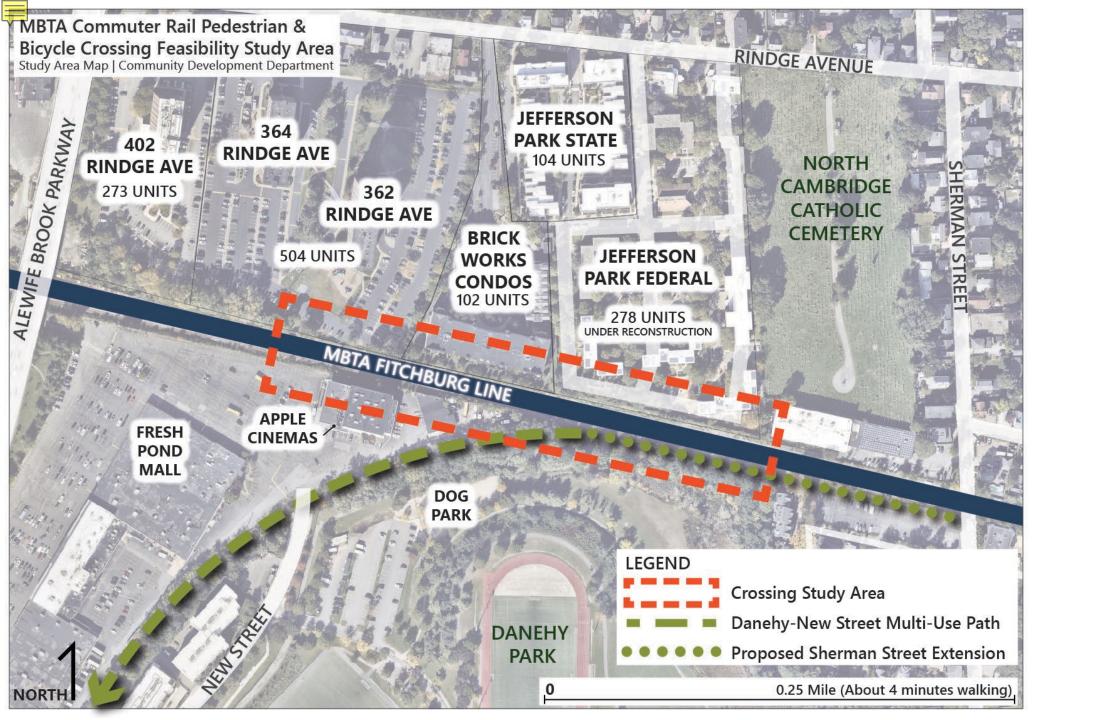


Study Area

The study area in the North Cambridge and Alewife neighborhoods are close to many destinations

- Rindge Avenue/Russell Field
- Sherman Street
- Danehy Park & Fresh Pond Mall
- Alewife Brook Parkway & retail







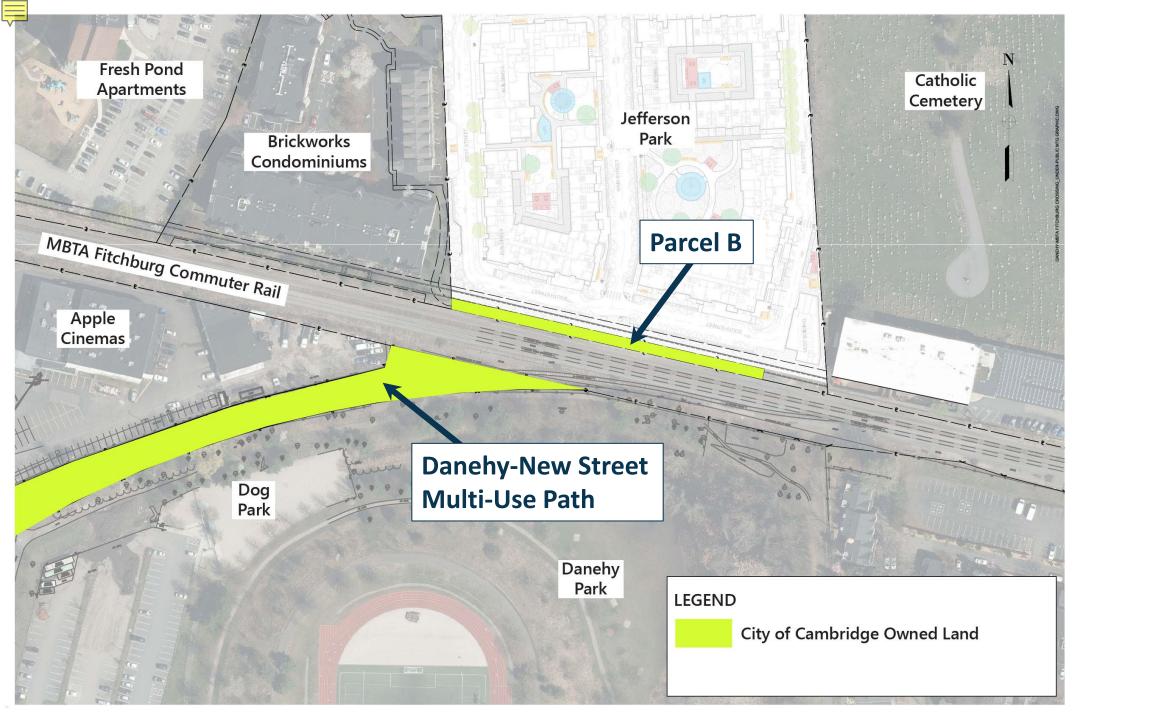
Opportunities: City-Owned Property

Danehy-New Street Multi-Use Path

- The city-acquired former
 Watertown branch line up to
 Fitchburg MBTA line behind
 Apple Cinemas
- Danehy Park, a large recreation facility and former landfill

Parcel B

- Passed to City by Brickworks developer
- 16' wide and located behind
 Jefferson Park



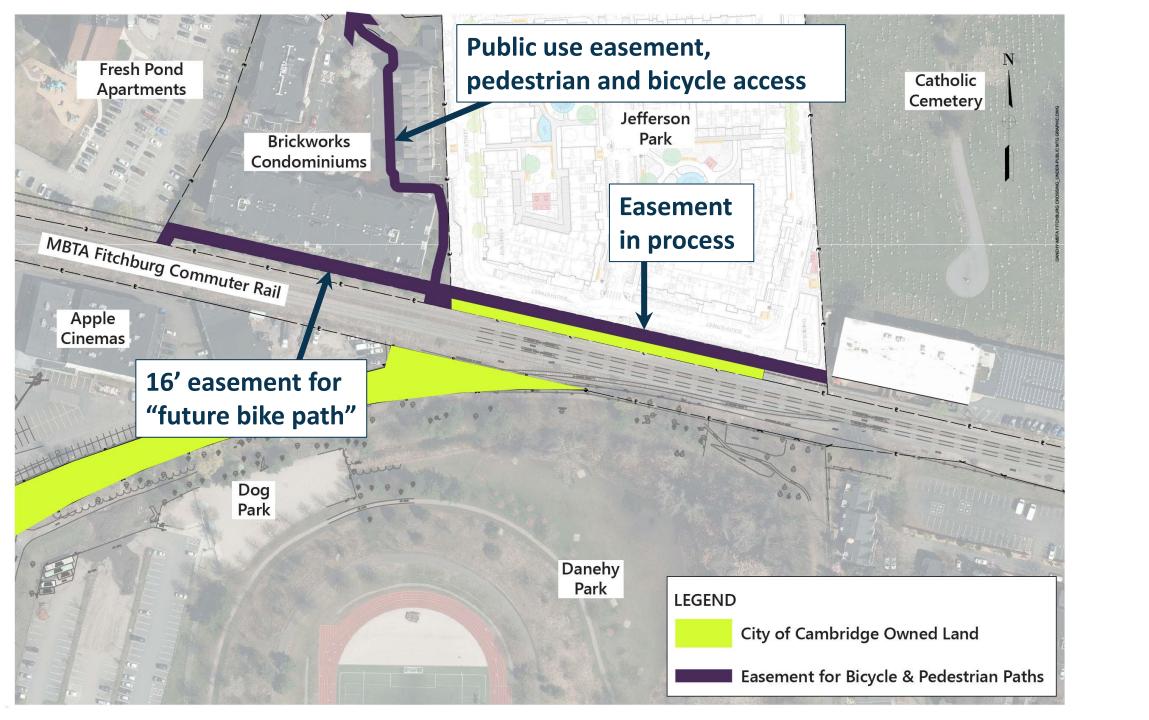
Opportunities: Easements

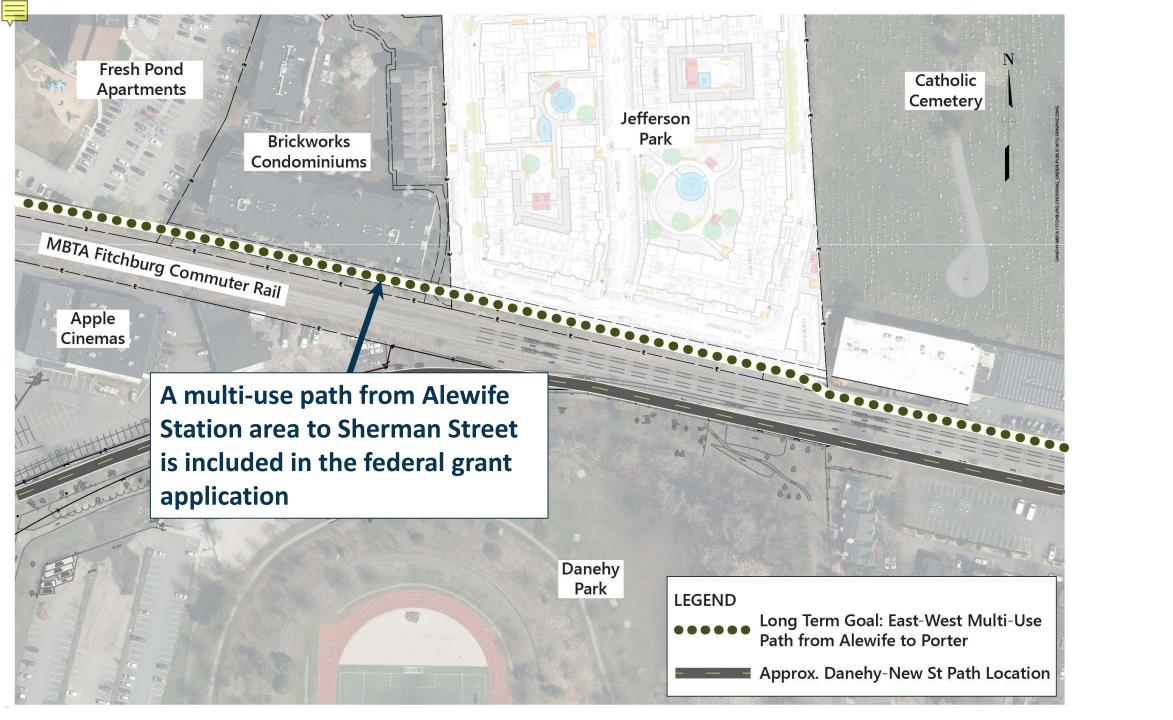
Easement through Brickworks

- Surface easement for walking and biking from Rindge Avenue to railroad right-of-way
- 16' easement along rear of property "for future bike path"

Easement from Jefferson Park

- In Process Cambridge Housing
 Authority intends to give City 16'
 path easement along southern
 edge of redevelopment site,
 adjacent to Parcel B
- Jefferson Park Federal is currently under redevelopment





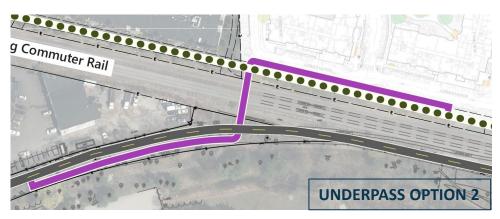
Updates Since Public Meeting #1

Underpass

Options that were reviewed in June and are not preferred include:

- Option 1: Blind corners, uncomfortable sight lines, longer tunnel.
- Option 2: Extremely deep tunnel to avoid box culvert, very long ramps.
- Option 3: Relocation of box culvert, ramps impact Jefferson Park redevelopment plans.







Public Meeting #1 Follow-up

Additional Underpass Study: Option 4

- The design team investigated if an underpass that includes "more open sightlines" and similar to the Beacon Street at Sacramento Street underpass in Somerville could be replicated at Jefferson Park.
- The design team also looked at another precedent underpass example in Orange, CA.

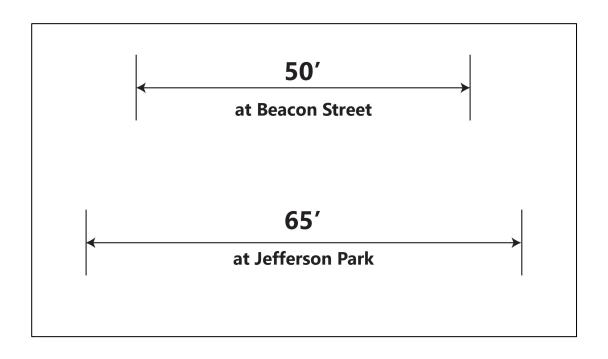
Beacon Street underpass existing conditions

Stairs

• 3 feet wide – which is too narrow for two people to walk side-by-side.


Ramping

• 4 feet wide - with 3x 180-degree switchbacks, which are difficult for bicyclists to traverse.









Beacon Street at Sacramento Street underpass Somerville, MA

City of Cambridge - Community Development Department

Orange, CA

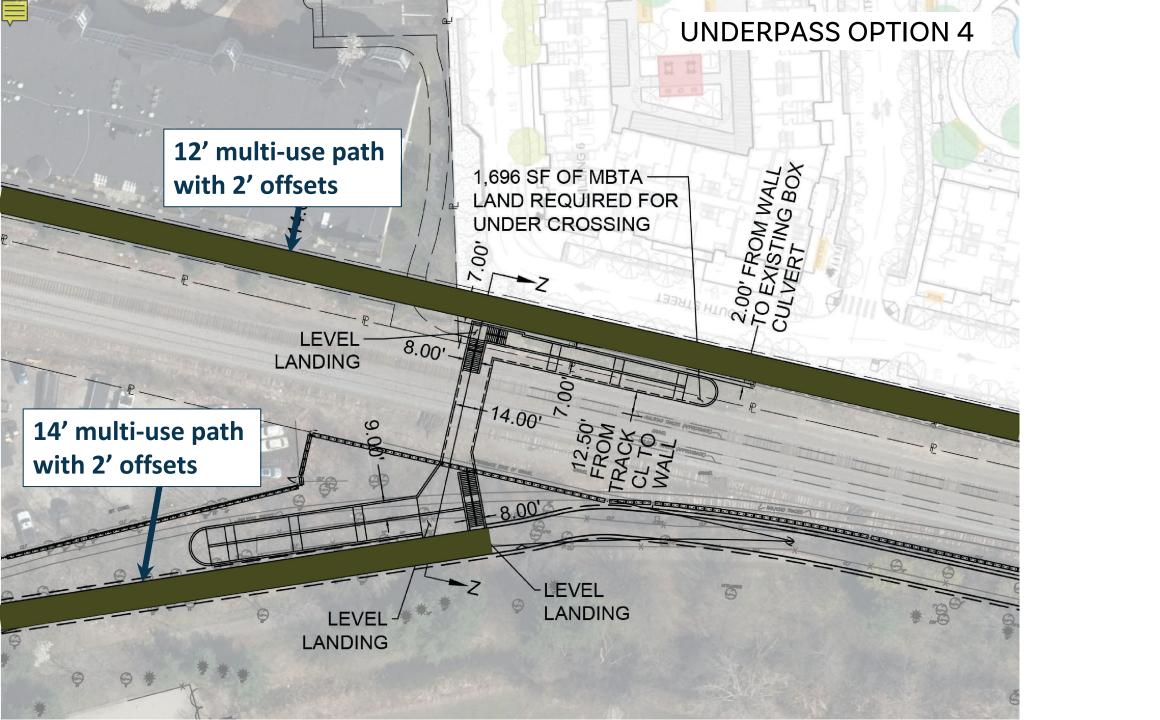
Located at a train station

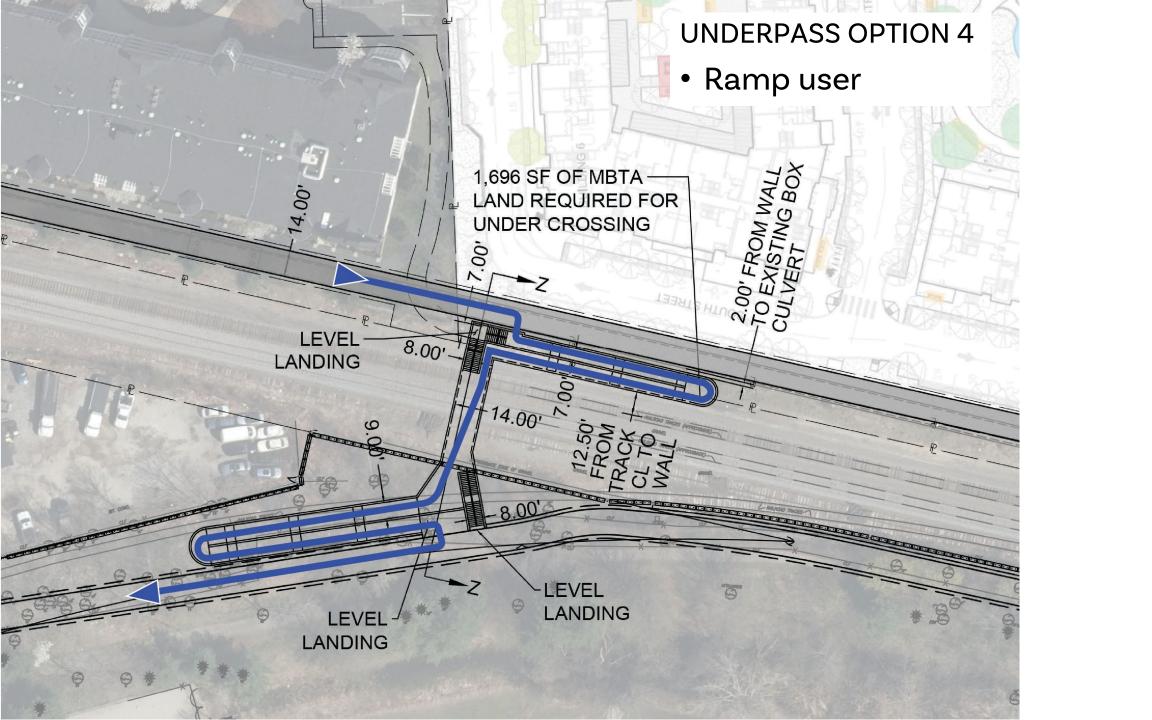
- Very wide stairs and ramps
- Allows clear sight lines through
- Different setting with more space and fewer constraints when compared to
 Jefferson Park

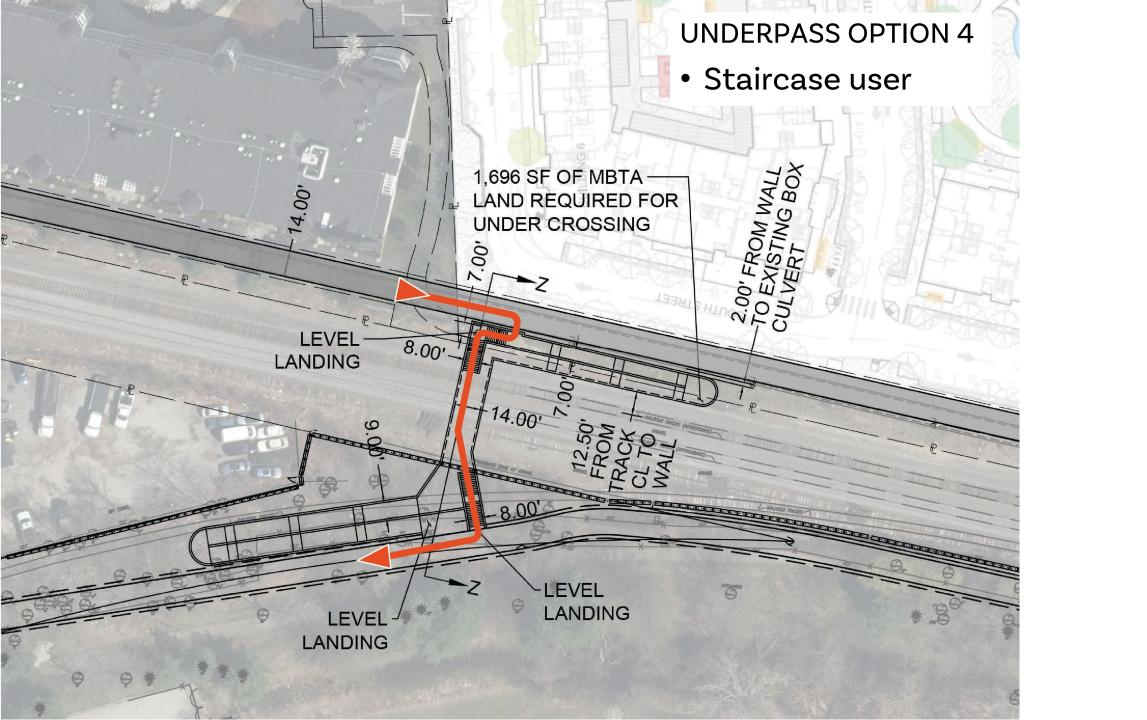


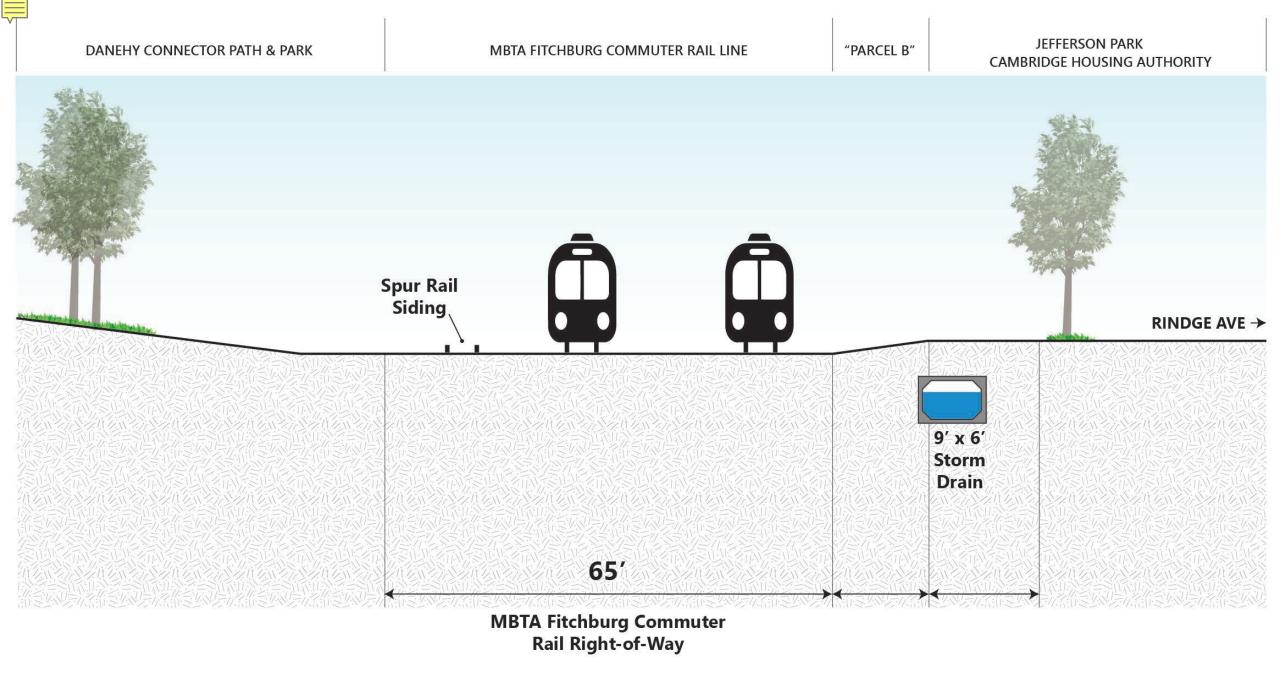
Site constraints at Jefferson Park

- Lack of space means turns in the staircase required on the north side of underpass option 4 and pinch point in headroom.
- The narrow width of Parcel B requires use of MBTA land, which they have indicated isn't available.
- The location of the box culvert storm drain is a significant engineering constraint.
- The result is no clear sight line through the tunnel, like at the Yerxa Road underpass.







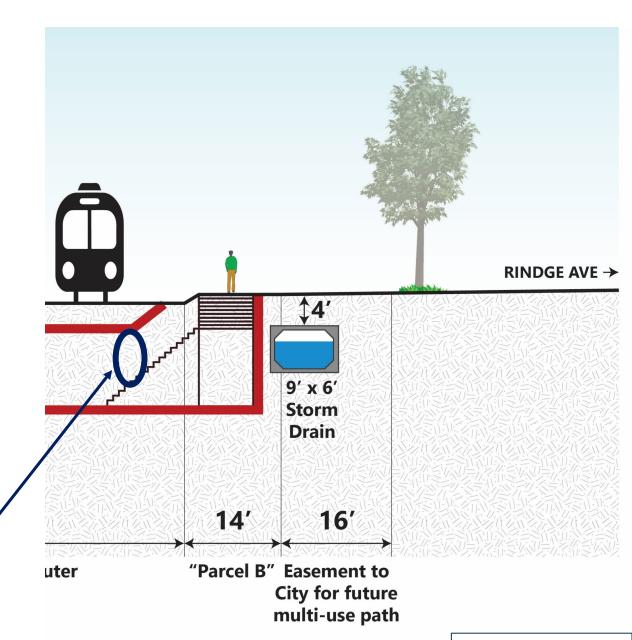




Underpass Option 4A

Primary design issues

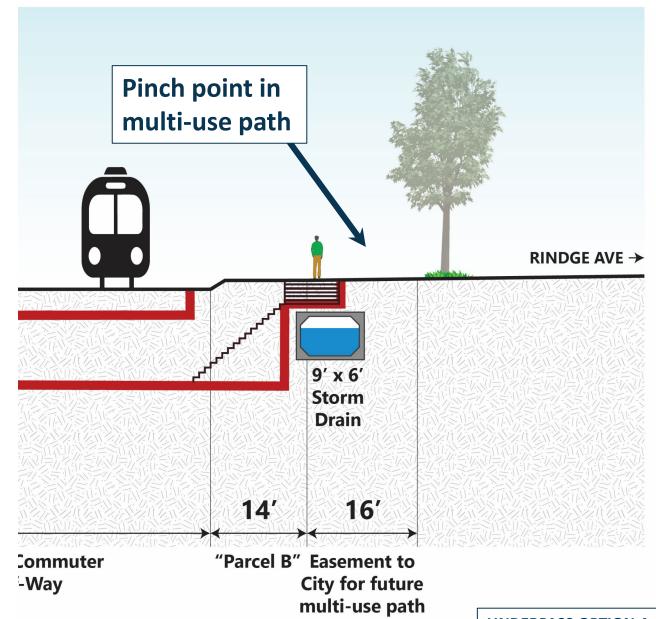
- Requires the use of MBTA right-of-way,
 which the MBTA has indicated is not
 available.
- Turn in staircase required, resulting in limited sightlines through the tunnel.
- Pinch point between stairs and roof of tunnel: 6'-6"



Underpass Option 4B

Primary design issues

- Requires the use of MBTA right-of-way, which the MBTA has indicated is not available.
- Encroaches into Easement area.
- Results in a pinch point in future multiuse path area, from 14' to 8'.





Underpass Options

Other design issues

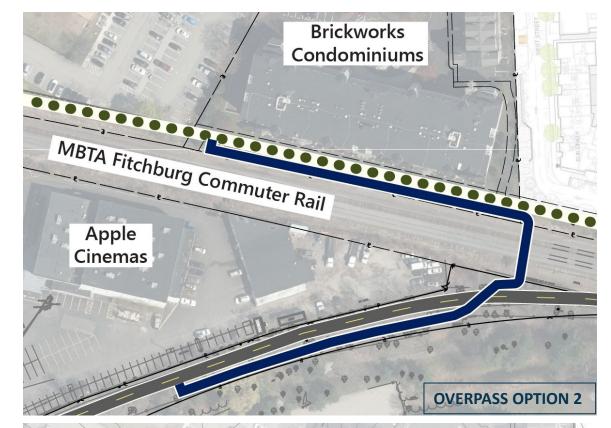
- Requires well designed and maintained pumps station(s) during heavy rains.
- Digging in former landfill raises possibility of contamination issues and poor fill.
- Concerns by Housing Authority and Police with underpass safety, plus MBTA with space available.

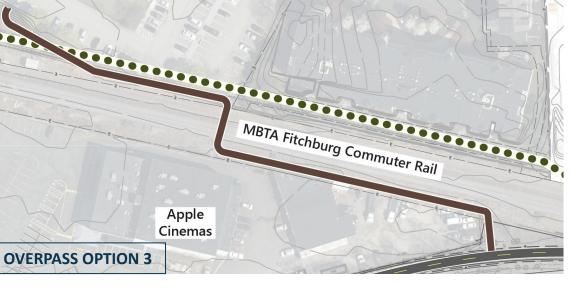


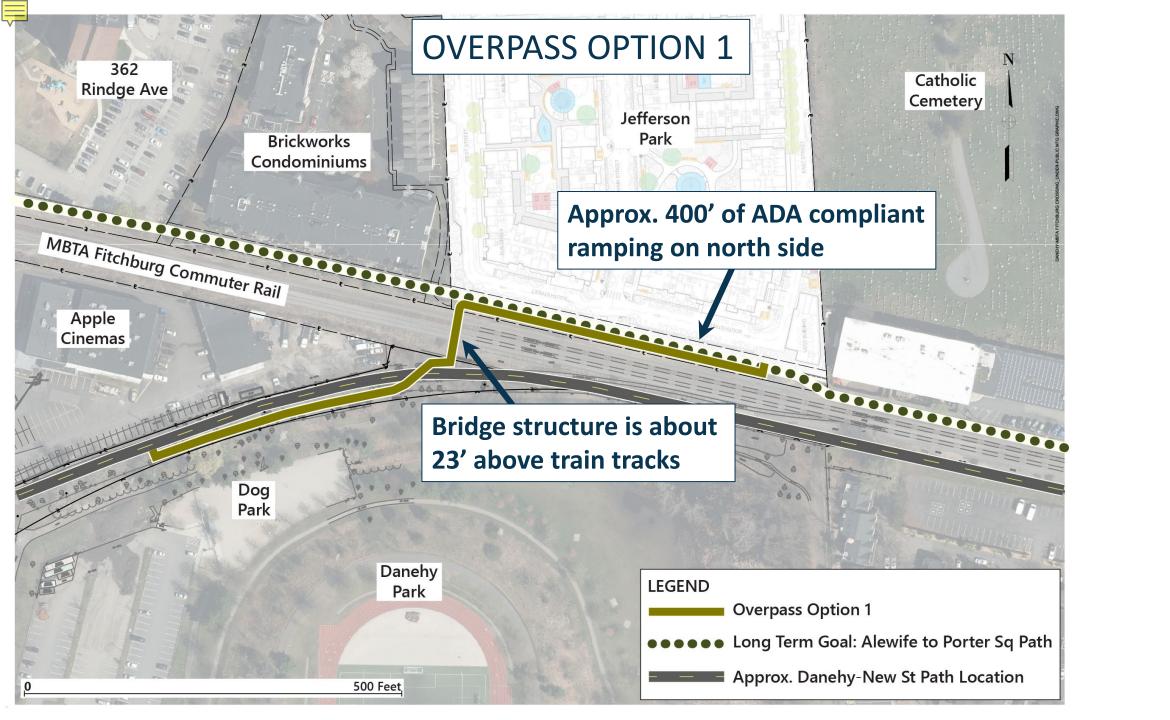
Overpass

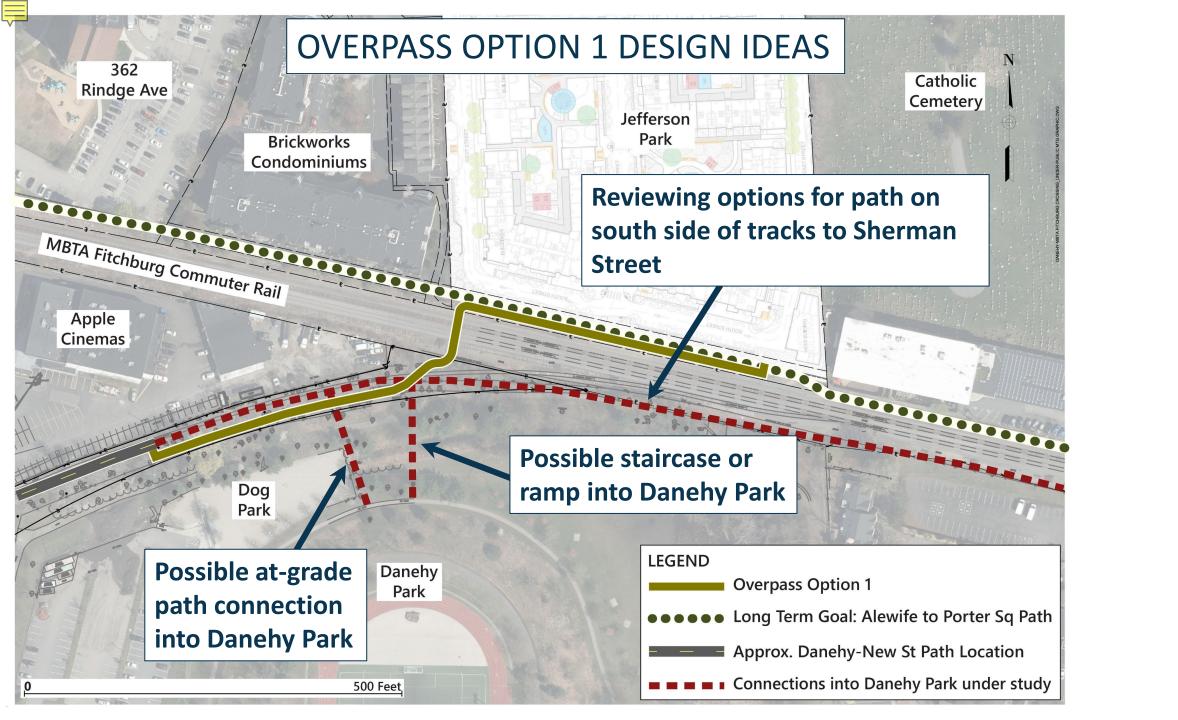
Options that were reviewed in June and are not preferred include:

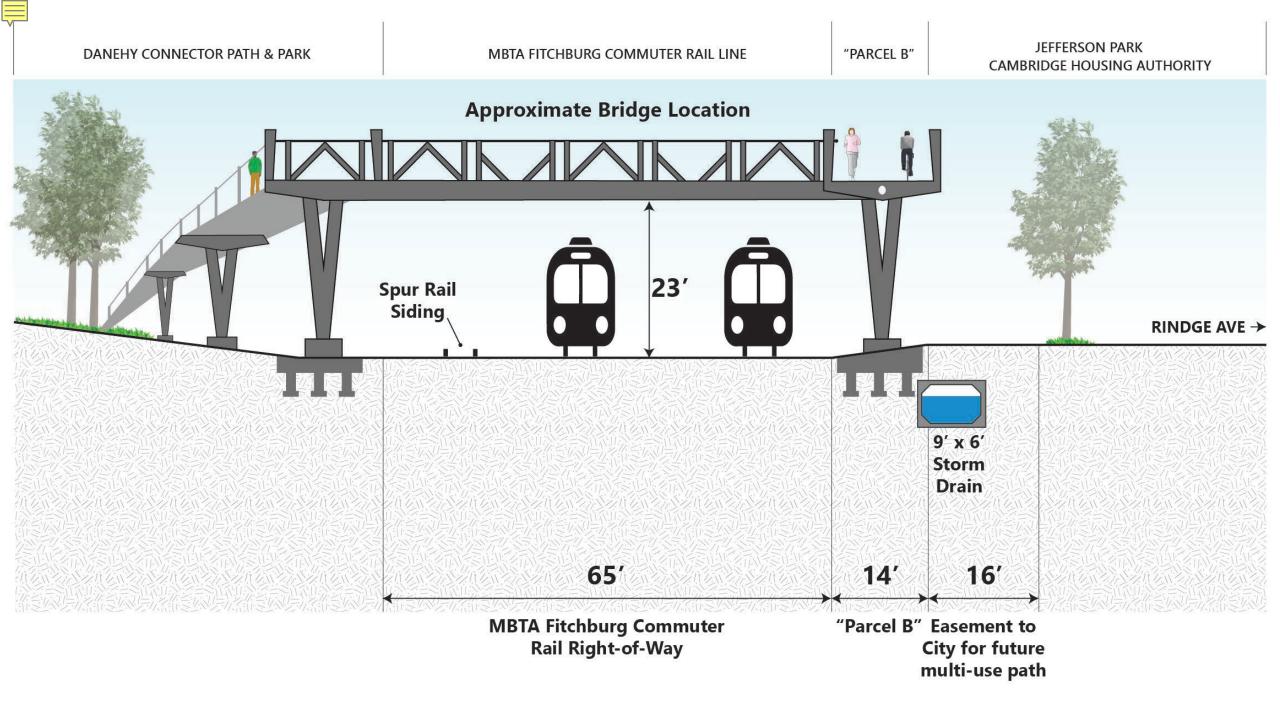
- Option 2: Ramping needed on MBTA property or on easement at south edge of Brickworks property which may not be allowed
- Option 3: Relies heavily on ramping and support pylons in MBTA and/or private property














Design Direction

Based on detailed review of options and constraints, plus discussions with MBTA and others, our plan is to move forward with further developing the bridge design option.



Next Steps – Grant Application

- Apply for federal Reconnecting
 Communities and Neighborhoods
 grant (end of September).
- \$2.4 million in funds for crossing design.
- We are applying for federal design grant funding, seeking letters of support.



Next Steps

- Review options for future construction funding, add project to MassDOT State Transportation Improvement Plan.
- Coordinate with CRA on Rindge
 Commons path project.
- Hold regular coordination meetings with the MBTA.
- Review precedent project examples.

Precedent Project Examples

Carlton Street Footbridge Brookline, MA

• Span Length: 70'-6"

• Width: ~ 11'






Precedent Project Examples

Frances Appleton Bridge Boston, MA

• Span Length: 220'

• Width: 14'

What other precedent examples should we look at?



Public Comment on Zoom Webinar



You will join the meeting with video and microphone off.



Public comment period will use the "raise hand" feature. We will provide more instruction then.




You can **type written questions or comments**in the Zoom Q&A Panel.



Please limit comments to 2 minutes or less.

Bottom Panel of Zoom Screen



Ask a Question

Public Comment Instructions

- Computer & mobile devices: Use the "Raise Hand" button to signal you have a question/comment. On a keyboard, tap Alt + Y or Option + Y
- Phone-only enter * 9 to Raise Hand
- A staff member will enable you to speak, then you have to unmute before speaking.
- Keep comments to 2 minutes or less.





You can call in to this meeting on a phone:

- 301 715 8592
- Meeting ID: 830 9863 1844



City of Cambridge Community Development Department

Susanne Rasmussen, Dir. Environmental and Transportation Planning Srasmussen@cambridgema.gov

Bill Deignan, Sr. Transportation Program Manager Wdeignan@cambridgema.gov

Charlie Creagh, AICP, Transportation Project Planner Ccreagh@cambridgema.gov

Gary Chan, Neighborhood Planner Gchan@cambridgema.gov

Jim Wilcox, City Engineer
Jwilcox@cambridgema.gov

Thank You

