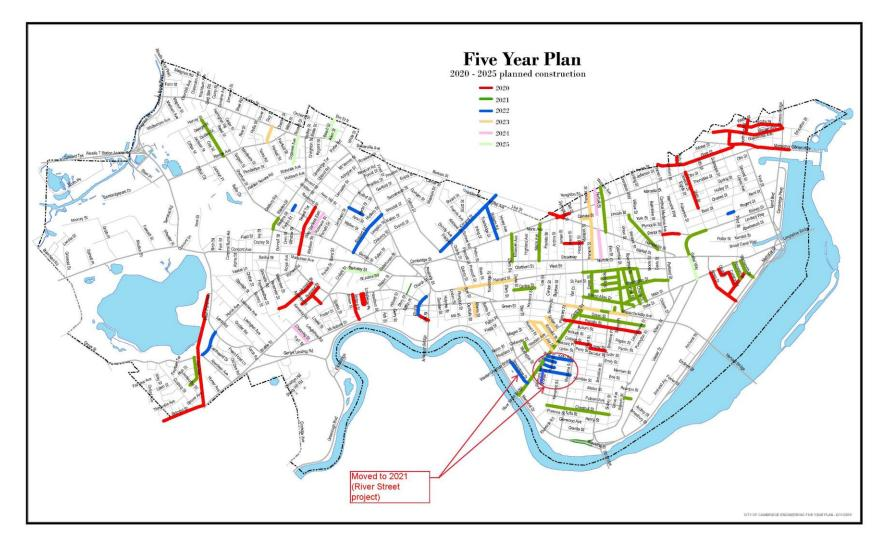
Central Square Advisory Committee Update 1/29/20



#### **River St Reconstruction Project Area**



### Side Streets Included in River Street Project Construction



Consider planning for greater electricity, natural gas, and telecom needs?

**Upgrade soil** 

conditions for

trees and

plantings

The second of the second s

Preserve gas transmission lines Update and separate portions of sewer & drainage and mitigate flooding risks with improved stormwater management

00

Replace gas distribution lines (to start in 2020)

> Replace and upsize water main



Subsurface Work

## **Other outreach...**

- Two Public Meetings
- River Street pre-construction survey (83 respondents so far)
- Cambridge Winter Farmers Market (3/23/19)
- Mobility Walk (5/14/19)
- River Festival (6/1/19)
- Urban Design Walk (6/11/19)
- Parking Day (9/20/19)

- Eight working group meetings
- Business focus groups (8/27/19 and 10/16/19)
- Ongoing coordination with Department of Human Service Programs and Cambridge Police Department
- Carl Barron outreach (full exploration of Carl Barron outreach scheduled for next Public Meeting)



# What we heard (highlights):

- Improve safety / lower speeds
- Reduce noise by slowing traffic
- Improve accessibility
- Enhance public space
- Add more greenery
- Expand and activate open space
- Support businesses
- Regulate parking, meet business needs
- Create spaces that encourage people to stay and support retail businesses
- Widen sidewalk near Star Variety store

- Make transportation / movement of people more efficient
- Add separated bikeways
- Reduce bus delay
- Improve bus stops, add amenities, and alleviate crowding
- Create shorter, safer, and more visible crossings
- Improve visibility on turns
- Create long lasting, smooth surfaces
- Provide amenities for the unhoused community (water fountain, public restrooms, etc.)

## **Guidance for Our Designers: Shared Design Goals**

- Safe
- Inclusive
- Human Scale
- Ecological
- Multimodal
- Activated
- Resilient



Western Avenue



#### Givens

- Address flooding & drainage capacity
- Upgrade and/or protect public and private utilities
- Preserve healthy trees
- Maximize additional trees & improve growing conditions
- Access for emergency vehicles (18-20 feet)
- Accommodate routine maintenance and operations (snow, trash, etc.)

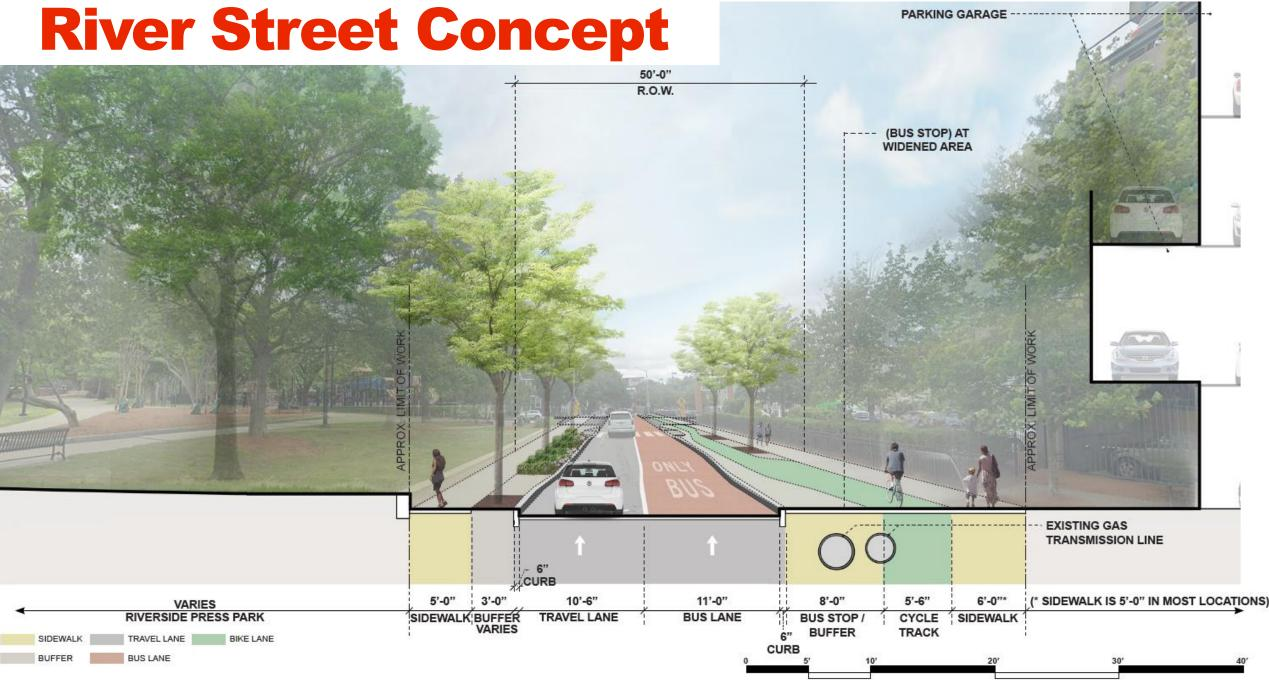
- Include separated bicycle facility
- Regulate parking to allow us to
  use curbside space more efficiently
- Maintain regional truck route
- Raise crossings on side streets
- Improve intersections

# **Concept Walkthrough**

CNA, January 28, 2020– Slide 9

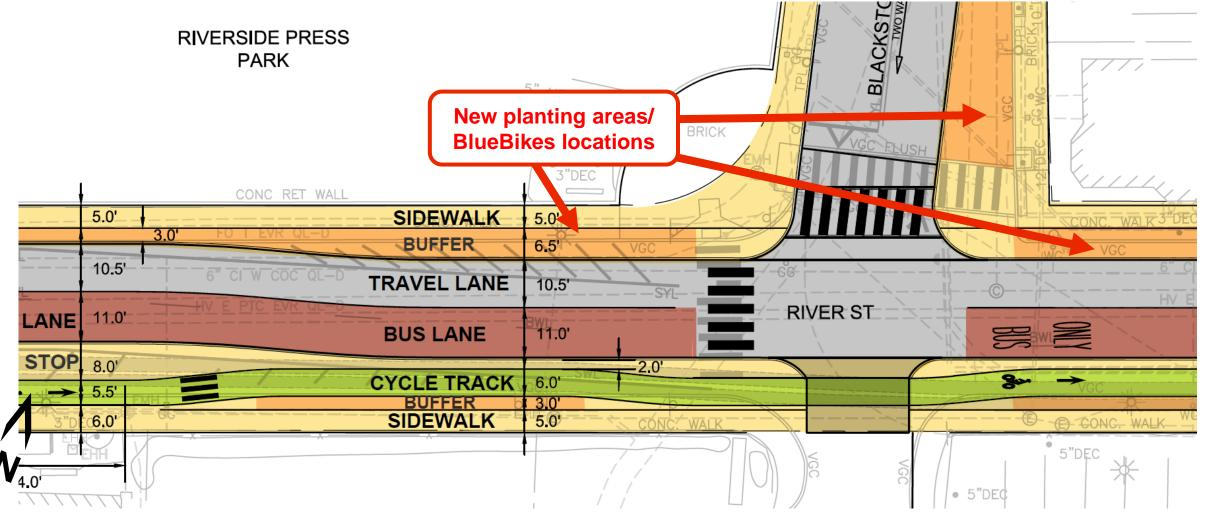
### **River Street Today**





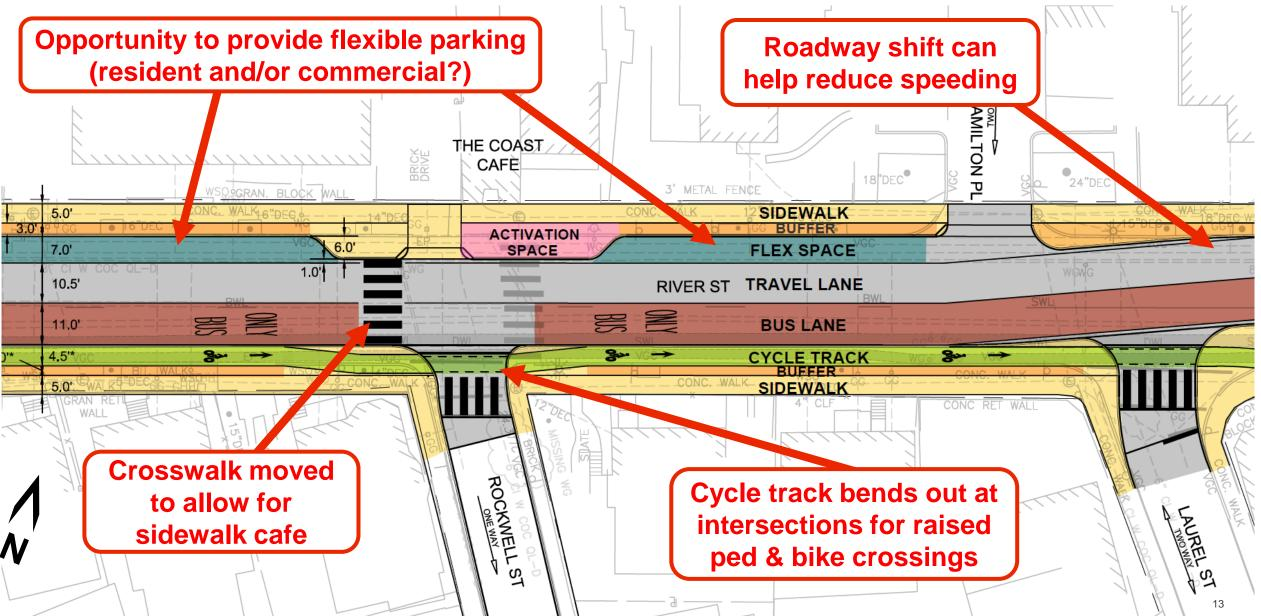
CNA, January 28, 2020- Slide 11

## **Extending the Neighborhood Feel**



CNA, January 28, 2020- Slide 12

### **Coast Café Area**



## **Flexible Curbside Space**

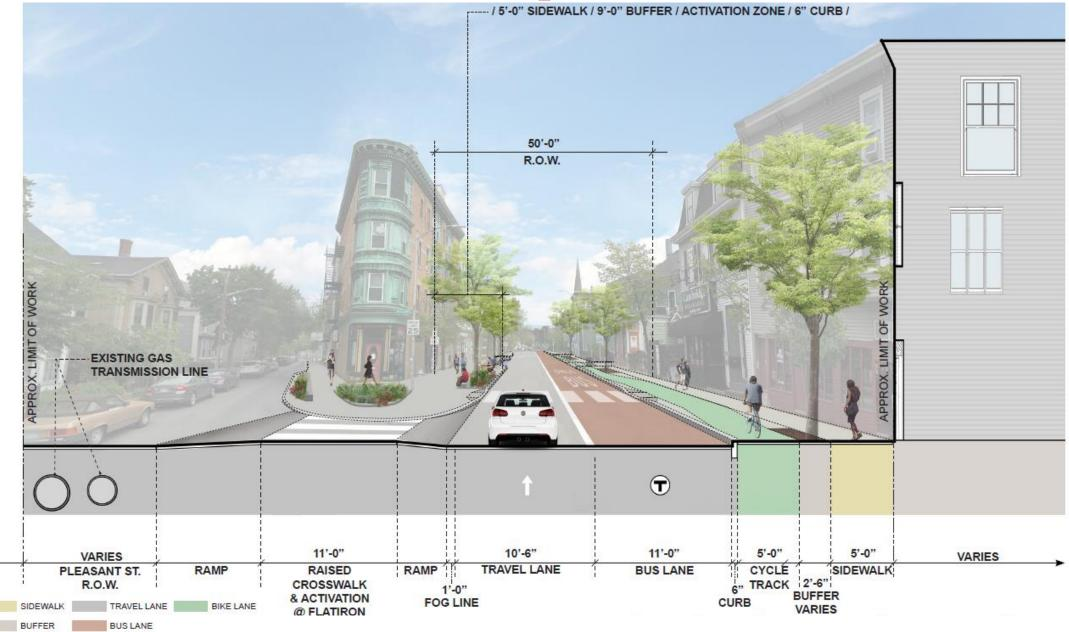


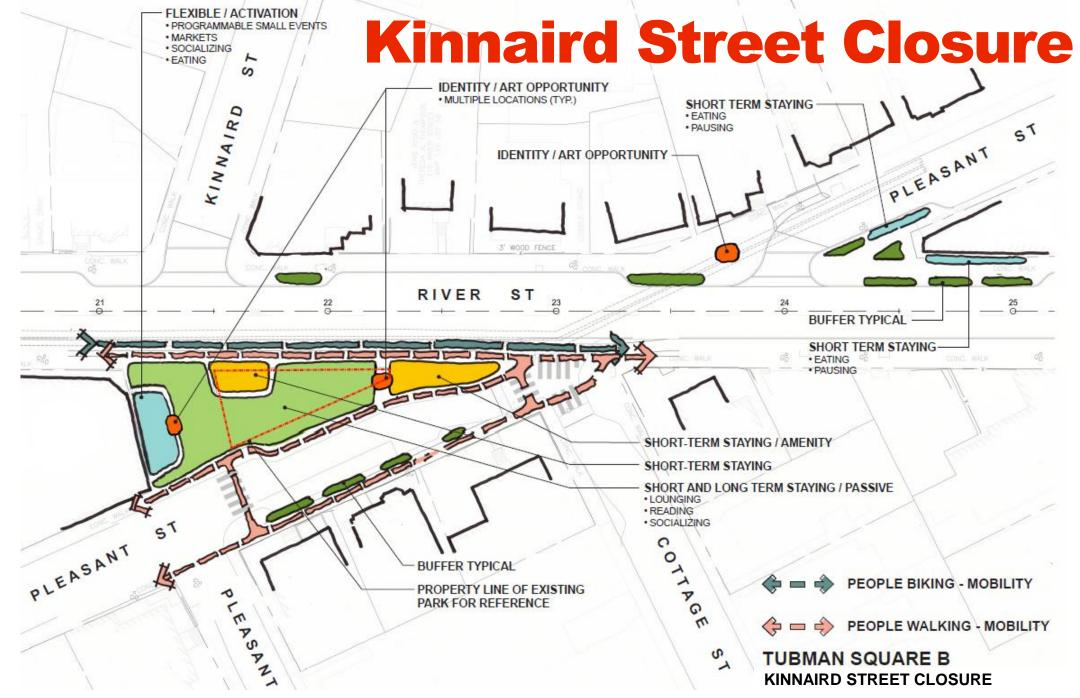
Function	Definition	Examples of Uses
Access for commerce	Goods and services reach their customers	Commercial vehicle loading, truck loading
Access for People	Arrivals, transfers between modes	Bus stops, bike parking, curb extensions, pick up/drop off, short- term parking, taxi zones
Activation	Offers vibrant social spaces	Food truck parking, seating, parklets, public art, street festivals
Greening	Enhances aesthetics and environmental health	Plantings, rain gardens, bio-swales
Mobility	Moves People & Goods	Sidewalks, bus lanes, bike lanes, travel lanes, turning lanes
Parking/storage	Provides storage for vehicles and equipment	Bus layover, vehicle parking, reserved spaces (police/fire), construction needs.

### **"Flatiron" Building Area Today**



#### **Flatiron Area Concept**





#### Carl Barron Plaza Re-design





CNA, January 28, 2020 – Slide 18

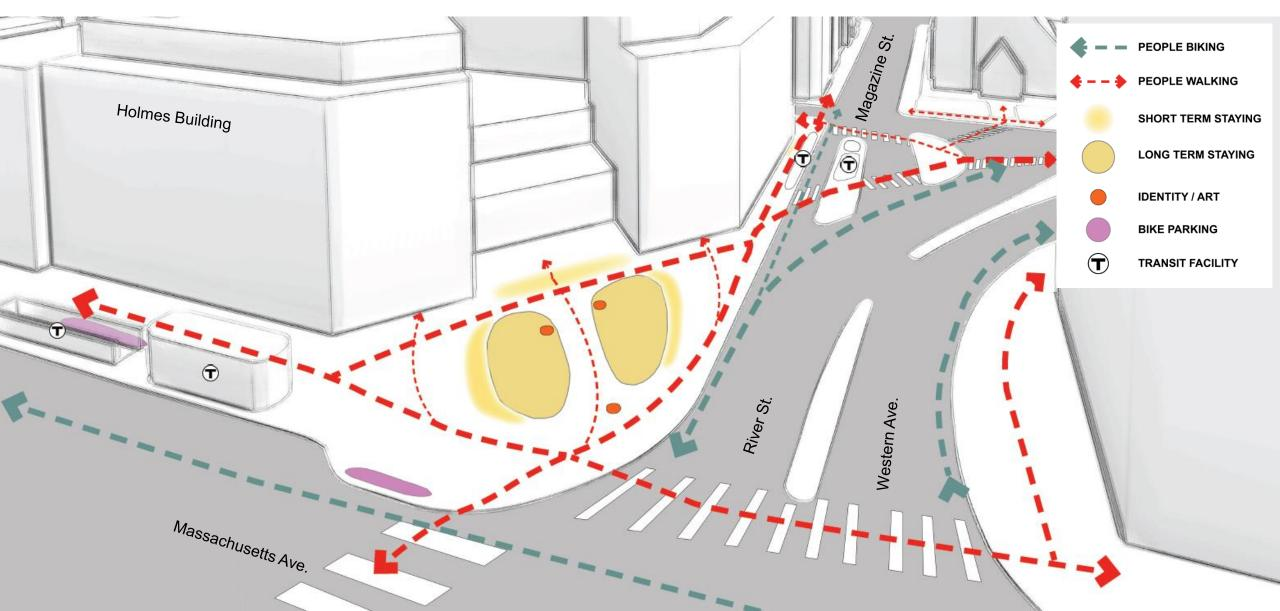
The Circle hosts a wide diversity of people, including regulars and others, however it has a lower proportion of women and young children compared to other public spaces in **Central Square.** 



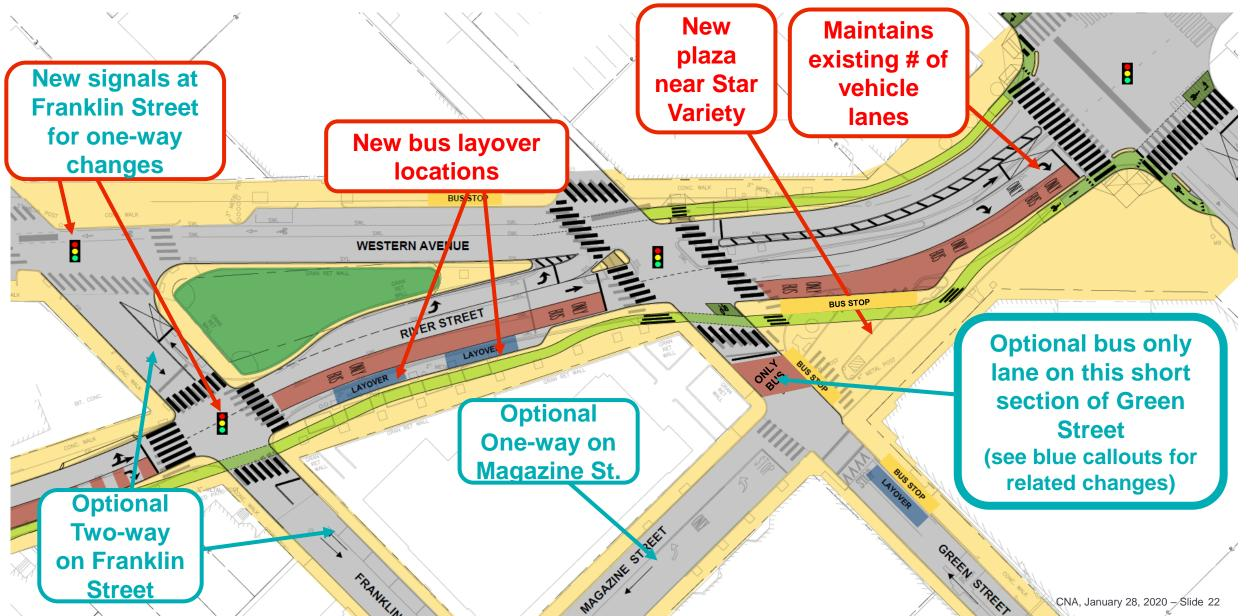
Regulars sometimes congregate in larger numbers in The Circle (aka the area inside the two large planters at Carl Barron Plaza).

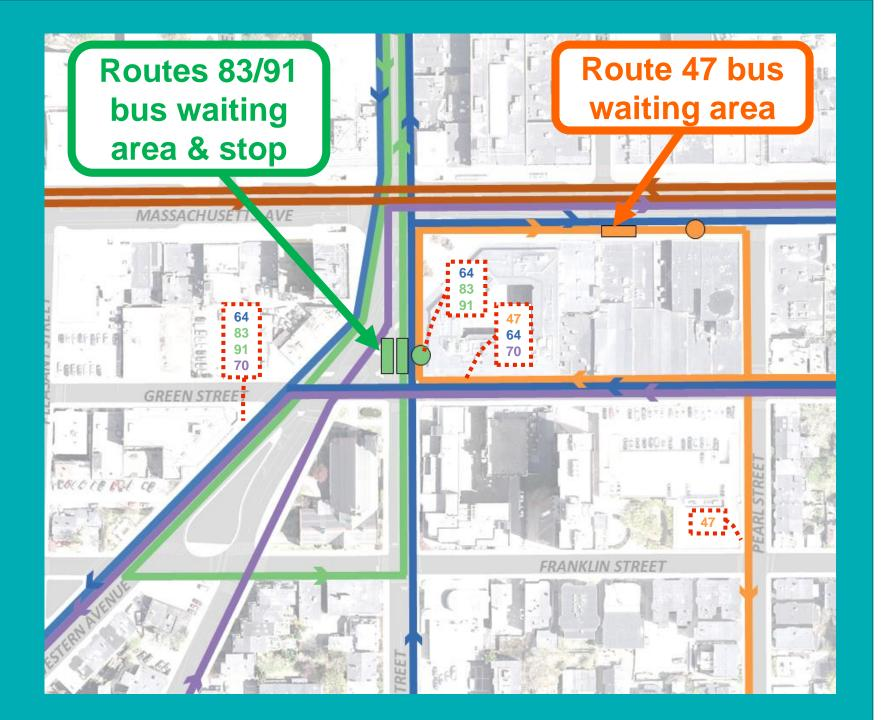


### **Observed uses of the plaza (simplified)**

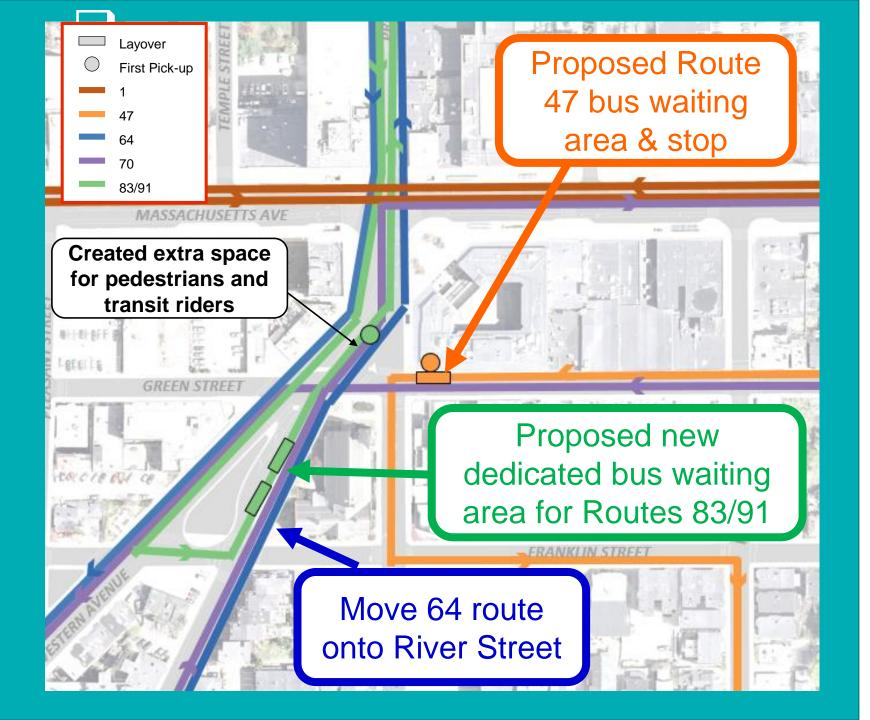


## **Butterfly Approach Overview**



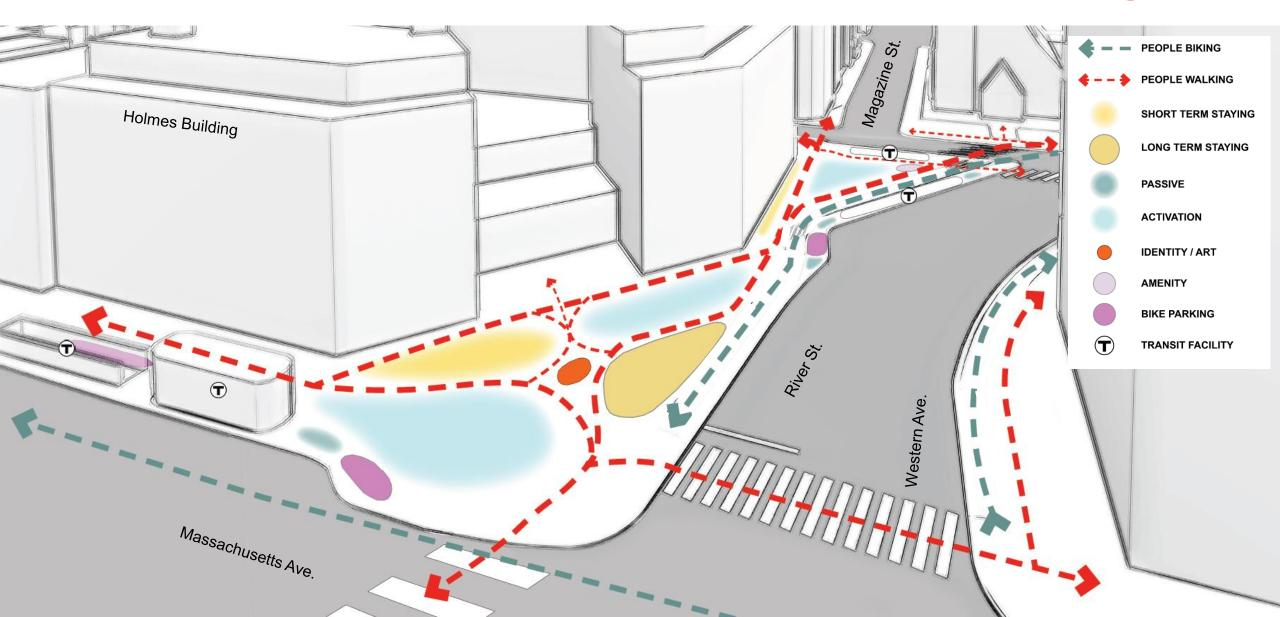


#### Today's Bus Routes

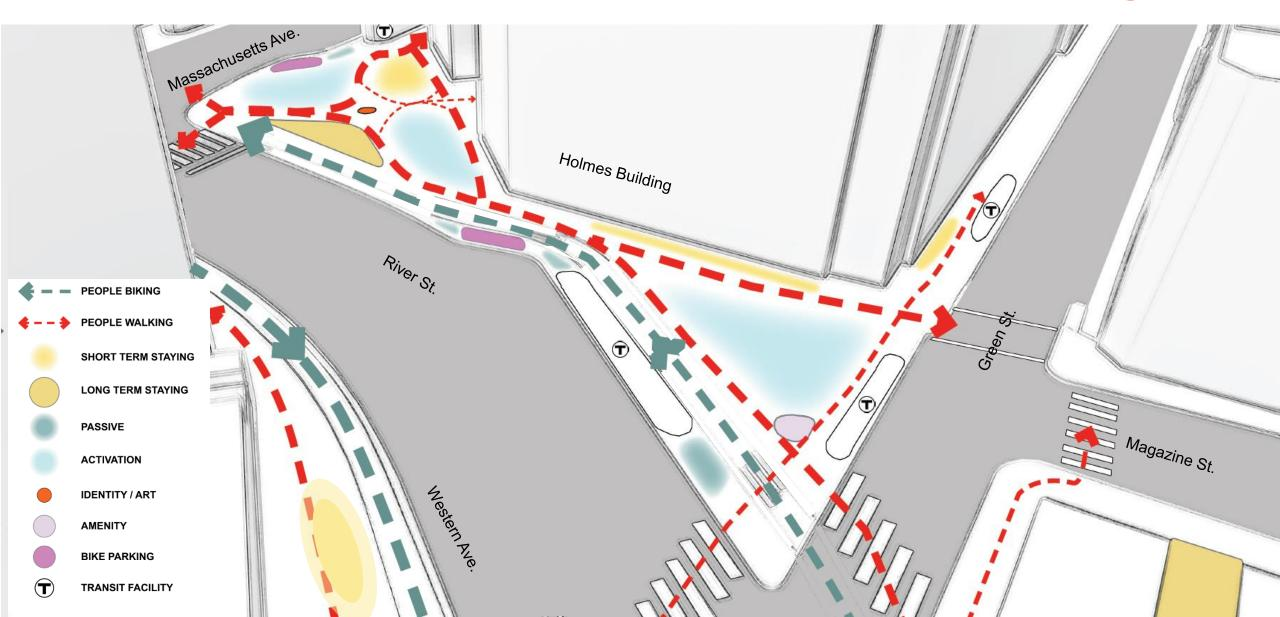


Bus Routes with New Plaza at Green Street

### Potential uses of plaza w/o busway



### Potential uses of plaza w/o busway





#### Butterfly Design Approach

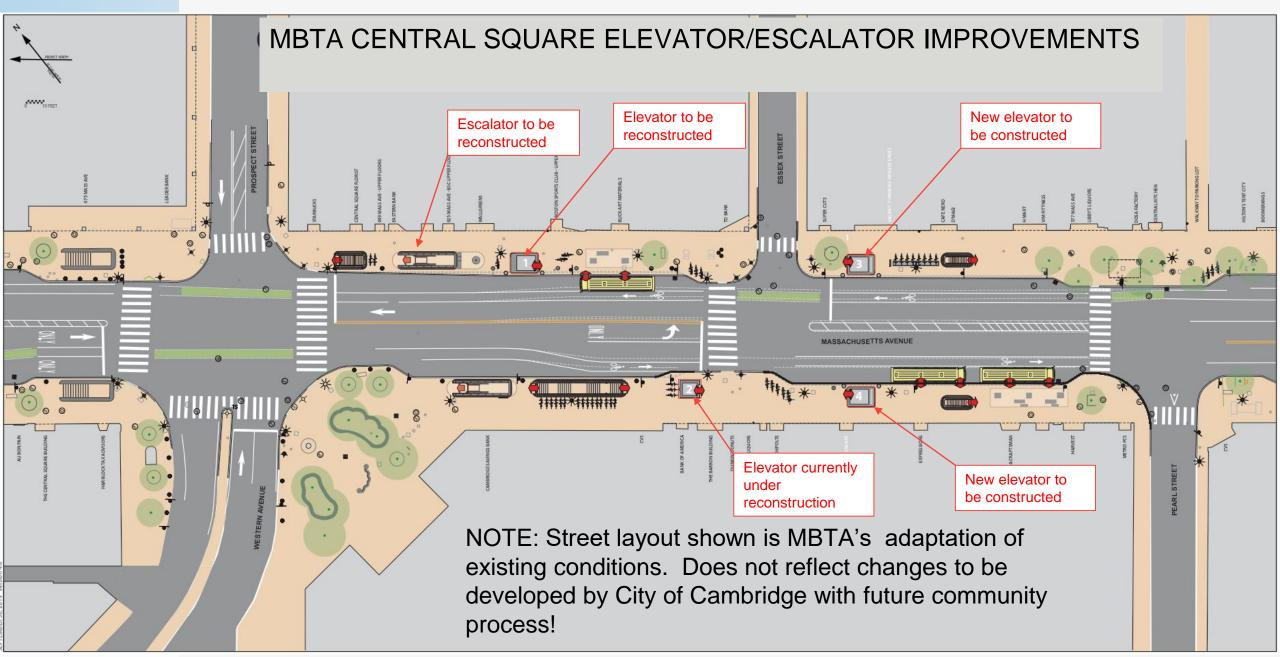
Bicycle lane behind bus stop waiting area

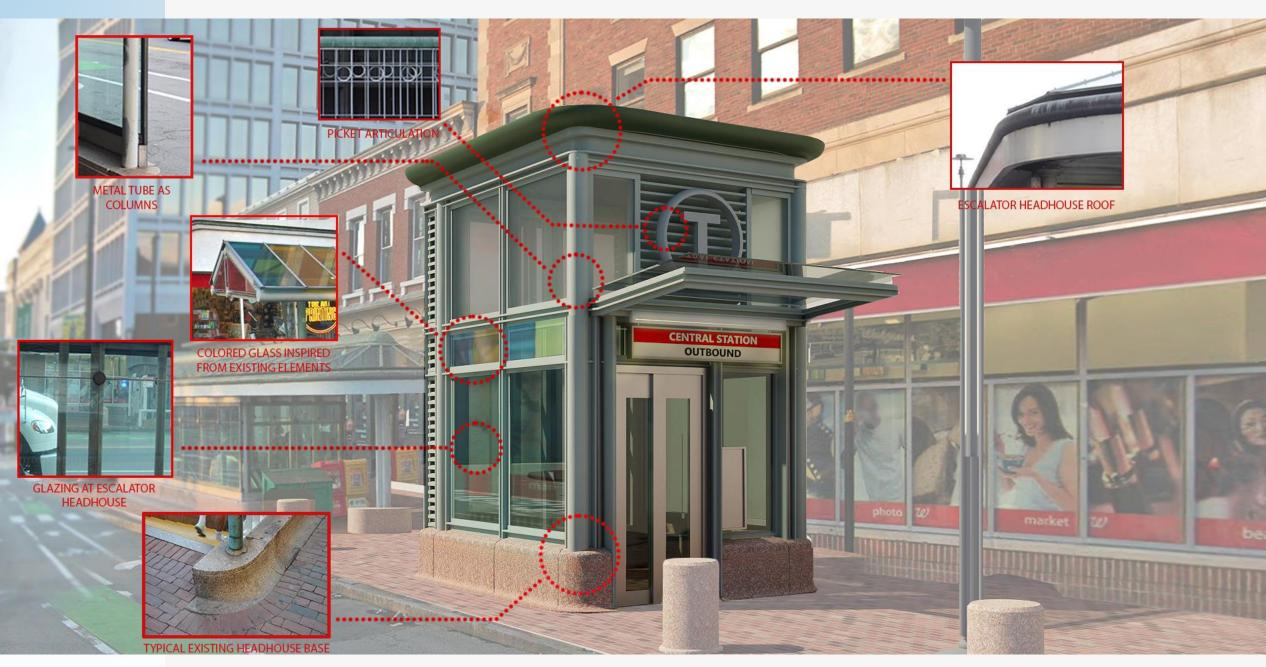
More discussion about separation and treatment needed



#### Potential River Street bus layover space

• Separation between uses with benches, planters and trees.







### **THANK YOU!**

riverstreet@cambridgema.gov