2 Bennett St.

Address South Entrance: 2 Bennett St. Cambridge MA, 02138 Address North Entrance: 112 Mt. Auburn St. Cambridge MA, 02138

Zoning: Harvard Square - BB PUD-1 Lot Number: 165-57 Number of Stories: 2 Wall Height: 12 Living Area: 8,397 ft²

Total facing the street: 64.62 linear ft Total Area of Signs: 71.24 (25.83+23.25+22.16)

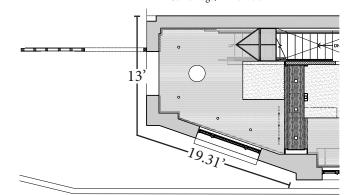
Applicant Information:

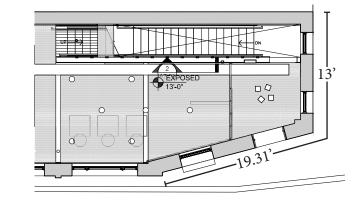
Wusong Road is an American Chinese restaurant by Cambridge native Chef Jason Doo and long term Harvard Square restauranteur Thomas Brush.

Featuring the United States first Imperial Peking Duck Oven, Wusong Road will feature a Hong Kong style roastery on the first floor and a tropical get-away on the second floor with boho style kitsch and fresh tropical juices.

Harvard Square Zoning Overlay District Cambridge, Massachuset C-2 rvard Radcliffe C-3 PUD-1 Harvard Squar Note: Hatched areas indicate where the Harvard Square Overlay District overlaps with other overlay districts. **Charles** River

Wusong Road, LLC. 2 Bennett St. Cambridge, MA 02138





0 @wusongroad






112 Mt. Auburn St. and City of Cambridge Municipal Garage Border - Upper Section

2 Bennett St.

Existing Conditions - 2 Bennett St. & 112 Mt. Auburn




112 Mt. Auburn St. and City of Cambridge Municipal Garage Border - Lower Section

2 Bennett St. Sign Re-Skin Proposal

Location: 2 Bennett St. Cambridge, MA 02138









SCOPE OF WORK

TOTAL SQ CODE ALI

COLOR

R 63 C 75 CHARCOAL Outlines, pupil

R 223 G 212 B 171 C 15 M 13 Y 37 K 0

YELLOW Belly, ivory, hair, scales # DFD4AB

MANUFACTURE & INSTALL (2) CONTOUR CUT ALUMINUM FACES W/ DIGITALLY PRINTED VINYL GRAPHICS.

PAINTING EXISTING CABINETS BLACK BEFORE INSTALLING FACES.

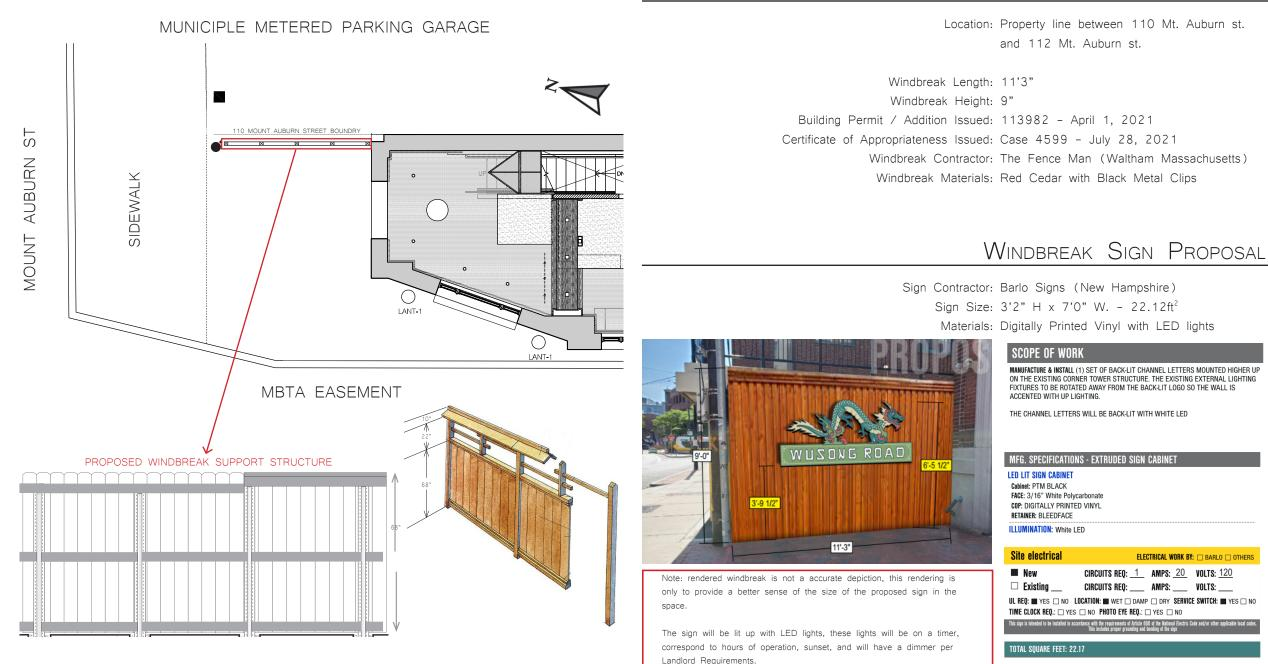
| TOTAL SQUARE FEET: 26,25 | | | | | | | |
|--|-----------------------------|--|--|--|--|--|--|
| CODE ALLOWANCE: EXISTING 12.22 SQ | VARIANCE REQUIRED: N/ | | | | | | |
| | | | | | | | |
| COLOR SCHEDULE - CLIENT TO VERIFY | | | | | | | |
| BLUE-GREEN Body (primary), head, some cloud forms | YELLOW-GREEN Cloud forms | | | | | | |

| RCOAL | RED | |
|-----------------------------------|---------------------|---|
| C 75 M 32 Y 44 K 15 | C 48 M 16 Y 62 K 10 |) |
| R 63 G 122 B 125 | R 135 G 163 B 112 | |
| # 3F7A7D | # 87A370 | |
| (primary), head, some cloud forms | Cloud forms | |

| nes, pupil | | | | Cloud forms, tongue, hair | | | |
|------------|------|------|----------|---------------------------|------|------|-----|
| # 343D4A | | | # D5615A | | | | |
| R 52 | G 61 | B 74 | | R 213 | G 97 | B 90 | |
| C 79 | M 65 | Y 49 | K 45 | C 12 | M 17 | Y 58 | K 2 |
| | | | | | | | |



Windbreak



Bollard Proposal

Location: Property line between 112 Mt. Auburn st. and MBTA Easement

Bollard Materials: Stone Bollard Width: 13.25"

- Bollard Depth: 13.25"
- Bollard Height: 39"
- Dollaru Helynt: 55
- Bollard Weight: 237 lbs

39"

 γ "

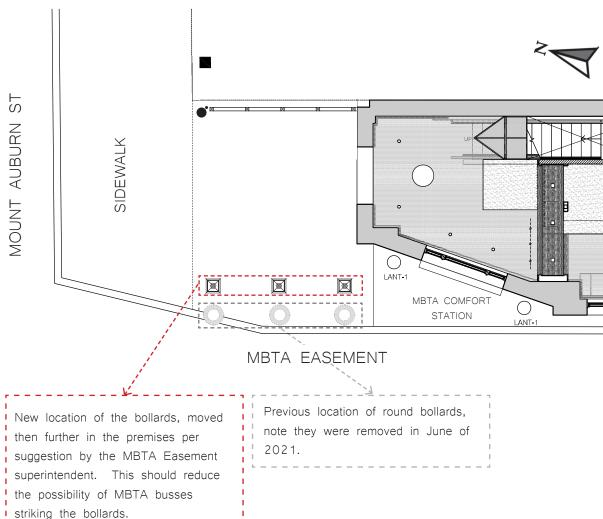
Bollard Security Precautions: Will be attached by rebar and construction adhesive to a 12" slab of granite that is set into the dir below the brick.

Bollard Light Specifications: 1300 kelvin / 'candle' flame simluated / LED - Lights will be on a timer, corresponding with signs, hours of operation, and sunset.

Bollard Rendering

NOTE: the below rendering is 'old' and the bollards will be moved 3 feet further into the building plot, plese see the top view to the right for accurate location of the new bollards.





MUNICIPAL METERED PARKING GARAGE

112 Mt Auburn Boundry Sign

