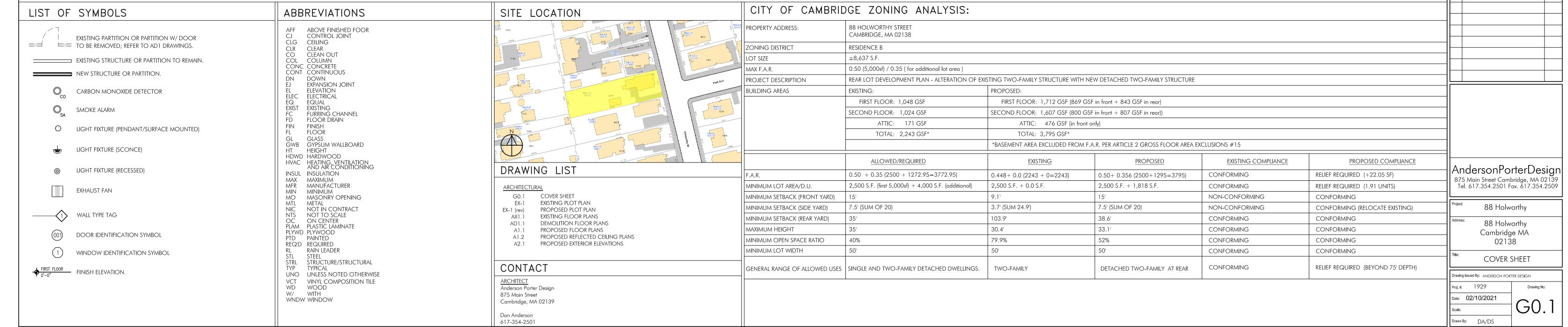
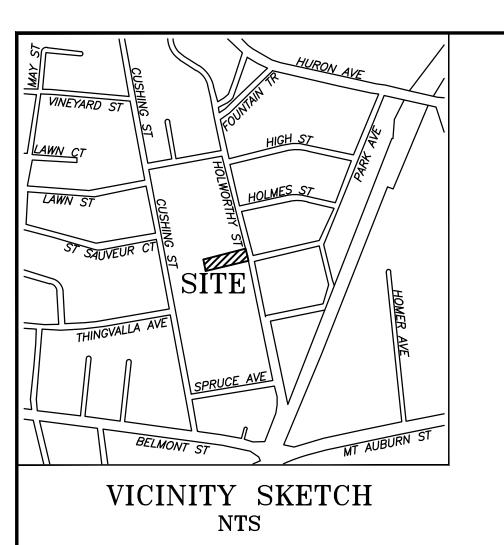
88 HOLWORTHY STREET REVISED DEVELOPMENT PACKAGE



R E V I S I O N S

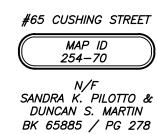
Description

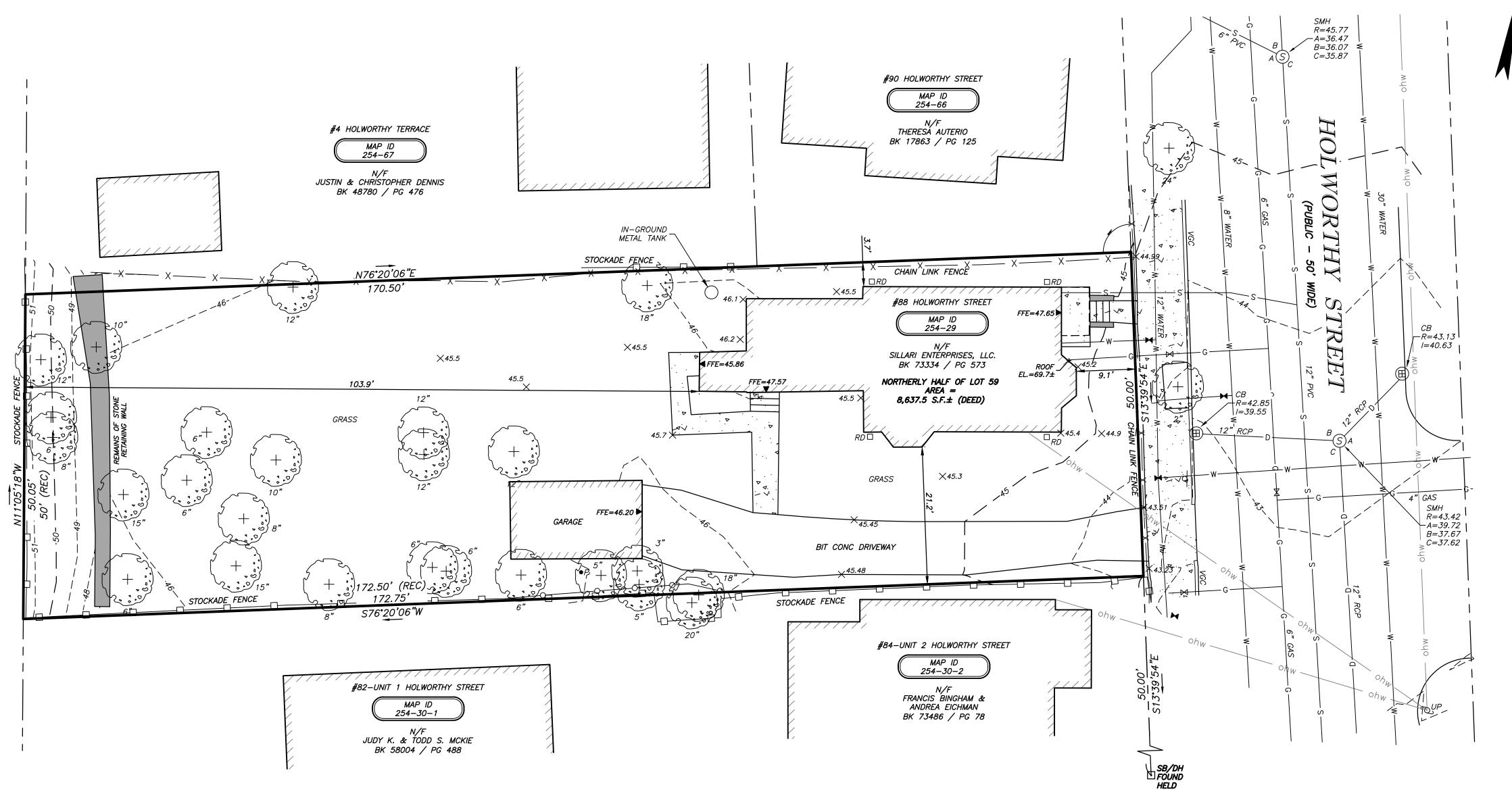




#71 CUSHING STREET MAP ID 254–10

N/F GEORGE J. & LYNN M. WHITE BK 71194 / PG 41





NOTES

- 1. UNDERGROUND UTILITIES SHOWN ARE FROM OBSERVED SURFACE INDICATIONS, SUBSURFACE INDICATIONS, AND COMPILED FROM AVAILABLE RECORD PLANS OF UTILITY COMPANIES AND PUBLIC AGENCIES AND ARE APPROXIMATE ONLY. AS OF THE DATE OF THIS SURVEY, NO INFORMATION REGARDING RECORD UTILITIES HAS BEEN PROVIDED BY ELECTRIC AND GAS PROVIDERS. BEFORE CONSTRUCTION CALL "DIG SAFE" 811.
- 2. THIS PLAN WAS PREPARED FROM AN ACTUAL SURVEY MADE ON THE GROUND USING TOTAL STATION METHODS PERFORMED ON 10/01/2019.
- 3. THE HORIZONTAL DATUM IS NAD83.
 THE VERTICAL DATUM IS THE CITY OF CAMBRIDGE VERTICAL DATUM. DATUM WAS ESTABLISHED USING RTK GPS METHODS.
- 4. THE POSITIONAL ACCURACY OF THE DATA AND PHYSICAL IMPROVEMENTS ON THIS PLAN MAY BE APPROXIMATE. ANY USE OF ELECTRONIC DATA CONTAINED IN AUTOCAD VERSIONS OF THIS PLAN TO GENERATE COORDINATES OR DIMENSIONS NOT SHOWN ON THE PLAN IS NOT AUTHORIZED.
- 5. THE PARCEL SHOWN IS LOCATED IN ZONE X, AS SHOWN ON "FLOOD INSURANCE RATE MAP, MIDDLESEX COUNTY, MASSACHUSETTS," PANEL 419 OF 656, MAP NUMBER 25017C0419E, EFFECTIVE DATE JUNE 04, 2010.
- 6. THE PARCEL IS LOCATED IN THE RESIDENTIAL B ZONING DISTRICT AS DEPICTED ON THE CITY OF CAMBRIDGE ZONING MAP DATED DECEMBER 7, 2017.
- 7. CONTOUR INTERVAL IS ONE FOOT (1').

PLAN REFERENCES

PLAN BOOK AND PAGES REFERENCE THE MIDDLESEX SOUTH COUNTY REGISTRY OF

- 1. PLAN BOOK 2-B PAGE 80
- 2. PLAN 84 OF 1997 3. PLAN 978 OF 1936

LEGEND

	PROPERTY LINE
	ABUTTING PROPERTY LINE
	EASEMENT LINE
ss	SEWER LINE
D	EXISTING DRAIN LINE
w	WATER LINE
GG	GAS LINE
EE	ELECTRIC LINE
	TELEPHONE LINE
ohw	OVERHEAD WIRES
. • • • • • • • • •	GUARDRAIL
x x x	CHAIN LINK FENCE
CO 1/D 1/T/1/T/ 2015	OO OONOBETE

UTILITY POLE LIGHT POLE ELECTRIC HAND HOLE

CABLE MANHOLE SEWER MANHOLE DRAIN MANHOLE CATCH BASIN WATER VALVE FIRE HYDRANT

SPRINKLER CONNECTION POST INDICATOR VALVE **BOLLARD**

AREA DRAIN

IRRIGATION CONTROL VALVE

GAS METER GAS VALVE ROOF DRAIN

 \circ AD

ICV

PARKING COUNT/COMPACT NUMBER DECIDUOUS TREE

CC

HC

HPDE

CONC.

CONIFEROUS TREE ⊡*SB/DH* STONE BOUND WITH DRILL HOLE

CONCRETE CURB

LANDSCAPE AREA

HANDICAP

CONCRETE


DOOR

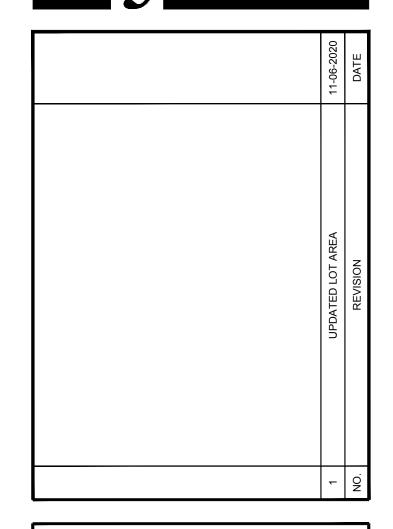
SIGN

VERTICAL GRANITE CURB

BITUMINOUS CONC. CURB

HIGH DENSITY POLYETHYLENE





Record Owner: SILLARI ENTERPRISES, LLC 91 PARK AVENUE CAMBRIDGE, MA 02138 BK 73334 / PG 573 MAP ID: 254-29 88 HOLWORTHY STREET CAMBRIDGE, MA

RJO'CONNELL & ASSOCIATES, INC.

CIVIL ENGINEERS, SURVEYORS & LAND PLANNERS 80 MONTVALE AVENUE, SUITE 201 STONEHAM, MA 02180 PHONE: 781.279.0180 RJOCONNELL.COM

ANDERSON

PORTER DESIGN **875 MAIN STREET** (2ND FLOOR) CAMBRIDGE, MA 02139

PROJECT NAME:

88 HOLWORTHY STREET

CAMBRIDGE, MA 02138

THIS PLAN IS THE RESULT OF AN ON THE GROUND SURVEY PERFORMED ON 10/01/2019.

PROFESSIONAL LAND SURVEYOR FOR RJ O'CONNELL & ASSOCIATES, INC	DATE
DRAWN BY:	TDB
REVIEWED BY:	SML
SCALE:	1"=10'
FIELD CREW:	AA / JBJ
FIELD BOOK:	FIELD BOOK 34 / PG 40
DATE:	10/29/2019
DRAWING NAME:	

EXISTING CONDITIONS PLAN

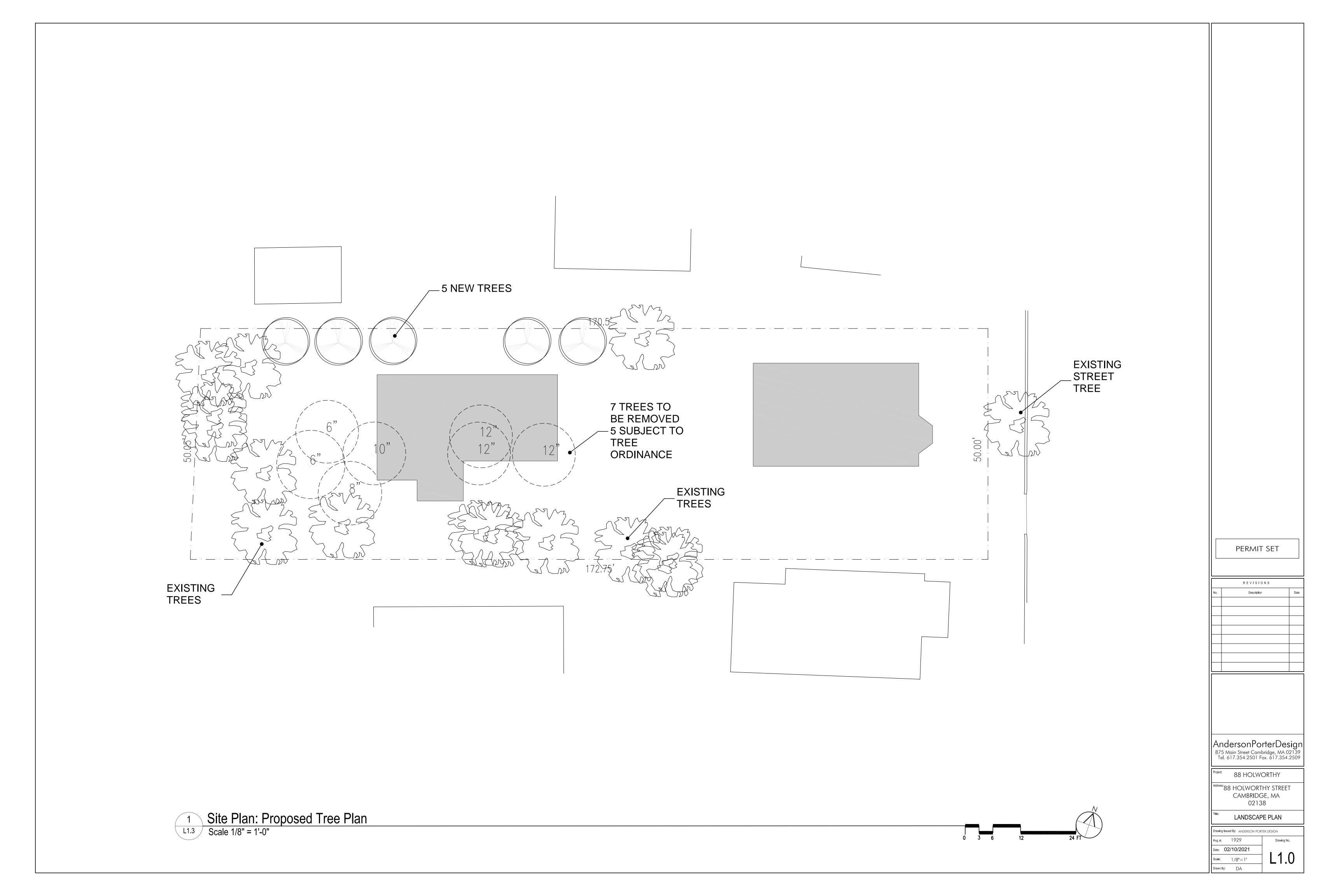
DRAWING NUMBER:

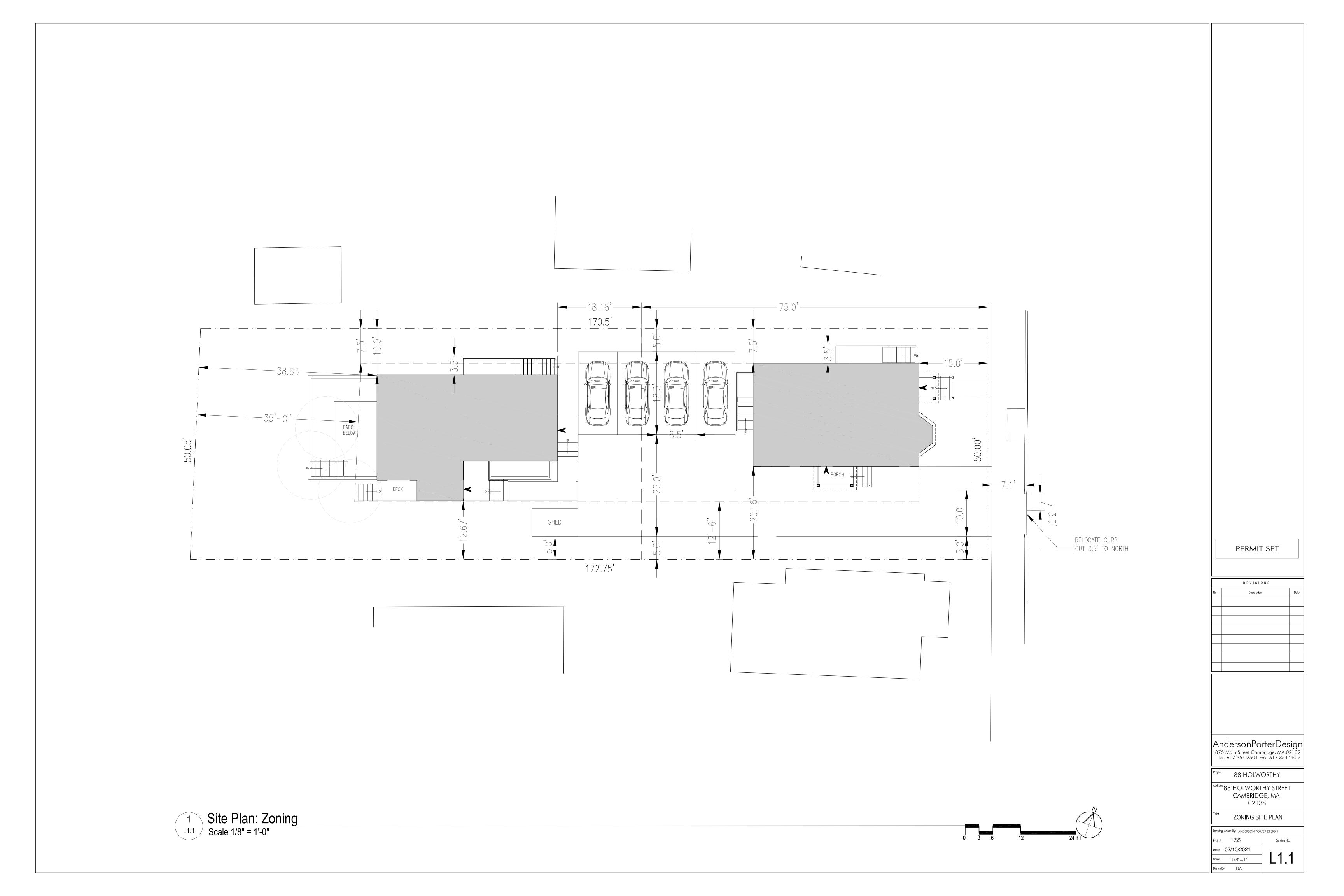
EX-1

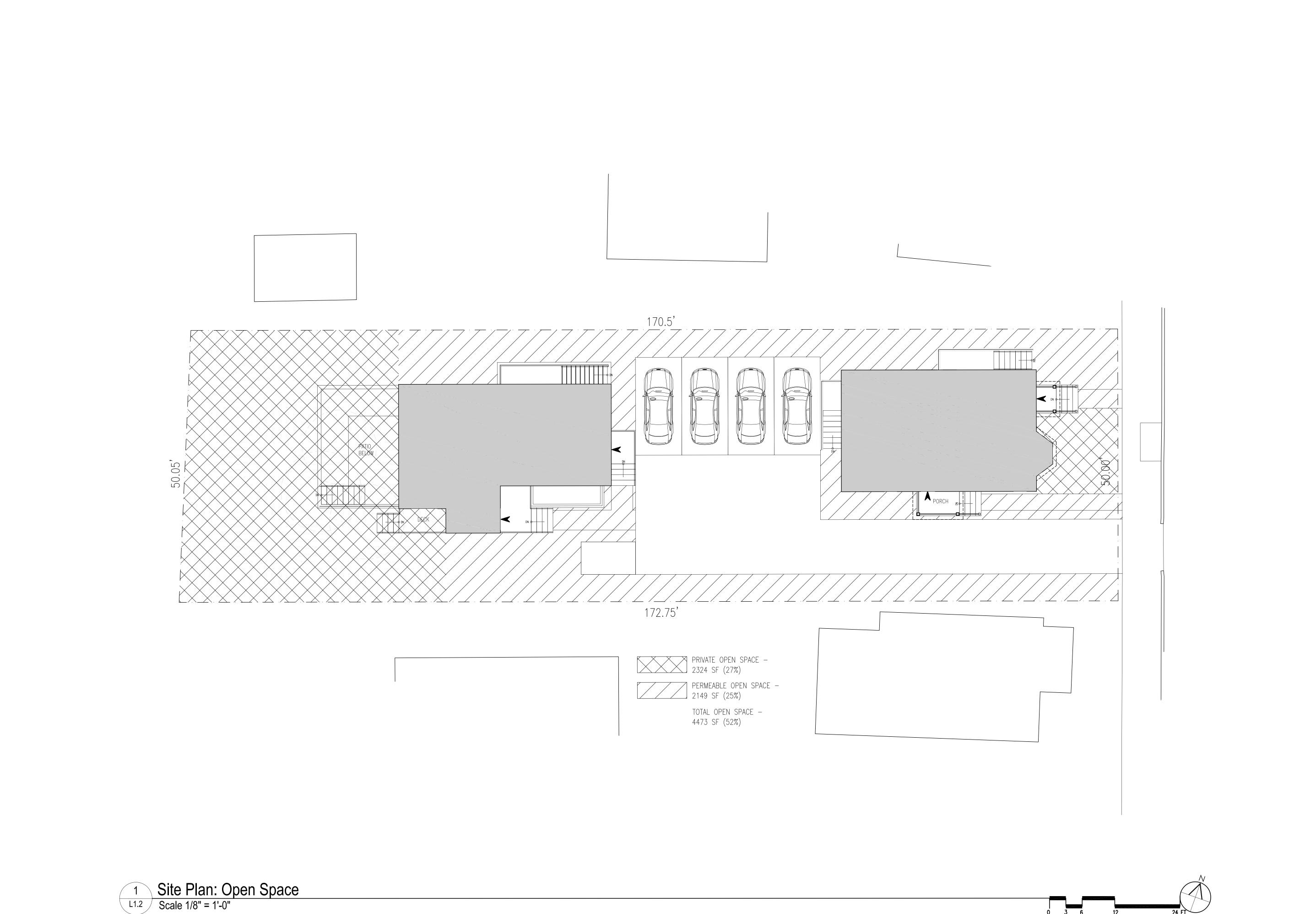
PROJECT NUMBER: 19118

Copyright © 2019 by R.J. O'Connell & Associates, Inc.









PERMIT SET

	REVISIONS	
No.	Description	Date

AndersonPorterDesign 875 Main Street Cambridge, MA 02139 Tel. 617.354.2501 Fax. 617.354.2509

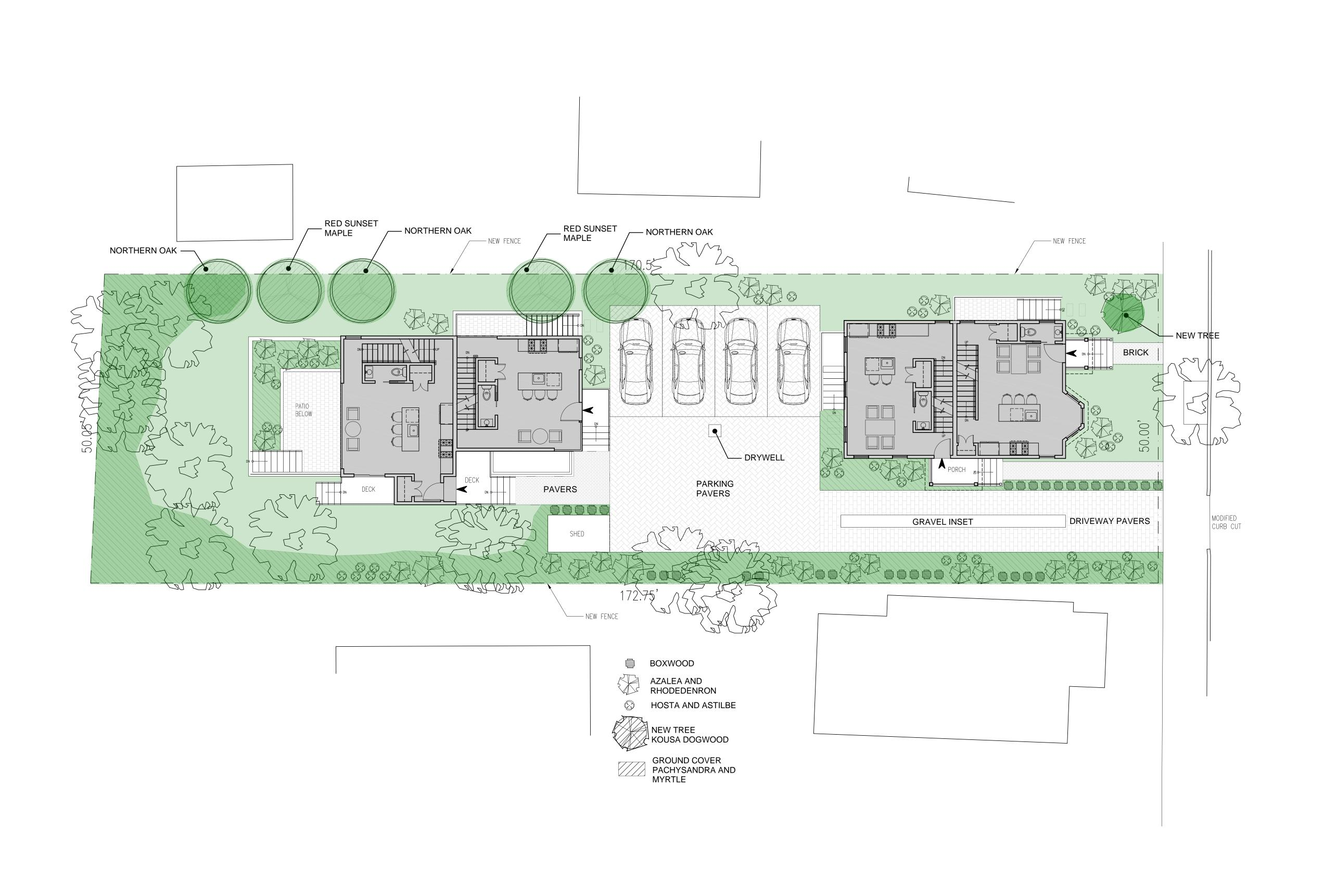
88 HOLWORTHY

Address: 88 HOLWORTHY STREET
CAMBRIDGE, MA
02138

OPEN SPACE PLAN

Drawing Issued By: ANDERSON PORTER DESIGN Proj. #: 1929 Drawing No. Date: 02/10/2021 Scale: 1/8"=1'

Drawn By: DA



PERMIT SET

REVISIONS

No. Description C

AndersonPorterDesign
875 Main Street Cambridge, MA 02139
Tel. 617.354.2501 Fax. 617.354.2509

Project: 88 HOLWORTHY

Address: 88 HOLWORTHY STREET
CAMBRIDGE, MA
02138

LANDSCAPE PLAN

 Drawing Issued By:
 ANDERSON PORTER DESIGN

 Proj. #:
 1929

 Date:
 02/10/2021

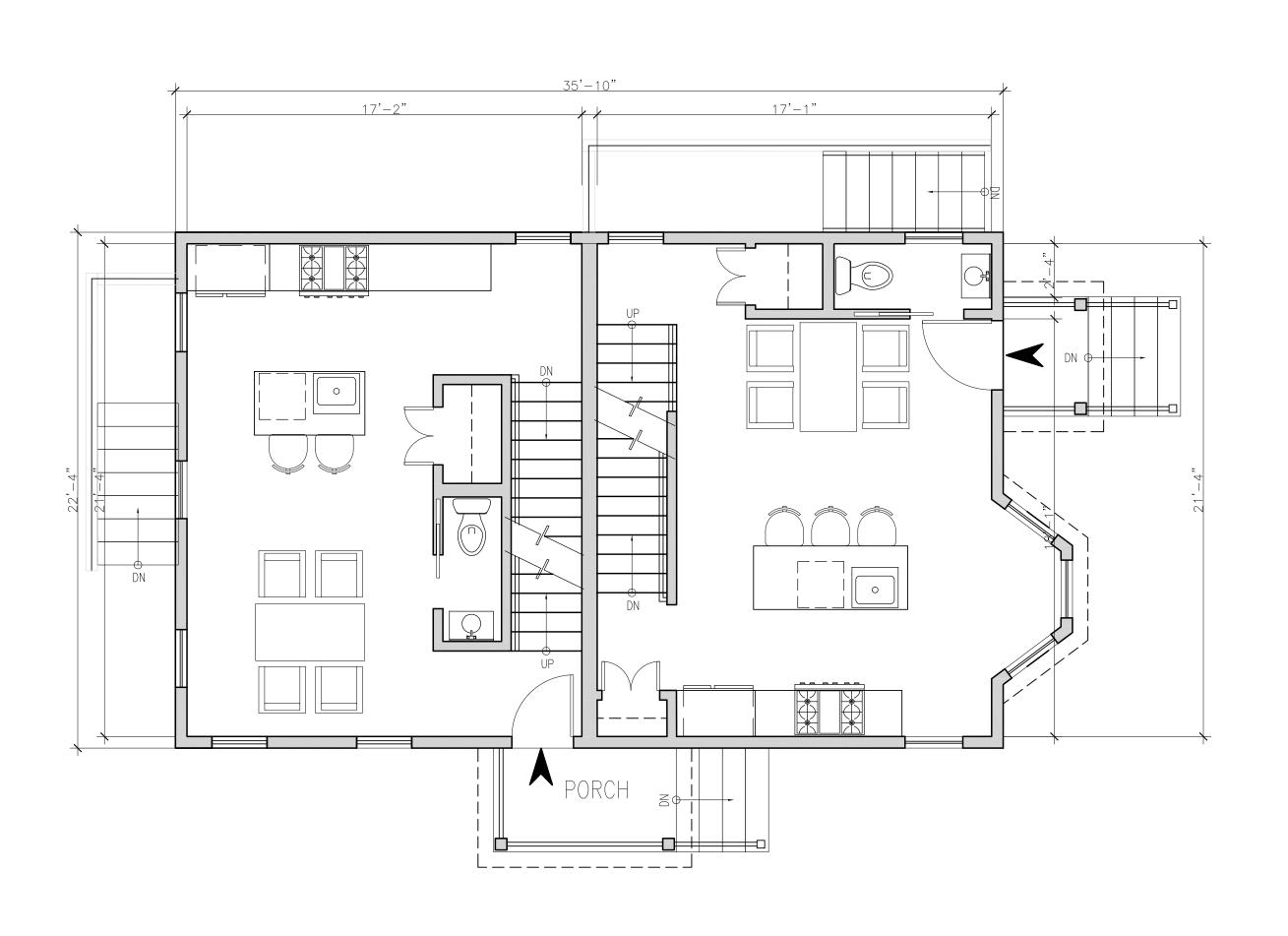
 Scale:
 1/8"=1"

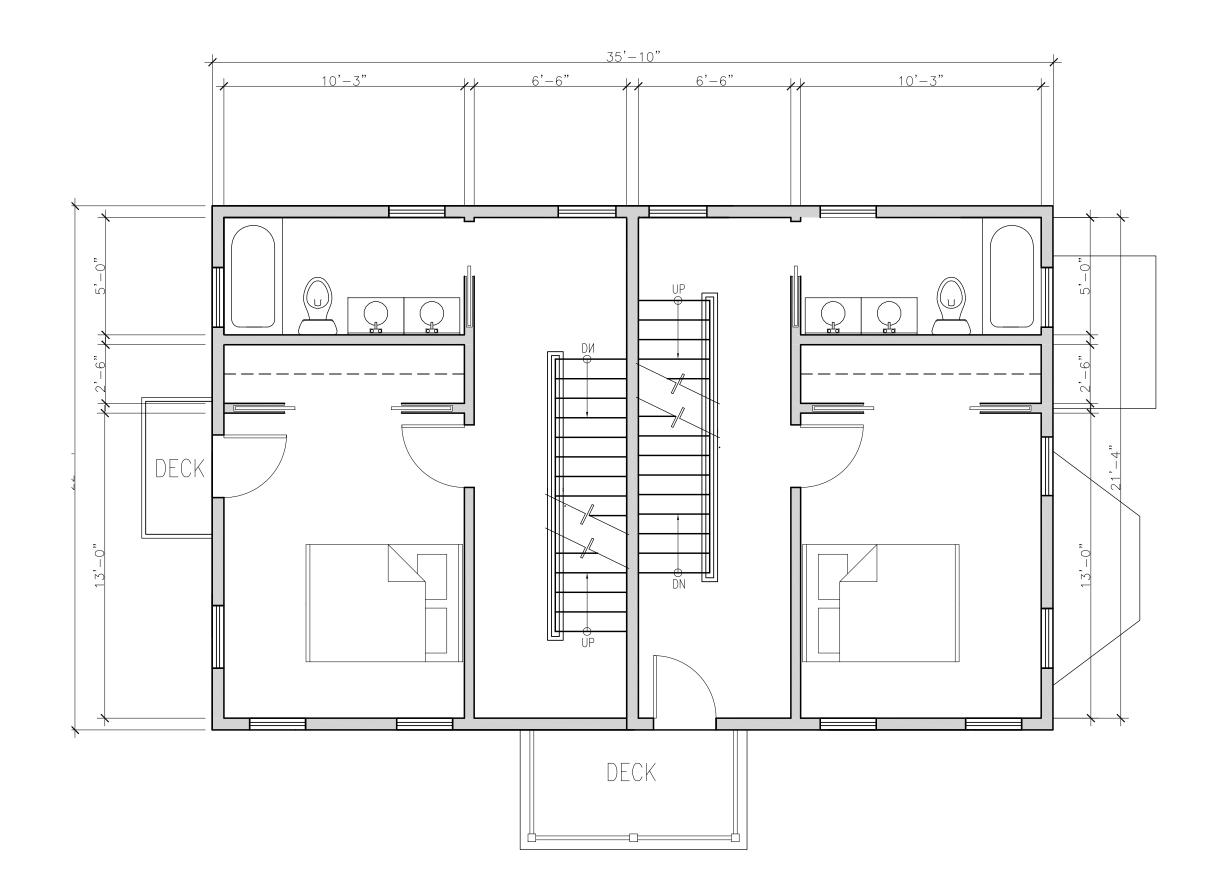
Drawn By: DA

Site Plan: Landscape

L1.3 Scale 1/8" = 1'-0"

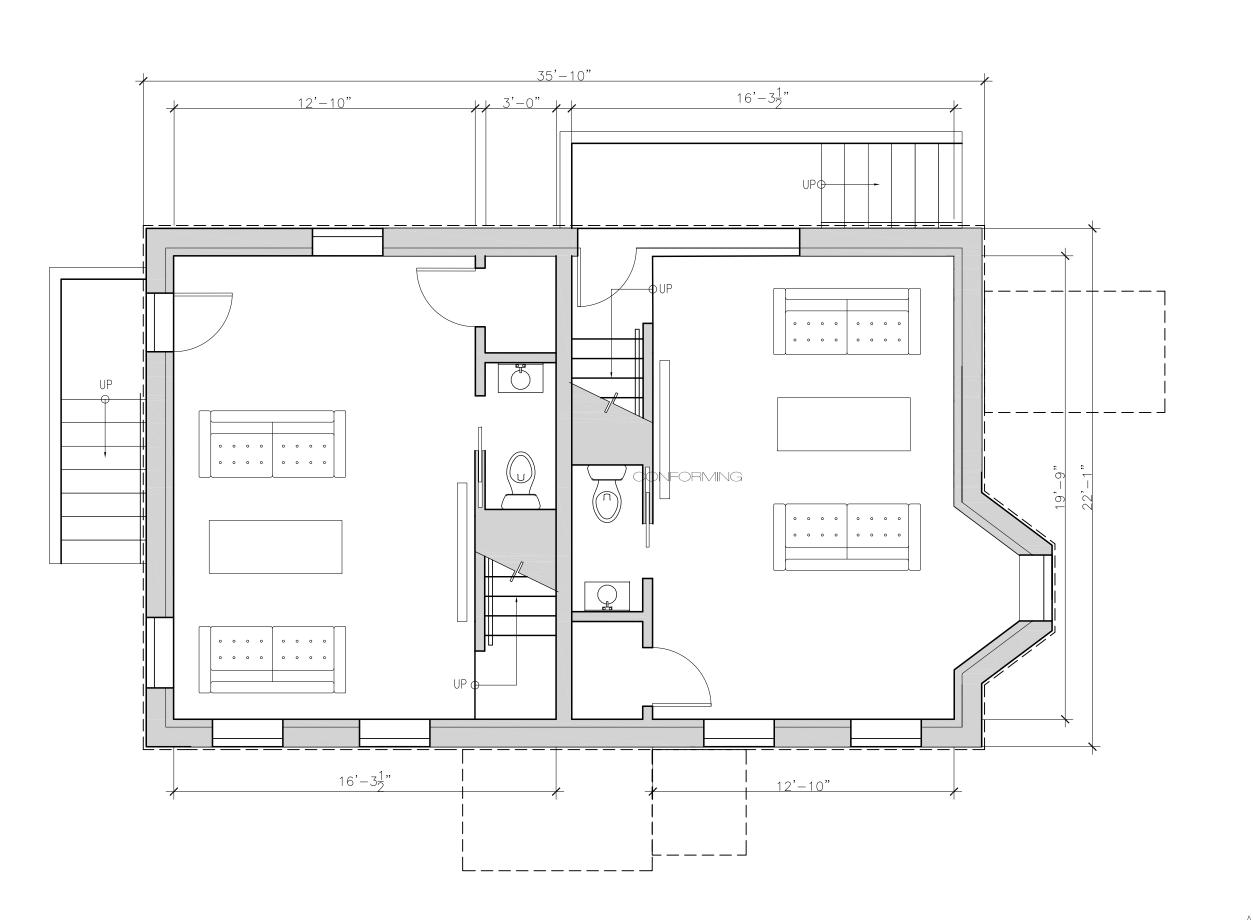






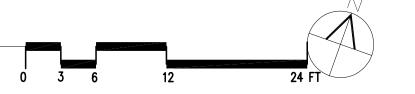
Plan: First Floor

Plan: Second Floor
Scale 1/8" = 1'-0"



3 Plan: Garden
A1.1 Scale 1/8" = 1'-0"

4 Plan: Upper Floor
A1.1 Scale 1/8" = 1'-0"



REVISIONS		
No.	Description	Date

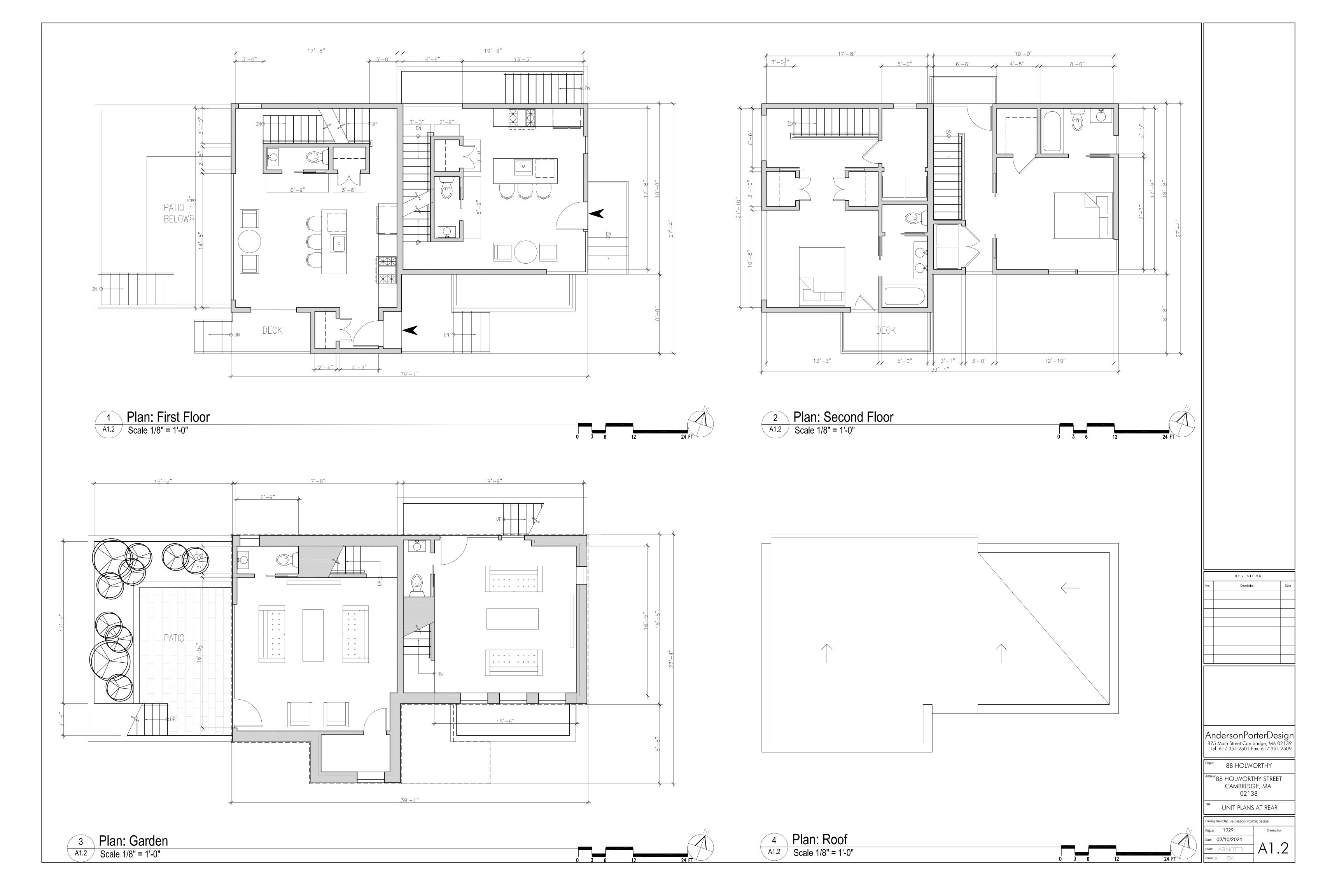
AndersonPorterDesign 875 Main Street Cambridge, MA 02139 Tel. 617.354.2501 Fax. 617.354.2509

88 HOLWORTHY

ddress: 88 HOLWORTHY STREET CAMBRIDGE, MA 02138


UNIT PLANS AT FRONT

Proj. #. 1929 Date: 02/10/2021 Scale: AS NOTED









50-52 Holworthy Street




2 66-68 Holworthy Street



72-74 Holwortht street



4 76-78 Holworthy Street




5 82-84 Holworthy Street



6 88 Holworthy Street



7 110-112 Holworthy Street



8 124-124R Holworthy Street

D	escription)		D-4-
			Date

AndersonPorterDesign
875 Main Street Cambridge, MA 02139
Tel. 617.354.2501 Fax. 617.354.2509

Project:	88 Holworthy
Address:	88 Holworthy Cambridge MA 02138
Title:	PHOTOGRAPHS

PHOTOGRAPHS		
Drawing Issued By: ANDERSON POR	ter design	
Proj. #: 1929	Drawing No.	
Date: 02/10/2021		
Scale: AS NOTED	1 A3 (