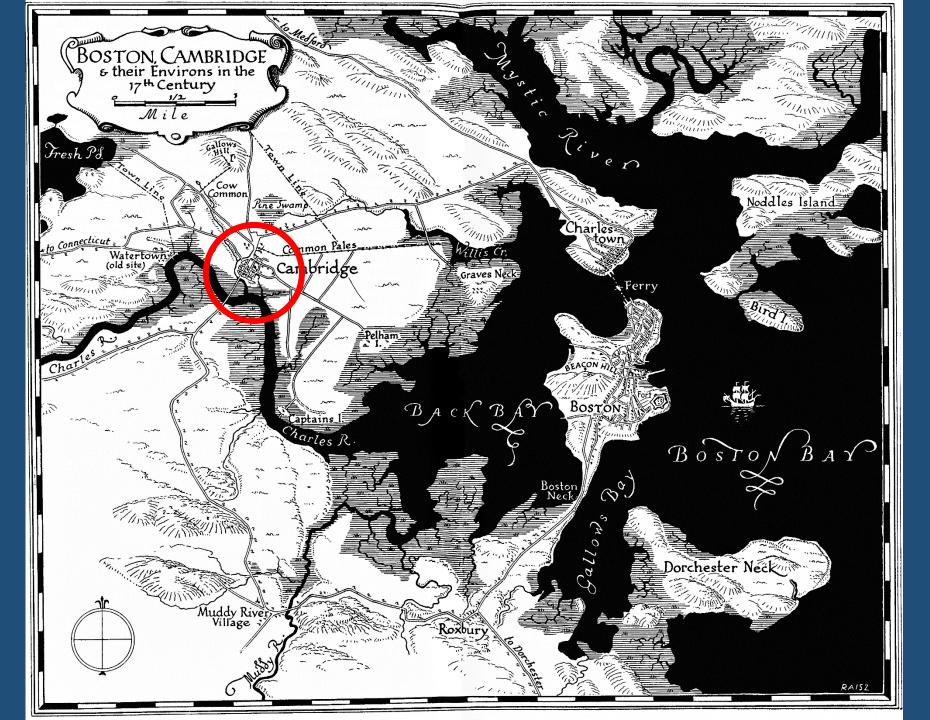
The Cambridge Homes and its Neighborhood

Charles Sullivan
Cambridge Historical Commission

June 11, 2019



Where is Old Cambridge?

Reconstructed plan of Cambridge and environs in the 17th century



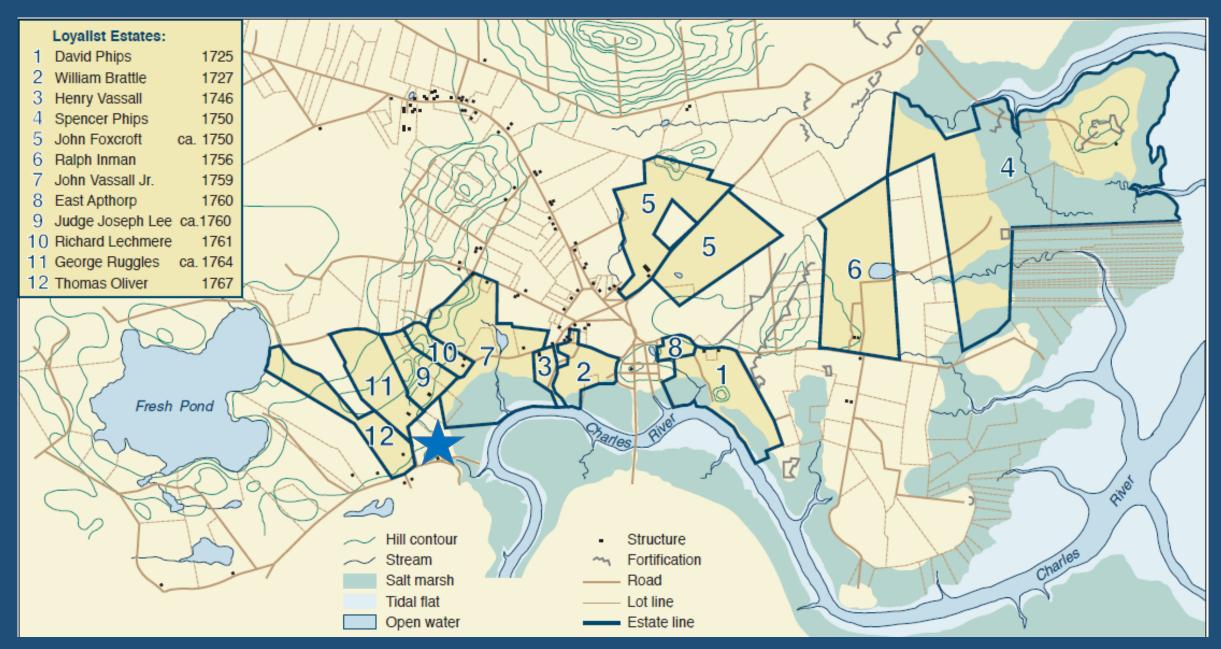
Boston and Cambridge ca. 1770



Boston and Cambridge ca. 1770



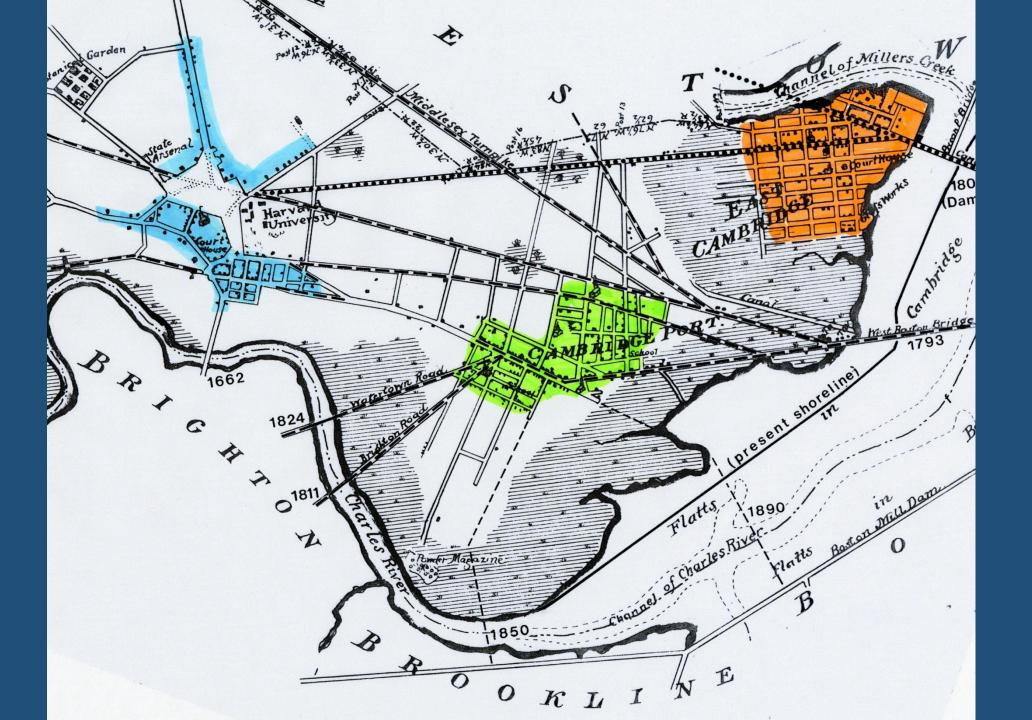
The Village (Harvard Square) seen from the north in 1775




Loyalist Estates in 1775




West Boston (Longfellow) Bridge, 1793



Three villages on the verge of dissolution, 1830




Gardiner Greene Hubbard (1822–1897)



Dr. Estes Howe (1814–1887)

HARVARD BRANCH RAILROAD.

FOR CAMBRIDGE COLLEGES.



ON AND AFTER MONDAY, JAN. 5, 1852,

TRAINS WILL RUN AS FOLLOWS:

LEAVE CAMBRIDGE,	LEAVE BOSTON,
NEAR THE COLLEGES,	AT THE FITCHBURG STATION,
7.30 A. M.	8.00 A. M.
8.30 "	9.30 "
10.15 "	12.45 P. M.
1.40 P. M.	2.15 "
3.30 "	3.50 "
4.25 "	5.30 "
6.30 "	6.50 "
7.10 "	13-11.15 "

* Except on Saturdays, when it will leave at 10 P. M.

NEW ARRANGEMENT

Season Tickets, \$6 per quarter. Package Tickets, ten for a dollar, will convey passengers from and to Cambridge to Dover Street, or to the New South Boston Bridge, by the Dover street Omnibus and the South Boston Omnibus, which leave the Fitchburg Station on the arrival of each train.


Tickets to and from Cambridge to Fitchburg Station at fifty cents for a package of seven. Single Tickets ten cents, for cars only. For sale at the Railroad Stations, and by Charles Stimpson, 106 Washington street, Boston.

Passengers taken to and from the Station in Cambridge to any distance now run by the Cambridge Omnibuses in the First Ward, for three cents. Order slate, at Wood & Hall's and at the Station.


The office in Boston is in the Lowell Ticket Office, Scolley's Buildings, Court street. Passengers called for at this Office.

PRINTED AT THE CAMBRIDGE CHRONICLE

Harvard Branch Railroad, 1849-54




Cambridge Gas Co., established 1852; gasholder at the foot of Ash Street









Cambridge Water Works, established 1852 Standpipe on Reservoir Hill












Cambridge Railroad, established 1854 Boston terminal, Bowdoin Square



Harvard Square looking east, from Dunster Street to Holyoke Street, ca. 1875



William E. Russell (1857–1896)



Alice Longfellow (1850-1928)



Cambridge Almshouse, 1850-1929 municipal accommodations for the poor and aged




185 Hancock Street (1861); Cambridge Homes for Aged People, 1891-1899








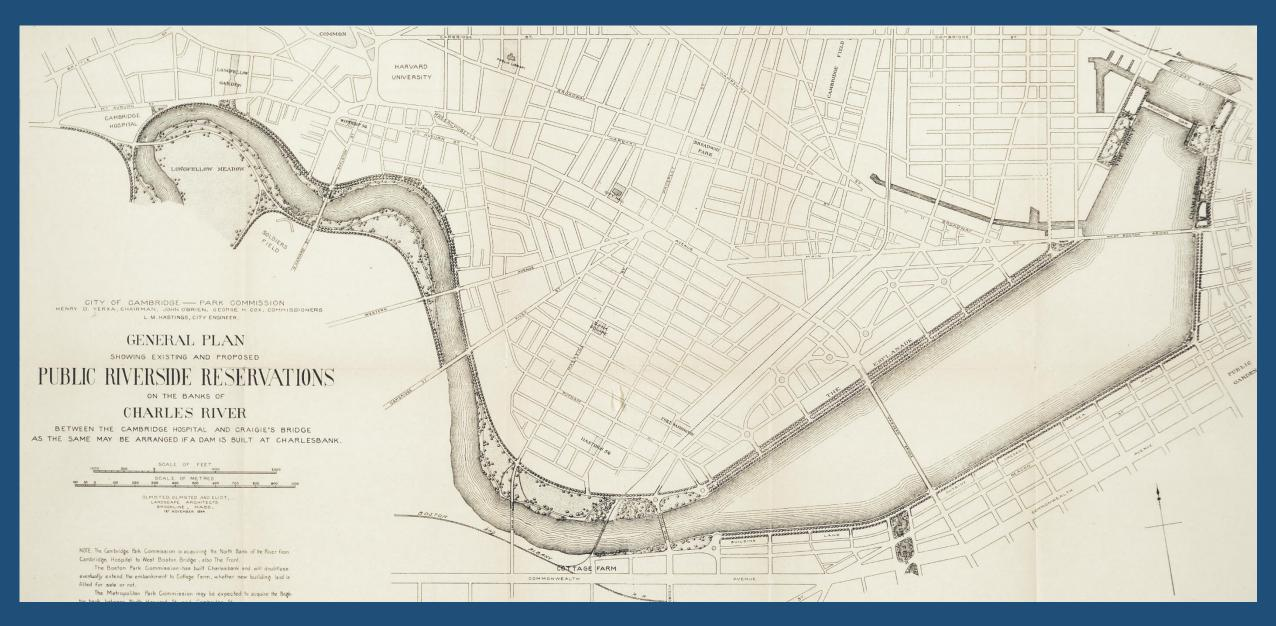
Mt. Auburn Street from Simond's Hill, 1875





Privies at the foot of Murray Street near Harvard Square, ca. 1890

Charles Eliot (1859-97) Landscape architect



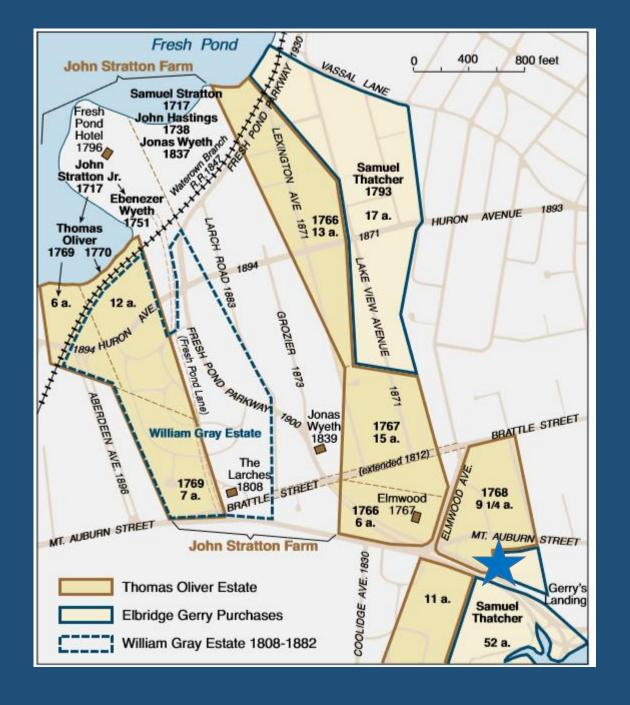
Charles Eliot's plan for public reservations on both banks the Charles River, prepared for the Cambridge Park Commission in 1894



Elmwood, 1760



Tory Row, 1775



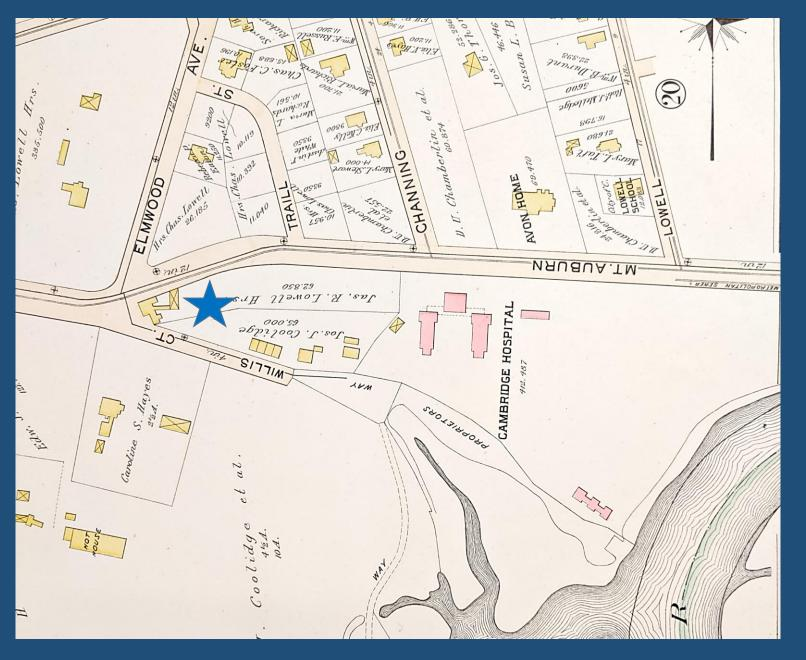
Formation and disposition of the Thomas Oliver-Elbridge Gerry estate, 1766–93



Gerry's Landing and the Coolidge farm, ca. 1882–85



Cambridge (now Mount Auburn) Hospital, 330 Mt. Auburn Street (1884–86. Photo ca. 1896.







The Avon Home, 309 Mt. Auburn Street (1891; demolished 1919).



Stillman Infirmary, 270 Mt. Auburn Street (1900, demolished 1962)








The Cambridge Homes, 1900

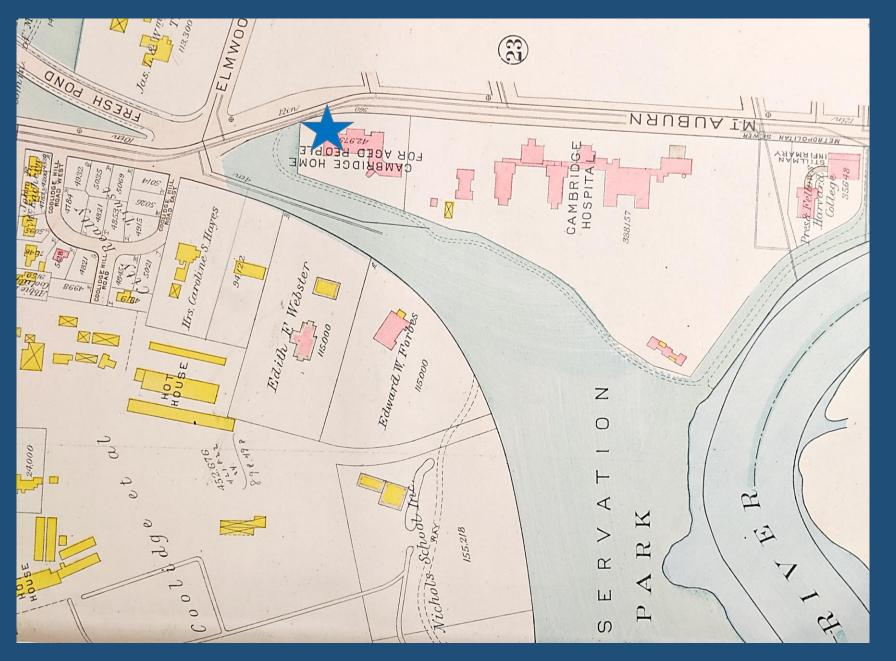


HOMES FOR AGED PEOPLE, CAMBRIDGE, MASS.

STICKNEY & AUSTIN AND WILLIAM E. CHAMBERLIN, ASSOCIATED ARCHITECTS.



The Cambridge Homes, as expanded in 1912.





Future path of Gerry's Landing Road, ca. 1900




Future path of Gerry's Landing Road, ca. 1900
The Cambridge Homes (left) and Mount Auburn Hospital



Stillman Infirmary, Mount Auburn Hospital, and The Cambridge Homes, ca. 1950



Gerry's Landing Road at Mt. Auburn Street, ca. 1955 as seen from the Cambridge Homes





Gerry's Landing Road Widening, 1958



Future path of Gerry's Landing Road, ca. 1900
The Cambridge Homes (left) and Mount Auburn Hospital



Gerry's Landing Road, 2019

