

#### CITY OF CAMBRIDGE **MASSACHUSETTS BOARD OF ZONING APPEAL** 831 MASSACHUSETTS AVENUE CAMBRIDGE, MA 02139 617 349-6100

#### **BZA APPLICATION FORM**

Plan No: BZA-016948-2018

**GENERAL INFORMATION** 

	020	ions the Boa	rd of Zoning Appeal for the		
Special Pe	ermit: V		Variance :	Appeal:	
PETITIONE	New Cin	gular Wire	eless PCS LLC "AT&T 1	Mobility" - C/O Ryan Lynch, Smartlink LL	
PETITIONE	ER'S ADDRESS :	85 Ran	geway Road, Building	3, Suite 102 North Billerica, MA 01862	
LOCATION	OF PROPERTY:	678 Mas	sachusetts Ave Cambi	ridge, MA	
TYPE OF O	OCCUPANCY:	Retail-Of	fice Zo	DNING DISTRICT: Business B Zone /CSQ	
REASON F	FOR PETITION :				
	Othe	r: Wireles	ss Communications Fa	cility upgrade	
DESCRIPT	ION OF PETITIONE	R'S PROPOS	SAL:		
on the rooftop of the building. AT&T proposes to replace (3) existing panel antennas with (3) new antennas, and install additional remote radio units, all within stealth enclosures and/or out of public view.  SECTIONS OF ZONING ORDINANCE CITED:					
Article			4.32.G.1 (Telecommu	nications Facility).	
Article		<del></del> ā	4.40 (Footnote 49) (Telecommunications Facility).		
Article		-8	10.40 (Special Permit).		
	6409	_	10.10 (epoold) rolling.		
			Original Signature(s) :	By (Petitioner(s) / Owner)  Ryan Lynch Smartink, LLC/At at (Print Name)	
			Address :	85 Parguay Rd, Bldg. 3, Se 103 N. Billerica NA 01862	
	. 92		Tel. No. :	(781) 392-4040	
	7/24	/10	E-Mail Addre	ss: Pyan Lynn @ smartintile. com	

#### BZA APPLICATION FORM - OWNERSHIP INFORMATION

To be completed by OWNER, signed before a notary and returned to The Secretary of the Board of Zoning Appeals.

I/We 678 Mass Ave. LLC
(OWNER)
Address: 825 Beacon Street, Suite 1, Newton Centre, Massachusetts 02159
State that I/We own the property located at 678 Massachusetts, Ave., Cmabridge, MA 02139
which is the subject of this zoning application.
The record title of this property is in the name of 678 Mass. Ave. LLC
*Pursuant to a deed of duly recorded in the date $\underline{11/23/1998}$ , Middlesex South
County Registry of Deeds at Book 155 , Page 457 ; or
Middlesex Registry District of Land Court, Certificate No
Book Page
SIGNATURE BY LAND OWNER OR AGENT*
*Written evidence of Agent's standing to represent petitioner may be requested.
Commonwealth of Massachusetts, County of Middle SEX
The above-name Robert Walsh personally appeared before me,
this the of June, 20 8, and made oath that the above statement is true.
My commission expires $5/18/23$ (Notary Seal).
My commission expires $\frac{5/18/23}{}$ (Notary Seal).

 If ownership is not shown in recorded deed, e.g. if by court order, recent deed, or inheritance, please include documentation.

#### **BZA APPLICATION FORM**

#### **SUPPORTING STATEMENT FOR A SPECIAL PERMIT**

Please describe in complete detail how you meet each of the following criteria referring to the property and proposed changes or uses which are requested in your application. Attach sheets with additional information for special permits which have additional criteria, e.g.; fast food permits, comprehensive permits, etc., which must be met.

Granting the Special Permit requested for 678 Massachusetts Ave Cambridge, MA (location) would not be a detriment to the public interest because:

	(location) would not be a detriment to the public interest because:
A)	Requirements of the Ordinance can or will be met for the following reasons:
B)	Traffic generated or patterns of access or egress would not cause congestion hazard, or substantial change in established neighborhood character for the following reasons:
<b>C</b> )	The continued operation of or the development of adjacent uses as permitted in the Zoning Ordinance would not be adversely affected by the nature of the proposed use for the following reasons:
D)	Nuisance or hazard would not be created to the detriment of the health, safety and/or welfare of the occupant of the proposed use or the citizens of the City for the following reasons:
E)	For other reasons, the proposed use would not impair the integrity of the district or adjoining district or otherwise derogate from the intent or purpose of this ordinance for the following reasons:

• Page 2 July \_\_\_\_, 2017

July 9, 2018

Donna P. Lopez, City Clerk
City of Cambridge
City Hall
795 Massachusetts Avenue
Cambridge, MA 02139

Constantine Alexander, Chair
Board of Zoning Appeal
City Hall
795 Massachusetts Avenue
Cambridge, MA 02139

Applicant:

New Cingular Wireless PCS, LLC ("AT&T")

Property Address:

678 Massachusetts Avenue

Assessor's Map 105, Lot 74 (the "Property")

Re:

Application for:

(i) Eligible Facilities Request pursuant to Section 6409 of the Middle Class Tax Relief and Job Creation Act of 2012, 47 U.S.C. § 1455; or,

in the alternative,

(ii) Special Permit under Cambridge Zoning Ordinance Section

4.32(g)(1) and M.G.L. c. 40A, Section 9; and

(iii) Any other zoning relief required.

(All relief if and to the extent necessary, all rights reserved)

Dear Ms. Lopez, Mr. Alexander and Members of the Board of Zoning Appeal:

Pursuant to Section 6409 of the Middle Class Tax Relief and Job Creation Act of 2012 (a/k/a the "Spectrum Act" or "Section 6409"), 47 U.S.C. § 1455, as further implemented by the Federal Communications Commission's Report and Order In re Acceleration of Broadband Deployment by Improving Wireless Facilities Siting Policies, FCC Docket No. 13-238, Report and Order No. 14-153 (October 17, 2014) (the "FCC Order"), New Cingular Wireless PCS, LLC ("AT&T") hereby submits this Eligible Facilities Request ("Request"); and, in the alternative, applies for a special permit from the City of Cambridge Board of Zoning Appeal (the "Board") under Section 432(g)(1) of the Cambridge Zoning Ordinance (the "Ordinance") to modify its existing "Telephone Exchange including Transmission Facilities to serve a Mobile Communication System" (the "Facility") on and within the existing building located at 678 Massachusetts Avenue. (the "Special Permit Application").<sup>2</sup>

Under Section 6409, AT&T's proposed modification of its existing transmission equipment on and within the existing building, previously approved by the Board for use as a wireless communication base station, does "not substantially change the physical dimensions" of the existing

<sup>&</sup>lt;sup>2</sup> AT&T submits this Request, Special Permit application and supporting materials subject to a full and complete reservation of AT&T's rights under the Spectrum Act and the FCC Order including without limitation its rights with respect to (i) any submittal requirements or approval criteria that are inconsistent with the prohibitions established by the FCC Order, (ii) any delay beyond the deadlines established in the FCC Order, (iii) the imposition of conditions on any approval that are inconsistent with the FCC Order, and (iv) referral or requirement to a discretionary review process such as a special permit.

building. Therefore, AT&T's Request must be approved administratively, including the issuance of a building permit, to enable AT&T to make the proposed modifications to its transmission equipment.

In the alternative, as demonstrated in this application letter, the AT&T's proposed modifications to its existing Facility on the Property located in the PUD-2 & Residence C-3A zoning district satisfy the requirements for the grant of a special permit pursuant to Section 10.43 of the Ordinance.

#### I. APPLICATION PACKAGE

Enclosed with this application is a check payable to the City of Cambridge in the amount of \$500.00. In addition to the signed original of this letter are copies of the letter and the following materials:

- 1. The following completed and signed application forms:
  - a. BZA Application Form General Information;
  - b. BZA Application Form Ownership Information;
  - c. BZA Application Form Dimensional Requirements;
  - d. BZA Application Form Supporting Statement for a Special Permit; and
  - e. BZA Application Form Check List;
- 2. AT&T's relevant FCC License information;
- 3. The following drawings by Infinigy:

SHEET	TITLE	REV DATE
Tl	Title Page	2/5/18
Cl	General Notes	2/5/18
C2	Overall Site Plan	2/5/18
C2A	Enlarged Site Plan	2/5/18
C3	Elevation View	2/5/18
C4	Antenna Orientation Plan	2/5/18
C5	Equipment Details	2/5/18
C6	Plumbing Diagram	2/5/18
C7	Grounding Details	2/5/18
S1	Enclosure Modification Drawings – Title Page	12/15/17
S2	General Notes	12/15/17
S3	Enclosure Design	12/15/17
	1	

4. Manufacturer's specification sheets for AT&T's proposed antennas and other featured equipment;

• Page 4 July \_\_\_\_, 2017

5. Photographs of the existing building and photo simulations of the proposed modifications Facility by Infinigy dated 4/16/2018

- 6. Radio Frequency Coverage Report, demonstrating the public need for the proposed modifications to the Facility, radio frequency coverage maps showing (a) existing or predicted coverage from neighboring facilities; and (b) coverage with the proposed Facility;
- 7. Structural Analysis by Infinigy dated 1/30/2018
- 8. Maximum Permissible Exposure Study, Theoretical Report, by Site Safe, dated 3/23/2018
- 9. Deed to subject property;
- 10. Attorney General's letters to the Towns of Mount Washington, Lynnfield and Montague

#### II. PROPOSED FACILITY DESIGN

The proposed modifications consist of the replacement of one (1) antenna per sector. The replacement antennae will be mounted on an existing penthouse. Nine (9) remote radio-head units (RRUs) will be mounted next to the existing antennae along with the existing radio units, and out of public view.

The Facility's design is shown in detail in the Drawings attached as Exhibit 3 to this application letter and featured equipment is described in the manufacturers' specification sheets attached as Exhibit 4. The photographs and photo simulations (Exhibit 5) show the existing Facility from various locations in the neighborhood around the Property and as simulated with proposed modifications. A structural analysis for the Facility demonstrates that the building is capable of supporting AT&T's proposed equipment at or near the locations shown on the Drawings (see Exhibit 7).

The Facility will continue to bring advanced wireless voice, text and data communications services to the surrounding areas. It will allow residents, professionals, government, businesses and students to communicate locally, nationally and internationally from virtually any location within the coverage area. In the event of an emergency, the improved Facility will allow immediate contact with fire, rescue and other emergency personnel. The improved Facility will thus enhance public health, safety and welfare both in ordinary daily living and in the event of fire, accident, medical emergency, natural disaster or other dangers.

• Page 5 July \_\_\_\_, 2017

#### III. BACKGROUND

AT&T is licensed by the Federal Communications Commission to construct and operate a wireless telecommunications network in various markets throughout the country, including the Commonwealth of Massachusetts and the City of Cambridge. A copy of the AT&T's FCC license that covers the area of the proposed Facility is included with this application (see Exhibit 2). AT&T is in the process of designing and constructing additional wireless facilities to its existing telecommunications system to serve Massachusetts. One of the key design objectives of its systems is to provide adequate and reliable coverage. Such a system requires a grid of radio transmitting and receiving links located approximately .5 to 2 miles apart, depending on the location of existing and proposed installations in the surrounding area, the extent of use of AT&T's wireless services within the network, and the existing topography and obstructions. The radio transmitting and receiving facilities operate on a line-of-sight basis, requiring a clear path from the facility to the user on the ground. In urban settings, this dynamic requires the antennas to be located on buildings at heights and in locations where the signal is not obstructed or degraded by other buildings or by topographical features such as hills.

#### IV. RF COVERAGE DETERMINATION

AT&T has performed a study of radio frequency coverage for the City of Cambridge and from the Property, the results of which are described in the Radio Frequency Report submitted with this application (see Exhibit 6). Without the proposed modifications to its existing Facility, AT&T has a substantial coverage gap in this area of Cambridge. AT&T has determined that the proposed modifications to the existing Facility located on the building at the Property will provide needed coverage to the targeted sections of the City and the immediately surrounding area if AT&T's antennas are located on the building's roof at the height and in the configuration requested. The importance of a facility at this location is underscored by AT&T's interest in enhancing its ability to provide its most up-to-date wireless technology, known as long-term evolution technology ("LTE"), in this area to satisfy its customers' ever-increasing needs for high-speed data services. Radio frequency coverage maps included in the report are provided to pictorially and vividly show the differences in existing and proposed wireless coverage at the various bands authorized for AT&T's service. The maps show dramatic improvements to wireless coverage at all three (3) bands with the inclusion of the proposed Facility, namely, at 700, 1900, and 2100 MHz.

#### V. THE FEDERAL SPECTRUM ACT AND THE FCC ORDER

As set forth below, the proposed modifications constitute an Eligible Facilities Request pursuant to the federal Spectrum Act,<sup>3</sup> as further implemented by the FCC Order.<sup>4</sup>

47 U.S.C. § 1455(a)(2).

<sup>&</sup>lt;sup>3</sup> Pursuant to Section 6409(a)(2) an "eligible facilities request" means any request for modification of an existing wireless tower or base station that involves—

<sup>(</sup>A) collocation of new transmission equipment;

<sup>(</sup>B) removal of transmission equipment; or

<sup>(</sup>C) replacement of transmission equipment.

• Page 6 July , 2017

Under the Spectrum Act, as further clarified by the FCC Order, the streamlined process for this Eligible Facilities Request is limited to non-discretionary review. Specifically, the FCC Order "adopt[s] an objective standard for determining when a proposed modification will 'substantially change the physical dimensions' of an existing tower or base station." FCC Order, \$87. As stated in the FCC Order, Section 6409 "states without equivocation that the reviewing authority 'may not deny, and shall approve' any qualifying application. This directive leaves no room for a lengthy and discretionary approach to reviewing an application that meets the statutory criteria." FCC Order, \$\frac{116}{16}\$.

In issuing the FCC Order and eliminating discretionary review for eligible facilities requests, the FCC's goal was to "adopt a test that is defined by specific, objective factors rather than the contextual and entirely subjective standard advocated by the IAC and municipalities." The FCC intentionally sought to reduce "flexibility" and "open ended context-specific approach" engendered by the discretionary review process:

While we acknowledge that the IAC approach would provide municipalities with maximum flexibility to consider potential effects, we are concerned that it would invite lengthy review processes that conflict with Congress's intent. Indeed, some municipal commenters anticipate their review of covered requests under a subjective, case-by-case approach could take even longer than their review of collocations absent Section 6409(a). We also anticipate that disputes arising from a subjective approach would tend to require longer and more costly litigation to resolve given the more fact-intensive nature of the IAC's open-ended and context-specific approach. We find that an objective definition, by contrast, will provide an appropriate balance between municipal flexibility and the rapid deployment of covered facilities. We find further support for this approach in State statutes that have implemented Section 6409(a), all of which establish objective standards.

FCC Order, ¶ 88.

As a result, the FCC Order implementing Section 6409 establishes clear and objective criteria for determining eligibility, limits the types of information that a municipality may require when processing an application for an eligible facilities request, and imposes a "deemed granted" remedy for failure to timely process and eligible facilities request.<sup>5</sup> The FCC Order also establishes significant limits on the information that can be required to be provided with an eligible facilities request and limits it to only that information "reasonably related to determining whether the request meets the requirements of this section. A State or local government may not require an applicant to submit any other documentation". 47 CFR 1.40001(c)(1).

<sup>&</sup>lt;sup>4</sup> The Order was effective on February 9, 2015, except for § 1.40001, which became effective on April 8, 2015, except for §§ 1.40001(c)(3)(i), 1.40001(c)(3)(iii), 1.140001(c)(4), and 17.4(c)(1)(vii), which became effective on May 18, 2015, after approval by the Office of Management and Budget. The FCC Order makes clear that under the Spectrum Act discretionary review is not required or permitted for an Eligible Facilities Request.

<sup>&</sup>lt;sup>5</sup> See 47 CFR §§1.40001(c)(1) - (c)(4).

• Page 7 July , 2017

Both before and after the FCC Order was issued, the Massachusetts Attorney General's Office provided clear guidance that an eligible request cannot be subjected to a discretionary special permit process. See Attorney General's letters to (i) Town of Mount Washington, dated June 12, 2014, p. 3 (ii) Town of Lynnfield, dated February 10, 2015, p. 3 (the "AG Lynnfield Letter") and (iii) Town of Montague, dated February 23, 2015, p. 2 (all attached hereto). As set forth in each letter [t]he Act's requirement that a local government 'may not deny, and shall approve, any eligible facilities request' means that a request for modification to an existing facility that does not substantially change the physical dimensions of the tower or base station must be approved. Such qualifying requests also cannot be subject to a discretionary special permit.")(Emphasis added). In providing these opinions, the Attorney General's Office specifically opined that provisions in zoning ordinances that specifically required a special permit for modifications to existing facilities could not be applied to eligible facilities requests. While approving the Town of Lynnfield's Zoning Bylaw, the Attorney General stated that "Section 8.7.5.1 requires that PWSF may only be erected upon the grant of a special permit. The Town cannot apply this requirement to eligible facilities requests for modification to existing facilities that qualify for required approval under Section 6409 of the Act." AG Lynnfield Letter, p. 3.

Therefore, as set forth in the FCC Order and Attorney General's opinion letters, the City cannot impose a requirement that AT&T obtain a special permit, or an amendment to an existing special permit utilizing the same discretionary review process, in connection with its eligible facilities request. To the extent that the City of Cambridge's Zoning Ordinance and any prior decisions by the Board include provisions seeking to further regulate the modification of wireless communication facilities, federal law overrules those requirements. See Sprint Spectrum L.P. v. Town of Swansea, 574 F.Supp.2d 227, 236 (2008) (Board is obligated to consider whether its actions would violate federal law even if a different outcome would be permitted under state law). The standard of review for an application to modify an existing wireless communication facility on an existing tower or base station is governed by the Spectrum Act and the FCC Order which require eligible facilities requests to be permitted "by right."

In addition, the FCC Order establishes a 60-day period for approval from the time of AT&T's submission. 47 CFR §1.40001(c)(2). Within the context of the Spectrum Act and FCC Order, approval means all necessary approvals to permit the proposed modifications, including the issuance of a building permit, if required. The FCC found that this 60-day period is appropriate due to "the more restricted scope of review applicable to applications under section 6409(a)." FCC Order, ¶ 108. If the Request is not acted upon within the 60-day period, it is deemed granted. 47 CFR §1.40001(c)(4).

As set forth below, the proposed modifications constitute an eligible facilities request. Therefore, AT&T respectfully requests the Board to find that Section 4.32(g)(1) of the Ordinance does not apply to its Request.

• Page 8 July \_\_\_\_, 2017

## VI. THE PROPOSED MODIFICATIONS ARE AN ELIGIBLE FACILITIES REQUEST

Under Section 6409 and the FCC Order, a "base station" means "[a] structure or equipment at a fixed location that enables Commission-licensed or authorized wireless communications between user equipment and a communications network." 47 C.F.R §1.40001(b)(1). A Base Station includes "any structure other than a tower" that supports or houses "authorized wireless communications between user equipment and a communications network." 47 C.F.R §1.40001(b)(1). Therefore, the existing building that is currently used for FCC-licensed transmissions for personal wireless services is a "base station" for purposes of Section 6409.

AT&T proposes to modify its existing Facility as described above and depicted on the Plans submitted herewith.

The proposed modifications will not require the installation of any part of the facility on the ground outside of the building.

As a result, AT&T's proposed modifications involving the removal and replacement of the existing transmission equipment constitute an "eligible facilities request" under Section 6409. The proposed eligible facilities request is not a "substantial modification" under Section 6409 and the FCC Order because it does not:

- (i) Result in an increase in "the height of the structure by more than 10% or more than ten feet, whichever is greater" because the proposed replacement antennas will either be mounted and located below the screen wall or utilize the existing equipment mounting frame that therefore will not exceed 10 feet above the existing building;
- (ii) Protrude from the edge of the building by more than six feet because AT&T's proposed antennas will not protrude more than six feet from building façade;
- (iii) Involve the installation of more than the standard number of new equipment cabinets for the technology involved, but not to exceed four cabinets, because no new radio communications equipment cabinets will be installed;
- (iv) Require any excavation or deployment outside the current site of the tower or base station because all antennas, equipment cabinets and related equipment will be installed entirely on and within the existing building; or
- (v) Otherwise defeat the existing concealment elements of the tower or base station because the proposed replacement antennas will be located behind the existing screen wall or utilize the existing mounting frame and will continue to integrate the Facility into the existing architecture of the building. Therefore, AT&T's proposed Facility will remain aesthetically consistent with the exterior finish of the building as well as maintain the concealment elements of the original design.

See FCC Order, §1.40001(b)(7)(i)-(v).

• Page 9 July , 2017

#### VII. COMPLIANCE WITH THE CAMBRIDGE ZONING ORDINANCE

In the alternative, AT&T respectfully requests the Board to grant a special permit for the proposed modifications to the existing Facility.<sup>6</sup>

A. AT&T complies with the Wireless Communications provisions set forth in Section 4.32(g)(1), and Section 4.40, Footnote 49 of the Ordinance.

AT&T's proposed modifications comply with Section 4.32(g)(1), and Section 4.40, Footnote 49 of the Ordinance as follows:<sup>7</sup>

Section 4.32(g)(1): Section 4.32(g)(1) of the Ordinance allows for the use of a "[t]elephone exchange (including switching, relay, and transmission facilities serving mobile communications systems) and any towers or antennas accessory thereto." Under the Table of Use Regulations beginning at Section 4.30, AT&T's proposed use of the Facility as a transmission facility serving a mobile communications system is permitted by special permit in the PUD-2 & Residence C-3A zoning district (see the table at Section 4.32(g)(1)).

Section 4.40, Footnote 49: Section 4.32(g)(1) includes a reference to Section 4.40, Footnote 49 which sets out the standards for granting the special permit. AT&T's proposed Facility complies with Footnote 49's standards as noted below:

1. The Board of Zoning Appeal shall consider "[t]he scope of or limitations imposed by any license secured from any state or federal agency having jurisdiction over such matters."

<u>AT&T's Response</u>: AT&T's FCC license is included with this application and the license information included shows that AT&T is authorized to provide wireless service in the area served by the Facility (see Exhibit 2).

2. The Board of Zoning Appeal shall consider "[t]he extent to which the visual impact of the various elements of the proposed facility is minimized: (1) through the use of existing mechanical elements on the building's roof or other features of the building as support and background, (2) through the use in materials that in texture and color blend with the materials to which the facilities are attached, or (3) other effective means to reduce the visual impact of the facility on the site."

<sup>&</sup>lt;sup>6</sup> AT&T's request is made, if and to the extent necessary, with all rights reserved. As discussed above, the FCC Order establishes a 60-day period for receipt of all necessary approvals from the time of AT&T's submission, including a building permit, if required. 47 CFR §1.40001(c)(2). If the Request is not acted upon within the 60-day period, it is deemed granted. 47 CFR §1.40001(c)(4). Therefore, AT&T expressly reserves its rights under 47 CFR §1.40001(c)(2) and (4).

<sup>&</sup>lt;sup>7</sup> To the extent that Section 4.32(g)(1), and Section 4.40, Footnote 49 of the Ordinance purport to require the submission of information that is beyond the scope permitted by the FCC Order or Spectrum Act, AT&T expressly reserves, and does not waive, its right to assert that such information is not required under the Spectrum Act and the submission of such information shall not constitute a waiver of AT&T's rights pursuant thereto.

• Page 10 July , 2017

AT&T's Response: The design of the overall Facility, including the choice and placement of replacement antennas and associated equipment, behind the existing screen wall or utilizing the existing mounting frame, minimizes the visual impact of the existing Facility. This is because the any visible antennas and equipment are and will continue to be minimally visible and consistent with the elements of the existing Facility. The minimal visual impact of the Facility is shown in the photographs of the existing Facility and the photo simulations that superimpose the proposed modifications to the existing Facility (see, Exhibit 5).

3. The Board of Zoning Appeal shall consider "[w]here it is proposed to erect such a facility in any residential zoning district, the extent to which there is a demonstrated public need for the facility at the proposed locations, the existence of alternative, functionally suitable sites in nonresidential locations, the character of the prevailing uses in the area, and the prevalence of other existing mechanical systems and equipment carried on or above the roof of nearby structures. The Board of Zoning Appeal shall grant a special permit to erect such a facility in a residential zoning district only upon finding that nonresidential uses predominate in the vicinity of the proposed facility's location and that the telecommunications facility is not inconsistent with the character that does prevail in the surrounding neighborhood.

In granting a special permit the Board of Zoning Appeal shall set forth in its decision under which circumstances or procedures, if any, the permittee shall be allowed to replace and upgrade its equipment without the necessity of seeking a new special permit."

AT&T's Response: As demonstrated by the Radio Frequency Report and the associated coverage maps, AT&T has demonstrated an immediate and compelling need for the proposed modifications to its existing Facility located at the Property in order to provide substantially improved indoor coverage to residents, businesses, students and faculty, and the general public in that area. AT&T also seeks to substantially improve its ability to satisfy the ever-increasing need of its customers for data accessibility, navigation and use. This is especially critical in and around the area of Sherman Street, which also serves as home for numerous businesses. AT&T proposes to satisfy its RF coverage needs in the area by adding to the existing Facility the antennas and equipment necessary to provide the latest LTE wireless communications service technology. By modifying its existing Facility, AT&T obviates the need to construct an entirely new facility within this area of Cambridge in order to meet the wireless network coverage needs of the residents, businesses, and general public in the area.

As provided in Footnote 49, AT&T requests that once permission is received from the City to site the Facility at the Property, the Board permit AT&T to replace and upgrade the equipment at this Facility in the future without further zoning proceedings or a new special permit, provided that such equipment shall meet the eligible facilities request criteria set forth in 47 CFR § 1.40001.

B. AT&T complies with the Special Permit Criteria set forth in Section 10.43 of the Ordinance.

• Page 11 July \_\_\_\_, 2017

Section 10.43 of the Ordinance specifies the following criteria for issuance of a special permit: "Special permits will normally be granted where specific provisions of this Ordinance are met, except when particulars of the location or use, not generally true of the district or of the uses permitted in it, would cause granting of such permit to be to the detriment of the public interest because:

(a) The requirements of this Ordinance cannot or will not be met, or

AT&T's Response: As provided above, AT&T's proposed modifications comply with the requirements set forth in Section 4.32(g), Footnote 49 of the Ordinance, the Spectrum Act and the eligible facilities request criteria set forth in 47 CFR § 1.40001. Granting the special permit would not be a detriment to the public interest and is consistent with the Board's obligations pursuant to the Spectrum Act and FCC Order.

(b) Traffic generated or patterns of access or egress would cause congestion, hazard, or substantial change in established neighborhood character for the following reasons, or

AT&T's Response: The proposed modifications to AT&T's existing Facility will not result in any change to the existing traffic on or near the Property. The Facility will continue to be unmanned and only require infrequent visits by a technician (typically two times per month for routine diagnostics and/or maintenance, except in cases of emergency), there will be no material increase in traffic or disruption to patterns of access or egress that will cause congestion, hazards or a substantial change in the established neighborhood character. AT&T's maintenance personnel will make use of the existing access roads and parking at the building. Granting the special permit would not be a detriment to the public interest and is consistent with the Board's obligations pursuant to the Spectrum Act and FCC Order.

(c) The continued operation of or the development of adjacent uses as permitted in the Zoning Ordinance would be adversely affected by the nature of the proposed use, or

AT&T's Response: As described above and illustrated on the attached photographs and photo simulations (see Exhibit 5) the proposed modifications to the existing Facility will result in a de minimis change in the appearance of the building and no change to the visual appearance or impact of the existing Facility. As a result, the Facility as a whole either will reemain hidden from view or continue to visually blend with existing characteristics of the building and the surrounding neighborhood. Because the proposed installation will not generate any traffic, smoke, dust, heat or glare, discharge noxious substances, nor pollute waterways or groundwater, it will not adversely affect residential uses on neighboring streets. Conversely, the surrounding properties and general public will benefit from the potential to enjoy improved wireless communications services. Granting the special permit would not be a detriment to the public interest and is consistent with the Board's obligations pursuant to the Spectrum Act and FCC Order.

• Page 12 July \_\_\_\_, 2017

(d) Nuisance or hazard would be created to the detriment of the health, safety and/or welfare of the occupant of the proposed use or the citizens of the City, or

AT&T's Response: Because the proposed modifications to the existing Facility will not cause the Facility to generate any traffic, smoke, dust, heat or glare, discharge noxious substances, nor pollute waterways or groundwater, no nuisance or hazard will be created to the detriment of the health, safety, or welfare of the occupants of the building or the residents of the City of Cambridge. To the contrary, the proposed Facility will benefit the City and promote the safety and welfare of its residents, businesses and drivers by providing reliable state-of-the-art digital wireless voice and data services that will improve the reliability of emergency communications with the police and fire departments by eliminating dropped or blocked calls due to inadequate signal strength or insufficient network capacity to handle call volume, particularly important during emergency situations. The Facility, as modified, will continue to comply with all federal, state and local safety requirements including the standards established by the FCC and Federal Aviation Administration (FAA). (See Exhibit 8 Maximum Permissible Exposure Study, Theoretical Report). Granting the special permit would not be a detriment to the public interest and is consistent with the Board's obligations pursuant to the Spectrum Act and FCC Order.

(e) For other reasons, the proposed installation would impair the integrity of the district or adjoining district or otherwise derogate from the intent or purpose of this Ordinance, or

AT&T's Response: The purpose of the Ordinance is multifaceted, the relevant aspects of which relating to wireless telecommunications facilities include the lessening of congestion in the streets, conserving health, securing safety from fire, flood, panic and other danger, conserving the value of land and buildings and natural resources, preventing blight and pollution, encouraging the most rational use of land throughout the city, including encouraging appropriate economic development, and protecting residential neighborhoods from incompatible activities.

As noted above, the proposed modifications to the existing Facility directly accord with the purposes of the Ordinance because the modifications will not result in any traffic, smoke, dust, heat or glare, discharge noxious substances, nor pollute waterways or groundwater. As the Facility will improve the ability of residents, businesses, travelers and drivers in the area to access state-of-the-art wireless technology, the City's ability to provide emergency services will be improved, as will the economic development of the City as more people will be able to conduct commerce by virtue of a mobile platform. Because the proposed modifications to the existing Facility will be installed on an existing building that includes the Facility, and the proposed modifications are consistent with the existing concealment elements, the proposed modifications to the existing Facility are in consistent with the building's character and will not affect the value of the building or the natural resources of the City. Because the proposed modifications to the existing Facility are designed to be consistent with the existing concealment elements of the Facility and characteristics of the Property, the visual impact on the underlying and adjacent zoning districts will be de minimis. As a result, the proposed modifications to the existing Facility are consistent with the Ordinance's purpose to allow for less intrusive wireless telecommunications facilities in all districts (other than Open Space) including the applicable overlay districts, and the underlying PUD-2 & Residence C-3A district. Granting the

• Page 13 July \_\_\_\_, 2017

special permit would not be a detriment to the public interest and is consistent with the Board's obligations pursuant to the Spectrum Act and FCC Order.

## (f) The new use or building construction is inconsistent with the Urban Design Objectives set forth in Section 19.30

AT&T's Response: As stated in the Section 19.30, the Citywide Urban Design Objectives ("Objectives") "are intended to provide guidance to property owners and the general public as to the city's policies with regard to the form and character desirable for new development in the city. It is understood that application of these principles can vary with the context of specific building proposals in ways that, nevertheless, fully respect the policies' intent. It is intended that proponents of projects, and city staff, the Planning Board and the general public, where public review or approval is required, should be open to creative variations from the detailed provisions presented in this Section as long as the core values expressed are being served. A project need not meet all the objectives of this Section 19.30 where this Section serves as the basis for issuance of a special permit. Rather the permit granting authority shall find that on balance the objectives of the city are being served. Nor shall a project subject to special permit review be required to conform to the Required Building and Site Plan Requirements set forth in Section 11.50." [emphasis added]. For the reasons stated in AT&T's response to this Section 10.43(f) of the Zoning Ordinance and in its application generally, "on balance, the objectives of the city are being served" by the installation of the proposed modifications at the Property so that granting the special permit would not be a detriment to the public interest and is consistent with the Board's obligations pursuant to the Spectrum Act and FCC Order.

The following are the Objectives' headings as appearing in the Ordinance:

## 19.31: New projects should be responsive to the existing or anticipated pattern of development.

AT&T's Response: The existing Facility is located on and within the existing building, some of the equipment of which is hidden from view behind the screen wall and within the building, or otherwise obstructed from view, and the remaining equipment utilizes the existing antenna mounting frame and blends with the structures and colors of the building to the extent feasible. The proposed modifications to the existing Facility are consistent with the previously approved design and concealment elements of the existing Facility. Therefore, the proposed modifications are responsive to the existing pattern of development in the Property's applicable zoning and overlay districts.

## 19.32: Development should be pedestrian and bicycle-friendly, with a positive relationship to its surroundings.

AT&T's Response: The existing Facility is located on and within the existing building. The Facility is only accessed by authorized AT&T personnel for routine maintenance one to two times per month and is not accessed by the general public. The proposed modifications to the existing Facility will not result in any increase in routine visits nor otherwise result in a change in traffic patterns in the vicinity of the Property that would affect pedestrian flow or cyclists' access to the building or surrounding areas within the Property's applicable zoning districts.

- 19.33 The building and site design should mitigate adverse environmental impacts of a development upon its neighbors. Indicators include[8]
- (1) Mechanical equipment that is carefully designed, well organized or visually screened from its surroundings and is acoustically buffered from neighbors. Consideration is given to the size, complexity and appearance of the equipment, its proximity to residential areas, and its impact on the existing streetscape and skyline. The extent to which screening can bring order, lessen negative visual impacts, and enhance the overall appearance of the equipment should be taken into account. More specifically:
  - (a) Reasonable attempts have been made to avoid exposing rooftop mechanical equipment to public view from city streets. Among the techniques that might be considered is the inclusion of screens or a parapet around the roof of the building to shield low ducts and other equipment on the roof from view.
  - (b) Treatment of the mechanical equipment (including design and massing of screening devices as well as exposed mechanical elements) that relates well to the overall design, massing, scale and character of the building.
  - (c) Placement of mechanical equipment at locations on the site other than on the rooftop (such as in the basement), which reduces the bulk of elements located on the roof; however, at-grade locations external to the building should not be viewed as desirable alternatives.
  - (d) Tall elements, such as chimneys and air exhaust stacks, which are typically carried above screening devices for functioning reasons, are carefully designed as features of the building, thus creating interest on the skyline.
  - (e) All aspects of the mechanical equipment have been designed with attention to their visual impact on adjacent areas, particularly with regard to residential neighborhoods and views and vistas.
- AT&T's Response: As shown in the photo simulations (see Exhibit 5), the existing Facility, as proposed to be modified herein, will continue to be visually consistent with the color and texture of the building, the concealment elements of the design of the Facility, and with other existing wireless communications facilities from competing carriers located on the building. As a result, AT&T's Facility is in keeping with the building's existing features without adversely affecting the building's overall design, massing, scale or character.
  - (2) Trash that is handled to avoid impacts (noise, odor, and visual quality) on neighbors, e.g. the use of trash compactors or containment of all trash storage and handling within a building is encouraged.

<sup>&</sup>lt;sup>8</sup> Inasmuch as Section 19.33 is most relevant to the Facility, it is stated here in full.

• Page 15 July \_\_\_\_, 2017

<u>AT&T's Response</u>: The Facility does not generate trash, therefore this design objective is inapplicable.

- (3) Loading docks that are located and designed to minimize impacts (visual and operational) on neighbors.
- <u>AT&T's Response</u>: The Facility does not utilize any loading dock, therefore this design objective is inapplicable.
  - (4) Stormwater Best Management Practices and other measures to minimize runoff and improve water quality are implemented.
- AT&T's Response: The existing Facility, and the proposed modifications, are located entirely on and within the existing Building on the Property and have no effect on stormwater runoff, therefore this design objective is inapplicable.
  - (5) Landscaped areas and required Green Area Open Space, in addition to serving as visual amenities, are employed to reduce the rate and volume of stormwater runoff compared to pre-development conditions.
- AT&T's Response: The existing Facility and proposed modifications have no effect any landscaped or Green Area Open Space, therefore this design objective is inapplicable.
  - (6) The structure is designed and sited to minimize shadow impacts on neighboring lots, especially shadows that would have a significant impact on the use and enjoyment of adjacent open space and shadows that might impact the operation of a Registered Solar Energy System as defined in Section 22.60 of this Zoning Ordinance.
- <u>AT&T's Response</u>: The existing Facility and proposed modifications are designed so as not to cause shadows on neighboring lots.
  - (7) Changes in grade across the lot are designed in ways that minimize the need for structural retaining walls close to property lines.
- AT&T's Response: The existing Facility and proposed modifications are located entirely on and within the existing building and have no impact on the grade of the Property, therefore this design objective is inapplicable.
  - (8) Building scale and wall treatment, including the provision of windows, are sensitive to existing residential uses on adjacent lots.
- AT&T's Response: The proposed modifications to the existing Facility will not change the building's scale because antennas and equipment will be mounted behind the existing screen wall or on an existing antenna mounting frame already located on the building (see Exhibit 3). The existing Facility and proposed modifications are consistent with characteristics of the existing building design, maintain the existing concealment elements of the Facility and therefore minimize any visual impact from the Facility.

• Page 16 July , 2017

- (9) Outdoor lighting is designed to provide minimum lighting and necessary to ensure adequate safety, night vision, and comfort, while minimizing light pollution.
- AT&T's Response: The existing Facility does not use any outdoor lighting. The proposed modifications to the Facility do not include any additional lighting of the Facility or building. As a result, this design objective is inapplicable.
  - (10) The creation of a Tree Protection Plan that identifies important trees on the site, encourages their protection, or provides for adequate replacement of trees lost to development on the site.
- <u>AT&T's Response</u>: The existing Facility and proposed modifications are located entirely on and within the existing building and have no effect on any trees on the Property, therefore this design objective is inapplicable.
  - 19.34: Projects should not overburden the City infrastructure services, including neighborhood roads, city water supply system, and sewer system.
- <u>AT&T's Response</u>: The existing Facility, including the proposed modifications, is a passive use and will not generate trash, odor, excess noise, or utilize water or wastewater services. As such, it will not burden the City's infrastructure services.
  - 19.35: New construction should reinforce and enhance the complex urban aspects of Cambridge as it has developed historically.
- AT&T's Response: The proposed modification of the existing Facility located on and within the existing building, will obviate the need for AT&T to construct an additional Facility to address its wireless network coverage need in this area of Cambridge. The existing Facility and the proposed modifications blend the equipment with the building texture and color, and are consistent with the concealment elements of the Facility's design. As a result, the Facility will reinforce the existing Cambridge landscape as it currently is manifested at the Property.
  - 19.36: Expansion of the inventory of housing in the city is encouraged.
- <u>AT&T's Response</u>: The Facility and proposed modifications provide wireless services and will not adversely impact the City's housing inventory.
  - 19.37. Enhancement and expansion of open space amenities in the city should be incorporated into new development in the city.
- <u>AT&T's Response</u>: The Facility and proposed modifications are located on and within the existing building. The Facility and proposed modifications will not adversely impact or otherwise reduce open space amenities within the City.

#### VIII. <u>SUMMARY</u>

• Page 17 July \_\_\_\_, 2017

For the foregoing reasons AT&T respectfully requests that the Board determine that pursuant to the Spectrum Act and the FCC Order, the Request constitutes an eligible facilities request and therefore AT&T's Request must be approved administratively, including the issuance of a building permit, without the need for further relief from the Board. In the alternative, without waiving its rights, AT&T requests the Board grant the foregoing zoning relief in the form of a Special Permit and such other relief as the Board deems necessary to allow the modification and operation of AT&T's proposed Facility.

Best Regards,

Ryan Lynch Authorized Agent to New Cingular Wireless PCS, LLC ("AT&T")

cc: Jonathan Elder, Esq.

#### **BZA APPLICATION FORM**

#### **DIMENSIONAL INFORMATION**

APPLICANT:	Ryan Lynch	PR	ESENT USE/OCCUPANCY :	Wireless	-
LOCATION:	678 Massachusetts Ave	Cambridge, MA	ZONE :	Business B Zone	e /CSQ
PHONE:	REQUESTE		USE/OCCUPANCY: No change		
		EXISTING CONDITIONS	REQUESTED CONDITIONS	ORDINANCE REQUIREMENTS	
TOTAL GROSS	FLOOR AREA:	0	0	0	(max.)
LOT AREA:		0	0	0	(min.)
RATIO OF GROSS FLOOR AREA TO LOT AREA:		0	0	0	(max.)
LOT AREA FOR	R EACH DWELLING UNIT:	0	0	0	(min.)
SIZE OF LOT:	WIDTH	0	0	0	(min.)
	DEPTH	0	0	0	
SETBACKS IN	FEET: FRONT	0	0	0	(min.)
	REAR	0	0	0	(min.)
	LEFT SIDE	0	0	0	(min.)
	RIGHT SIDE	0	0	0	(min.)
SIZE OF BLDG	HEIGHT	0	0	0	(max.)
	LENGTH	0	0	0	
	WIDTH	0	0	0	
RATIO OF USA	ABLE OPEN SPACE	0	0	0	(min.)
NO. OF DWELLING UNITS: 0		0	0	0	(max.)
NO. OF PARKING SPACES:		0	0	0	(min./max)
NO. OF LOADING AREAS:		0	0	0	(min.)

Describe where applicable, other occupancies on same lot, the size of adjacent buildings on same lot, and type of construction proposed, e.g.; wood frame, concrete, brick, steel, etc.

0

0

(min.)

DISTANCE TO NEAREST BLDG.

ON SAME LOT:

<sup>1.</sup> SEE CAMBRIDGE ZONING ORDINANCE ARTICLE 5.000, SECTION 5.30 (DISTRICT OF DIMENSIONAL REGULATIONS).

<sup>2.</sup> TOTAL GROSS FLOOR AREA (INCLUDING BASEMENT 7'-0" IN HEIGHT AND ATTIC AREAS GREATER THAN 5') DIVIDED BY LOT AREA.

<sup>3.</sup> OPEN SPACE SHALL NOT INCLUDE PARKING AREAS, WALKWAYS OR DRIVEWAYS AND SHALL HAVE A MINIMUM DIMENSION OF 15'.



# CITY OF CAMBRIDG MASSACHUSETTS BOARD OF ZONING APPEAL 831 MASSACHUSETTS AVENUE CAMBRIDGE, MA 02139 617 349-6100

2018 JUL 25 AM 11: 41

OFFICE OF THE CITY CLERK CAMBRIDGE, MASSACHUSETTS

#### **BZA APPLICATION FORM**

GENERAL INFORMATION

Plan No: BZA-016948-2018

			OLIVEITAL IIII OI	MINTION
		=		
The under Special Pe		etitions the Boa	ard of Zoning Appeal for the Variance :	e following: Appeal :
	· ·	_		
PETITION	ER: New Ci	ingular Wire	eless PCS LLC "AT&T	Mobility" - C/O Ryan Lynch, Smartlink LL
PETITION	ER'S ADDRESS :	85 Ran	geway Road, Buildin	g 3, Suite 102 North Billerica, MA 01862
LOCATION	OF PROPERTY	: 678 Mas	ssachusetts Ave Camb	oridge, MA
TYPE OF	OCCUPANCY:	Retail-Of	fice	CONING DISTRICT: Business B Zone /CSQ
REASON F	OR PETITION :			
	Oth	ner: Wirele	ss Communications Fa	acility upgrade
DESCRIPT	ION OF PETITIO	NEB'S PROPOS	SAL ·	
				and for amount
				pgrade for AT&T's existing equipment eplace (3) existing panel antennas
				te radio units, all within stealth
	es and/or ou	The second second		
SECTIONS	OF ZONING OR	DINANCE CITE	D:	
Article	4.000	Section	4.32.G.1 (Telecomm	unications Facility).
Article	4.000	Section	4.40 (Footnote 49)	(Telecommunications Facility).
Article	10.000	Section	10.40 (Special Perm	nit).
	6409		N	
			Original Signature(s) :	Plan ynch Smarlink UC/ At 9 T (Print Name)
			Address :	N. Billera, MA 01862
	/cm		Tel. No. :	(781) 392-4040
	7/21	18	E-Mail Addr	ess: Pyan byruh @ Smars / mk //c. om

Date: 7/24/18



# City of Cambridge

MASSACHUSETTS

BOARD OF ZONING APPEAL

2018 JUL 25 AM 11: 42

831 Mass Avenue, Cambridge, MA. CAMBRIDGE, MASSACHUSETTS
(617) 349-6100

#### Board of Zoning Appeal Waiver Form

Date: 7/24/18

federal regulation or law, as applicable, until\_

The Board of Zoning Appeal

Signature

15 of the Zoning Act of the Commonwealth of Massachusetts, Massachusetts General Laws, Chapter 40A, and/or Section 6409 of the federal Middle Class Tax Relief and Job Creation Act of 2012, codified as 47 U.S.C. §1455(a), or any other relevant state or

Print Nama

Print Name

- □ Owner
- □ Petitioner
- Petitioner's and/or Owner's Agent or Representative



## **CAMBRIDGE HISTORICAL COMMISSION**

831 Massachusetts Avenue, 2<sup>nd</sup> Floor, Cambridge, Massachusetts 02139

Telephone: 617 349 4683 TTY: 617 349 6112

E-mail: histcomm@cambridgema.gov URL: http://www.cambridgema.gov/Historic

Bruce A. Irving, *Chair*; Susannah Barton Tobin, *Vice Chair*; Charles M. Sullivan, *Executive Director* William G. Barry, Jr., Robert G. Crocker, Joseph V. Ferrara, Chandra Harrington, Jo M. Solet, *Members* Gavin W. Kleespies, Paula A. Paris, Kyle Sheffield, *Alternates* 

#### Jurisdiction Advice

To the Owner of Property at	678 Massachusetts Av	<u>enue</u>
The above-referenced property is s reason of the status referenced belo		bridge Historical Commission (CHC) by
(M.G.L. C Avon Hill Neig Half Crown - I Harvard Square Mid Cambridg Designated Lat Property is bein	on Historic District Ch. 40C, City Code §2.78.050) chborhood Conservation District Marsh Neighborhood Conservation District c Conservation District c Neighborhood Conservation District c Neighborh	City Council Orders)  bject to CHC review of any application SD. (City Code, Ch. 2.78, Article II). See on. and the structure is less than fifty years the National Register of Historic Places; equest.
	es applicants to complete Historical reviews before appearing before the	
	diction is checked, the owner needs	
CHC staff initialsSLB	Date	July 16, 2018
Received by Uploaded to Relationship to project BZA 16		July 16, 2018
cc: Applicant Inspectional Services Com	missioner	

#### **Demolition Delay Ordinance and Application Information**

The Demolition Delay Ordinance (Chapter 2.78, Article II of the Cambridge Municipal Code) was adopted by the City Council in 1979 to afford public review of demolition permit applications for potentially significant buildings. When the Historical Commission determines that a building is significant and should be preserved, demolition will be delayed for up to six months so that solutions can be sought to preserve the building indefinitely. The Ordinance covers all buildings over 50 years old, city-wide. The Historical Commission archives provide dates of construction for all properties in the City.

Demolition is defined in the ordinance as "the act of pulling down, destroying, removing or razing a building or commencing the work of total or substantial destruction with the intent of completing the same." The Inspectional Services Commissioner has provided further guidelines to outline what actions require a demolition permit. In addition to complete demolition of a building, the following actions may require a demolition permit,

- removal of a roof,
- removal of one side of a building,
- gutting of a building's interior to the point where exterior features (windows, etc.) are impacted, and
- removal of more than 25% of a structure.

Please contact the building inspector or a staff member of the Historical Commission if you have questions about whether a demolition permit is required for a particular project.

Demolition permit applications can be obtained from the Inspectional Services Department. The completed application should be submitted to the Historical Commission, where the staff will review the application. If the Executive Director of the Historical Commission makes an initial determination that the building is significant, a public hearing will be scheduled with Historical Commission. If the staff makes an initial determination that the building is not significant, the application is released for further review by the Building Commissioner.

More information about the demolition permit application procedures is available on the Historical Commission's web site or by calling or dropping by the Historical Commission office.

July 2003

Cambridge Historical Commission 831 Massachusetts Ave., 2<sup>nd</sup> Fl. Cambridge, MA 02139 Ph: 617/349-4683 or TTY: 617/349-6112 http://www.cambridgema.gov/Historic

## **Special Permit Application**

## 678 Massachusetts Ave, Cambridge, MA

Map 105 Lot 74

**Applicant:** 

**New Cingular Wireless PCS, LLC ("AT&T")** 

c/o Ryan Lynch, Smartlink

Ryan.Lynch@smartlinkllc.com

(781.392.4040)

**July 7, 2018** 

• Page 2 July \_\_\_\_, 2017

July 9, 2018

Donna P. Lopez, City Clerk
City of Cambridge
City Hall
795 Massachusetts Avenue
Cambridge, MA 02139

Constantine Alexander, Chair
Board of Zoning Appeal
City Hall
795 Massachusetts Avenue
Cambridge, MA 02139

Cambridge, MA 02139

Applicant: New Cingular Wireless PCS, LLC ("AT&T")

Property Address: 678 Massachusetts Avenue

Assessor's Map 105, Lot 74 (the "Property")

Re: Application for:

(i) Eligible Facilities Request pursuant to Section 6409 of the Middle Class Tax Relief and Job Creation Act of 2012, 47 U.S.C. § 1455; or,

in the alternative,

(ii) Special Permit under Cambridge Zoning Ordinance Section

4.32(g)(1) and M.G.L. c. 40A, Section 9; and

(iii) Any other zoning relief required.

(All relief if and to the extent necessary, all rights reserved)

Dear Ms. Lopez, Mr. Alexander and Members of the Board of Zoning Appeal:

Pursuant to Section 6409 of the Middle Class Tax Relief and Job Creation Act of 2012 (a/k/a the "Spectrum Act" or "Section 6409"), 47 U.S.C. § 1455, as further implemented by the Federal Communications Commission's Report and Order *In re Acceleration of Broadband Deployment by Improving Wireless Facilities Siting Policies*, FCC Docket No. 13-238, Report and Order No. 14-153 (October 17, 2014) (the "FCC Order"), New Cingular Wireless PCS, LLC ("AT&T") hereby submits this Eligible Facilities Request ("Request"); and, in the alternative, applies for a special permit from the City of Cambridge Board of Zoning Appeal (the "Board") under Section 432(g)(1) of the Cambridge Zoning Ordinance (the "Ordinance") to modify its existing "Telephone Exchange including Transmission Facilities to serve a Mobile Communication System" (the "Facility") on and within the existing building located at 678 Massachusetts Avenue. (the "Special Permit Application").<sup>2</sup>

Under Section 6409, AT&T's proposed modification of its existing transmission equipment on and within the existing building, previously approved by the Board for use as a wireless communication base station, does "not substantially change the physical dimensions" of the existing

<sup>&</sup>lt;sup>2</sup> AT&T submits this Request, Special Permit application and supporting materials subject to a full and complete reservation of AT&T's rights under the Spectrum Act and the FCC Order including without limitation its rights with respect to (i) any submittal requirements or approval criteria that are inconsistent with the prohibitions established by the FCC Order, (ii) any delay beyond the deadlines established in the FCC Order, (iii) the imposition of conditions on any approval that are inconsistent with the FCC Order, and (iv) referral or requirement to a discretionary review process such as a special permit.

• Page 3 July , 2017

building. Therefore, AT&T's Request must be approved administratively, including the issuance of a building permit, to enable AT&T to make the proposed modifications to its transmission equipment.

In the alternative, as demonstrated in this application letter, the AT&T's proposed modifications to its existing Facility on the Property located in the PUD-2 & Residence C-3A zoning district satisfy the requirements for the grant of a special permit pursuant to Section 10.43 of the Ordinance.

#### I. <u>APPLICATION PACKAGE</u>

Enclosed with this application is a check payable to the City of Cambridge in the amount of \$500.00. In addition to the signed original of this letter are copies of the letter and the following materials:

- 1. The following completed and signed application forms:
  - a. BZA Application Form General Information;
  - b. BZA Application Form Ownership Information;
  - c. BZA Application Form Dimensional Requirements;
  - d. BZA Application Form Supporting Statement for a Special Permit; and
  - e. BZA Application Form Check List;
- 2. AT&T's relevant FCC License information;
- 3. The following drawings by Infinigy:

SHEET	TITLE	REV DATE
T1	Title Page	2/5/18
C1	General Notes	2/5/18
C2	Overall Site Plan	2/5/18
C2A	Enlarged Site Plan	2/5/18
C3	Elevation View	2/5/18
C4	Antenna Orientation Plan	2/5/18
C5	Equipment Details	2/5/18
C6	Plumbing Diagram	2/5/18
C7	Grounding Details	2/5/18
S1	Enclosure Modification	12/15/17
	Drawings – Title Page	
S2	General Notes	12/15/17
S3	Enclosure Design	12/15/17

4. Manufacturer's specification sheets for AT&T's proposed antennas and other featured equipment;

• Page 4 July , 2017

5. Photographs of the existing building and photo simulations of the proposed modifications Facility by Infinigy dated 4/16/2018

- 6. Radio Frequency Coverage Report, demonstrating the public need for the proposed modifications to the Facility, radio frequency coverage maps showing (a) existing or predicted coverage from neighboring facilities; and (b) coverage with the proposed Facility;
- 7. Structural Analysis by Infinigy dated 1/30/2018
- 8. Maximum Permissible Exposure Study, Theoretical Report, by Site Safe, dated 3/23/2018
- 9. Deed to subject property;
- 10. Attorney General's letters to the Towns of Mount Washington, Lynnfield and Montague

#### II. PROPOSED FACILITY DESIGN

The proposed modifications consist of the replacement of one (1) antenna per sector. The replacement antennae will be mounted on an existing penthouse. Nine (9) remote radio-head units (RRUs) will be mounted next to the existing antennae along with the existing radio units, and out of public view.

The Facility's design is shown in detail in the Drawings attached as Exhibit 3 to this application letter and featured equipment is described in the manufacturers' specification sheets attached as Exhibit 4. The photographs and photo simulations (Exhibit 5) show the existing Facility from various locations in the neighborhood around the Property and as simulated with proposed modifications. A structural analysis for the Facility demonstrates that the building is capable of supporting AT&T's proposed equipment at or near the locations shown on the Drawings (*see* Exhibit 7).

The Facility will continue to bring advanced wireless voice, text and data communications services to the surrounding areas. It will allow residents, professionals, government, businesses and students to communicate locally, nationally and internationally from virtually any location within the coverage area. In the event of an emergency, the improved Facility will allow immediate contact with fire, rescue and other emergency personnel. The improved Facility will thus enhance public health, safety and welfare both in ordinary daily living and in the event of fire, accident, medical emergency, natural disaster or other dangers.

• Page 5 July , 2017

#### III. BACKGROUND

AT&T is licensed by the Federal Communications Commission to construct and operate a wireless telecommunications network in various markets throughout the country, including the Commonwealth of Massachusetts and the City of Cambridge. A copy of the AT&T's FCC license that covers the area of the proposed Facility is included with this application (*see* Exhibit 2). AT&T is in the process of designing and constructing additional wireless facilities to its existing telecommunications system to serve Massachusetts. One of the key design objectives of its systems is to provide adequate and reliable coverage. Such a system requires a grid of radio transmitting and receiving links located approximately .5 to 2 miles apart, depending on the location of existing and proposed installations in the surrounding area, the extent of use of AT&T's wireless services within the network, and the existing topography and obstructions. The radio transmitting and receiving facilities operate on a line-of-sight basis, requiring a clear path from the facility to the user on the ground. In urban settings, this dynamic requires the antennas to be located on buildings at heights and in locations where the signal is not obstructed or degraded by other buildings or by topographical features such as hills.

#### IV. RF COVERAGE DETERMINATION

AT&T has performed a study of radio frequency coverage for the City of Cambridge and from the Property, the results of which are described in the Radio Frequency Report submitted with this application (see Exhibit 6). Without the proposed modifications to its existing Facility, AT&T has a substantial coverage gap in this area of Cambridge. AT&T has determined that the proposed modifications to the existing Facility located on the building at the Property will provide needed coverage to the targeted sections of the City and the immediately surrounding area if AT&T's antennas are located on the building's roof at the height and in the configuration requested. The importance of a facility at this location is underscored by AT&T's interest in enhancing its ability to provide its most up-to-date wireless technology, known as long-term evolution technology ("LTE"), in this area to satisfy its customers' ever-increasing needs for high-speed data services. Radio frequency coverage maps included in the report are provided to pictorially and vividly show the differences in existing and proposed wireless coverage at the various bands authorized for AT&T's service. The maps show dramatic improvements to wireless coverage at all three (3) bands with the inclusion of the proposed Facility, namely, at 700, 1900, and 2100 MHz.

#### V. THE FEDERAL SPECTRUM ACT AND THE FCC ORDER

As set forth below, the proposed modifications constitute an Eligible Facilities Request pursuant to the federal Spectrum Act,<sup>3</sup> as further implemented by the FCC Order.<sup>4</sup>

47 U.S.C. § 1455(a)(2).

<sup>&</sup>lt;sup>3</sup> Pursuant to Section 6409(a)(2) an "eligible facilities request" means any request for modification of an existing wireless tower or base station that involves—

<sup>(</sup>A) collocation of new transmission equipment;

<sup>(</sup>B) removal of transmission equipment; or

<sup>(</sup>C) replacement of transmission equipment.

• Page 6 July , 2017

Under the Spectrum Act, as further clarified by the FCC Order, the streamlined process for this Eligible Facilities Request is limited to non-discretionary review. Specifically, the FCC Order "adopt[s] an objective standard for determining when a proposed modification will 'substantially change the physical dimensions' of an existing tower or base station." *FCC Order*, ¶ 87. As stated in the FCC Order, Section 6409 "states without equivocation that the reviewing authority 'may not deny, and shall approve' any qualifying application. This directive leaves no room for a lengthy and discretionary approach to reviewing an application that meets the statutory criteria." *FCC Order*, ¶ 116.

In issuing the FCC Order and eliminating discretionary review for eligible facilities requests, the FCC's goal was to "adopt a test that is defined by specific, objective factors rather than the contextual and entirely subjective standard advocated by the IAC and municipalities." The FCC intentionally sought to reduce "flexibility" and "open ended context-specific approach" engendered by the discretionary review process:

While we acknowledge that the IAC approach would provide municipalities with maximum flexibility to consider potential effects, we are concerned that it would invite lengthy review processes that conflict with Congress's intent. Indeed, some municipal commenters anticipate their review of covered requests under a subjective, case-by-case approach could take even longer than their review of collocations absent Section 6409(a). We also anticipate that disputes arising from a subjective approach would tend to require longer and more costly litigation to resolve given the more fact-intensive nature of the IAC's open-ended and context-specific approach. We find that an objective definition, by contrast, will provide an appropriate balance between municipal flexibility and the rapid deployment of covered facilities. We find further support for this approach in State statutes that have implemented Section 6409(a), all of which establish objective standards.

#### FCC Order, $\P$ 88.

As a result, the FCC Order implementing Section 6409 establishes clear and objective criteria for determining eligibility, limits the types of information that a municipality may require when processing an application for an eligible facilities request, and imposes a "deemed granted" remedy for failure to timely process and eligible facilities request.<sup>5</sup> The FCC Order also establishes significant limits on the information that can be required to be provided with an eligible facilities request and limits it to only that information "reasonably related to determining whether the request meets the requirements of this section. A State or local government may not require an applicant to submit any other documentation". 47 CFR 1.40001(c)(1).

<sup>&</sup>lt;sup>4</sup> The Order was effective on February 9, 2015, except for § 1.40001, which became effective on April 8, 2015, except for §\$ 1.40001(c)(3)(i), 1.40001(c)(3)(iii), 1.140001(c)(4), and 17.4(c)(1)(vii), which became effective on May 18, 2015, after approval by the Office of Management and Budget. The FCC Order makes clear that under the Spectrum Act discretionary review is not required or permitted for an Eligible Facilities Request.

<sup>&</sup>lt;sup>5</sup> See 47 CFR §§1.40001(c)(1) - (c)(4).

• Page 7 July , 2017

Both before and after the FCC Order was issued, the Massachusetts Attorney General's Office provided clear guidance that an eligible request cannot be subjected to a discretionary special permit process. See Attorney General's letters to (i) Town of Mount Washington, dated June 12, 2014, p. 3 (ii) Town of Lynnfield, dated February 10, 2015, p. 3 (the "AG Lynnfield Letter") and (iii) Town of Montague, dated February 23, 2015, p. 2 (all attached hereto). As set forth in each letter [t]he Act's requirement that a local government 'may not deny, and shall approve, any eligible facilities request' means that a request for modification to an existing facility that does not substantially change the physical dimensions of the tower or base station must be approved. Such qualifying requests also cannot be subject to a discretionary special permit.")(Emphasis added). In providing these opinions, the Attorney General's Office specifically opined that provisions in zoning ordinances that specifically required a special permit for modifications to existing facilities could not be applied to eligible facilities requests. While approving the Town of Lynnfield's Zoning Bylaw, the Attorney General stated that "Section 8.7.5.1 requires that PWSF may only be erected upon the grant of a special permit. The Town cannot apply this requirement to eligible facilities requests for modification to existing facilities that qualify for required approval under Section 6409 of the Act." AG Lynnfield Letter, p. 3.

Therefore, as set forth in the FCC Order and Attorney General's opinion letters, the City cannot impose a requirement that AT&T obtain a special permit, or an amendment to an existing special permit utilizing the same discretionary review process, in connection with its eligible facilities request. To the extent that the City of Cambridge's Zoning Ordinance and any prior decisions by the Board include provisions seeking to further regulate the modification of wireless communication facilities, federal law overrules those requirements. *See* Sprint Spectrum L.P. v. Town of Swansea, 574 F.Supp.2d 227, 236 (2008) (Board is obligated to consider whether its actions would violate federal law even if a different outcome would be permitted under state law). The standard of review for an application to modify an existing wireless communication facility on an existing tower or base station is governed by the Spectrum Act and the FCC Order which require eligible facilities requests to be permitted "by right."

In addition, the FCC Order establishes a 60-day period for approval from the time of AT&T's submission. 47 CFR  $\S1.40001(c)(2)$ . Within the context of the Spectrum Act and FCC Order, approval means all necessary approvals to permit the proposed modifications, including the issuance of a building permit, if required. The FCC found that this 60-day period is appropriate due to "the more restricted scope of review applicable to applications under section 6409(a)." FCC Order, ¶ 108. If the Request is not acted upon within the 60-day period, it is deemed granted. 47 CFR  $\S1.40001(c)(4)$ .

As set forth below, the proposed modifications constitute an eligible facilities request. Therefore, AT&T respectfully requests the Board to find that Section 4.32(g)(1) of the Ordinance does not apply to its Request.

• Page 8 July \_\_\_\_, 2017

# VI. THE PROPOSED MODIFICATIONS ARE AN ELIGIBLE FACILITIES REQUEST

Under Section 6409 and the FCC Order, a "base station" means "[a] structure or equipment at a fixed location that enables Commission-licensed or authorized wireless communications between user equipment and a communications network." 47 C.F.R §1.40001(b)(1). A Base Station includes "any structure other than a tower" that supports or houses "authorized wireless communications between user equipment and a communications network." 47 C.F.R §1.40001(b)(1). Therefore, the existing building that is currently used for FCC-licensed transmissions for personal wireless services is a "base station" for purposes of Section 6409.

AT&T proposes to modify its existing Facility as described above and depicted on the Plans submitted herewith.

The proposed modifications will not require the installation of any part of the facility on the ground outside of the building.

As a result, AT&T's proposed modifications involving the removal and replacement of the existing transmission equipment constitute an "eligible facilities request" under Section 6409. The proposed eligible facilities request is not a "substantial modification" under Section 6409 and the FCC Order because it does not:

- (i) Result in an increase in "the height of the structure by more than 10% or more than ten feet, whichever is greater" because the proposed replacement antennas will either be mounted and located below the screen wall or utilize the existing equipment mounting frame that therefore will not exceed 10 feet above the existing building;
- (ii) Protrude from the edge of the building by more than six feet because AT&T's proposed antennas will not protrude more than six feet from building façade;
- (iii) Involve the installation of more than the standard number of new equipment cabinets for the technology involved, but not to exceed four cabinets, because no new radio communications equipment cabinets will be installed;
- (iv) Require any excavation or deployment outside the current site of the tower or base station because all antennas, equipment cabinets and related equipment will be installed entirely on and within the existing building; or
- (v) Otherwise defeat the existing concealment elements of the tower or base station because the proposed replacement antennas will be located behind the existing screen wall or utilize the existing mounting frame and will continue to integrate the Facility into the existing architecture of the building. Therefore, AT&T's proposed Facility will remain aesthetically consistent with the exterior finish of the building as well as maintain the concealment elements of the original design.

See FCC Order, §1.40001(b)(7)(i)-(v).

• Page 9 July \_\_\_\_, 2017

#### VII. COMPLIANCE WITH THE CAMBRIDGE ZONING ORDINANCE

In the alternative, AT&T respectfully requests the Board to grant a special permit for the proposed modifications to the existing Facility.<sup>6</sup>

A. <u>AT&T complies with the Wireless Communications provisions set forth in Section 4.32(g)(1), and Section 4.40, Footnote 49 of the Ordinance.</u>

AT&T's proposed modifications comply with Section 4.32(g)(1), and Section 4.40, Footnote 49 of the Ordinance as follows:<sup>7</sup>

<u>Section 4.32(g)(1)</u>: Section 4.32(g)(1) of the Ordinance allows for the use of a "[t]elephone exchange (including switching, relay, and transmission facilities serving mobile communications systems) and any towers or antennas accessory thereto." Under the Table of Use Regulations beginning at Section 4.30, AT&T's proposed use of the Facility as a transmission facility serving a mobile communications system is permitted by special permit in the PUD-2 & Residence C-3A zoning district (see the table at Section 4.32(g)(1)).

<u>Section 4.40, Footnote 49</u>: Section 4.32(g)(1) includes a reference to Section 4.40, Footnote 49 which sets out the standards for granting the special permit. AT&T's proposed Facility complies with Footnote 49's standards as noted below:

1. The Board of Zoning Appeal shall consider "[t]he scope of or limitations imposed by any license secured from any state or federal agency having jurisdiction over such matters."

<u>AT&T's Response</u>: AT&T's FCC license is included with this application and the license information included shows that AT&T is authorized to provide wireless service in the area served by the Facility (*see* Exhibit 2).

2. The Board of Zoning Appeal shall consider "[t]he extent to which the visual impact of the various elements of the proposed facility is minimized: (1) through the use of existing mechanical elements on the building's roof or other features of the building as support and background, (2) through the use in materials that in texture and color blend with the materials to which the facilities are attached, or (3) other effective means to reduce the visual impact of the facility on the site."

-

<sup>&</sup>lt;sup>6</sup> AT&T's request is made, if and to the extent necessary, with all rights reserved. As discussed above, the FCC Order establishes a 60-day period for receipt of all necessary approvals from the time of AT&T's submission, including a building permit, if required. 47 CFR §1.40001(c)(2). If the Request is not acted upon within the 60-day period, it is deemed granted. 47 CFR §1.40001(c)(4). Therefore, AT&T expressly reserves its rights under 47 CFR §1.40001(c)(2) and (4).

<sup>&</sup>lt;sup>7</sup> To the extent that Section 4.32(g)(1), and Section 4.40, Footnote 49 of the Ordinance purport to require the submission of information that is beyond the scope permitted by the FCC Order or Spectrum Act, AT&T expressly reserves, and does not waive, its right to assert that such information is not required under the Spectrum Act and the submission of such information shall not constitute a waiver of AT&T's rights pursuant thereto.

• Page 10 July , 2017

AT&T's Response: The design of the overall Facility, including the choice and placement of replacement antennas and associated equipment, behind the existing screen wall or utilizing the existing mounting frame, minimizes the visual impact of the existing Facility. This is because the any visible antennas and equipment are and will continue to be minimally visible and consistent with the elements of the existing Facility. The minimal visual impact of the Facility is shown in the photographs of the existing Facility and the photo simulations that superimpose the proposed modifications to the existing Facility (see, Exhibit 5).

3. The Board of Zoning Appeal shall consider "[w]here it is proposed to erect such a facility in any residential zoning district, the extent to which there is a demonstrated public need for the facility at the proposed locations, the existence of alternative, functionally suitable sites in nonresidential locations, the character of the prevailing uses in the area, and the prevalence of other existing mechanical systems and equipment carried on or above the roof of nearby structures. The Board of Zoning Appeal shall grant a special permit to erect such a facility in a residential zoning district only upon finding that nonresidential uses predominate in the vicinity of the proposed facility's location and that the telecommunications facility is not inconsistent with the character that does prevail in the surrounding neighborhood.

In granting a special permit the Board of Zoning Appeal shall set forth in its decision under which circumstances or procedures, if any, the permittee shall be allowed to replace and upgrade its equipment without the necessity of seeking a new special permit."

AT&T's Response: As demonstrated by the Radio Frequency Report and the associated coverage maps, AT&T has demonstrated an immediate and compelling need for the proposed modifications to its existing Facility located at the Property in order to provide substantially improved indoor coverage to residents, businesses, students and faculty, and the general public in that area. AT&T also seeks to substantially improve its ability to satisfy the ever-increasing need of its customers for data accessibility, navigation and use. This is especially critical in and around the area of Sherman Street, which also serves as home for numerous businesses. AT&T proposes to satisfy its RF coverage needs in the area by adding to the existing Facility the antennas and equipment necessary to provide the latest LTE wireless communications service technology. By modifying its existing Facility, AT&T obviates the need to construct an entirely new facility within this area of Cambridge in order to meet the wireless network coverage needs of the residents, businesses, and general public in the area.

As provided in Footnote 49, AT&T requests that once permission is received from the City to site the Facility at the Property, the Board permit AT&T to replace and upgrade the equipment at this Facility in the future without further zoning proceedings or a new special permit, provided that such equipment shall meet the eligible facilities request criteria set forth in 47 CFR § 1.40001.

B. <u>AT&T complies with the Special Permit Criteria set forth in Section 10.43 of the Ordinance.</u>

• Page 11 July \_\_\_\_, 2017

Section 10.43 of the Ordinance specifies the following criteria for issuance of a special permit: "Special permits will normally be granted where specific provisions of this Ordinance are met, except when particulars of the location or use, not generally true of the district or of the uses permitted in it, would cause granting of such permit to be to the detriment of the public interest because:

(a) The requirements of this Ordinance cannot or will not be met, or

AT&T's Response: As provided above, AT&T's proposed modifications comply with the requirements set forth in Section 4.32(g), Footnote 49 of the Ordinance, the Spectrum Act and the eligible facilities request criteria set forth in 47 CFR § 1.40001. Granting the special permit would not be a detriment to the public interest and is consistent with the Board's obligations pursuant to the Spectrum Act and FCC Order.

(b) Traffic generated or patterns of access or egress would cause congestion, hazard, or substantial change in established neighborhood character for the following reasons, or

AT&T's Response: The proposed modifications to AT&T's existing Facility will not result in any change to the existing traffic on or near the Property. The Facility will continue to be unmanned and only require infrequent visits by a technician (typically two times per month for routine diagnostics and/or maintenance, except in cases of emergency), there will be no material increase in traffic or disruption to patterns of access or egress that will cause congestion, hazards or a substantial change in the established neighborhood character. AT&T's maintenance personnel will make use of the existing access roads and parking at the building. Granting the special permit would not be a detriment to the public interest and is consistent with the Board's obligations pursuant to the Spectrum Act and FCC Order.

(c) The continued operation of or the development of adjacent uses as permitted in the Zoning Ordinance would be adversely affected by the nature of the proposed use, or

AT&T's Response: As described above and illustrated on the attached photographs and photo simulations (*see* Exhibit 5) the proposed modifications to the existing Facility will result in a *de minimis* change in the appearance of the building and no change to the visual appearance or impact of the existing Facility. As a result, the Facility as a whole either will reemain hidden from view or continue to visually blend with existing characteristics of the building and the surrounding neighborhood. Because the proposed installation will not generate any traffic, smoke, dust, heat or glare, discharge noxious substances, nor pollute waterways or groundwater, it will not adversely affect residential uses on neighboring streets. Conversely, the surrounding properties and general public will benefit from the potential to enjoy improved wireless communications services. Granting the special permit would not be a detriment to the public interest and is consistent with the Board's obligations pursuant to the Spectrum Act and FCC Order.

• Page 12 July , 2017

(d) Nuisance or hazard would be created to the detriment of the health, safety and/or welfare of the occupant of the proposed use or the citizens of the City, or

AT&T's Response: Because the proposed modifications to the existing Facility will not cause the Facility to generate any traffic, smoke, dust, heat or glare, discharge noxious substances, nor pollute waterways or groundwater, no nuisance or hazard will be created to the detriment of the health, safety, or welfare of the occupants of the building or the residents of the City of Cambridge. To the contrary, the proposed Facility will benefit the City and promote the safety and welfare of its residents, businesses and drivers by providing reliable state-of-the-art digital wireless voice and data services that will improve the reliability of emergency communications with the police and fire departments by eliminating dropped or blocked calls due to inadequate signal strength or insufficient network capacity to handle call volume, particularly important during emergency situations. The Facility, as modified, will continue to comply with all federal, state and local safety requirements including the standards established by the FCC and Federal Aviation Administration (FAA). (See Exhibit 8 Maximum Permissible Exposure Study, Theoretical Report). Granting the special permit would not be a detriment to the public interest and is consistent with the Board's obligations pursuant to the Spectrum Act and FCC Order.

(e) For other reasons, the proposed installation would impair the integrity of the district or adjoining district or otherwise derogate from the intent or purpose of this Ordinance, or

AT&T's Response: The purpose of the Ordinance is multifaceted, the relevant aspects of which relating to wireless telecommunications facilities include the lessening of congestion in the streets, conserving health, securing safety from fire, flood, panic and other danger, conserving the value of land and buildings and natural resources, preventing blight and pollution, encouraging the most rational use of land throughout the city, including encouraging appropriate economic development, and protecting residential neighborhoods from incompatible activities.

As noted above, the proposed modifications to the existing Facility directly accord with the purposes of the Ordinance because the modifications will not result in any traffic, smoke, dust, heat or glare, discharge noxious substances, nor pollute waterways or groundwater. As the Facility will improve the ability of residents, businesses, travelers and drivers in the area to access state-of-the-art wireless technology, the City's ability to provide emergency services will be improved, as will the economic development of the City as more people will be able to conduct commerce by virtue of a mobile platform. Because the proposed modifications to the existing Facility will be installed on an existing building that includes the Facility, and the proposed modifications are consistent with the existing concealment elements, the proposed modifications to the existing Facility are in consistent with the building's character and will not affect the value of the building or the natural resources of the City. Because the proposed modifications to the existing Facility are designed to be consistent with the existing concealment elements of the Facility and characteristics of the Property, the visual impact on the underlying and adjacent zoning districts will be de minimis. As a result, the proposed modifications to the existing Facility are consistent with the Ordinance's purpose to allow for less intrusive wireless telecommunications facilities in all districts (other than Open Space) including the applicable overlay districts, and the underlying PUD-2 & Residence C-3A district. Granting the

• Page 13 July \_\_\_\_, 2017

special permit would not be a detriment to the public interest and is consistent with the Board's obligations pursuant to the Spectrum Act and FCC Order.

## (f) The new use or building construction is inconsistent with the Urban Design Objectives set forth in Section 19.30

AT&T's Response: As stated in the Section 19.30, the Citywide Urban Design Objectives ("Objectives") "are intended to provide guidance to property owners and the general public as to the city's policies with regard to the form and character desirable for new development in the city. It is understood that application of these principles can vary with the context of specific building proposals in ways that, nevertheless, fully respect the policies' intent. It is intended that proponents of projects, and city staff, the Planning Board and the general public, where public review or approval is required, should be open to creative variations from the detailed provisions presented in this Section as long as the core values expressed are being served. A project need not meet all the objectives of this Section 19.30 where this Section serves as the basis for issuance of a special permit. Rather the permit granting authority shall find that on balance the objectives of the city are being served. Nor shall a project subject to special permit review be required to conform to the Required Building and Site Plan Requirements set forth in Section 11.50." [emphasis added]. For the reasons stated in AT&T's response to this Section 10.43(f) of the Zoning Ordinance and in its application generally, "on balance, the objectives of the city are being served" by the installation of the proposed modifications at the Property so that granting the special permit would not be a detriment to the public interest and is consistent with the Board's obligations pursuant to the Spectrum Act and FCC Order.

The following are the Objectives' headings as appearing in the Ordinance:

## 19.31: New projects should be responsive to the existing or anticipated pattern of development.

AT&T's Response: The existing Facility is located on and within the existing building, some of the equipment of which is hidden from view behind the screen wall and within the building, or otherwise obstructed from view, and the remaining equipment utilizes the existing antenna mounting frame and blends with the structures and colors of the building to the extent feasible. The proposed modifications to the existing Facility are consistent with the previously approved design and concealment elements of the existing Facility. Therefore, the proposed modifications are responsive to the existing pattern of development in the Property's applicable zoning and overlay districts.

## 19.32: Development should be pedestrian and bicycle-friendly, with a positive relationship to its surroundings.

AT&T's Response: The existing Facility is located on and within the existing building. The Facility is only accessed by authorized AT&T personnel for routine maintenance one to two times per month and is not accessed by the general public. The proposed modifications to the existing Facility will not result in any increase in routine visits nor otherwise result in a change in traffic patterns in the vicinity of the Property that would affect pedestrian flow or cyclists' access to the building or surrounding areas within the Property's applicable zoning districts.

• Page 14 July , 2017

19.33 The building and site design should mitigate adverse environmental impacts of a development upon its neighbors. Indicators include[8]

- (1) Mechanical equipment that is carefully designed, well organized or visually screened from its surroundings and is acoustically buffered from neighbors. Consideration is given to the size, complexity and appearance of the equipment, its proximity to residential areas, and its impact on the existing streetscape and skyline. The extent to which screening can bring order, lessen negative visual impacts, and enhance the overall appearance of the equipment should be taken into account. More specifically:
  - (a) Reasonable attempts have been made to avoid exposing rooftop mechanical equipment to public view from city streets. Among the techniques that might be considered is the inclusion of screens or a parapet around the roof of the building to shield low ducts and other equipment on the roof from view.
  - (b) Treatment of the mechanical equipment (including design and massing of screening devices as well as exposed mechanical elements) that relates well to the overall design, massing, scale and character of the building.
  - (c) Placement of mechanical equipment at locations on the site other than on the rooftop (such as in the basement), which reduces the bulk of elements located on the roof; however, at-grade locations external to the building should not be viewed as desirable alternatives.
  - (d) Tall elements, such as chimneys and air exhaust stacks, which are typically carried above screening devices for functioning reasons, are carefully designed as features of the building, thus creating interest on the skyline.
  - (e) All aspects of the mechanical equipment have been designed with attention to their visual impact on adjacent areas, particularly with regard to residential neighborhoods and views and vistas.

AT&T's Response: As shown in the photo simulations (*see* Exhibit 5), the existing Facility, as proposed to be modified herein, will continue to be visually consistent with the color and texture of the building, the concealment elements of the design of the Facility, and with other existing wireless communications facilities from competing carriers located on the building. As a result, AT&T's Facility is in keeping with the building's existing features without adversely affecting the building's overall design, massing, scale or character.

(2) Trash that is handled to avoid impacts (noise, odor, and visual quality) on neighbors, e.g. the use of trash compactors or containment of all trash storage and handling within a building is encouraged.

<sup>&</sup>lt;sup>8</sup> Inasmuch as Section 19.33 is most relevant to the Facility, it is stated here in full.

• Page 15 July \_\_\_\_, 2017

AT&T's Response: The Facility does not generate trash, therefore this design objective is inapplicable.

- (3) Loading docks that are located and designed to minimize impacts (visual and operational) on neighbors.
- <u>AT&T's Response</u>: The Facility does not utilize any loading dock, therefore this design objective is inapplicable.
  - (4) Stormwater Best Management Practices and other measures to minimize runoff and improve water quality are implemented.
- <u>AT&T's Response</u>: The existing Facility, and the proposed modifications, are located entirely on and within the existing Building on the Property and have no effect on stormwater runoff, therefore this design objective is inapplicable.
  - (5) Landscaped areas and required Green Area Open Space, in addition to serving as visual amenities, are employed to reduce the rate and volume of stormwater runoff compared to pre-development conditions.
- <u>AT&T's Response</u>: The existing Facility and proposed modifications have no effect any landscaped or Green Area Open Space, therefore this design objective is inapplicable.
  - (6) The structure is designed and sited to minimize shadow impacts on neighboring lots, especially shadows that would have a significant impact on the use and enjoyment of adjacent open space and shadows that might impact the operation of a Registered Solar Energy System as defined in Section 22.60 of this Zoning Ordinance.
- **AT&T's Response:** The existing Facility and proposed modifications are designed so as not to cause shadows on neighboring lots.
  - (7) Changes in grade across the lot are designed in ways that minimize the need for structural retaining walls close to property lines.
- <u>AT&T's Response</u>: The existing Facility and proposed modifications are located entirely on and within the existing building and have no impact on the grade of the Property, therefore this design objective is inapplicable.
  - (8) Building scale and wall treatment, including the provision of windows, are sensitive to existing residential uses on adjacent lots.
- AT&T's Response: The proposed modifications to the existing Facility will not change the building's scale because antennas and equipment will be mounted behind the existing screen wall or on an existing antenna mounting frame already located on the building (see Exhibit 3). The existing Facility and proposed modifications are consistent with characteristics of the existing building design, maintain the existing concealment elements of the Facility and therefore minimize any visual impact from the Facility.

• Page 16 July \_\_\_\_, 2017

- (9) Outdoor lighting is designed to provide minimum lighting and necessary to ensure adequate safety, night vision, and comfort, while minimizing light pollution.
- <u>AT&T's Response</u>: The existing Facility does not use any outdoor lighting. The proposed modifications to the Facility do not include any additional lighting of the Facility or building. As a result, this design objective is inapplicable.
  - (10) The creation of a Tree Protection Plan that identifies important trees on the site, encourages their protection, or provides for adequate replacement of trees lost to development on the site.
- <u>AT&T's Response</u>: The existing Facility and proposed modifications are located entirely on and within the existing building and have no effect on any trees on the Property, therefore this design objective is inapplicable.
  - <u>19.34</u>: Projects should not overburden the City infrastructure services, including neighborhood roads, city water supply system, and sewer system.
- <u>AT&T's Response</u>: The existing Facility, including the proposed modifications, is a passive use and will not generate trash, odor, excess noise, or utilize water or wastewater services. As such, it will not burden the City's infrastructure services.
  - 19.35: New construction should reinforce and enhance the complex urban aspects of Cambridge as it has developed historically.
- AT&T's Response: The proposed modification of the existing Facility located on and within the existing building, will obviate the need for AT&T to construct an additional Facility to address its wireless network coverage need in this area of Cambridge. The existing Facility and the proposed modifications blend the equipment with the building texture and color, and are consistent with the concealment elements of the Facility's design. As a result, the Facility will reinforce the existing Cambridge landscape as it currently is manifested at the Property.

#### 19.36: Expansion of the inventory of housing in the city is encouraged.

- <u>AT&T's Response</u>: The Facility and proposed modifications provide wireless services and will not adversely impact the City's housing inventory.
  - 19.37. Enhancement and expansion of open space amenities in the city should be incorporated into new development in the city.
- <u>AT&T's Response</u>: The Facility and proposed modifications are located on and within the existing building. The Facility and proposed modifications will not adversely impact or otherwise reduce open space amenities within the City.

#### VIII. <u>SUMMARY</u>

• Page 17 July \_\_\_\_, 2017

For the foregoing reasons AT&T respectfully requests that the Board determine that pursuant to the Spectrum Act and the FCC Order, the Request constitutes an eligible facilities request and therefore AT&T's Request must be approved administratively, including the issuance of a building permit, without the need for further relief from the Board. In the alternative, without waiving its rights, AT&T requests the Board grant the foregoing zoning relief in the form of a Special Permit and such other relief as the Board deems necessary to allow the modification and operation of AT&T's proposed Facility.

Best Regards,

Ryan Lynch Authorized Agent to New Cingular Wireless PCS, LLC ("AT&T")

cc: Jonathan Elder, Esq.

#### BZA APPLICATION FORM

#### CHECK LIST

PROPERTY LOCATION: 678 Massachusetts Avenue	DATE: 6/6/2018	
PETITIONER OR REPRESENTATIVE: New Cingular Wireless PCS d	/b/a AT&T Mobility - c/o Rya	n Lynch, Smartlink, LLC
ADDRESS & PHONE: 85 Rangeway Rd, Building 3, Suite 102, Billerica	a, MA 01862 / 781-392-4040	_
BLOCK: 105 LOT:	74	
PLEASE CHECK THAT YOU HAVE INCLUDED THE FOLLOWING WITH WILL NOT BE ACCEPTED FOR PROCESSING & SCHEDULING UN		APPLICATIONS CUMENTS ARE
PROVIDED.		
PLEASE INCLUDE THIS CHECKLIST WITH YOUR APPLICATION. ALL DOCUMENTS ARE TO BE TYPED OR WRITTEN LEGIBLY.		
<u>DOCUMENTS</u>	REQUIRED I	ENCLOSED
Application Form  3 Forms with Original Signatures		X X
Supporting Statements - Scanned & 1 set to Zoning		Λ 
Application Fee (You will receive invoice online)		
Assessor's GIS "Block Map" (Available on line or At Engineering Dept 147 Hampshire Street)		X
Dimensional Form - Refer to Cambridge Zoning Ordinance - Scanned & 1 set to Zoning (Subject to further review by Zoning Specialist)		
Ownership Certificate, Notarized - Scanned & 1 set to Zoning		X
Floor Plans - Scanned & 1 set to Zoning		
Elevations - Scanned & 1 set to Zoning		X
Certified Plot Plan - Scanned & 1 set to Zoning (By Registered Land Surveyor)		
Photographs of Property - Scanned & 1 set to Zoning		X
Parking Plan (if relevant to your application) Scanned & 1 set to Zoning		
FOR SUBDIVISION ALSO INCLUDE: Scanned & 1 set to Zoning		
Proposed Deeds		
Evidence of Separate Utilities **		
Proposed Subdivision Plan		
Potitioners are advised to refer to Attachment A (Proc	andures for applying to	o the Beard

Petitioners are advised to refer to Attachment A (Procedures for applying to the Board of Zoning Appeal) & consult zoning staff for review.

It is advisable for the Petitioner to discuss the petition with the abutters as listed in the Zoning BZA Case file.

 $<sup>\</sup>star$  For Special Permits under Art. 4.32.G.1 (Communication Towers and Antennas), include a photo simulation.

<sup>\*\*</sup> Can be submitted after subdivision has been approved.

#### BZA APPLICATION FORM

### GENERAL INFORMATION

		of Zoning Appeal for the following:	
Special Permit: X	Variance: _	Appeal:	
PETITIONER: New Cingu	lar Wireless PCS LLC o	l/b/a AT&T Mobility c/o Ryan Lynch	
PETITIONER'S ADDRESS:	85 Rangeway Road, Bui	lding 3, Suite 102, Billerica, MA 01862	
LOCATION OF PROPERTY:	678 Massachusetts Ave	nue	
type of occupancy: Re	tail-Office/Telecom	zoning district: BB-CSQ	
REASON FOR PETITION:			
Additions		New Structure	
Change in	Use/Occupancy	Parking	
Conversion	to Addi'l Dwelling	Junit's Sign	
Dormer		Subdivision	
X Other: $T$	elecommunications Up	grade	
		Section 6409 of the Middle Class Tax Relief and Job Creat  I permit under the zoning ordinance as cited above, if and	
		ing (3) existing antennae with (3) new antennae. AT&T w	
also be adding and upgrading oth	er telecommunications equ	ipment as part of nationwide network upgrades.	
SECTIONS OF ZONING ORDI			
Article <u>4.000</u> Section			
article <u>4.000</u> Section	4.40 (Footnote 49) (Telecommunications Facility)		
Article 10.000 Section	10.40 (Special Permit)		
	1 Permit must compleed to the BZA		
Origi	inal Signature(s):	(Petitioner(s)/Owner)	
		Ryan Lynch, Authorized Agent for AT&T	
		(Print Name)	
	Address.	85 Rangeway Road, Building 3, Suite 102	
	Address:		
		85 Rangeway Road, Building 3, Suite 102  Billerica, MA 01862  781-392-4040	
	Address: Tel. No.: E-Mail Addr	Billerica, MA 01862  781-392-4040	

### BZA APPLICATION FORM - OWNERSHIP INFORMATION

To be completed by OWNER, signed before a notary and returned to The Secretary of the Board of Zoning Appeals.

TWe 678 Mass Ave. LLC
(OWNER)
Address: 825 Beacon Street, Suite 1, Newton Centre, Massachusetts 02159
State that I/We own the property located at 678 Massachusetts, Ave., Cmabridge, MA 02139
which is the subject of this zoning application.
The record title of this property is in the name of 678 Mass. Ave. LLC
*Pursuant to a deed of duly recorded in the date $11/23/1998$ , Middlesex South
County Registry of Deeds at Book <u>155</u> , Page <u>457</u> ; or
Middlesex Registry District of Land Court, Certificate No
Book
SIGNATURE BY LAND OWNER OR AUTHORIZED TRUSTEE, OFFICER OR AGENT*
*Written evidence of Agent's standing to represent petitioner may be requested.
Commonwealth of Massachusetts, County of Middlesex
The above-name Robert Walsh personally appeared before me,
this $\frac{h}{h}$ of $\frac{h}{h}$ of $\frac{h}{h}$ , 20 $\frac{h}{h}$ , and made oath that the above statement is true.
My commission expires $\frac{5/18/23}{}$ (Notary Seal).

• If ownership is not shown in recorded deed, e.g. if by court order, recent deed, or inheritance, please include documentation.

#### BZA APPLICATION FORM

#### DIMENSIONAL INFORMATION

APPLICANT: Ryan Lynch, Smartlink, LLC on behalf of AT&T<sub>PRESENT</sub> USE/OCCUPANCY: Retail/Office/Telecom 678 Massachusetts Ave, Cambridge, MA BB-CSQ LOCATION: ZONE: REQUESTED USE/OCCUPANCY: No change 781-392-4040 PHONE: EXISTING REQUESTED ORDINANCE CONDITIONS CONDITIONS REQUIREMENTS<sup>1</sup> 0 0 TOTAL GROSS FLOOR AREA: (max.) 0 0 0 LOT AREA: (min.) RATIO OF GROSS FLOOR AREA 0 0 TO LOT AREA: 0 (max.) 0 LOT AREA FOR EACH DWELLING UNIT: 0 0 (min.) 0 0 SIZE OF LOT: WIDTH (min.) DEPTH 0 0 0 Setbacks in FRONT (min.) Feet: 0 0 0 REAR (min.) 0 0 LEFT SIDE 0 (min.) 0 0 0 RIGHT SIDE (min.) 0 0 0 SIZE OF BLDG.: HEIGHT (max.) LENGTH WIDTH RATIO OF USABLE OPEN SPACE TO LOT AREA: 3) 0 0 (min.) 0 0 NO. OF DWELLING UNITS: 0 (max.) 0 0 0 NO. OF PARKING SPACES: (min./max) 0 0 0 NO. OF LOADING AREAS: (min.) 0 0 0 DISTANCE TO NEAREST BLDG. (min.) ON SAME LOT: Describe where applicable, other occupancies on same lot, the size of adjacent buildings on same lot, and type of construction proposed, e.g.; wood frame, concrete, brick, steel, etc.

<sup>1.</sup> SEE CAMBRIDGE ZONING ORDINANCE ARTICLE 5.000, SECTION 5.30 (DISTRICT OF DIMENSIONAL REGULATIONS).

<sup>2.</sup> TOTAL GROSS FLOOR AREA (INCLUDING BASEMENT 7'-0" IN HEIGHT AND ATTIC AREAS GREATER THAN 5') DIVIDED BY LOT AREA.

<sup>3.</sup> OPEN SPACE SHALL NOT INCLUDE PARKING AREAS, WALKWAYS OR DRIVEWAYS AND SHALL HAVE A MINIMUM DIMENSION OF 15'.

#### BZA APPLICATION FORM

#### SUPPORTING STATEMENT FOR A SPECIAL PERMIT

Please describe in complete detail how you meet each of the following criteria referring to the property and proposed changes or uses which are requested in your application. Attach sheets with additional information for special permits which have additional criteria, e.g.; fast food permits, comprehensive permits, etc., which must be met.

	permits, comprehensive permits, etc., which must be met.
	Granting the Special Permit requested for (location) would not be a detriment to the public interest because:
A)	Requirements of the Ordinance can or will be met for the following reasons:
	See attached support statements.
B)	Traffic generated or patterns of access or egress would not cause congestion hazard, or substantial change in established neighborhood character for the following reasons:
	See attached support statements.
C)	The continued operation of or the development of adjacent uses as permitted in the Zoning Ordinance would not be adversely affected by the nature of the proposed use for the following reasons:
	See attached support statements.
D)	Nuisance or hazard would not be created to the detriment of the health, safety and/or welfare of the occupant of the proposed use or the citizens of the City for the following reasons:
	See attached support statements.
E)	For other reasons, the proposed use would not impair the integrity of the district or adjoining district or otherwise derogate from the intent or purpose of this ordinance for the following reasons:

(ATTACHMENT B - PAGE 6)

See attached support statements.

**ULS License** 

## 700 MHz Lower Band (Blocks A, B & E) License - WQIZ616 - New Cingular Wireless PCS, LLC

Call Sign WQIZ616 Radio Service WY - 700 MHz Lower Band

(Blocks A, B & E)

Status Active Auth Type Regular

**Rural Service Provider Bidding Credit** 

Is the Applicant seeking a Rural Service Provider (RSP)

bidding credit?

**Reserved Spectrum** 

Reserved Spectrum

Market

Market BEA003 - Boston-Worcester-

Lawrence-Lowell-Brockton, MA-NH-

RI-VT

Submarket 0

Associated Frequencies

Cancellation

Channel Block

000722.00000000-000728.00000000

03/07/2021

03/07/2021

Е

(MHz)

**Dates** 

Grant 06/26/2008 Expiration

Effective 06/14/2017

**Buildout Deadlines** 

1st 03/07/2017 2nd

**Notification Dates** 

1st 03/16/2017 2nd

Licensee

FRN 0003291192 Type Limited Liability Company

Licensee

New Cingular Wireless PCS, LLC 208 S Akard St., RM 1016 Dallas, TX 75202

ATTN Leslie Wilson

P:(855)699-7073 F:(214)746-6410 E:FCCMW@att.com

Contact

AT&T Mobility LLC P:(202)457-2055 F:(202)457-3073

1120 20th Street, NW - Suite 1000

Washington, DC 20036 ATTN Michael P. Goggin E:michael.p.goggin@att.com

**Ownership and Qualifications** 

Radio Service Type Fixed, Mobile

Regulatory Status Common Carrier, Interconnected No

Non-Common Carrier

#### **Alien Ownership**

The Applicant answered "No" to each of the Alien Ownership questions.

#### **Basic Qualifications**

The Applicant answered "No" to each of the Basic Qualification questions.

#### **Tribal Land Bidding Credits**

This license did not have tribal land bidding credits.

**Demographics** 

Race

Ethnicity Gender

#### REFERENCE COPY

This is not an official FCC license. It is a record of public information contained in the FCC's licensing database on the date that this reference copy was generated. In cases where FCC rules require the presentation, posting, or display of an FCC license, this document may not be used in place of an official FCC license.



## **Federal Communications Commission**

#### **Wireless Telecommunications Bureau**

#### RADIO STATION AUTHORIZATION

LICENSEE: NEW CINGULAR WIRELESS PCS, LLC

ATTN: LESLIE WILSON NEW CINGULAR WIRELESS PCS, LLC 208 S AKARD ST., RM 1016 DALLAS, TX 75202

Call Sign File Number			
WQIZ616			
Radio Service			
WY - 700 MHz Lower Band (Blocks A,			
B & E)			

FCC Registration Number (FRN): 0003291192

<b>Grant Date</b> 06-26-2008	<b>Effective Date</b> 06-14-2017	Expiration Date 03-07-2021	e	Print Date
<b>Market Number</b> BEA003	Chann	Channel Block E Sub-M		b-Market Designator ()
Market Name Boston-Worcester-Lawrence-Lowe				
<b>1st Build-out Date</b> 03-07-2017	<b>2nd Build-out Date</b> 03-07-2021	3rd Build-out Dat	te	4th Build-out Date

#### Waivers/Conditions:

If the facilities authorized herein are used to provide broadcast operations, whether exclusively or in combination with other services, the licensee must seek renewal of the license either within eight years from the commencement of the broadcast service or within the term of the license had the broadcast service not been provided, whichever period is shorter in length. See 47 CFR §27.13(b).

#### **Conditions:**

Pursuant to §309(h) of the Communications Act of 1934, as amended, 47 U.S.C. §309(h), this license is subject to the following conditions: This license shall not vest in the licensee any right to operate the station nor any right in the use of the frequencies designated in the license beyond the term thereof nor in any other manner than authorized herein. Neither the license nor the right granted thereunder shall be assigned or otherwise transferred in violation of the Communications Act of 1934, as amended. See 47 U.S.C. § 310(d). This license is subject in terms to the right of use or control conferred by §706 of the Communications Act of 1934, as amended. See 47 U.S.C. §606.

This license may not authorize operation throughout the entire geographic area or spectrum identified on the hardcopy version. To view the specific geographic area and spectrum authorized by this license, refer to the Spectrum and Market Area information under the Market Tab of the license record in the Universal Licensing System (ULS). To view the license record, go to the ULS homepage at http://wireless.fcc.gov/uls/index.htm?job=home and select "License Search". Follow the instructions on how to search for license information.

**ULS License** 

## 700 MHz Lower Band (Blocks A, B & E) License - WQJU427 - AT&T Mobility Spectrum LLC

Call Sign WQJU427 Radio Service WY - 700 MHz Lower Band

(Blocks A, B & E)

Status Active Auth Type Regular

**Rural Service Provider Bidding Credit** 

Is the Applicant seeking a Rural Service Provider (RSP)

bidding credit?

**Reserved Spectrum** 

Reserved Spectrum

Market

Market CMA006 - Boston-Lowell-Brockton- Channel Block B

Lawrence-Haverhill, MA-NH

Submarket 0 Associated 000704.000000000-

Frequencies 000710.00000000 (MHz) 000734.000000000-

000740.00000000

**Dates** 

Grant 01/06/2009 Expiration 06/13/2019

Effective 06/08/2017 Cancellation

**Buildout Deadlines** 

1st 12/13/2016 2nd 06/13/2019

**Notification Dates** 

1st 10/30/2012 2nd 10/30/2012

Licensee

FRN 0014980726 Type Limited Liability Company

Licensee

AT&T Mobility Spectrum LLC P:(855)699-7073
208 S Akard St., RM 1016 F:(214)746-6410
Dallas, TX 75202 E:FCCMW@att.com

ATTN Leslie Wilson

**Contact** 

AT&T Mobility LLC P:(202)457-2055
Michael P Goggin F:(202)457-3073

1120 20th Street, NW - Suite 1000 E:michael.p.goggin@att.com

Washington, DC 20036 ATTN Michael P. Goggin

**Ownership and Qualifications** 

Radio Service Type Mobile

2/22/2018

Regulatory Status Common Carrier Interconnected Yes

#### **Alien Ownership**

The Applicant answered "No" to each of the Alien Ownership questions.

#### **Basic Qualifications**

The Applicant answered "No" to each of the Basic Qualification questions.

#### **Tribal Land Bidding Credits**

This license did not have tribal land bidding credits.

**Demographics** 

Race

Ethnicity Gender

#### REFERENCE COPY

This is not an official FCC license. It is a record of public information contained in the FCC's licensing database on the date that this reference copy was generated. In cases where FCC rules require the presentation, posting, or display of an FCC license, this document may not be used in place of an official FCC license.



## **Federal Communications Commission**

#### **Wireless Telecommunications Bureau**

#### RADIO STATION AUTHORIZATION

LICENSEE: AT&T MOBILITY SPECTRUM LLC

ATTN: LESLIE WILSON AT&T MOBILITY SPECTRUM LLC 208 S AKARD ST., RM 1016 DALLAS, TX 75202

<b>Call Sign</b> WQJU427	File Number		
Radio Service			
WY - 700 MHz Lower Band (Blocks A,			
B & E)			

FCC Registration Number (FRN): 0014980726

<b>Grant Date</b> 01-06-2009	Effective Date 06-08-2017	Expiration Date 06-13-2019	Print Date		
Market Number CMA006	Chann	Channel Block B			
	Market Name Boston-Lowell-Brockton-Lawrenc				
<b>1st Build-out Date</b> 12-13-2016	2nd Build-out Date 06-13-2019	3rd Build-out Date	4th Build-out Date		

#### Waivers/Conditions:

If the facilities authorized herein are used to provide broadcast operations, whether exclusively or in combination with other services, the licensee must seek renewal of the license either within eight years from the commencement of the broadcast service or within the term of the license had the broadcast service not been provided, whichever period is shorter in length. See 47 CFR §27.13(b).

This license is subject to compliance with the conditions set forth in the Commission's Order of Modification, WT Docket No. 12-69, DA 14-43, released January 16, 2014.

#### **Conditions:**

Pursuant to §309(h) of the Communications Act of 1934, as amended, 47 U.S.C. §309(h), this license is subject to the following conditions: This license shall not vest in the licensee any right to operate the station nor any right in the use of the frequencies designated in the license beyond the term thereof nor in any other manner than authorized herein. Neither the license nor the right granted thereunder shall be assigned or otherwise transferred in violation of the Communications Act of 1934, as amended. See 47 U.S.C. § 310(d). This license is subject in terms to the right of use or control conferred by §706 of the Communications Act of 1934, as amended. See 47 U.S.C. §606.

This license may not authorize operation throughout the entire geographic area or spectrum identified on the hardcopy version. To view the specific geographic area and spectrum authorized by this license, refer to the Spectrum and Market Area information under the Market Tab of the license record in the Universal Licensing System (ULS). To view the license record, go to the ULS homepage at http://wireless.fcc.gov/uls/index.htm?job=home and select "License Search". Follow the instructions on how to search for license information.

**ULS License** 

## 700 MHz Lower Band (Blocks C, D) License - WPWU950 - AT&T Mobility **Spectrum LLC**

Call Sign **WPWU950** Radio Service WZ - 700 MHz Lower Band

(Blocks C, D)

Status Active Auth Type Regular

**Rural Service Provider Bidding Credit** 

Is the Applicant seeking a Rural Service Provider (RSP)

bidding credit?

**Reserved Spectrum** 

Reserved Spectrum

**Market** 

Market CMA006 - Boston-Lowell-Brockton- Channel Block C

Lawrence-Haverhill, MA-NH

000710.000000000-Submarket 0 Associated

Frequencies 000716.00000000 000740.000000000-(MHz)

000746.00000000

**Dates** 

Grant 01/24/2003 Expiration 06/13/2019

Effective 06/08/2017 Cancellation

**Buildout Deadlines** 

06/13/2019 2nd

**Notification Dates** 

1st 2nd

Licensee

FRN 0014980726 Limited Liability Company Type

Licensee

AT&T Mobility Spectrum LLC P:(855)699-7073 208 S Akard St., RM 1016 F:(214)746-6410 Dallas, TX 75202 E:FCCMW@att.com

ATTN Leslie Wilson

**Contact** 

AT&T Mobility LLC P:(202)457-2055 Michael P Goggin F:(202)457-3073

1120 20th Street, NW - Suite 1000 E:michael.p.goggin@att.com

Washington, DC 20036 ATTN Michael P. Goggin

**Ownership and Qualifications** 

Radio Service Type Fixed, Mobile, Radio Location

2/22/2018

Regulatory Status Common Carrier, Non-Common

Interconnected

Yes

Carrier, Private

Comm

#### **Alien Ownership**

The Applicant answered "No" to each of the Alien Ownership questions.

#### **Basic Qualifications**

The Applicant answered "No" to each of the Basic Qualification questions.

#### **Tribal Land Bidding Credits**

This license did not have tribal land bidding credits.

**Demographics** 

Race

Gender Ethnicity

#### REFERENCE COPY

This is not an official FCC license. It is a record of public information contained in the FCC's licensing database on the date that this reference copy was generated. In cases where FCC rules require the presentation, posting, or display of an FCC license, this document may not be used in place of an official FCC license.



### **Federal Communications Commission**

#### **Wireless Telecommunications Bureau**

#### RADIO STATION AUTHORIZATION

LICENSEE: AT&T MOBILITY SPECTRUM LLC

ATTN: LESLIE WILSON AT&T MOBILITY SPECTRUM LLC 208 S AKARD ST., RM 1016 DALLAS, TX 75202

<b>Call Sign</b> WPWU950	File Number			
Radio Service				
WZ - 700 MHz Lower Band (Blocks C,				
D)				

FCC Registration Number (FRN): 0014980726

<b>Grant Date</b> 01-24-2003	Effective Date 06-08-2017	Expiration Date 06-13-2019	Print Date
Market Number CMA006	Chann	el Block	Sub-Market Designator
	Market Boston-Lowell-Br		
1st Build-out Date 06-13-2019	2nd Build-out Date	3rd Build-out Date	4th Build-out Date

#### Waivers/Conditions:

If the facilities authorized herein are used to provide broadcast operations, whether exclusively or in combination with other services, the licensee must seek renewal of the license either within eight years from the commencement of the broadcast service or within the term of the license had the broadcast service not been provided, whichever period is shorter in length. See 47 CFR §27.13(b).

Operation of the facilities authorized herein, are subject to the condition that harmful interference may not be caused to, but must be accepted from UHF TV transmitters in Canada and Mexico as identified in existing and any future agreements with those countries.

#### **Conditions:**

Pursuant to §309(h) of the Communications Act of 1934, as amended, 47 U.S.C. §309(h), this license is subject to the following conditions: This license shall not vest in the licensee any right to operate the station nor any right in the use of the frequencies designated in the license beyond the term thereof nor in any other manner than authorized herein. Neither the license nor the right granted thereunder shall be assigned or otherwise transferred in violation of the Communications Act of 1934, as amended. See 47 U.S.C. § 310(d). This license is subject in terms to the right of use or control conferred by §706 of the Communications Act of 1934, as amended. See 47 U.S.C. §606.

This license may not authorize operation throughout the entire geographic area or spectrum identified on the hardcopy version. To view the specific geographic area and spectrum authorized by this license, refer to the Spectrum and Market Area information under the Market Tab of the license record in the Universal Licensing System (ULS). To view the license record, go to the ULS homepage at http://wireless.fcc.gov/uls/index.htm?job=home and select "License Search". Follow the instructions on how to search for license information.

Licensee Name: AT&T MOBILITY SPECTRUM LLC

Call Sign: WPWU950 File Number: Print Date:

This license is subject to compliance with the conditions set forth in the Commission's Order of Modification, WT Docket No. 12-69, DA 14-43, released January 16, 2014.

**ULS License** 

## Cellular License - KNKA226 - AT&T Mobility Spectrum LLC

Call Sign KNKA226 Radio Service CL - Cellular Status Active Auth Type Regular

Market

Market CMA006 - Boston-Lowell-Brockton- Channel Block A

Lawrence-Haverhill, MA-NH

Submarket 0 Phase 2

**Dates** 

Grant 09/09/2014 Expiration 10/01/2024

Effective 06/08/2017 Cancellation

**Five Year Buildout Date** 

06/28/1999

**Control Points** 

2 100 LOWDER BROOK DR, NORFOLK, WESTWOOD, MA

P: (617)462-7094

Licensee

FRN 0014980726 Type Limited Liability Company

Licensee

AT&T Mobility Spectrum LLC P:(855)699-7073
208 S Akard St., RM 1016 F:(214)746-6410
Dallas, TX 75202 E:FCCMW@att.com

ATTN Leslie Wilson

Contact

AT&T Mobility LLC P:(202)457-2055 Michael P Goggin F:(202)457-3073

1120 20th Street, NW - Suite 1000 E:michael.p.goggin@att.com

Washington, DC 20036 ATTN Michael P. Goggin

**Ownership and Qualifications** 

Radio Service Type Mobile

Regulatory Status Common Carrier Interconnected Yes

**Alien Ownership** 

The Applicant answered "No" to each of the Alien Ownership questions.

**Basic Qualifications** 

The Applicant answered "No" to each of the Basic Qualification questions.

**Demographics** 

Race

Ethnicity Gender

**ULS License** 

## AWS-3 (1695-1710 MHz, 1755-1780 MHz, and 2155-2180 MHz) License - WOVN675 - AT&T Wireless Services 3 LLC

WQVN675 Radio Service AT - AWS-3 (1695-1710 MHz, Call Sign

1755-1780 MHz, and 2155-2180

MHz)

J

Status Active Auth Type Regular

**Rural Service Provider Bidding Credit** 

Is the Applicant seeking a Rural Service Provider (RSP)

bidding credit?

**Reserved Spectrum** 

Reserved Spectrum

Market

Market BEA003 - Boston-Worcester-

Channel Block Lawrence-Lowell-Brockton, MA-NH-

RI-VT

Submarket

Associated Frequencies (MHz)

001770.00000000-001780.00000000 002170.00000000-002180.00000000

**Dates** 

Grant 04/08/2015 Expiration 04/08/2027

Effective 10/21/2017 Cancellation

**Buildout Deadlines** 

04/08/2021 2nd 04/08/2027 1st

**Notification Dates** 

1st 2nd

Licensee

FRN 0023910920 Type Limited Liability Company

Licensee

AT&T Wireless Services 3 LLC P:(855)699-7073 208 S Akard St., RM 1016 F:(214)746-6410 Dallas, TX 75202 E:FCCMW@att.com

ATTN Leslie Wilson

**Contact** 

AT&T MOBILITY LLC P:(202)457-2055 Michael P Goggin F:(202)457-3073

1120 20th Street, NW - Suite 1000 E:michael.p.goggin@att.com

Washington, DC 20036 ATTN Michael P. Goggin

**Ownership and Qualifications** 

2/22/2018 ULS License - AWS-3 (1695-1710 MHz, 1755-1780 MHz, and 2155-2180 MHz) License - WQVN675 - AT&T Wireless Services 3 LLC

Radio Service Type Mobile

Regulatory Status Common Carrier, Interconnected Yes

Non-Common

Carrier

#### **Alien Ownership**

The Applicant answered "No" to each of the Alien Ownership questions.

#### **Basic Qualifications**

The Applicant answered "No" to each of the Basic Qualification questions.

#### **Tribal Land Bidding Credits**

This license did not have tribal land bidding credits.

**Demographics** 

Race

Ethnicity Gender

#### REFERENCE COPY

This is not an official FCC license. It is a record of public information contained in the FCC's licensing database on the date that this reference copy was generated. In cases where FCC rules require the presentation, posting, or display of an FCC license, this document may not be used in place of an official FCC license.



### **Federal Communications Commission**

#### **Wireless Telecommunications Bureau**

#### RADIO STATION AUTHORIZATION

LICENSEE: AT&T WIRELESS SERVICES 3 LLC

ATTN: LESLIE WILSON AT&T WIRELESS SERVICES 3 LLC 208 S AKARD ST., RM 1016 DALLAS, TX 75202

<b>Call Sign</b> WQVN675	File Number	
Radio Service		
AT - AWS-3 (1695-1710 MHz,		
1755-1780 MHz, and 2155-2180 MHz)		

FCC Registration Number (FRN): 0023910920

<b>Grant Date</b> 04-08-2015	Effective Date 10-21-2017	Expiration Date 04-08-2027	Print Date	
Market Number BEA003	Chanr	Channel Block Sub		
Market Name Boston-Worcester-Lawrence-Lowe				
<b>1st Build-out Date</b> 04-08-2021	<b>2nd Build-out Date</b> 04-08-2027	3rd Build-out Date	e 4th Build-out Date	

#### Waivers/Conditions:

**NONE** 

#### **Conditions:**

Pursuant to §309(h) of the Communications Act of 1934, as amended, 47 U.S.C. §309(h), this license is subject to the following conditions: This license shall not vest in the licensee any right to operate the station nor any right in the use of the frequencies designated in the license beyond the term thereof nor in any other manner than authorized herein. Neither the license nor the right granted thereunder shall be assigned or otherwise transferred in violation of the Communications Act of 1934, as amended. See 47 U.S.C. § 310(d). This license is subject in terms to the right of use or control conferred by §706 of the Communications Act of 1934, as amended. See 47 U.S.C. §606.

This license may not authorize operation throughout the entire geographic area or spectrum identified on the hardcopy version. To view the specific geographic area and spectrum authorized by this license, refer to the Spectrum and Market Area information under the Market Tab of the license record in the Universal Licensing System (ULS). To view the license record, go to the ULS homepage at http://wireless.fcc.gov/uls/index.htm?job=home and select "License Search". Follow the instructions on how to search for license information.

**ULS License** 

## Wireless Communications Service License - KNLB210 - New Cingular Wireless PCS, LLC

This license has pending applications: 0007815701

Call Sign KNLB210 Radio Service WS - Wireless Communications

Service

Status Active Auth Type Regular

**Rural Service Provider Bidding Credit** 

Is the Applicant seeking a Rural Service Provider (RSP)

bidding credit?

**Reserved Spectrum** 

Reserved Spectrum

Market

MEA001 - Boston Market Channel Block Α

Submarket 002305.000000000-0 Associated 002310.00000000 Frequencies

002350.00000000-(MHz)

002355.00000000

**Dates** 

09/27/2010 Expiration 07/21/2017 Grant

Effective 07/21/2017 Cancellation

**Buildout Deadlines** 

1st 03/13/2017 2nd 09/13/2019

**Notification Dates** 

03/03/2017 2nd 1st

Licensee

FRN 0003291192 Type Limited Liability Company

Licensee

New Cingular Wireless PCS, LLC P:(855)699-7073 208 S. Akard St., RM 1016 F:(214)746-6410 Dallas, TX 75202 E:FCCMW@att.com

ATTN Leslie A. Wilson

**Contact** 

P:(202)457-2055 AT&T Mobility LLC F:(202)457-3073

1120 20th Street, NW - Suite 1000 E:michael.p.goggin@att.com

Washington, DC 20036 ATTN Michael P. Goggin

**Ownership and Qualifications** 

Radio Service Type

Regulatory Status

Interconnected

#### **Alien Ownership**

The Applicant answered "No" to each of the Alien Ownership questions.

#### **Basic Qualifications**

The Applicant answered "No" to each of the Basic Qualification questions.

#### **Tribal Land Bidding Credits**

This license did not have tribal land bidding credits.

**Demographics** 

Race

Ethnicity Gender

#### REFERENCE COPY

This is not an official FCC license. It is a record of public information contained in the FCC's licensing database on the date that this reference copy was generated. In cases where FCC rules require the presentation, posting, or display of an FCC license, this document may not be used in place of an official FCC license.



### **Federal Communications Commission**

#### **Wireless Telecommunications Bureau**

#### RADIO STATION AUTHORIZATION

LICENSEE: NEW CINGULAR WIRELESS PCS, LLC

ATTN: LESLIE A. WILSON NEW CINGULAR WIRELESS PCS, LLC 208 S. AKARD ST., RM 1016 DALLAS, TX 75202

<b>Call Sign</b> KNLB210	File Number
Radio	Service
WS - Wireless Com	munications Service

FCC Registration Number (FRN): 0003291192

<b>Grant Date</b> 09-27-2010	Effective Date 07-21-2017	Expiration Date 07-21-2017	Print Date
<b>Market Number</b> MEA001	Chann	el Block A	Sub-Market Designator
	Market Bos		
<b>1st Build-out Date</b> 03-13-2017	2nd Build-out Date 09-13-2019	3rd Build-out Date	4th Build-out Date

#### Waivers/Conditions:

License renewal granted on a conditional basis, subject to the outcome of FCC proceeding WT Docket No. 10-112 (see FCC 10-86, paras. 113 and 126).

This authorization is subject to the condition that, in the event that systems using the same frequencies as granted herein are authorized in an adjacent foreign territory (Canada/Mexico), future coordination of any base station transmitters shall be required to eliminate any harmful interference to operations in the adjacent foreign territory and to ensure continuance of equal access to the frequencies by both countries.

#### **Conditions:**

Pursuant to §309(h) of the Communications Act of 1934, as amended, 47 U.S.C. §309(h), this license is subject to the following conditions: This license shall not vest in the licensee any right to operate the station nor any right in the use of the frequencies designated in the license beyond the term thereof nor in any other manner than authorized herein. Neither the license nor the right granted thereunder shall be assigned or otherwise transferred in violation of the Communications Act of 1934, as amended. See 47 U.S.C. § 310(d). This license is subject in terms to the right of use or control conferred by §706 of the Communications Act of 1934, as amended. See 47 U.S.C. §606.

This license may not authorize operation throughout the entire geographic area or spectrum identified on the hardcopy version. To view the specific geographic area and spectrum authorized by this license, refer to the Spectrum and Market Area information under the Market Tab of the license record in the Universal Licensing System (ULS). To view the license record, go to the ULS homepage at http://wireless.fcc.gov/uls/index.htm?job=home and select "License Search". Follow the instructions on how to search for license information.

Licensee Name: NEW CINGULAR WIRELESS PCS, LLC

Call Sign: KNLB210 File Number: Print Date:

This authorization is subject to the condition that the remaining balance of the winning bid amount will be paid in accordance with Part 1 of the Commission's rules, 47 C.F.R. Part 1.

License renewal is granted on a conditional basis, subject to the outcome of FCC proceeding WT Docket No. 10-112 (see FCC 10-86, paras. 113 and 126).

Pursuant to WCS Order on Reconsideration, FCC 12-130, in order to obtain a renewal expectancy at the 7/21/17 renewal deadline, a licensee must, for each license area, certify that it has maintained, or exceeded, the level of coverage demonstrated for that license area at the 3/13/2017 construction deadline.

**ULS Application** 

## Wireless Communications Service - 0007815701 - New Cingular Wireless PCS, LLC

File Number 0007815701 Radio Service WS - Wireless Communications

Service

Call Sign KNLB210 **Application** 

Status

2 - Pending

06/16/2017

No

**General Information** 

Application Purpose

RO - Renewal Only

**Existing Radio** 

Receipt Date

**Entered Date** 

Service

Authorization

Type

**Emergency STA** Regular

06/15/2017

06/15/2017 Requested

**Expiration Date** 

Action Date

Waiver No Number of Rules **Attachments** Yes Grandfathered

**Privileges** 

Application Fee No

Exempt

Major Request

Regulatory Fee

Exempt

**Market Data** 

Market MEA001 - Boston Channel Block Α

Submarket Designator

Associated Frequencies (MHz)

002305.00000000-002310.00000000 002350.00000000-002355.00000000

**Applicant Information** 

0003291192 FRN Type Limited Liability Company

New Cingular Wireless PCS, LLC Name

208 S. Akard St., RM 1016

Dallas, TX 75202 ATTN Leslie A. Wilson P:(855)699-7073

F:(214)746-6410 E:FCCMW@att.com

FRN of Real Party Real Party in Interest in Interest

**Contact Information** 

AT&T Mobility LLC P:(202)457-2055 Name F:(202)457-3073

> 1120 20th Street, NW - Suite 1000 E:michael.p.goggin@att.com

Washington, DC 20036 ATTN Michael P. Goggin

## Reference Copy Only. Do Not Mail to the FCC as an Application.

Submitted: 06/15/2017 at 12:19:23 File Number: 0007815701

FCC 601 Main Form

# FCC Application for Radio Service Authorization: Wireless Telecommunications Bureau Public Safety and Homeland Security Bureau

Approved by OMB 3060 - 0798 See instructions for public burden estimate

1) [	Radio Service Code:	1a) Existing Radio Service Code:		·
	ws			
Gen	eral Information			
2)	(Select only one) (RO)  NE - New RO - Renewal Only  MD - Modification AM - Amendment CA - Cancellation of Lie		NT - Required Not EX - Requests for RL – Registered L	Extension of Time
3a)	If this application is for a $\underline{\mathbf{D}}$ evelopmental Authorization (STA), enter the code and attach enter ' $\underline{\mathbf{N}}$ ' (Not Applicable).			( <b>N</b> ) <u>D M S <b>N</b></u> /A
3b)	If this application is for Special Temporary Author Refer to Rule 1.915 for an explanation of situation		'; otherwise enter 'N'.	( ) <u>Y</u> es <u>N</u> o
4)	If this application is for an Amendment or Without on file with the FCC.	drawal, enter the file number of the pending	g application currently	File Number
5)	If this application is for a Modification, Renewa License, or Administrative Update, enter the call If this is a request for Registered Location/Link, e	sign of the existing FCC license.		Call Sign KNLB210
6)	If this application is for a New, Amendment, authorization expiration date (this item is optional)		enter the requested	MM DD /
7)	Is this application "major" as defined in §1.929 applicable radio service rules found in Parts 22 applies to certain site-specific applications. See	and 90 of the Commission's Rules? (NOT	E: This question only	( <u>)Y</u> es <u>N</u> o
8)	Are attachments (other than associated schedule	es) being filed with this application?		(γ) <u>Y</u> es <u>N</u> o

Fees. Waivers, and Exemptions

rees, waivers, and Exemptions	
9) Is the Applicant exempt from FCC application fees?	( <b>N</b> ) <u>Y</u> es <u>N</u> o
10) Is the Applicant exempt from FCC regulatory fees?	( <b>N</b> ) <u>Y</u> es <u>N</u> o
11a) Does this application include a request for a Waiver of the Commission's Rule(s)?  If 'Yes', attach an exhibit providing rule number(s) and explaining circumstances.	( <sub>N</sub> ) <u>Y</u> es <u>N</u> o
11b) If 11a is 'Y', enter the number of rule sections involved.	Number of Rule Section(s):
12) Are the frequencies or parameters requested in this filing covered by grandfathered privileges, previously approved by waiver, or functionally integrated with an existing station?	( ) <u>Y</u> es <u>N</u> o

Applicant Information								
13) FCC Registration Number (FRN): 0003291192								
14) Applicant/Licensee Legal Entity Type: (Select On ( ) Individual ( )Unincorporated Association		rust	( )(	Government	Entity ( )0	Corporatio	n ( <b>X</b> )Limit	ed Liability Compan
( ) General Partnership ( ) Limited Partnership	ship (	) Li	mited L	iability Partn	ership (	) Conso	rtium	
( ) Other:		,		,		,		
15) If the Licensee name is being updated, is the up								( <u>)Y</u> es <u>N</u> o
to another party and for which proper Commis provided?	ssion appr	oval ha	as not	been receive	ed or proper n	otification	not	
16) First Name (if individual):		MI:	Last Na	ame:				Suffix:
17) Legal Entity Name (if other than individual):								
New Cingular Wireless PCS, LLC								
18) Attention To:								
Leslie A. Wilson								
19) P.O. Box:	And/O	20)	Street A	Address:				
		2	208 S.	Akard St.,	RM 1016			
21) City:					22) State:	2	23) Zip Code:	
Dallas			ı		TX		75202	
24) Telephone Number:				25) FAX:				
(855)699-7073				(214)74	16-6410			
26) E-Mail Address:								
FCCMW@att.com	-							
7) Demographics (Optional):								
Race: ( )American Indian or Alaska Native	Ethni (	-	nic or La	atino		Gende ( )N	er: Male	
( )Asian	(	)Not His	spanic o	or Latino		( )F	emale	
( )Black or African-American								
( )Native Hawaiian or Other Pacific Islander								
( )White								
,								
eal Party in Interest 28) Name of Real Party in Interest of Applicant (If diff Applicant):	ferent from	1	:	29) FCC Reg	gistration Numb	er (FRN)	of Real Party i	n Interest:
Contact Information (If different from the Applicant)			ı					
) Check here if same as Applicant.  30) First Name:		MI:	La	st Name:				Suffix:
50) First Name.		IVII.	La	st ivallie.				Guilla.
31) Company Name:		<u> </u>						
AT&T Mobility LLC								
32) Attention To:								
Michael P. Goggin								
33) P.O. Box:	And /Or	· '		ddress: th Street, I	NW - Suite 10	00		
35) City:	I			36) State	e:		37) Zip C	code:
Washington				DC			2003	6
38) Telephone Number:				39) FAX:				
(202)457-2055				(202)45	7-3073			
40) E-Mail Address:								
michael.p.goggin@att.com egulatory Status								
41) This filing is for authorization to provide or use the	e following	type(s	) of rad	io service off	ering (enter all	that apply	):	
( ) <u>C</u> ommon Carrier ( ) <u>N</u> on-Common Carrie	r ( )	<b>P</b> rivate	, interna	al communic	ations ( )E	roadcast	Services	( ) <u>B</u> and <u>M</u> anag

Гуре of	f Radio Service					
42) Th	is filing is for author	rization to provide the	following type(s) of radio serv	rice (choose all that apply):		
( ) <u>F</u>	ixed	( ) <u>M</u> obile	( ) <u>R</u> adiolocation	( ) <u>S</u> atellite (sound)	( ) <u>B</u> roadcast	t Services
43) Do	es the Applicant pro	opose to provide serv	vice interconnected to the publ	ic telephone network?		( <u>)Y</u> es <u>N</u> o
			'Y", provide an attachment onership Questions".)	explaining the circumstances. In	preparing the attach	nment, refer to
			e representative of any foreign	government?		( ) <u>Y</u> es <u>N</u> o
45) Is	the Applicant an alie	en or the representati	ive of an alien?			( ) <u>Y</u> es <u>N</u> o
46) Is	the Applicant a corp	ooration organized un	nder the laws of any foreign go	vernment?		( <u>)Y</u> es <u>N</u> o
				stock is owned of record or voted by or by any corporation organized und		( ) <u>Y</u> es <u>N</u> o gn country?
is own	ed of record or vote		epresentatives, or by a foreign	of which more than one-fourth of the government or representative there		( ) <u>Y</u> es <u>N</u> o
48b) l	f the answer to 47 c	or 48a is 'Y' select one	e of the choices below.			
	The Applicant is e	exempt from the provis	sions of Section 310(b).			
			declaratory ruling if the Applica from the provisions of Section	ant includes in the attachment requ n 310(b).	uired by Item 47 or Itel	m 48a a showing
				foreign ownership, and the applic- leographic coverage area for whice		
	number, the FCC		vailable, release date, and a s	m 48a the citation(s) of the applic statement that there has been no c		
	immediately above	e; or (ii) is an "affiliat	te" of a Licensee or Lessee/S	ts foreign ownership, but is not al Sublessee that received a declarate ation as permitted under the affilial	ory ruling(s) under 47	CFR § 1.990(a)
	Item 48a the citati	tion(s) of the Applican	nt's declaratory ruling(s) by DA	or after August 9, 2013, include in A/FCC number, the FCC Record ci ditions of its ruling and with the Com	itation, if available, rel	
	copy of a petition same radio serv declaratory ruling	for declaratory ruling rice(s) and geograph pursuant to Section	g filed contemporaneously with hic coverage area(s) involve 1.990(a) of the Commission's	ior to August 9, 2013, include in the the Commission to extend the Aperd in the application. Alternativel is Rules, 47 CFR § 1.990(a). Petition (IBFS) (with a copy attached	oplicant's existing rulingly, the Applicant majons for declaratory ru	ng(s) to cover the y request a new
	Item 47 or Item 4 date, and a state Commission's Ru	18a the citation(s) of a ement that the Appl ules. The Applicant m	the applicable declaratory ruli licant is in compliance with	purposes of filing this application, ing(s) by DA/FCC number, the FCC the terms and conditions of the n of compliance signed by the names 47 or 48a, as applicable.	C Record citation, if a named affiliate's ruli	available, release ing and with the
			claratory ruling approving its aneously with the Commission	foreign ownership and is requestin	ng a declaratory rulin	g under 47 CFR
	Commission pursu		90(a). Petitions for declaratory	copy of the petition for declaratory r y ruling may be filed electronically		

Basic	Qualification	Questions
Dasic	Qualification	QUESTIONS

49) Has the Applicant or any party to this application had any FCC station authorization, license or construction permit revoked or had any application for an initial, modification or renewal of FCC station authorization, license, or construction permit denied by the Commission?	(	) <u>Y</u> es	<u>N</u> o
50) Has the Applicant or any party to this application, or any party directly or indirectly controlling the Applicant, ever been convicted of a felony by any state or federal court?	(	) <u>Y</u> es	<u><b>N</b></u> o
51) Has any court finally adjudged the Applicant or any party directly or indirectly controlling the Applicant guilty of unlawfully monopolizing or attempting unlawfully to monopolize radio communication, directly or indirectly, through control of manufacture or sale of radio apparatus, exclusive traffic arrangement, or any other means or unfair methods of competition?  If the answer to any of 49-51 is 'Y', attach an exhibit explaining the circumstances.	(	) <u>Y</u> es	<u>N</u> o

#### Aeronautical Advisory Station (Unicom) Certification

52) ( ) I certify that the station will be located on property of the airport to be served, and, in cases where the airport does not have a control tower, RCO, or FAA flight service station, that I have notified the owner of the airport and all aviation service organizations located at the airport within ten days prior to application.

#### Broadband Radio Service and Educational Broadband Service Cable Cross-Ownership

53a) Will the requested facilities be used to provide multichannel video programming service?	(	) <u>Y</u> es	<u>N</u> o
53b) If the answer to question 53a is 'Y', does the Applicant operate, control or have an attributable interest (as defined in 47 CFR § 27.1202) in a cable television system whose franchise area is located within the geographic service area of the requested facilities?	(	) <u>Y</u> es	<u>N</u> o
Note: If the answer to question 53b is 'Y', attach an exhibit explaining how the Applicant complies with 47 CFR § 27.1202 or justify waiver of that rule. If a waiver of the Commission Rule(s) is being requested, them 11a must be answered 'Y'	ing a		

#### Broadband Radio Service and Educational Broadband Service (Part 27)

54) (For EBS only) Does the Applicant comply with the programming requirements contained in 47 CFR § 27.1203?	(	) <u>Y</u> es	<u>N</u> o
<b>Note:</b> If the answer to item 54 is 'N', attach an exhibit explaining how the Applicant complies with 47 CFR § 27.1203 of the Commisor justifying a waiver of that rule. If a waiver of the Commission Rule(s) is being requested, Item 11a must be answered 'Y'.	ssion's	s Rules	
55) (For BRS and EBS) Does the Applicant comply with 47 CFR §§ 27.50, 27.55, and 27.1221?	(	) <u><b>Y</b></u> es	<u>N</u> o
Note: If the answer to item 55 is 'N', attach an exhibit justifying a waiver of that rule(s). If a waiver of the Commission Rule(s) is better 11a must be answered 'Y'	ing re	queste	d,

#### For Applicants Who Participated in an Auction

bb) is the Applicant a qualifying rural wireless partnership or a member of a qualifying rural wireless partnership?	(	) <u>¥</u> es	<u>N</u> O
Note: If the answer to item 56 is 'Y', attach an exhibit listing all members of the qualifying rural wireless partnership, including their FR	RN nu	mbers	<b>3</b> .

#### **General Certification Statements**

- 1) The Applicant waives any claim to the use of any particular frequency or of the electromagnetic spectrum as against the regulatory power of the United States because of the previous use of the same, whether by license or otherwise, and requests an authorization in accordance with this application.
- 2) The Applicant certifies that grant of this application would not cause the Applicant to be in violation of any pertinent cross-ownership or attribution rules.\*
  \*If the Applicant has sought a waiver of any such rule in connection with this application, it may make this certification subject to the outcome of the waiver request.
- 3) The Applicant certifies that all statements made in this application and in the exhibits, attachments, or documents incorporated by reference are material, are part of this application, and are true, complete, correct, and made in good faith.
- 4) The Applicant certifies that neither the Applicant nor any other party to the application is subject to a denial of Federal benefits pursuant to § 5301 of the Anti-Drug Abuse Act of 1988, 21 U.S.C. § 862, because of a conviction for possession or distribution of a controlled substance. This certification does not apply to applications filed in services exempted under § 1.2002(c) of the rules, 47 CFR § 1.2002(c). See 47 CFR § 1.2002(b) for the definition of "party to the application" as used in this
- 5) The Applicant certifies that it either (1) has current required ownership data on file with the Commission, (2) is filing updated ownership data simultaneously with this application, or (3) is not required to file ownership data under the Commission's Rules.
- 6) The Applicant certifies that the facilities, operations, and transmitters for which this authorization is hereby requested are either: (1) categorically excluded from routine environmental evaluation for RF exposure as set forth in 47 CFR § 1.1307(b); or, (2) have been found not to cause human exposure to levels of radiofrequency radiation in excess of the limits specified in 47 CFR §§ 1.1310 and 2.1093; or, (3) are the subject of one or more Environmental Assessments filed with the Commission.
- 7) The Applicant certifies that it has reviewed the appropriate Commission Rules defining eligibility to hold the requested license(s), and is eligible to hold the requested license(s).
- 8) The Applicant certifies that it is not in default on any payment for Commission licenses and that it is not delinquent on any non-tax debt owed to any federal agency.
- 9) The Applicant certifies that the Applicant and all of the related individuals and entities required to be disclosed on this application and FCC Form 602 (FCC Ownership Disclosure Information for the Wireless Telecommunications Services) are not person(s) who have been, for reasons of national security, barred by any agency of the Federal Government from bidding on a contract, participating in an auction, or receiving a grant. This certification applies only to applications for licenses for spectrum that is required by Sections 6103, 6401-6403 of the Middle Class Tax Relief and Job Creation Act of 2012, codified at 47 U.S.C. §§ 309, 1413, 1451-1452, to be assigned by a system of competitive bidding under 47 U.S.C. § 309(j).

#### Signature

57) Typed or Printed Name of Party Authorized to Sign First Name: MI: Suffix: Last Name: Dave Cundiff 58) Title: Vice President - PO/M&P Signature: 59) Date: Dave Cundiff 06/15/2017 FAILURE TO SIGN THIS APPLICATION MAY RESULT IN DISMISSAL OF THE APPLICATION AND FORFEITURE OF ANY FEES PAID. Upon grant of this license application, the Licensee may be subject to certain construction or coverage requirements. Failure to meet the construction or coverage requirements will result in termination of the license. Consult appropriate FCC regulations to determine the construction or coverage requirements that apply to the type of license requested in this application. WILLFUL FALSE STATEMENTS MADE ON THIS FORM OR ANY ATTACHMENTS ARE PUNISHABLE BY FINE AND/OR IMPRISONMENT (U.S. Code, Title 18, § 1001) AND/OR REVOCATION OF ANY STATION LICENSE OR CONSTRUCTION PERMIT (U.S. Code, Title 47, § 312(a)(1)), AND/OR FORFEITURE (U.S. Code, Title 47, § 503).

## Attachment(s):

Туре	Description	Date Entered
0	SUBSTANTIAL SERVICE SHOWING	06/15/2017

**ULS License** 

# Wireless Communications Service License - KNLB200 - New Cingular Wireless PCS, LLC

M This license has pending applications: 0007815643

Call Sign KNLB200 Radio Service WS - Wireless Communications

Service

Status Active Auth Type Regular

**Rural Service Provider Bidding Credit** 

Is the Applicant seeking a Rural Service Provider (RSP)

bidding credit?

**Reserved Spectrum** 

Reserved Spectrum

Market

Market MEA001 - Boston Channel Block B

Submarket 0 Associated 002310.000000000-Frequencies 002315.00000000

(MHz) 002355.00000000-002360.00000000

**Dates** 

Grant 09/27/2010 Expiration 07/21/2017

Effective 07/21/2017 Cancellation

**Buildout Deadlines** 

1st 03/13/2017 2nd 09/13/2019

**Notification Dates** 

1st 03/03/2017 2nd

Licensee

FRN 0003291192 Type Limited Liability Company

Licensee

 New Cingular Wireless PCS, LLC
 P:(855)699-7073

 208 S. Akard St., RM 1016
 F:(214)746-6410

 Dallas, TX 75202
 E:FCCMW@att.com

ATTN Leslie A. Wilson

**Contact** 

AT&T Mobility LLC P:(202)457-2055 F:(202)457-3073

1120 20th Street, NW - Suite 1000 E:michael.p.goggin@att.com

Washington, DC 20036 ATTN Michael P. Goggin

**Ownership and Qualifications** 

Radio Service Type Fixed, Mobile

2/22/2018

Regulatory Status Common (

Common Carrier, Non-Common Interconnected

Yes

# **Alien Ownership**

The Applicant answered "No" to each of the Alien Ownership questions.

# **Basic Qualifications**

The Applicant answered "No" to each of the Basic Qualification questions.

# **Tribal Land Bidding Credits**

This license did not have tribal land bidding credits.

Carrier

**Demographics** 

Race

Ethnicity Gender

## REFERENCE COPY

This is not an official FCC license. It is a record of public information contained in the FCC's licensing database on the date that this reference copy was generated. In cases where FCC rules require the presentation, posting, or display of an FCC license, this document may not be used in place of an official FCC license.



# **Federal Communications Commission**

# **Wireless Telecommunications Bureau**

# RADIO STATION AUTHORIZATION

LICENSEE: NEW CINGULAR WIRELESS PCS, LLC

ATTN: LESLIE A. WILSON NEW CINGULAR WIRELESS PCS, LLC 208 S. AKARD ST., RM 1016 DALLAS, TX 75202

<b>Call Sign</b> KNLB200	File Number
Radio Service WS - Wireless Communications Service	

FCC Registration Number (FRN): 0003291192

<b>Grant Date</b> 09-27-2010	Effective Date 07-21-2017	_					
Market Number MEA001	Chann	el Block 3	Sub-Market Designator				
	Market Name Boston						
<b>1st Build-out Date</b> 03-13-2017	2nd Build-out Date 09-13-2019	3rd Build-out Date	4th Build-out Date				

# Waivers/Conditions:

License renewal granted on a conditional basis, subject to the outcome of FCC proceeding WT Docket No. 10-112 (see FCC 10-86, paras. 113 and 126).

This authorization is subject to the condition that, in the event that systems using the same frequencies as granted herein are authorized in an adjacent foreign territory (Canada/Mexico), future coordination of any base station transmitters shall be required to eliminate any harmful interference to operations in the adjacent foreign territory and to ensure continuance of equal access to the frequencies by both countries.

## **Conditions:**

Pursuant to §309(h) of the Communications Act of 1934, as amended, 47 U.S.C. §309(h), this license is subject to the following conditions: This license shall not vest in the licensee any right to operate the station nor any right in the use of the frequencies designated in the license beyond the term thereof nor in any other manner than authorized herein. Neither the license nor the right granted thereunder shall be assigned or otherwise transferred in violation of the Communications Act of 1934, as amended. See 47 U.S.C. § 310(d). This license is subject in terms to the right of use or control conferred by §706 of the Communications Act of 1934, as amended. See 47 U.S.C. §606.

This license may not authorize operation throughout the entire geographic area or spectrum identified on the hardcopy version. To view the specific geographic area and spectrum authorized by this license, refer to the Spectrum and Market Area information under the Market Tab of the license record in the Universal Licensing System (ULS). To view the license record, go to the ULS homepage at http://wireless.fcc.gov/uls/index.htm?job=home and select "License Search". Follow the instructions on how to search for license information.

Licensee Name: NEW CINGULAR WIRELESS PCS, LLC

Call Sign: KNLB200 File Number: Print Date:

This authorization is subject to the condition that the remaining balance of the winning bid amount will be paid in accordance with Part 1 of the Commission's rules, 47 C.F.R. Part 1.

Spectrum Lease associated with this license. See Spectrum Leasing Arrangement Letter dated 04/01/2005 and File No. 0001999501.

License renewal is granted on a conditional basis, subject to the outcome of FCC proceeding WT Docket No. 10-112 (see FCC 10-86, paras. 113 and 126).

Pursuant to WCS Order on Reconsideration, FCC 12-130, in order to obtain a renewal expectancy at the 7/21/17 renewal deadline, a licensee must, for each license area, certify that it has maintained, or exceeded, the level of coverage demonstrated for that license area at the 3/13/2017 construction deadline.

**ULS Application** 

# Wireless Communications Service - 0007815643 - New Cingular Wireless PCS, LLC

File Number 0007815643 Radio Service WS - Wireless Communications

Service

Call Sign KNLB200 **Application** 

Status

2 - Pending

**General Information** 

Application Purpose

RO - Renewal Only

**Existing Radio** 

Service

Authorization Regular

Type

Receipt Date 06/15/2017

06/15/2017

**Entered Date** 

Waiver No **Attachments** Yes

Application Fee Exempt

Major Request

**Emergency STA** 

Action Date 06/16/2017

Requested **Expiration Date** 

Number of Rules Grandfathered

**Privileges** 

Regulatory Fee Exempt

No

В

**Market Data** 

MEA001 - Boston Market

No

Submarket Designator

0

Channel Block

Associated Frequencies (MHz)

002310.00000000-002315.00000000 002355.000000000-002360.00000000

**Applicant Information** 

0003291192 FRN

Name New Cingular Wireless PCS, LLC 208 S. Akard St., RM 1016

Dallas, TX 75202

ATTN Leslie A. Wilson

Type

Limited Liability Company

P:(855)699-7073 F:(214)746-6410 E:FCCMW@att.com

Real Party in FRN of Real Party Interest in Interest

**Contact Information** 

AT&T Mobility LLC Name

1120 20th Street, NW - Suite 1000

Washington, DC 20036 ATTN Michael P. Goggin P:(202)457-2055 F:(202)457-3073

E:michael.p.goggin@att.com

# Reference Copy Only. Do Not Mail to the FCC as an Application.

Submitted: 06/15/2017 at 12:06:55 File Number: 0007815643

# FCC 601 Main Form

1) Radio Service Code:

# FCC Application for Radio Service Authorization: Wireless Telecommunications Bureau Public Safety and Homeland Security Bureau

Approved by OMB 3060 - 0798 See instructions for public burden estimate

WS			
General Information			
2) (Select only one) (RO)			
NE - New RO -	Renewal Only AU - A	dministrative Update NT - Re	equired Notifications
MD - Modification RM -	Renewal/Modification WD - V	Vithdrawal of Application EX - Re	equests for Extension of Time
AM - Amendment CA -	Cancellation of License DU - D	uplicate License RL – R	legistered Location/Link

1a) Existing Radio Service Code:

	AM - Amendment CA - Cancellation of License DU - Duplicate License RL – Registered Lo	ocation/Link
3a)	If this application is for a $\underline{\mathbf{D}}$ evelopmental License, De $\underline{\mathbf{m}}$ onstration License, or a $\underline{\mathbf{S}}$ pecial Temporary Authorization (STA), enter the code and attach the required exhibit as described in the instructions. Otherwise enter ' $\underline{\mathbf{N}}$ ' (Not Applicable).	( <b>N</b> ) <u>D M S <b>N</b></u> /A
3b)	If this application is for Special Temporary Authority due to an emergency situation, enter 'Y'; otherwise enter 'N'. Refer to Rule 1.915 for an explanation of situations considered to be an emergency.	( ) <u>Y</u> es <u>N</u> o
4)	If this application is for an Amendment or Withdrawal, enter the file number of the pending application currently on file with the FCC.	File Number
5)	If this application is for a Modification, Renewal Only, Renewal/Modification, Cancellation of License, Duplicate License, or Administrative Update, enter the call sign of the existing FCC license.  If this is a request for Registered Location/Link, enter the FCC call sign assigned to the geographic license.	Call Sign  KNLB200
6)	If this application is for a New, Amendment, Renewal Only, or Renewal/Modification, enter the requested authorization expiration date (this item is optional).	MM DD /
7)	Is this application "major" as defined in §1.929 of the Commission's Rules when read in conjunction with the applicable radio service rules found in Parts 22 and 90 of the Commission's Rules? (NOTE: This question only applies to certain site-specific applications. See the instructions for applicability and full text of §1.929).	( <u>)Y</u> es <u>N</u> o
8)	Are attachments (other than associated schedules) being filed with this application?	( <b>γ</b> ) <u><b>Y</b></u> es <u><b>N</b></u> o

Face Waivers and Evenntians

9) Is the Applicant exempt from FCC application fees?	( N ) <u>Y</u> es <u>N</u> o
10) Is the Applicant exempt from FCC regulatory fees?	( <b>N</b> ) <u>Y</u> es <u>N</u> o
11a) Does this application include a request for a Waiver of the Commission's Rule(s)?  If 'Yes', attach an exhibit providing rule number(s) and explaining circumstances.	( N ) <u>Y</u> es <u>N</u> o
11b) If 11a is 'Y', enter the number of rule sections involved.	Number of Rule Section(s):
12) Are the frequencies or parameters requested in this filing covered by grandfathered privileges, previously approved by waiver, or functionally integrated with an existing station?	( ) <u>Y</u> es <u>N</u> o

Applicant Information									
13) FCC Registration Number (FRN): 0003291192									
14) Applicant/Licensee Legal Entity Type: (Select On ( ) Individual ( )Unincorporated Association		rust	( )(	Government	Entity ( )0	Corporatio	n ( <b>X</b> )Limit	ed Liability Compan	
( ) General Partnership ( ) Limited Partnership	ship (	) Li	mited L	iability Partn	ership (	) Conso	rtium		
( ) Other:		,		,		,			
15) If the Licensee name is being updated, is the up								( <u>)Y</u> es <u>N</u> o	
to another party and for which proper Commis provided?	ssion appr	oval ha	as not	been receive	ed or proper n	otification	not		
16) First Name (if individual):		MI:	Last Na	ame:				Suffix:	
17) Legal Entity Name (if other than individual):									
New Cingular Wireless PCS, LLC									
18) Attention To:									
Leslie A. Wilson									
19) P.O. Box:	And/O	20)	Street A	Address:					
		2	208 S.	Akard St.,	RM 1016				
21) City:					22) State:	2	23) Zip Code:		
Dallas			ı		TX		75202		
24) Telephone Number:				25) FAX:					
(855)699-7073				(214)74	16-6410				
26) E-Mail Address:									
FCCMW@att.com	-								
7) Demographics (Optional):									
Race: ( )American Indian or Alaska Native	Ethni (	-	nic or La	atino			Gender: ( )Male		
( )Asian	(	)Not His	spanic o	or Latino		( )F	emale		
( )Black or African-American									
( )Native Hawaiian or Other Pacific Islander									
( )White									
,									
eal Party in Interest 28) Name of Real Party in Interest of Applicant (If diff Applicant):	ferent from	1	:	29) FCC Reg	gistration Numb	er (FRN)	of Real Party i	n Interest:	
Contact Information (If different from the Applicant)			ı						
) Check here if same as Applicant.  30) First Name:		MI:	La	st Name:				Suffix:	
50) First Name.		IVII.	La	st ivallie.				Guilla.	
31) Company Name:		<u> </u>							
AT&T Mobility LLC									
32) Attention To:									
Michael P. Goggin									
33) P.O. Box:	And /Or	· '		ddress: th Street, I	NW - Suite 10	00			
35) City:	I			36) State	e:		37) Zip C	code:	
Washington				DC			2003	6	
38) Telephone Number:				39) FAX:					
(202)457-2055				(202)45	7-3073				
40) E-Mail Address:									
michael.p.goggin@att.com egulatory Status									
41) This filing is for authorization to provide or use the	e following	type(s	) of rad	io service off	ering (enter all	that apply	):		
( ) <u>C</u> ommon Carrier ( ) <u>N</u> on-Common Carrie	r ( )	<b>P</b> rivate	, interna	al communic	ations ( )E	roadcast	Services	( ) <u>B</u> and <u>M</u> anag	

Гуре of	f Radio Service					
42) Th	is filing is for author	rization to provide the	following type(s) of radio serv	rice (choose all that apply):		
( ) <u>F</u>	ixed	( ) <u>M</u> obile	( ) <u>R</u> adiolocation	( ) <u>S</u> atellite (sound)	( ) <u>B</u> roadcast	t Services
43) Do	es the Applicant pro	opose to provide serv	vice interconnected to the publ	ic telephone network?		( <u>)Y</u> es <u>N</u> o
			'Y", provide an attachment onership Questions".)	explaining the circumstances. In	preparing the attach	nment, refer to
			e representative of any foreign	government?		( ) <u>Y</u> es <u>N</u> o
45) Is	the Applicant an alie	en or the representati	ive of an alien?			( ) <u>Y</u> es <u>N</u> o
46) Is	the Applicant a corp	ooration organized un	nder the laws of any foreign go	vernment?		( <u>)Y</u> es <u>N</u> o
				stock is owned of record or voted by or by any corporation organized und		( ) <u>Y</u> es <u>N</u> o gn country?
is own	ed of record or vote		epresentatives, or by a foreign	of which more than one-fourth of the government or representative there		( ) <u>Y</u> es <u>N</u> o
48b) l	f the answer to 47 c	or 48a is 'Y' select one	e of the choices below.			
	The Applicant is e	exempt from the provis	sions of Section 310(b).			
			declaratory ruling if the Applica from the provisions of Section	ant includes in the attachment requ n 310(b).	uired by Item 47 or Itel	m 48a a showing
				foreign ownership, and the applic- leographic coverage area for whice		
	number, the FCC		vailable, release date, and a s	m 48a the citation(s) of the applic statement that there has been no c		
	immediately above	e; or (ii) is an "affiliat	te" of a Licensee or Lessee/S	ts foreign ownership, but is not al Sublessee that received a declarate ation as permitted under the affilial	ory ruling(s) under 47	CFR § 1.990(a)
	Item 48a the citati	tion(s) of the Applican	nt's declaratory ruling(s) by DA	or after August 9, 2013, include in A/FCC number, the FCC Record ci ditions of its ruling and with the Com	itation, if available, rel	
	copy of a petition same radio serv declaratory ruling	for declaratory ruling rice(s) and geograph pursuant to Section	g filed contemporaneously with hic coverage area(s) involve 1.990(a) of the Commission's	ior to August 9, 2013, include in the the Commission to extend the Aped in the application. Alternativel is Rules, 47 CFR § 1.990(a). Petition (IBFS) (with a copy attached	oplicant's existing rulingly, the Applicant majons for declaratory ru	ng(s) to cover the y request a new
	Item 47 or Item 4 date, and a state Commission's Ru	18a the citation(s) of a ement that the Appl ules. The Applicant m	the applicable declaratory ruli licant is in compliance with	purposes of filing this application, ing(s) by DA/FCC number, the FCC the terms and conditions of the n of compliance signed by the names 47 or 48a, as applicable.	C Record citation, if a named affiliate's ruli	available, release ing and with the
			claratory ruling approving its aneously with the Commission	foreign ownership and is requestin	ng a declaratory rulin	g under 47 CFR
	Commission pursu		90(a). Petitions for declaratory	copy of the petition for declaratory r y ruling may be filed electronically		

Basic	Qualification	Questions
Dasic	Qualification	QUESTIONS

49) Has the Applicant or any party to this application had any FCC station authorization, license or construction permit revoked or had any application for an initial, modification or renewal of FCC station authorization, license, or construction permit denied by the Commission?	(	) <u>Y</u> es	<u>N</u> o
50) Has the Applicant or any party to this application, or any party directly or indirectly controlling the Applicant, ever been convicted of a felony by any state or federal court?	(	) <u>Y</u> es	<u><b>N</b></u> o
51) Has any court finally adjudged the Applicant or any party directly or indirectly controlling the Applicant guilty of unlawfully monopolizing or attempting unlawfully to monopolize radio communication, directly or indirectly, through control of manufacture or sale of radio apparatus, exclusive traffic arrangement, or any other means or unfair methods of competition?  If the answer to any of 49-51 is 'Y', attach an exhibit explaining the circumstances.	(	) <u>Y</u> es	<u>N</u> o

#### Aeronautical Advisory Station (Unicom) Certification

52) ( ) I certify that the station will be located on property of the airport to be served, and, in cases where the airport does not have a control tower, RCO, or FAA flight service station, that I have notified the owner of the airport and all aviation service organizations located at the airport within ten days prior to application.

## Broadband Radio Service and Educational Broadband Service Cable Cross-Ownership

53a) Will the requested facilities be used to provide multichannel video programming service?	(	) <u>Y</u> es	<u>N</u> o
53b) If the answer to question 53a is 'Y', does the Applicant operate, control or have an attributable interest (as defined in 47 CFR § 27.1202) in a cable television system whose franchise area is located within the geographic service area of the requested facilities?	(	) <u>Y</u> es	<u>N</u> o
Note: If the answer to question 53b is 'Y', attach an exhibit explaining how the Applicant complies with 47 CFR § 27.1202 or justif	ying a		

#### Broadband Radio Service and Educational Broadband Service (Part 27)

54) (For EBS only) Does the Applicant comply with the programming requirements contained in 47 CFR § 27.1203?	(	) <u>Y</u> es	<u>N</u> o
<b>Note:</b> If the answer to item 54 is 'N', attach an exhibit explaining how the Applicant complies with 47 CFR § 27.1203 of the Commisor justifying a waiver of that rule. If a waiver of the Commission Rule(s) is being requested, Item 11a must be answered 'Y'.	ssion's	s Rules	
55) (For BRS and EBS) Does the Applicant comply with 47 CFR §§ 27.50, 27.55, and 27.1221?	(	) <u><b>Y</b></u> es	<u>N</u> o
Note: If the answer to item 55 is 'N', attach an exhibit justifying a waiver of that rule(s). If a waiver of the Commission Rule(s) is better 11a must be answered 'Y'	ing re	queste	d,

# For Applicants Who Participated in an Auction

(bb) is the Applicant a qualifying rural wireless partnership or a member of a qualifying rural wireless partnership?	(	) <u>Y</u> es	<u>N</u> O
Note: If the answer to item 56 is 'Y', attach an exhibit listing all members of the qualifying rural wireless partnership, including their FR	N nu	mbers	

# **General Certification Statements**

- 1) The Applicant waives any claim to the use of any particular frequency or of the electromagnetic spectrum as against the regulatory power of the United States because of the previous use of the same, whether by license or otherwise, and requests an authorization in accordance with this application.
- The Applicant certifies that grant of this application would not cause the Applicant to be in violation of any pertinent cross-ownership or attribution rules.\*
  \*If the Applicant has sought a waiver of any such rule in connection with this application, it may make this certification subject to the outcome of the waiver request.
- 3) The Applicant certifies that all statements made in this application and in the exhibits, attachments, or documents incorporated by reference are material, are part of this application, and are true, complete, correct, and made in good faith.
- 4) The Applicant certifies that neither the Applicant nor any other party to the application is subject to a denial of Federal benefits pursuant to § 5301 of the Anti-Drug Abuse Act of 1988, 21 U.S.C. § 862, because of a conviction for possession or distribution of a controlled substance. This certification does not apply to applications filed in services exempted under § 1.2002(c) of the rules, 47 CFR § 1.2002(c). See 47 CFR § 1.2002(b) for the definition of "party to the application" as used in this
- 5) The Applicant certifies that it either (1) has current required ownership data on file with the Commission, (2) is filing updated ownership data simultaneously with this application, or (3) is not required to file ownership data under the Commission's Rules.
- 6) The Applicant certifies that the facilities, operations, and transmitters for which this authorization is hereby requested are either: (1) categorically excluded from routine environmental evaluation for RF exposure as set forth in 47 CFR § 1.1307(b); or, (2) have been found not to cause human exposure to levels of radiofrequency radiation in excess of the limits specified in 47 CFR §§ 1.1310 and 2.1093; or, (3) are the subject of one or more Environmental Assessments filed with the Commission.
- 7) The Applicant certifies that it has reviewed the appropriate Commission Rules defining eligibility to hold the requested license(s), and is eligible to hold the requested license(s).
- 8) The Applicant certifies that it is not in default on any payment for Commission licenses and that it is not delinquent on any non-tax debt owed to any federal agency.
- 9) The Applicant certifies that the Applicant and all of the related individuals and entities required to be disclosed on this application and FCC Form 602 (FCC Ownership Disclosure Information for the Wireless Telecommunications Services) are not person(s) who have been, for reasons of national security, barred by any agency of the Federal Government from bidding on a contract, participating in an auction, or receiving a grant. This certification applies only to applications for licenses for spectrum that is required by Sections 6103, 6401-6403 of the Middle Class Tax Relief and Job Creation Act of 2012, codified at 47 U.S.C. §§ 309, 1413, 1451-1452, to be assigned by a system of competitive bidding under 47 U.S.C. § 309(j).

## Signature

57) Typed or Printed Name of Party Authorized to Sign First Name: MI: Suffix: Last Name: Dave Cundiff 58) Title: Vice President - PO/M&P Signature: 59) Date: Dave Cundiff 06/15/2017 FAILURE TO SIGN THIS APPLICATION MAY RESULT IN DISMISSAL OF THE APPLICATION AND FORFEITURE OF ANY FEES PAID. Upon grant of this license application, the Licensee may be subject to certain construction or coverage requirements. Failure to meet the construction or coverage requirements will result in termination of the license. Consult appropriate FCC regulations to determine the construction or coverage requirements that apply to the type of license requested in this application. WILLFUL FALSE STATEMENTS MADE ON THIS FORM OR ANY ATTACHMENTS ARE PUNISHABLE BY FINE AND/OR IMPRISONMENT (U.S. Code, Title 18, § 1001) AND/OR REVOCATION OF ANY STATION LICENSE OR CONSTRUCTION PERMIT (U.S. Code, Title 47, § 312(a)(1)), AND/OR FORFEITURE (U.S. Code, Title 47, § 503).

# Attachment(s):

Туре	Description	Date Entered
0	SUBSTANTIAL SERVICE SHOWING	06/15/2017

**ULS License** 

# Wireless Communications Service License - WPQL634 - New Cingular Wireless Services, Inc.

This license has pending applications: 0007789910

Call Sign WPQL634 Radio Service WS - Wireless Communications

Service

Status Active Auth Type Regular

**Rural Service Provider Bidding Credit** 

Is the Applicant seeking a Rural Service Provider (RSP)

bidding credit?

**Reserved Spectrum** 

Reserved Spectrum

Market

Market REA001 - Northeast Channel Block C

Submarket 7 Associated 002315.000000000-Frequencies 002320.00000000

(MHz)

Dates

Grant 09/27/2010 Expiration 07/21/2017

Effective 07/06/2017 Cancellation

**Buildout Deadlines** 

1st 2nd 09/13/2021

**Notification Dates** 

1st 2nd

Licensee

FRN 0004122032 Type Corporation

Licensee

 New Cingular Wireless Services, Inc.
 P:(855)699-7073

 208 S. Akard St., RM 1016
 F:(214)746-6410

 Dallas, TX 75202
 E:FCCMW@att.com

ATTN Leslie A. Wilson

**Contact** 

AT&T Mobility LLC P:(202)457-2055 F:(202)457-3074

1120 20th Street, NW E:michael.p.goggin@cingular.com Washington, DC 20036

ATTN Michael P. Goggin

**Ownership and Qualifications** 

Radio Service Type Fixed, Mobile

Regulatory Status Common Carrier Interconnected Yes

# **Alien Ownership**

The Applicant answered "No" to each of the Alien Ownership questions.

# **Basic Qualifications**

The Applicant answered "No" to each of the Basic Qualification questions.

# **Tribal Land Bidding Credits**

This license did not have tribal land bidding credits.

**Demographics** 

Race

Ethnicity Gender

## REFERENCE COPY

This is not an official FCC license. It is a record of public information contained in the FCC's licensing database on the date that this reference copy was generated. In cases where FCC rules require the presentation, posting, or display of an FCC license, this document may not be used in place of an official FCC license.



# **Federal Communications Commission**

# **Wireless Telecommunications Bureau**

# RADIO STATION AUTHORIZATION

LICENSEE: NEW CINGULAR WIRELESS SERVICES, INC.

ATTN: LESLIE A. WILSON NEW CINGULAR WIRELESS SERVICES, INC. 208 S. AKARD ST., RM 1016 DALLAS, TX 75202

<b>Call Sign</b> WPQL634	File Number
Radio	Service
WS - Wireless Com	munications Service

FCC Registration Number (FRN): 0004122032

<b>Grant Date</b> 09-27-2010	<b>Effective Date</b> 07-06-2017	Expiration Date 07-21-2017	e	Print Date			
<b>Market Number</b> REA001	Chann	Channel Block C		rket Designator 7			
Market Name Northeast							
1st Build-out Date	<b>2nd Build-out Date</b> 09-13-2021	3rd Build-out Dat	te 4t	h Build-out Date			

# Waivers/Conditions:

License renewal granted on a conditional basis, subject to the outcome of FCC proceeding WT Docket No. 10-112 (see FCC 10-86, paras. 113 and 126).

This authorization is subject to the condition that, in the event that systems using the same frequencies as granted herein are authorized in an adjacent foreign territory (Canada/Mexico), future coordination of any base station transmitters shall be required to eliminate any harmful interference to operations in the adjacent foreign territory and to ensure continuance of equal access to the frequencies by both countries.

# **Conditions:**

Pursuant to §309(h) of the Communications Act of 1934, as amended, 47 U.S.C. §309(h), this license is subject to the following conditions: This license shall not vest in the licensee any right to operate the station nor any right in the use of the frequencies designated in the license beyond the term thereof nor in any other manner than authorized herein. Neither the license nor the right granted thereunder shall be assigned or otherwise transferred in violation of the Communications Act of 1934, as amended. See 47 U.S.C. § 310(d). This license is subject in terms to the right of use or control conferred by §706 of the Communications Act of 1934, as amended. See 47 U.S.C. §606.

This license may not authorize operation throughout the entire geographic area or spectrum identified on the hardcopy version. To view the specific geographic area and spectrum authorized by this license, refer to the Spectrum and Market Area information under the Market Tab of the license record in the Universal Licensing System (ULS). To view the license record, go to the ULS homepage at http://wireless.fcc.gov/uls/index.htm?job=home and select "License Search". Follow the instructions on how to search for license information.

Licensee Name: NEW CINGULAR WIRELESS SERVICES, INC.

Call Sign: WPQL634 File Number: Print Date:

This authorization is subject to the condition that the remaining balance of the winning bid amount will be paid in accordance with Part 1 of the Commission's rules, 47 C.F.R. Part 1.

This license is conditioned upon compliance with the provisions of Applications of AT&T Wireless Services, Inc. and Cingular Wireless Corporation For Consent to Transfer Control of Licenses and Authorizations, Memorandum Opinion and Order, FCC 04-255 (rel. Oct. 26, 2004).

Commission approval of this application and the licenses contained therein are subject to the conditions set forth in the Memorandum Opinion and Order, adopted on December 29, 2006 and released on March 26, 2007, and revised in the Order on Reconsideration, adopted and released on March 26, 2007. See AT&T Inc. and BellSouth Corporation Application for Transfer of Control, WC Docket No. 06-74, Memorandum Opinion and Order, FCC 06-189 (rel. Mar. 26, 2007); AT&T Inc. and BellSouth Corporation, WC Docket No. 06-74, Order on Reconsideration, FCC 07-44 (rel. Mar. 26, 2007).

License renewal is granted on a conditional basis, subject to the outcome of FCC proceeding WT Docket No. 10-112 (see FCC 10-86, paras. 113 and 126).

Pursuant to WCS Order on Reconsideration, FCC 12-130, in order to obtain a renewal expectancy at the 7/21/17 renewal deadline, a licensee must, for each license area, certify that it has maintained, or exceeded, the level of coverage demonstrated for that license area at the 3/13/2017 construction deadline.

**ULS Application** 

# Wireless Communications Service - 0007789910 - New Cingular Wireless Services, Inc.

File Number 0007789910 Radio Service WS - Wireless Communications

Service

Call Sign WPQL634 **Application** 

Status

2 - Pending

**General Information** 

Application Purpose

RO - Renewal Only

**Existing Radio** 

Service

Authorization

**Entered Date** 

**Attachments** 

Regular

05/26/2017

**Emergency STA** 

Type

Receipt Date 05/26/2017 Action Date 05/27/2017

Requested

**Expiration Date** 

Waiver No Number of Rules Grandfathered

**Privileges** 

Regulatory Fee

Application Fee

Exempt

No

Yes

Exempt

No

C

Major Request

**Market Data** 

Submarket

Designator

Market REA001 - Northeast

7

Channel Block

Associated Frequencies 002315.000000000-002320.00000000

(MHz)

**Applicant Information** 

FRN 0004122032

Type Corporation

Name New Cinqular Wireless Services,

Inc.

3300 E Renner Road, B3132 Richardson, TX 75082 ATTN Leslie A. Wilson

P:(855)699-7073

F:(972)907-1131 E:FCCMW@att.com

Real Party in FRN of Real Party in Interest Interest

**Contact Information** 

AT&T Mobility LLC Name P:(202)457-2055

Michael Goggin F:(202)457-3074

1120 20th Street, NW Washington, DC 20036 ATTN Michael P. Goggin E:michael.p.goggin@cingular.com

# Reference Copy Only. Do Not Mail to the FCC as an Application.

Submitted: 05/26/2017 at 17:41:38 File Number: 0007789910

# FCC 601 Main Form

1) Radio Service Code:

# FCC Application for Radio Service Authorization: Wireless Telecommunications Bureau Public Safety and Homeland Security Bureau

1a) Existing Radio Service Code:

Approved by OMB 3060 - 0798 See instructions for public burden estimate

	WS	
Gen	eral Information	
2)	(Select only one) (RO)  NE - New RO - Renewal Only AU - Administrative Update MD - Modification AM - Amendment CA - Cancellation of License DU - Duplicate License NT - Required Not EX - Requests for DU - Duplicate License	Extension of Time
3a)	If this application is for a <u>Developmental License</u> , De <u>monstration License</u> , or a <u>Special Temporary Authorization (STA)</u> , enter the code and attach the required exhibit as described in the instructions. Otherwise enter ' <u>N</u> ' (Not Applicable).	( N ) <u>D M S N</u> /A
3b)	If this application is for Special Temporary Authority due to an emergency situation, enter 'Y'; otherwise enter 'N'. Refer to Rule 1.915 for an explanation of situations considered to be an emergency.	( ) <u>Y</u> es <u>N</u> o
4)	If this application is for an Amendment or Withdrawal, enter the file number of the pending application currently on file with the FCC.	File Number
5)	If this application is for a Modification, Renewal Only, Renewal/Modification, Cancellation of License, Duplicate License, or Administrative Update, enter the call sign of the existing FCC license.  If this is a request for Registered Location/Link, enter the FCC call sign assigned to the geographic license.	Call Sign WPQL634
6)	If this application is for a New, Amendment, Renewal Only, or Renewal/Modification, enter the requested authorization expiration date (this item is optional).	MM DD /
7)	Is this application "major" as defined in §1.929 of the Commission's Rules when read in conjunction with the	( ) <u>Y</u> es <b>N</b> o

Fees. Waivers, and Exemptions

rees, waivers, and Exemptions	
9) Is the Applicant exempt from FCC application fees?	( N ) <u>Y</u> es <u>N</u> o
10) Is the Applicant exempt from FCC regulatory fees?	( <b>N</b> ) <u>Y</u> es <u>N</u> o
11a) Does this application include a request for a Waiver of the Commission's Rule(s)?  If 'Yes', attach an exhibit providing rule number(s) and explaining circumstances.	( N )Yes No
11b) If 11a is 'Y', enter the number of rule sections involved.	Number of Rule Section(s):
12) Are the frequencies or parameters requested in this filing covered by grandfathered privileges, previously approved by waiver, or functionally integrated with an existing station?	( <u>)Y</u> es <u>N</u> o

applicable radio service rules found in Parts 22 and 90 of the Commission's Rules? (NOTE: This question only

applies to certain site-specific applications. See the instructions for applicability and full text of §1.929).

Are attachments (other than associated schedules) being filed with this application?

(γ)<u>Y</u>es <u>N</u>o

e) ( )T	rust	( )Governr	nent E	ntity ( <b>x</b> )C	orporat	ion (	)Limited Li	ability Compar	
ship (	) Lin	nited Liability F	Partnei	ship (	) Cons	ortium			
	,	·			,				
							(	) <u>Y</u> es <u>N</u> o	
	MI: I	ast Name:					Suffix		
		aut Harrio.					Cumz	•	
							<u> </u>		
And/Or	- 20) 9	Street Address							
Alla/Ol	,			ad B3132					
	,	JOU L IVEIIII				23) <i>7</i> in	Code:		
				,					
		25) FA	X:	IX	<u> </u>	7000	<u>'</u>		
		,		1 1 1 2 1					
		(97	2)907	-1131					
l l									
, ,	•					•			
( )	Not His	panic or Latino	)		(	)Female	ale		
erent from	1	29) FCC	C Regis	stration Numbe	er (FRN	) of Real	Party in Inte	erest:	
								•	
	MI:		<del>)</del> :					Suffix:	
		Goggin							
And	34) St	reet Address:							
/Or	11	20 20th Stre	et, N	W					
		36)	State:			37	) Zip Code:		
Washington 38) Telephone Number:							20036		
		(20)	2)457	-3074					
				ring (enter all t					
	And/Or	And 34) St	And/Or   20) Street Address 3300 E Renner   25) FA (97)   25) FA (97)   MI:   Last Name:   MI:   Last Name   Continuo   Continuo   MI:   Last Name   Continuo   Co	And/Or   20) Street Address:   Stip	And/Or   20) Street Address: 3300 E Renner Road, B3132   22) State:   TX	And/Or   20) Street Address:    State   And/Or   20) Street Address:   3300 E Renner Road, B3132   22) State:   TX   25) FAX:   (972)907-1131	Organization   Orga	And/Or   20) Street Address:   3300 E Renner Road, B3132   22) State:   75082   25) FAX:   (972)907-1131     Ethnicity:   () Not Hispanic or Latino   () Not Hispanic or	

Гуре of	f Radio Service					
42) Th	is filing is for author	rization to provide the	following type(s) of radio serv	rice (choose all that apply):		
( ) <u>F</u>	ixed	( ) <u>M</u> obile	( ) <u>R</u> adiolocation	( ) <u>S</u> atellite (sound)	( ) <u>B</u> roadcast	t Services
43) Do	es the Applicant pro	opose to provide serv	vice interconnected to the publ	ic telephone network?		( <u>)Y</u> es <u>N</u> o
			'Y", provide an attachment onership Questions".)	explaining the circumstances. In	preparing the attach	nment, refer to
			e representative of any foreign	government?		( ) <u>Y</u> es <u>N</u> o
45) Is	the Applicant an alie	en or the representati	ive of an alien?			( ) <u>Y</u> es <u>N</u> o
46) Is	the Applicant a corp	ooration organized un	nder the laws of any foreign go	vernment?		( <u>)Y</u> es <u>N</u> o
				stock is owned of record or voted by or by any corporation organized und		( ) <u>Y</u> es <u>N</u> o gn country?
is own	ed of record or vote		epresentatives, or by a foreign	of which more than one-fourth of the government or representative there		( ) <u>Y</u> es <u>N</u> o
48b) l	f the answer to 47 c	or 48a is 'Y' select one	e of the choices below.			
	The Applicant is e	exempt from the provis	sions of Section 310(b).			
			declaratory ruling if the Applica from the provisions of Section	ant includes in the attachment requ n 310(b).	uired by Item 47 or Itel	m 48a a showing
				foreign ownership, and the applic- leographic coverage area for whice		
	number, the FCC		vailable, release date, and a s	m 48a the citation(s) of the applic statement that there has been no c		
	immediately above	e; or (ii) is an "affiliat	te" of a Licensee or Lessee/S	ts foreign ownership, but is not al Sublessee that received a declarate ation as permitted under the affilial	ory ruling(s) under 47	CFR § 1.990(a)
	Item 48a the citati	tion(s) of the Applican	nt's declaratory ruling(s) by DA	or after August 9, 2013, include in A/FCC number, the FCC Record ci ditions of its ruling and with the Com	itation, if available, rel	
	copy of a petition same radio serv declaratory ruling	for declaratory ruling rice(s) and geograph pursuant to Section	g filed contemporaneously with hic coverage area(s) involve 1.990(a) of the Commission's	ior to August 9, 2013, include in the the Commission to extend the Aped in the application. Alternativel is Rules, 47 CFR § 1.990(a). Petition (IBFS) (with a copy attached	oplicant's existing rulingly, the Applicant majons for declaratory ru	ng(s) to cover the y request a new
	Item 47 or Item 4 date, and a state Commission's Ru	18a the citation(s) of a ement that the Appl ules. The Applicant m	the applicable declaratory ruli licant is in compliance with	purposes of filing this application, ing(s) by DA/FCC number, the FCC the terms and conditions of the n of compliance signed by the names 47 or 48a, as applicable.	C Record citation, if a named affiliate's ruli	available, release ing and with the
			claratory ruling approving its aneously with the Commission	foreign ownership and is requestin	ng a declaratory rulin	g under 47 CFR
	Commission pursu		90(a). Petitions for declaratory	copy of the petition for declaratory r y ruling may be filed electronically		

Basic	Qualification	Questions
Dasic	Qualification	QUESTIONS

49) Has the Applicant or any party to this application had any FCC station authorization, license or construction permit revoked or had any application for an initial, modification or renewal of FCC station authorization, license, or construction permit denied by the Commission?	(	) <u>Y</u> es	<u>N</u> o
50) Has the Applicant or any party to this application, or any party directly or indirectly controlling the Applicant, ever been convicted of a felony by any state or federal court?	(	) <u>Y</u> es	<u><b>N</b></u> o
51) Has any court finally adjudged the Applicant or any party directly or indirectly controlling the Applicant guilty of unlawfully monopolizing or attempting unlawfully to monopolize radio communication, directly or indirectly, through control of manufacture or sale of radio apparatus, exclusive traffic arrangement, or any other means or unfair methods of competition?  If the answer to any of 49-51 is 'Y', attach an exhibit explaining the circumstances.	(	) <u>Y</u> es	<u>N</u> o

#### Aeronautical Advisory Station (Unicom) Certification

52) ( ) I certify that the station will be located on property of the airport to be served, and, in cases where the airport does not have a control tower, RCO, or FAA flight service station, that I have notified the owner of the airport and all aviation service organizations located at the airport within ten days prior to application.

## Broadband Radio Service and Educational Broadband Service Cable Cross-Ownership

53a) Will the requested facilities be used to provide multichannel video programming service?	(	) <u>Y</u> es	<u>N</u> o		
53b) If the answer to question 53a is 'Y', does the Applicant operate, control or have an attributable interest (as defined in 47 CFR § 27.1202) in a cable television system whose franchise area is located within the geographic service area of the requested facilities?	(	) <u>Y</u> es	<u>N</u> o		
<b>Note:</b> If the answer to question 53b is 'Y', attach an exhibit explaining how the Applicant complies with 47 CFR § 27.1202 or justifying a waiver of that rule. If a waiver of the Commission Rule(s) is being requested, Item 11a must be answered 'Y'					

#### Broadband Radio Service and Educational Broadband Service (Part 27)

54) (For EBS only) Does the Applicant comply with the programming requirements contained in 47 CFR § 27.1203?	(	) <u>Y</u> es	<u>N</u> o
<b>Note:</b> If the answer to item 54 is 'N', attach an exhibit explaining how the Applicant complies with 47 CFR § 27.1203 of the Commisor justifying a waiver of that rule. If a waiver of the Commission Rule(s) is being requested, Item 11a must be answered 'Y'.	ssion's	s Rules	
55) (For BRS and EBS) Does the Applicant comply with 47 CFR §§ 27.50, 27.55, and 27.1221?	(	) <u><b>Y</b></u> es	<u>N</u> o
Note: If the answer to item 55 is 'N', attach an exhibit justifying a waiver of that rule(s). If a waiver of the Commission Rule(s) is better 11a must be answered 'Y'	ing re	queste	d,

# For Applicants Who Participated in an Auction

(bb) is the Applicant a qualifying rural wireless partnership or a member of a qualifying rural wireless partnership?	(	) <u>Y</u> es	<u>N</u> O
Note: If the answer to item 56 is 'Y', attach an exhibit listing all members of the qualifying rural wireless partnership, including their FR	N nu	mbers	

# **General Certification Statements**

- 1) The Applicant waives any claim to the use of any particular frequency or of the electromagnetic spectrum as against the regulatory power of the United States because of the previous use of the same, whether by license or otherwise, and requests an authorization in accordance with this application.
- The Applicant certifies that grant of this application would not cause the Applicant to be in violation of any pertinent cross-ownership or attribution rules.\*
  \*If the Applicant has sought a waiver of any such rule in connection with this application, it may make this certification subject to the outcome of the waiver request.
- 3) The Applicant certifies that all statements made in this application and in the exhibits, attachments, or documents incorporated by reference are material, are part of this application, and are true, complete, correct, and made in good faith.
- 4) The Applicant certifies that neither the Applicant nor any other party to the application is subject to a denial of Federal benefits pursuant to § 5301 of the Anti-Drug Abuse Act of 1988, 21 U.S.C. § 862, because of a conviction for possession or distribution of a controlled substance. This certification does not apply to applications filed in services exempted under § 1.2002(c) of the rules, 47 CFR § 1.2002(c). See 47 CFR § 1.2002(b) for the definition of "party to the application" as used in this
- 5) The Applicant certifies that it either (1) has current required ownership data on file with the Commission, (2) is filing updated ownership data simultaneously with this application, or (3) is not required to file ownership data under the Commission's Rules.
- 6) The Applicant certifies that the facilities, operations, and transmitters for which this authorization is hereby requested are either: (1) categorically excluded from routine environmental evaluation for RF exposure as set forth in 47 CFR § 1.1307(b); or, (2) have been found not to cause human exposure to levels of radiofrequency radiation in excess of the limits specified in 47 CFR §§ 1.1310 and 2.1093; or, (3) are the subject of one or more Environmental Assessments filed with the Commission.
- 7) The Applicant certifies that it has reviewed the appropriate Commission Rules defining eligibility to hold the requested license(s), and is eligible to hold the requested license(s).
- 8) The Applicant certifies that it is not in default on any payment for Commission licenses and that it is not delinquent on any non-tax debt owed to any federal agency.
- 9) The Applicant certifies that the Applicant and all of the related individuals and entities required to be disclosed on this application and FCC Form 602 (FCC Ownership Disclosure Information for the Wireless Telecommunications Services) are not person(s) who have been, for reasons of national security, barred by any agency of the Federal Government from bidding on a contract, participating in an auction, or receiving a grant. This certification applies only to applications for licenses for spectrum that is required by Sections 6103, 6401-6403 of the Middle Class Tax Relief and Job Creation Act of 2012, codified at 47 U.S.C. §§ 309, 1413, 1451-1452, to be assigned by a system of competitive bidding under 47 U.S.C. § 309(j).

# Signature

57) Typed or Printed Name of Party Authorized to Sign First Name: MI: Suffix: Last Name: Dave Cundiff 58) Title: Vice President - PO/M&P Signature: 59) Date: Dave Cundiff 05/26/2017 FAILURE TO SIGN THIS APPLICATION MAY RESULT IN DISMISSAL OF THE APPLICATION AND FORFEITURE OF ANY FEES PAID. Upon grant of this license application, the Licensee may be subject to certain construction or coverage requirements. Failure to meet the construction or coverage requirements will result in termination of the license. Consult appropriate FCC regulations to determine the construction or coverage requirements that apply to the type of license requested in this application. WILLFUL FALSE STATEMENTS MADE ON THIS FORM OR ANY ATTACHMENTS ARE PUNISHABLE BY FINE AND/OR IMPRISONMENT (U.S. Code, Title 18, § 1001) AND/OR REVOCATION OF ANY STATION LICENSE OR CONSTRUCTION PERMIT (U.S. Code, Title 47, § 312(a)(1)), AND/OR FORFEITURE (U.S. Code, Title 47, § 503).

# Attachment(s):

Туре	Description	Date Entered
0	Consent Decree & Order	05/26/2017
0	SUBSTANTIAL SERVICE SHOWING	05/26/2017

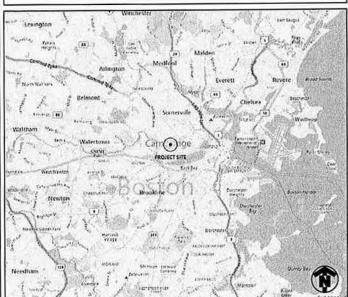
# SHEET INDEX DESCRIPTION TITLE SHEET T1 GENERAL NOTES OVERALL SITE PLAN ENLARGED SITE PLAN ELEVATION VIEW ANTENNA ORIENTATION PLAN EQUIPMENT DETAILS PLUMBING DIAGRAM GROUNDING DETAILS ENCLOSURE MODIFICATION DETAILS COVER SHEET GENERAL NOTES **S3** ENCLOSURE DESIGN

# DRIVING DIRECTIONS

## FROM 550 COCHITUATE RD.:

GET ON 1-90 EAST/MASSACHUETTS TURNPIKE. HEAD NORTHEAST TOWARD LEGGATT MCCALL CONN. TURN LEFT ONTO LEGGATT MCCALL CONN. CONTINUE ONTO BURR STREET. TURN LEFT ONTO COCHITUATE ROAD, USE THE RIGHT LANE TO TAKE THE RAMP TO I-90 EAST/MASSPIKE WEST/SPRINGFIELD/BOSTON. KEEP RIGHT AT THE FORK, FOLLOW SIGNS FOR I-90 EAST/I-95/MASSACHUETTS TURNPIKE/BOSTON AND MERGE ONTO I-90 EAST/MASSACHUETTS TURNPIKE. FOLLOW I-90 EAST/MASSACHUETTS TURNPIKE TO BOSTON. TAKE EXIT 18 FROM I-90 EAST/MASSACHUETTS TURNPIKE. MERGE ONTO I-90 EAST/MASSACHUETTS TURNPIKE (SIGNS FOR 90 EAST/I-95/BOSTON). USE THE LEFT LANE TO TAKE EXIT 18 TOWARD CAMBRIDGE, TAKE RIVER STREET TO CENTRAL SQUARE/WESTERN AVE IN CAMBRIDGE, MERGE ONTO CAMBRIDGE STREET, CONTINUE ONTO RIVER STREET. TURN RIGHT ONTO MASSACHUSETTS AVE. TURN LEFT ONTO ESSEX STREET. TURN LEFT ONTO BISHOP ALLEN DRIVE. TURN LEFT AT THE 1ST CROSS STREET ONTO PROSPECT STREET. CONTINUE ONTO CENTRAL SQUARE/WESTERN AVE. THE DESTINATION WILL BE ON THE RIGHT.

# LOCATION MAP





**PROJECT** LTE 6C/7C

SITE NAME

# CAMBRIDGE MASSACHUSETTS AVENUE

**CELL SITE ID** 

MAL02934

**FA SITE NUMBER** 

10546838

# MRCTB023994/MRCTB024160

SITE ADDRESS

678 MASSACHUSETTS AVENUE CAMBRIDGE, MA 02139

> STRUCTURE TYPE ROOFTOP

PROJECT TEAM



PROJECT MANAGER

# **INFINIGY**<sup>®</sup>

**ENGINEER** 

# SCOPE OF WORK (PER LTE RFDS, DATED 2/1/2018 V2.00):

- HANDICAP ACCESS REQUIREMENTS ARE NOT REQUIRED.
- FACILITY IS UNMANNED AND NOT FOR HUMAN HABITATION.
- FACILITY HAS NO PLUMBING OR REFRIGERANTS.
- THIS FACILITY SHALL MEET OR EXCEED ALL FAA AND FCC REGULATORY
- ALL NEW MATERIAL SHALL BE FURNISHED AND INSTALLED BY CONTRACTOR UNLESS NOTED OTHERWISE, EQUIPMENT, ANTENNAS/RRU AND CABLES FURNISHED BY OWNER AND INSTALLED BY CONTRACTOR.

- REMOVE (3) PANEL ANTENNAS
- . ADD (3) PANEL ANTENNAS ADD (3) B14 4478
- ADD (3) RRUS-32 B66
- . MODIFY EXISTING RF ENCLOSURE TO INCREASE ANTENNA SEPARATION

- REPLACE (2) DUS WITH (2) 5216
- REPLACE IDL2 WITH IDLE

# PROJECT SUMMARY

SITE NAME:

CELL SITE ID: MAL02934

FA SITE # 10546838

678 MASSACHUSETTS AVENUE SITE ADDRESS: CAMBRIDGE, MA 02139

COUNTY: MIDDLESEX

SITE COORDINATES:

ELEVATION:

CONTACT:

42.3654660° N LATITUDE: LONGITUDE:

(NAD 83) (NAD 83) 71.1044240° W (AMSL)

(AGL)

RAD CENTER +106

678 MASS AVE. LLC

±120'

825 BEACON STREET, SUITE 1 NEWTON, MA 02459

AT&T MOBILITY APPLICANT: 550 COCHITUATE RD.

SMARTLINK, LLC CLIENT REPRESENTATIVE:

85 RANGEWAY RD., BUILDING 3, SUITE 102 NORTH BILLERICA, MA 01862

FRAMINGHAM, MA 01701

CONTACT: EDWARD WEISSMAN (917)528-1857

ENGINEER:

1033 WATERVLIET SHAKER ROAD

ALBANY, NY 12205

(518) 690-0790

MA BUILDING CODE BUILDING CODE: UNIFORM BUILDING CODE

BUILDING OFFICIALS & CODE ADMINISTRATORS
UNIFORM MECHANICAL CODE UNIFORM PLUMBING CODE

LOCAL BUILDING CODE CITY/COUNTY ORDINANCES

ELECTRICAL CODE: NATIONAL ELECTRICAL CODE (LATEST EDITION)

ALEX WELLER

what's below.





CAMBRIDGE

**MASSACHUSETTS** 

AVENUE

MAL02934

smartlin

FA# 1056838 678 MASSACHUSETTS AVENUE CAMBRIDGE, MA 02139



02/05/18

**T1** 

TITLE PAGE

# **GENERAL NOTES**

# PART 1 - GENERAL REQUIREMENTS

- THE WORK SHALL COMPLY WITH APPLICABLE NATIONAL CODES AND STANDARDS, LATEST EDITION, AND PORTIONS THEREOF, INCLUDED BUT NOT LIMITED TO THE FOLLOWING:
  - GR-63-CORE NEBS REQUIREMENTS: PHYSICAL PROTECTION GR-78-CORE GENERIC REQUIREMENTS FOR THE PHYSICAL DESIGN AND MANUFACTURE OF TELECOMMUNICATIONS EQUIPMENT.
  - NATIONAL FIRE PROTECTION ASSOCIATION CODES AND STANDARDS (NFPA) INCLUDING NFPA 70 (NATIONAL ELECTRICAL CODE - "NEC"). AND NFPA 101 (LIFE SAFETY CODE).
  - AMERICAN SOCIETY FOR TESTING OF MATERIALS (ASTM).
  - INSTITUTE OF ELECTRONIC AND ELECTRICAL ENGINEERS (IEEE).
- 1.2 DEFINITIONS:
  - A: WORK: THE SUM OF TASKS AND RESPONSIBILITIES IDENTIFIED IN THE CONTRACT DOCUMENTS.
  - B: COMPANY: AT&T CORPORATION
  - C. ENGINEER: SYNONYMOUS WITH ARCHITECT & ENGINEER AND "A&E". THE DESIGN PROFESSIONAL HAVING PROFESSIONAL RESPONSIBILITY FOR DESIGN OF THE PROJECT.
  - D: CONTRACTOR: CONSTRUCTION CONTRACTOR; CONSTRUCTION VENDOR; INDIVIDUAL OR ENTITY WHO AFTER EXECUTION OF A CONTRACT IS BOUND TO ACCOMPLISH THE WORK
  - F: THIRD PARTY VENDOR OR AGENCY: A VENDOR OR AGENCY ENGAGED SEPARATELY BY THE COMPANY, A&E, OR CONTRACTOR TO PROVIDE MATERIALS OR TO ACCOMPLISH SPECIFIC TASKS RELATED TO BUT NOT
- POINT OF CONTACT: COMMUNICATION BETWEEN THE COMPANY AND THE CONTRACTOR SHALL FLOW THROUGH THE SINGLE COMPANY SITE DEVELOPMENT SPECIALIST OR OTHER PROJECT COORDINATOR APPOINTED TO MANAGE THE PROJECT FOR THE COMPANY.
- ON-SITE SUPERVISION: THE CONTRACTOR SHALL SUPERVISE AND DIRECT THE WORK AND SHALL BE RESPONSIBLE FOR CONSTRUCTION MEANS, METHODS, TECHNIQUES, SEQUENCES, AND PROCEDURES IN ACCORDANCE WITH THE CONTRACT DOCUMENTS. THE CONTRACTOR SHALL EMPLOY A COMPETENT SUPERINTENDENT WHO SHALL BE IN ATTENDANCE AT THE SITE AT ALL TIMES DURING PERFORMANCE OF THE WORK.
- DRAWINGS, SPECIFICATIONS AND DETAILS REQUIRED AT JOBSITE: THE CONSTRUCTION CONTRACTOR SHALL MAINTAIN A FULL SET OF THE CONSTRUCTION DRAWINGS, STANDARD CONSTRUCTION DETAILS FOR WIRELESS SITES, AND THE STANDARD CONSTRUCTION SPECIFICATIONS FOR WIRELESS SITES AT THE JOBSITE FROM MOBILIZATION THROUGH CONSTRUCTION COMPLETION. THE JOBSITE DRAWINGS, SPECIFICATIONS AND DETAILS SHALL BE CLEARLY MARKED DAILY IN PENCIL WITH ANY CHANGES IN CONSTRUCTION
  - OVER WHAT IS DEPICTED IN THE DOCUMENTS. AT CONSTRUCTION COMPLETION, THIS JOBSITE MARKUP SET SHALL BE DELIVERED TO THE COMPANY OR COMPANY'S DESIGNATED REPRESENTATIVE TO BE FORWARDED TO THE COMPANY'S A&E VENDOR FOR PRODUCTION OF "AS-BUILT" DRAWINGS.
- 1.6 USE OF JOB SITE: THE CONTRACTOR SHALL CONFINE ALL CONSTRUCTION AND RELATED OPERATIONS INCLUDING STAGING AND STORAGE OF MATERIALS AND EQUIPMENT, PARKING, TEMPORARY FACILITIES, AND WASTE STORAGE TO THE LEASE PARCEL UNLESS OTHERWISE PERMITTED BY THE CONTRACT DOCUMENTS.
- NOTICE TO PROCEED:
  - A. NO WORK SHALL COMMENCE PRIOR TO COMPANY'S WRITTEN NOTICE TO
  - B. UPON RECEIVING NOTICE TO PROCEED, CONTRACTOR SHALL FULLY PERFORM ALL WORK NECESSARY TO PROVIDE AT&T WITH AN OPERATIONAL WIRELESS FACILITY.

## PART 2 - EXECUTION

- TEMPORARY UTILITIES AND FACILITIES: THE CONTRACTOR SHALL BE RESPONSIBLE FOR ALL TEMPORARY UTILITIES AND FACILITIES NECESSARY EXCEPT AS OTHERWISE INDICATED IN THE CONSTRUCTION DOCUMENTS. TEMPORARY UTILITIES AND FACILITIES INCLUDE, POTABLE WATER, HEAT, HVAC, ELECTRICITY, SANITARY FACILITIES, WASTE DISPOSAL FACILITIES, AND TELEPHONE/COMMUNICATION SERVICES. PROVIDE TEMPORARY UTILITIES AND FACILITIES IN ACCORDANCE WITH OSHA AND THE AUTHORITY HAVING JURISDICTION. CONTRACTOR MAY UTILIZE THE COMPANY ELECTRICAL SERVICE IN THE COMPLETION OF THE WORK WHEN IT BECOMES AVAILABLE. USE OF THE LESSORS OR SITE OWNER'S UTILITIES OR FACILITIES IS EXPRESSLY FORBIDDEN EXCEPT AS OTHERWISE ALLOWED IN THE CONTRACT
- 2.2 ACCESS TO WORK: THE CONTRACTOR SHALL PROVIDE ACCESS TO THE JOB SITE FOR AUTHORIZED COMPANY PERSONNEL AND AUTHORIZED REPRESENTATIVES OF THE ARCHITECT/ENGINEER DURING ALL PHASES OF
- TESTING: REQUIREMENTS FOR TESTING BY THIS CONTRACTOR SHALL BE AS INDICATED HEREWITH, ON THE CONSTRUCTION DRAWINGS, AND IN THE INDIVIDUAL SECTIONS OF THESE SPECIFICATIONS. SHOULD COMPANY CHOOSE TO ENGAGE ANY THIRD-PARTY TO CONDUCT ADDITIONAL TESTING, THE CONTRACTOR SHALL COOPERATE WITH AND PROVIDE A WORK AREA FOR COMPANY'S TEST AGENCY.

- 2.4 COMPANY FURNISHED MATERIAL AND EQUIPMENT: ALL HANDLING, STORAGE AND INSTALLATION OF COMPANY FURNISHED MATERIAL AND EQUIPMENT SHALL BE IN ACCORDANCE WITH THE REQUIREMENTS OF THE CONTRACT DOCUMENTS AND WITH THE MANUFACTURER'S INSTRUCTIONS AND RECOMMENDATIONS.
  - A. CONTRACTOR SHALL PROCURE ALL OTHER REQUIRED WORK RELATED MATERIALS NOT PROVIDED BY AT&T TO SUCCESSFULLY CONSTRUCT A WRELESS FACILITY.
- DIMENSIONS: VERIFY DIMENSIONS INDICATED ON DRAWINGS WITH FIELD DIMENSIONS BEFORE FABRICATION OR ORDERING OF MATERIALS, DO NOT
- 2.6 EXISTING CONDITIONS: NOTIFY THE COMPANY REPRESENTATIVE OF EXISTING CONDITIONS DIFFERING FROM THOSE INDICATED ON THE DRAWINGS. DO NOT REMOVE OR ALTER STRUCTURAL COMPONENTS WITHOUT PRIOR WRITTEN APPROVAL FROM THE ARCHITECT AND ENGINEER.

# PART 3 - RECEIPT OF MATERIAL & EQUIPMENT

- RECEIPT OF MATERIAL AND EQUIPMENT: CONTRACTOR IS RESPONSIBLE FOR AT&T PROVIDED MATERIAL AND EQUIPMENT AND UPON RECEIPT SHALL:
  A ACCEPT DELIVERIES AS SHIPPED AND TAKE RECEIPT.
  - VERIFY COMPLETENESS AND CONDITION OF ALL DELIVERIES. TAKE RESPONSIBILITY FOR EQUIPMENT AND PROVIDE INSURANCE PROTECTION AS REQUIRED IN AGREEMENT.
  - RECORD ANY DEFECTS OR DAMAGES AND WITHIN TWENTY-FOUR HOURS AFTER RECEIPT, REPORT TO AT&T OR ITS DESIGNATED PROJECT REPRESENTATIVE OF SLICH
  - E. PROVIDE SECURE AND NECESSARY WEATHER PROTECTED WAREHOUSING. COORDINATE SAFE AND SECURE TRANSPORTATION OF MATERIAL AND EQUIPMENT, DELIVERING AND OFF-LOADING FROM CONTRACTOR'S

# PART 4 - GENERAL REQUIREMENTS FOR CONSTRUCTION

- CONTRACTOR SHALL KEEP THE SITE FREE FROM ACCUMULATING WASTE MATERIAL, DEBRIS, AND TRASH. AT THE COMPLETION OF THE WORK, CONTRACTOR SHALL REMOVE FROM THE SITE ALL REMAINING RUBBISH, IMPLEMENTS, TEMPORARY FACILITIES, AND SURPLUS MATERIALS.
- 4.2 EQUIPMENT ROOMS SHALL AT ALL TIMES BE MAINTAINED "BROOM CLEAN" AND CLEAR OF DEBRIS.
- CONTRACTOR SHALL TAKE ALL REASONABLE PRECAUTIONS TO DISCOVER AND LOCATE ANY HAZARDOUS CONDITION A. IN THE EVENT CONTRACTOR ENCOUNTERS ANY HAZARDOUS CONDITION WHICH HAS NOT BEEN ABATED OR OTHERWISE MITIGATED, CONTRACTOR AND ALL OTHER PERSONS SHALL IMMEDIATELY STOP WORK IN THE AFFECTED AREA AND NOTIFY COMPANY IN WRITING. THE WORK IN THE AFFECTED AREA SHALL NOT BE RESUMED EXCEPT BY WRITTEN NOTIFICATION
  - BY COMPANY. B. CONTRACTOR AGREES TO USE CARE WHILE ON THE SITE AND SHALL NOT TAKE ANY ACTION THAT WILL OR MAY RESULT IN OR CAUSE THE HAZARDOUS CONDITION TO BE FURTHER RELEASED IN THE ENVIRONMENT, OR TO FURTHER EXPOSE INDIVIDUALS TO THE HAZARD.
- CONTRACTOR'S ACTIVITIES SHALL BE RESTRICTED TO THE PROJECT LIMITS. SHOULD AREAS OUTSIDE THE PROJECT LIMITS BE AFFECTED BY CONTRACTOR'S ACTIVITIES, CONTRACTOR SHALL IMMEDIATELY RETURN THEM TO ORIGINAL CONDITION.
- 4.5 CONDUCT TESTING AS REQUIRED HEREIN.

# PART 5 - TESTS AND INSPECTIONS


- 5.1 TESTS AND INSPECTIONS:
  - THE CONTRACTOR SHALL BE RESPONSIBLE FOR ALL CONSTRUCTION TESTS, INSPECTIONS AND PROJECT DOCUMENTATION.
  - CONTRACTOR SHALL COORDINATE TEST AND INSPECTION SCHEDULES WITH COMPANY'S REPRESENTATIVE WHO MUST BE ON SITE TO WITNESS SUCH TESTS AND INSPECTIONS.
  - WHEN THE USE OF A THIRD PARTY INDEPENDENT TESTING AGENCY IS REQUIRED, THE AGENCY THAT IS SELECTED MUST PERFORM SUCH WORK ON A REGULAR BASIS IN THE STATE WHERE THE PROJECT IS LOCATED AND HAVE A THOROUGH LINDERSTANDING OF LOCAL AVAILABLE MATERIALS, INCLUDING THE SOIL, ROCK, AND GROUNDWATER
  - THE THIRD PARTY TESTING AGENCY IS TO BE FAMILIAR WITH THE APPLICABLE REQUIREMENTS FOR THE TESTS TO BE DONE, EQUIPMENT TO BE USED. AND ASSOCIATED HEALTH AND SAFETY ISSUES.
  - SITE RESISTANCE TO EARTH TESTING PER EXHIBIT: CELL SITE GROUNDING SYSTEM DESIGN

- ANTENNA AND COAX SWEEP TESTS PER EXHIBIT: ANTENNA TRANSMISSION LINE ACCEPTANCE STANDARDS.
- G. ALL OTHER TESTS REQUIRED BY COMPANY OR JURISDICTION.

# PART 6 - TRENCHING AND BACKFILLING

- TRENCHING AND BACKFILLING: THE CONTRACTOR SHALL PERFORM ALL EXCAVATION OF EVERY DESCRIPTION AND OF WHATEVER SUBSTANCES ENCOUNTERED. TO THE DEPTHS INDICATED ON THE CONSTRUCTION DRAWINGS OR AS OTHERWISE SPECIFIED.
- PROTECTION OF EXISTING UTILITIES: THE CONTRACTOR SHALL CHECK WITH THE LOCAL UTILITIES AND THE RESPECTIVE UTILITY LOCATOR COMPANIES PRIOR TO STARTING EXCAVATION OPERATIONS IN EACH RESPECTIVE AREA TO ASCERTAIN THE LOCATIONS OF KNOWN LITHLITY LINES. THE LOCATIONS, NUMBER AND TYPES OF EXISTING UTILITY LINES DETAILED ON THE CONSTRUCTION DRAWINGS ARE APPROXIMATE AND DO NOT REPRESENT EXACT INFORMATION. THE CONTRACTOR SHALL BE RESPONSIBLE FOR REPAIRING ALL LINES DAMAGED DURING EXCAVATION AND ALL ASSOCIATED OPERATIONS. ALL UTILITY LINES UNCOVERED DURING THE EXCAVATION OPERATIONS, SHALL BE PROTECTED FROM DAMAGE DURING EXCAVATION AND ASSOCIATED OPERATIONS, ALL REPAIRS SHALL BE APPROVED BY
- HAND DIGGING: UNLESS APPROVED IN WRITING OTHERWISE, ALL DIGGING WITHIN AN EXISTING CELL SITE COMPOUND IS TO BE DONE BY HAND
- DURING EXCAVATION, MATERIAL SUITABLE FOR BACKFILLING SHALL BE STOCKPILED IN AN ORDERLY MANNER A SUFFICIENT DISTANCE FROM THE BANKS OF THE TRENCH TO AVOID OVERLOADING AND TO PREVENT SLIDES OR CAVE-INS. ALL EXCAVATED MATERIALS NOT REQUIRED OR SUITABLE FOR BACKFILL SHALL BE REMOVED AND DISPOSED OF AT THE CONTRACTOR'S EXPENSE
- D. GRADING SHALL BE DONE AS MAY BE NECESSARY TO PREVENT SURFACE WATER FROM FLOWING INTO TRENCHES OR OTHER EXCAVATIONS, AND ANY WATER ACCUMULATING THEREIN SHALL REMOVED BY PUMPING OR BY OTHER APPROVED METHOD.
- SHEETING AND SHORING SHALL BE DONE AS NECESSARY FOR THE PROTECTION OF THE WORK AND FOR THE SAFETY OF PERSONNEL. UNLESS OTHERWISE INDICATED, EXCAVATION SHALL BE BY OPEN CUT, EXCEPT THAT SHORT SECTIONS OF A TRENCH MAY BE TUNNELED IF, THE CONDUIT CAN BE SAFELY AND PROPERLY INSTALLED AND BACKFILL CAN BE PROPERLY TAMPED IN SUCH TUNNEL SECTIONS, EARTH EXCAVATION SHALL COMPRISE ALL MATERIALS AND SHALL INCLUDE CLAY SILT SAND, MUCK, GRAVEL, HARDPAN, LOOSE SHALE, AND LOOSE
- TRENCHES SHALL BE OF NECESSARY WIDTH FOR THE PROPER LAYING OF THE CONDUIT OR CABLE, AND THE BANKS SHALL BE AS NEARLY VERTICAL AS PRACTICABLE THE BOTTOM OF THE TRENCHES SHALL BE ACCURATELY GRADED TO PROVIDE UNIFORM BEARING AND SUPPORT FOR EACH SECTION OF THE CONDUIT OR CABLE ON UNDISTURBED SOIL AT EVERY POINT ALONG ITS ENTIRE LENGTH. EXCEPT WHERE ROCK IS ENCOUNTERED, CARE SHALL BE TAKEN NOT TO EXCAVATE BELOW THE DEPTHS INDICATED, WHERE ROCK EXCAVATIONS ARE NECESSARY, THE ROCK SHALL BE EXCAVATED TO A MINIMUM OVER DEPTH OF 6 INCHES BELOW THE TRENCH DEPTHS INDICATED ON THE CONSTRUCTION DRAWINGS OR SPECIFIED. OVER DEPTHS IN THE ROCK EXCAVATION AND UNAUTHORIZED OVER DEPTHS SHALL BE THOROUGHLY BACK FILLED AND TAMPED TO THE APPROPRIATE GRADE. WHENEVER WET OR OTHERWISE UNSTABLE SOIL THAT IS INCAPABLE OF PROPERLY SUPPORTING THE CONDUIT OR CABLE IS ENCOUNTERED IN THE BOTTOM OF THE TRENCH, SUCH SOLID SHALL BE REMOVED TO A MINIMUM OVER DEPTH OF 6 INCHES AND THE TRENCH BACKFILLED TO THE PROPER GRADE WITH EARTH OF OTHER SUITABLE MATERIAL, AS HEREINAFTER
- BACKFILLING OF TRENCHES, TRENCHES SHALL NOT BE BACKFILLED UNTIL ALL SPECIFIED TESTS HAVE BEEN PERFORMED AND ACCEPTED. WHERE COMPACTED BACKFILL IS NOT INDICATED THE TRENCHES SHALL BE CAREFULLY BACKFILLED WITH SELECT MATERIAL SUCH AS EXCAVATED SOILS THAT ARE FREE OF ROOTS, SOD, RUBBISH OR STONES, DEPOSITED IN 6 INCH LAYERS AND THOROUGHLY AND CAREFULLY RAMMED UNTIL THE CONDUIT OR CABLE HAS A COVER OF NOT LESS THAN 1 FOOT. THE REMAINDER OF THE BACKFILL MATERIAL SHALL BE GRANULAR IN NATURE AND SHALL NOT CONTAIN ROOTS, SOD, RUBBING, OR STONES OF 2-1/2 INCH MAXIMUM DIMENSION. BACKFILL SHALL BE CAREFULLY PLACED IN THE TRENCH AND IN 1 FOOT LAYERS AND EACH LAYER TAMPED. SETTLING THE BACKFILL WITH WATER WILL BE PERMITTED. THE SURFACE SHALL BE GRADED TO A REASONABLE UNIFORMITY AND THE MOUNDING OVER THE TRENCHES LEFT IN A UNIFORM AND NEAT CONDITION.

SYMBOL	DESCRIPTION
$\triangle$	CIRCUIT BREAKER
ㅁ	NON-FUSIBLE DISCONNECT SWITCH
臣	FUSIBLE DISCONNECT SWITCH
	SURFACE MOUNTED PANEL BOARD
T	TRANSFORMER
<b>@</b>	KILOWATT HOUR METER
JB	JUNCTION BOX
PB	PULL BOX TO NEC/TELCO STANDARDS
	UNDERGROUND UTILITIES
•	EXOTHERMIC WELD CONNECTION
•	MECHANICAL CONNECTION
□ OR ⊗	GROUND ROD
ı⊩⊕ or⊠	GROUND ROD WITH INSPECTION SLEEVE
T T	GROUND BAR
<b>⊕</b>	120AC DUPLEX RECEPTACLE
— G —	GROUND CONDUCTOR
	DC POWER AND FIBER OPTIC TRUNK CABLES
-	DC POWER CABLES
<del>( # )</del>	REPRESENTS DETAIL NUMBER REF. DRAWING NUMBER



# **ABBREVIATIONS**

CIGBE COAX ISOLATED GROUND BAR EXTERNAL MIGB MASTER ISOLATED GROUND BAR SST SELF SUPPORTING TOWER **GPS** GLOBAL POSITIONING SYSTEM TYP. TYPICAL DWG DRAWING BARE COPPER WIRE **BCW** BFG BELOW FINISH GRADE **PVC** POLYVINYL CHLORIDE CAB CARINET C CONDUIT SS STAINLESS STEEL GROUND AWG AMERICAN WIRE GAUGE RGS RIGID GALVANIZED STEEL AHJ AUTHORITY HAVING JURISDICTION TTLNA TOWER TOP LOW NOISE AMPLIFIER UNO UNLESS NOTED OTHERWISE **EMT** ELECTRICAL METALLIC TUBING AGL ABOVE GROUND LEVEL





**MASSACHUSETTS** MAL02934 FA# 1056838

678 MASSACHUSETTS AVENUE CAMBRIDGE, MA 02139

smartlink

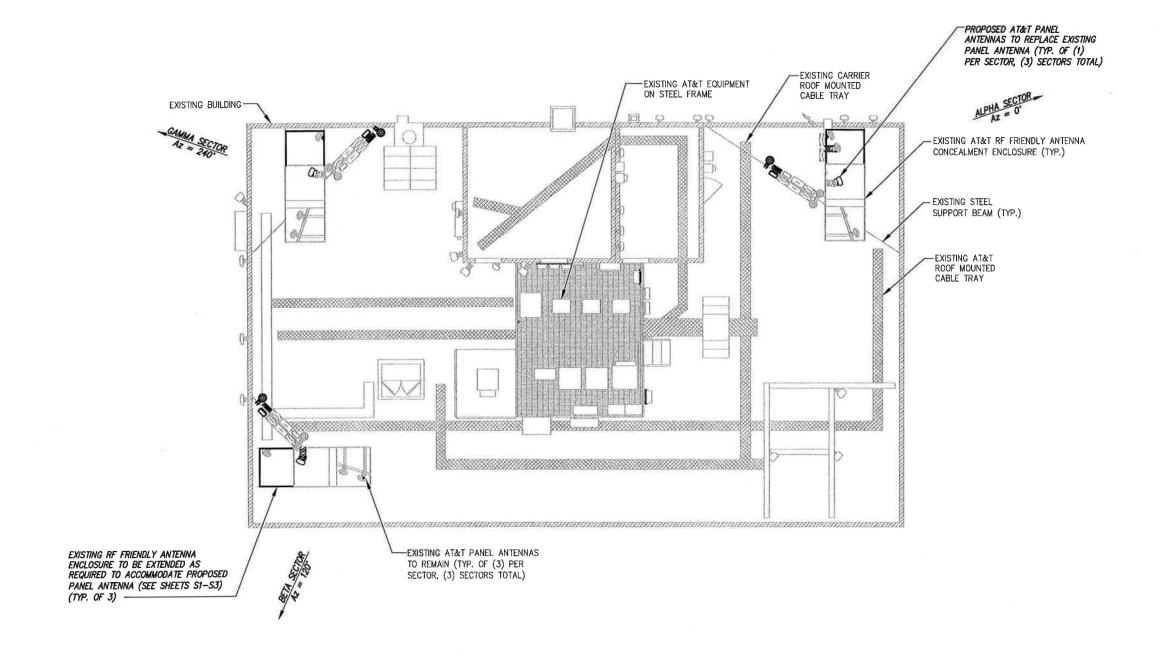
rawing Scale AS NOTED Date:

02/05/18


GENERAL NOTES

vina Number

C1



TRUE NORTH





ked: AD Date: 12/11/17

roject Title: CAMBRIDGE MASSACHUSETTS **AVENUE** MAL02934 FA# 1056838

678 MASSACHUSETTS AVENUE CAMBRIDGE, MA 02139

🔇 smartlink

AS NOTED Date:

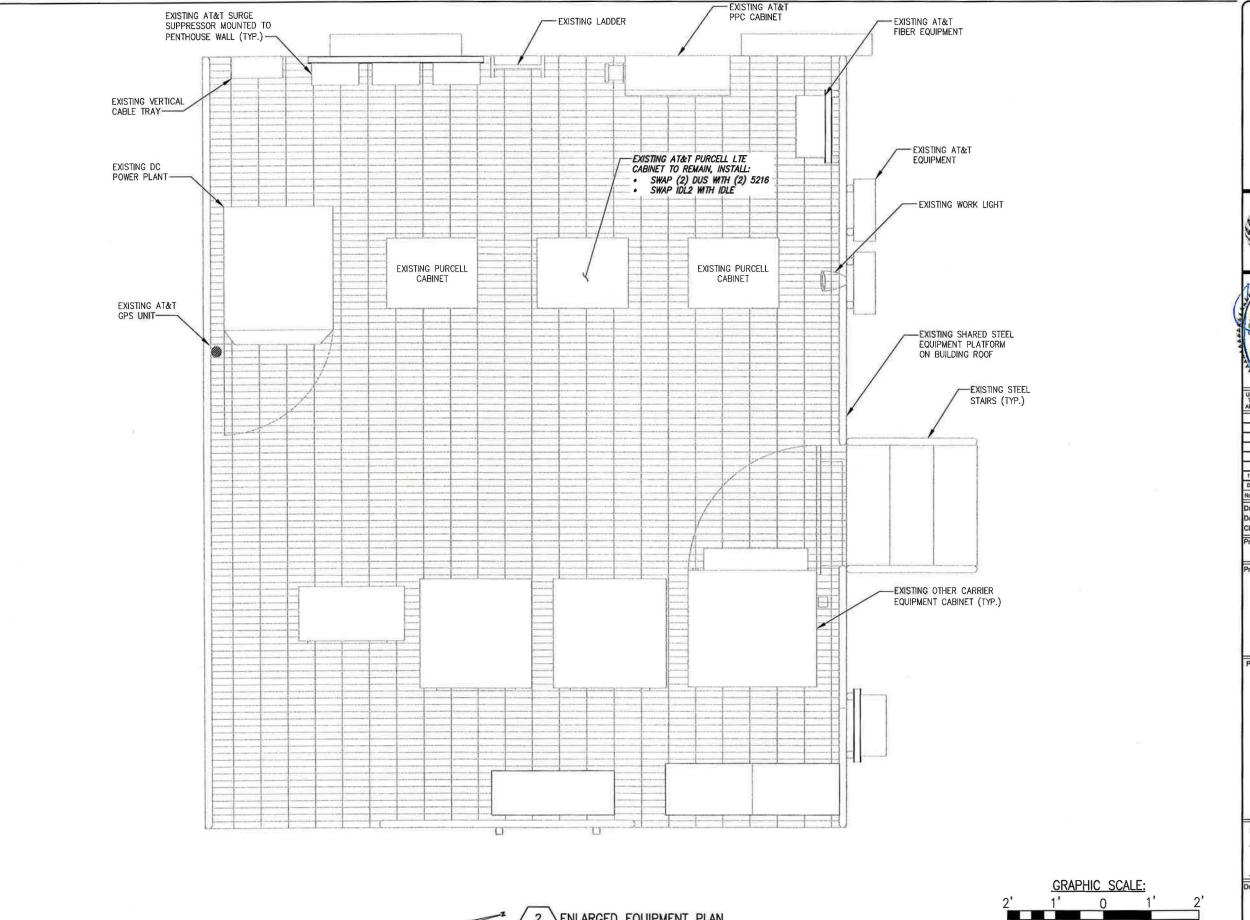
02/05/18

awing Tille

**OVERALL SITE PLAN** 

C2

BASEMAPPING PREPARED FROM A SITE WALK PERFORMED BY INFINIGY ENGINEERING ON 09/21/17 AND PROVIDED INFORMATION, AND DOES NOT REPRESENT AN ACTUAL FIELD SURVEY.



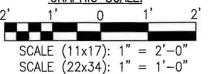
TRUE NORTH

BASEMAPPING PREPARED FROM A SITE WALK

09/21/17 AND PROVIDED INFORMATION, AND DOES NOT REPRESENT AN ACTUAL FIELD SURVEY.

PERFORMED BY INFINIGY ENGINEERING ON







JOHN STEVENSON FEBO.04564201

1 ISSUED FOR PERMIT ASW 02/05/1 0 ISSUED FOR REVIEW SKB 12/11/1

signed: ASW Date: 12/11/17 ecked: AD Date: 12/11/17

499-006

CAMBRIDGE MASSACHUSETTS AVENUE MAL02934

FA# 1056838 678 MASSACHUSETTS AVENUE CAMBRIDGE, MA 02139



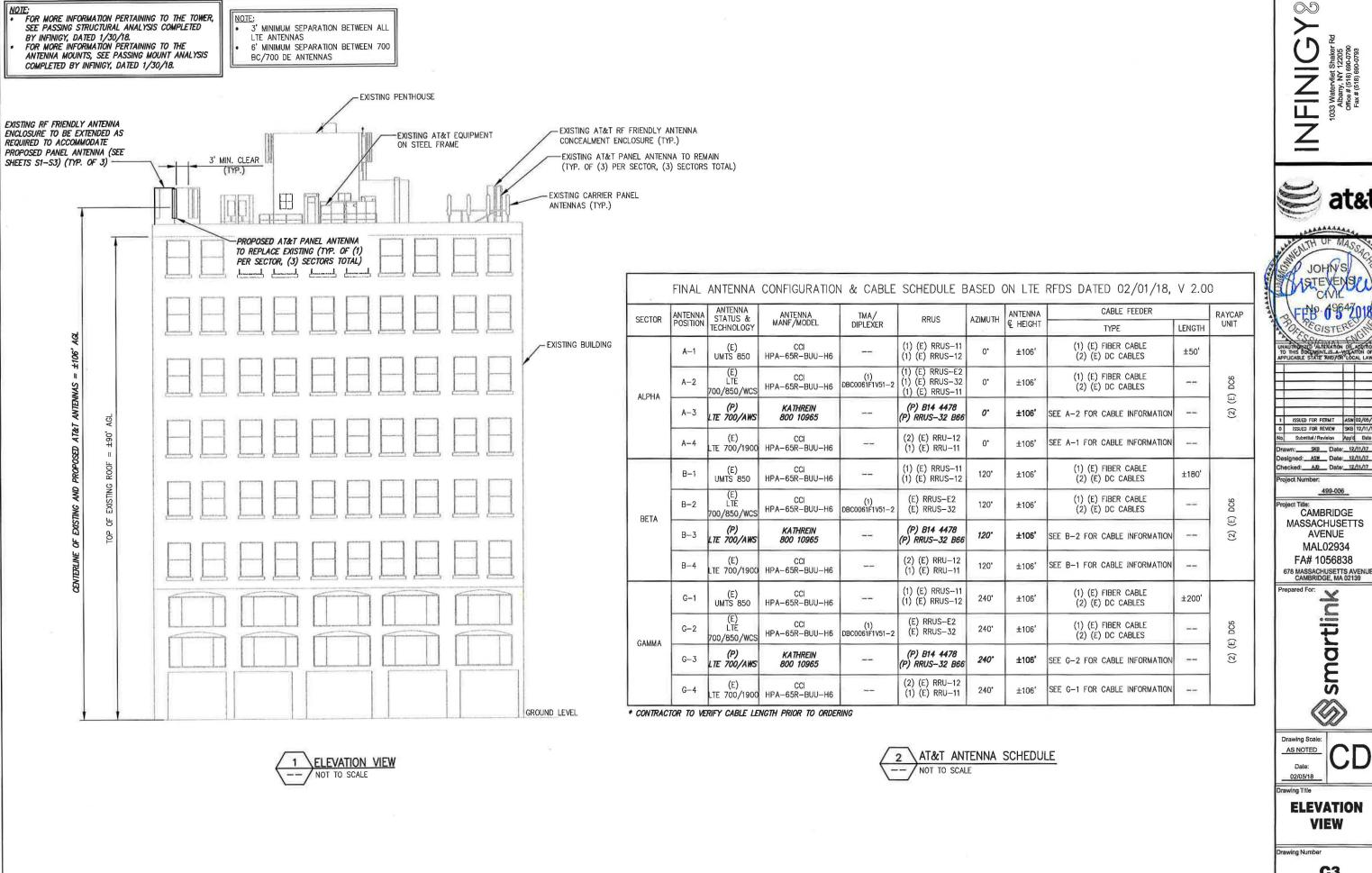
Drawing Scale: AS NOTED Date:


02/05/18

**ENLARGED** SITE PLAN

rawing Number

C2A





ISSUED FOR PERMIT ASW 02/05/ 0 ISSUED FOR REMEW SKB 12/11/11

Submittel / Revision Appld Date Designed: ASW Date: 12/11/17 ecked: AD Date: 12/11/17

499-006

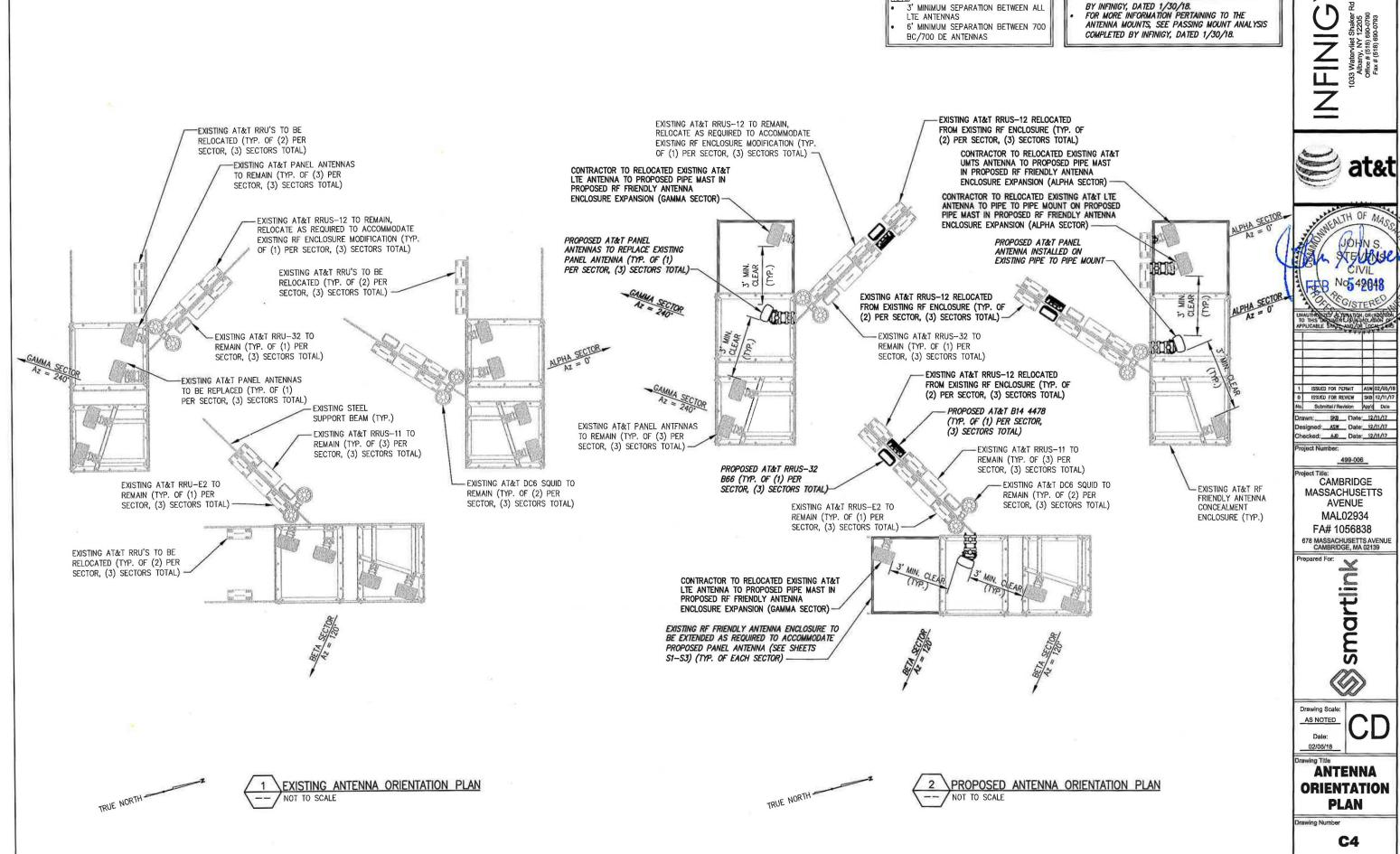
CAMBRIDGE MASSACHUSETTS **AVENUE** MAL02934 FA# 1056838

smartlink

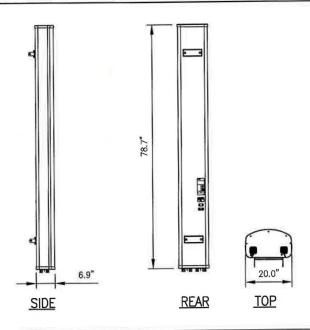
Drawing Scale: AS NOTED

**ELEVATION VIEW** 

C3



FOR MORE INFORMATION PERTAINING TO THE TOWER, SEE PASSING STRUCTURAL ANALYSIS COMPLETED



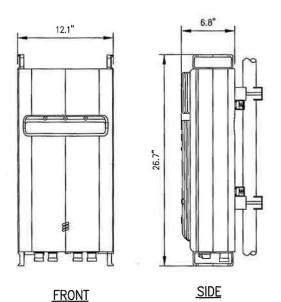
#### 800-10965 KATHREIN MODEL NO .:

RADOME MATERIAL: RADOME COLOR: DIMENSIONS, HxWxD: WEIGHT, W/ PRE-MOUNTED BRACKETS: CONNECTOR:

FIBERGLASS LIGHT GRAY (78.7"x20.0"x6.9")

108.6 LBS 7-16 DIN FEMALE

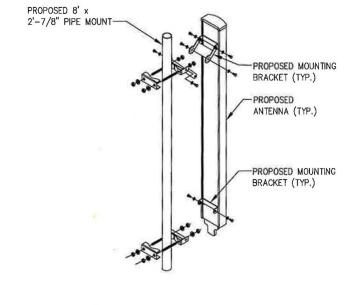
ANTENNA DETAIL NOT TO SCALE

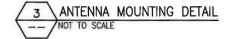


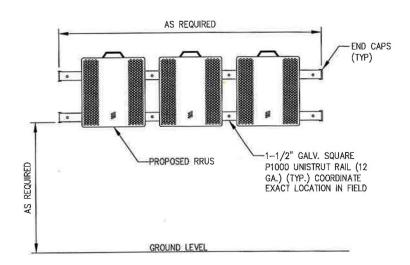
# RRUS-32 SPECIFICATIONS

- HXWXD, (INCHES): 26.7"X12.1"X6.8"
- WEIGHT (LBS): 50.8COLOR: GRAY
- MOUNTING BRACKET: SXK1250246/1

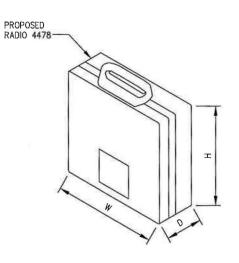












# RADIO 4478 SPECIFICATIONS

- HXWXD, (INCHES): TBD
- WEIGHT (LBS): 59.5 COLOR: GRAY
- MOUNTING BRACKET: SXK1250247/1

ERICSSON RADIO 4478 DETAIL NOT TO SCALE





oject Title: CAMBRIDGE MASSACHUSETTS **AVENUE** MAL02934

FA# 1056838 678 MASSACHUSETTS AVENUE CAMBRIDGE, MA 02139

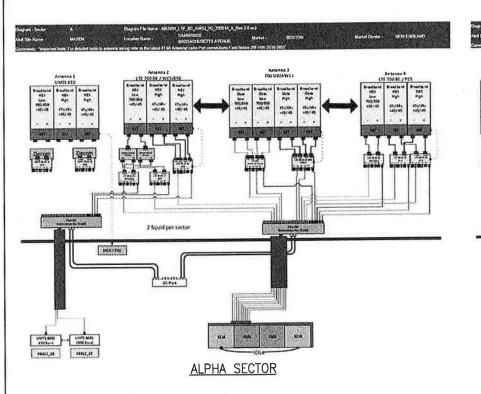
smartlink

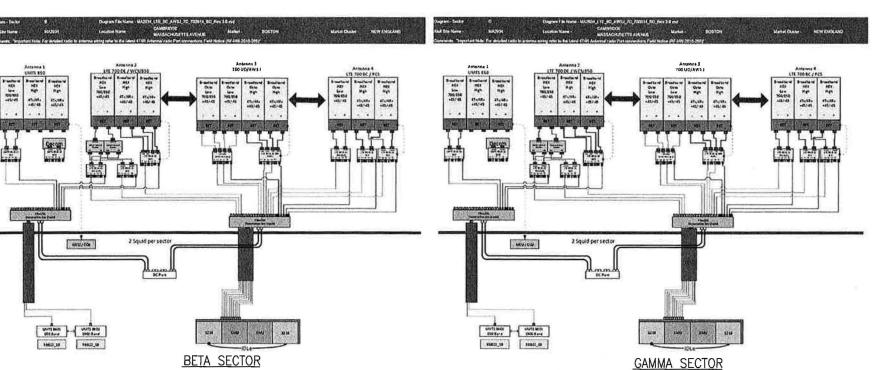


awing Title

**EQUIPMENT DETAILS** 

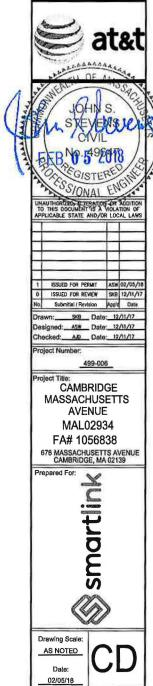
C<sub>5</sub>





1 PLUMBING DIAGRAM (FINAL CONFIGURATION)
NOT TO SCALE

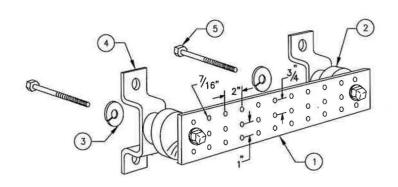
INFINIGE Shaker Rd
Albany, NY 12205
Office # (\$18) 690-0790



rawing Title

PLUMBING DIAGRAM

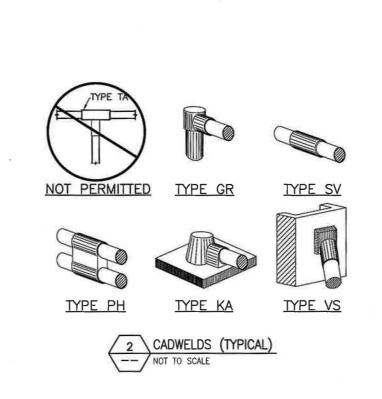
C6

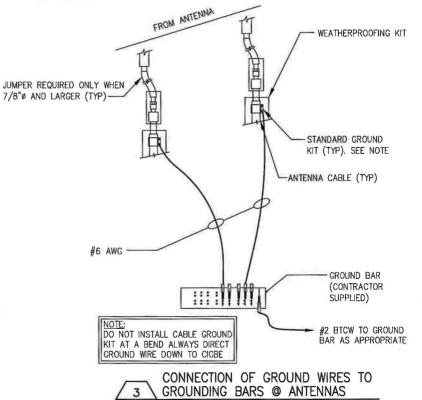


# **LEGEND**

- SOLID TINNED COPPER GROUND BAR, 1/4"x 4"x 20" MIN., NEWTON INSTRUMENT CO. HOLE CENTERS TO MATCH NEMA DOUBLE LUG CONFIGURATION
- 2 INSULATORS, NEWTON INSTRUMENT CAT. NO. 3061-4
- 3 5/8" LOCKWASHERS, NEWTON INSTRUMENT CO. CAT. NO. 3015-8 4 - WALL MOUNTING BRACKET, NEWTON INSTRUMENT CO. CAT NO. A-6056
- 5 5/8-11 X 1" H.H.C.S. BOLTS, NEWTON INSTRUMENT CO. CAT NO. 3012-1
- 6 GROUND BAR SHALL BE SIZED TO ACCOMODATE ALL GROUNDING CONNECTIONS
- REQUIRED PLUS PROVIDE 50% SPARE CAPACITY 7 - GROUND BARS SHALL NEITHER BE FIELD FABRICATED NOR NEW HOLES DRILLED
- 8 GROUND LUGS SHALL MATCH THE HOLE SPACING ON THE BAR
- 9 HARDWARE DIAMETER SHALL BE MINIMUM 3/8"

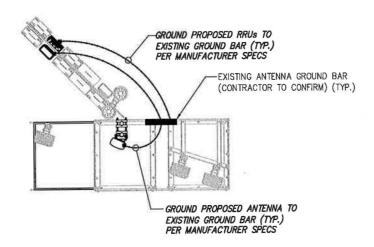




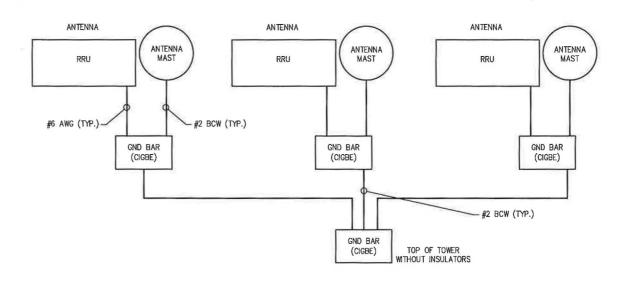


# GROUNDING SYMBOLS

- COMPRESSION TYPE CONNECTION
- EXOTHERMIC WELD TYPE CONNECTION
- #2/0 BTS COPPER CONDUCTOR BURIED GROUND CABLE







SCHEMATIC DIAGRAM GROUNDING SYSTEM







499-006

O ISSUED FOR REVIEW SKID

CAMBRIDGE MASSACHUSETTS **AVENUE** MAL02934

FA# 1056838 678 MASSACHUSETTS AVENUE CAMBRIDGE, MA 02139

smartlink

Drawing Scale: AS NOTED

Date: 02/05/18

**GROUNDING DETAILS** 

rawing Number

**C7** 

# ENCLOSURE MODIFICATION DRAWINGS

PREPARED BY:




MAL02934
CAMBRIDGE MASSACHUSETTS AVE
678 MASSACHUSETTS AVENUE
CAMBRIDGE, MA 02139

12/15/17

**INFINIGY JOB # 499-006** 

smartlink
at&t

NOTE:
THESE DOCUMENTS ARE CONFIDENTIAL AND ARE THE
SOLE PROPERTY OF INFINITY AND MAY NOT BE
REPRODUCED, EDITED, MODIFIED OR REDISTRIBUTED
WITHOUT THE EXPRESS WRITTEN CONSENT OF INFINITY



PROFESSIONAL SEAL

IT IS A VIOLATION OF LAW FOR ANY PERSON UNLESS THEY ARE ACTING UNDER THE DIRECTION OF A LICENSED PROFESSIONAL ENGINEER. TO ALTER THESE DOCUMENTS.

Drawing Number

#### **GENERAL NOTES:**

- THESE DOCUMENTS WERE DESIGNED IN ACCORDANCE WITH THE LATEST VERSION OF APPLICABLE LOCAL/STATE/COUNTY/CITY BUILDING CODES, AS WELL AS ANSI/TIA-222 STANDARD, AWWA-D100 STANDARD, NDS, NEC, MSJC, AND/OR THE LATEST VERSION OF THE INTERNATIONAL BUILDING CODE, UNLESS NOTED OTHERWISE IN THE CORRESPONDING STRUCTURAL REPORT.
- 2. ALL CONSTRUCTION METHODS SHOULD FOLLOW STANDARDS OF GOOD CONSTRUCTION PRACTICE.
- 3. ALL WORK INDICATED ON THESE DRAWINGS SHALL BE PERFORMED BY QUALIFIED CONTRACTORS
  EYPERIFICED IN SIMILAR CONSTRUCTION
- 4. ALL NEW WORK SHALL ACCOMMODATE EXISTING CONDITIONS. IF OBSTRUCTIONS ARE FOUND, CONTRACTOR SHALL NOTIFY ENGINEER OF RECORD PRIOR TO CONTINUING WORK.
- ANY CHANGES OR ADDITIONS MUST CONFORM TO THE REQUIREMENTS OF THESE NOTES AND SPECIFICATIONS, AND SHOULD BE SIMILAR TO THOSE SHOWN. ALL CHANGES OR ADDITIONS SHALL BE SUBMITTED TO THE ENGINEER OF RECORD FOR REVIEW AND APPROVAL PRIOR TO FABRICATION AND/OR CONSTRUCTION.
- 6. THE CONTRACTOR IS RESPONSIBLE FOR THE DESIGN AND EXECUTION OF ALL MISCELLANEOUS SHORING, BRACING, TEMPORARY SUPPORTS, ETC. NECESSARY TO PROVIDE A COMPLETE AND STABLE STRUCTURE DURING CONSTRUCTION. TIA—1019—A—2011 IS AN APPROPRIATE REFERENCE FOR THOSE DESIGNS MEETING TIA STANDARDS. THE ENGINEER OF RECORD MAY PROVIDE FORMAL RIGGING PLANS AT THE REQUEST AND EXPENSE OF THE CONTRACTOR.
- INSTALLATION SHALL NOT INTERFERE NOR DENY ADEQUATE ACCESS TO OR FROM ANY EXISTING OR PROPOSED OPERATIONAL AND SAFETY EQUIPMENT.
- CONTRACTOR SHALL FIELD VERIFY ALL DIMENSIONS PRIOR TO ANY FABRICATION. CONTACT INFINIGY ENGINEERING IF ANY DISCREPANCIES EXIST.

## STEEL CONSTRUCTION NOTES:

- STRUCTURAL STEEL SHALL CONFORM TO THE AISC MANUAL OF STEEL CONSTRUCTION 14TH EDITION, FOR THE DESIGN AND FABRICATION OF STEEL COMPONENTS.
- ALL FIELD CUT SURFACES, FIELD DRILLED HOLES, AND GROUND SURFACES WHERE EXISTING PAINT OR GALVANIZATION REMOVAL WAS REQUIRED SHALL BE REPAIRED WITH (2) BRUSHED COATS OF ZRC GALVILITE COLD GALVANIZING COMPOUND PER ASTM A780 AND MANUFACTURERS' RECOMMENDATIONS.
- ALL FIELD DRILLED HOLES TO BE USED FOR FIELD BOLTING INSTALLATION SHALL BE STANDARD HOLES, AS DEFINED BY AISC, UNLESS NOTED OTHERWISE.
- 4. ALL EXTERIOR STEEL WORK SHALL BE GALVANIZED IN ACCORDANCE WITH ASTM A123.
- 5. ALL STEEL MEMBERS AND CONNECTIONS SHALL MEET THE FOLLOWING GRADES:
  - ANGLES, CHANNELS, PLATES AND BARS TO BE A36. Fy=36 KSI, U.N.O.
  - W SHAPES TO BE A992. Fy=50 KSI, U.N.O.
     RECTANGULAR HSS TO BE A500, GRADE B. FY=46 KSI, U.N.O.
  - ROUND HSS TO BE A500, GRADE B. FY=42 KSI, U.N.O.
  - STEEL PIPE TO BE A53, GRADE B. Fy=35 KSI, U.N.O.
  - BOLTS TO BE A325-X. Fu=120 KSI, U.N.O.
  - U-BOLTS AND LAG SCREWS TO BE A307 GR A. Fu=60 KSI, U.N.O.
- 6. ALL WELDING SHALL BE DONE USING E70XX ELECTRODES, U.N.O.
- 7. ALL WELDING SHALL CONFORM TO AISC AND AWS D1.1 LATEST EDITION.
- 8. ALL HILTI ANCHORS TO BE CARBON STEEL, U.N.O.
  - MECHANICAL ANCHORS: KWIK BOLT-TZ, U.N.O.
  - CMU BLOCK ANCHORS: ADHESIVE HY120, U.N.O.
  - CONCRETE ANCHORS: ADHESIVE HY150, U.N.O.
  - CONCRETE REBAR: ADHESIVE RE500, U.N.O.
- ALL STUDS TO BE NELSON CAPACITOR DISCHARGE 1/4"-20 LOW CARBON STEEL COPPER-FLASH AT 55 KSI ULT/50 KSI YIELD, U.N.O.
- 10. BOLTS SHALL BE TIGHTENED TO A "SNUG TIGHT" CONDITION AS DEFINED BY AISC.
- 11. MINIMUM EDGE DISTANCES SHALL CONFORM TO AISC TABLE J3.4.

# CONCRETE CONSTRUCTION NOTES:

- 1. CONCRETE TO BE 4000 PSI © 28 DAYS. REINFORCING BAR TO CONFORM TO ASTM A615 GRADE 60 SPECIFICATIONS. CONCRETE INSTALLATION TO CONFORM TO ACI-318 BUILDING REQUIREMENTS FOR REINFORCED CONCRETE. ALL CONCRETE TO BE PLACED AGAINST UNDISTURBED EARTH FREE OF WATER AND ALL FOREIGN OBJECTS AND MATERIALS. A MINIMUM OF THREE INCHES OF CONCRETE SHALL COVER ALL REINFORCEMENT. WELDING OF REBAR IS NOT PERMITTED.
- EXISTING CONCRETE SURFACES THAT ARE TO BE IN CONTACT WITH NEW PROPOSED CONCRETE SHOULD BE WIRE BRUSHED CLEAN AND TREATED WITH APPROPRIATE MECHANICAL SCRATCH COAT AND REPAIR MATERIALS OR APPROPRIATE CHEMICAL METHODS SUCH AS THE APPLICATION OF A BONDING AGENT, EX. SAKRETE OR EQUIVALENT, TO ENSURE A QUALITY BOND BETWEEN EXISTING AND PROPOSED CONCRETE SURFACES.

#### FIBER REINFORCED POLYMER (FRP) NOTES:

- FRP PLATES, SHAPES, BOLTS AND NUTS (STUD/NUT ASSEMBLIES) SHALL CONFORM TO ASTM D638, 695, 790. PLATES AND SHAPES TO BE FY = 5.35 KSI LW (SAFETY FACTOR OF 8), .945 KSI CW (SAFETY FACTOR OF 8) MIN.
- IF FIELD FABRICATION IS REQUIRED, ALL CUT EDGES AND DRILLED HOLES TO BE SEALED USING VINYL ESTER SEALING KIT SUPPLIED BY THE MANUFACTURER.
- 3. ALL FASTENERS TO BE 1/2" DIA FRP THREADED ROD WITH FIBER REINFORCED THERMOPLASTIC NUT, SPACED AT 12 INCHES ON CENTER MAXIMUM, U.N.O., FOR PANELS AND AS DESIGNED FOR STRUCTURAL MEMBERS
- THE COLOR AND SURFACE PATTERN OF EXPOSED FRP PANELS SHALL MATCH THE EXTERIOR OF THE EXISTING BUILDING, U.N.O.
- 5. STUD/NUT ASSEMBLIES SHOULD BE LUBRICATED FOR INSTALLATION
- 6. ENSURE BEARING SURFACES OF THE NUTS ARE PARALLEL TO THE SURFACES BEING FASTENED.
- 7. TORQUE BOLTS ACCORDING TO THE FOLLOWING TABLE:

INST	TALLATION TORQUE	TABLE	
SIZE	ULTIMATE TORQUE STRENGTH	RECOMMENDED MAXIMUM INSTALLATION TORQUE	
3/8-16 UNC	8 FT-LBS	4 FT-LBS	
1/2-13 UNC	18 FT-LBS	8 FT-LBS	
5/8-11 UNC	35 FT-LBS	16 FT-LBS	
3/4-10 UNC	50 FT-LBS	24 FT-LBS	
1-8 UNC	110 FT-LBS	50 FT-LBS	

- WHEN TIGHTENING FRP STUD/NUT ASSEMBLIES, WRENCHES MUST MAKE FULL CONTACT WITH ALL NUT EDGES. A STANDARD SIX POINT SOCKET IS RECOMMENDED.
- STUD/NUT ASSEMBLIES SHOULD BE BONDED BY APPLYING BONDING AGENT TO ENTIRE NUT AND EXPOSED STUD.
- ALL FRP MATERIALS TO BE PROVIDED BY FIBERGRATE COMPOSITE STRUCTURES, DALLAS TX, OR APPROVED FOLIAL.
- 11. ALL FRP SHAPES TO BE DYNAFORM PULTRUDED STRUCTURAL SHAPES
- 12. ALL FRP PLATES TO BE FIBERPLATE MOLDED FRP PLATE
- 13. ALL FRP PANELS TO BE FIBERPLATE CLADDING PANEL.
- EACH FRP PANEL TO BE IDENTIFIED WITH LARR#25536 AND FIBERGRATE COMPOSITE STRUCTURAL LABEL.
- 15. FRP MATERIAL TO BE CLASSIFIED AS CC1 OR BETTER, AND HAVE MAXIMUM FLAME SPREAD OF 50.
- ALL DESIGN AND CONSTRUCTION TO BE COMPLETED IN ACCORDANCE WITH LOS ANGELES RESEARCH REPORT RR25536. DATED FEBRUARY 1, 2016.
- 17. SPECIAL INSPECTIONS MUST BE PROVIDED FOR ALL FRP INSTALLMENTS. SEE SPECIAL INSPECTION SECTION, THIS SHEET.

RATIO OF EDGE DISTA	NCE TO FRP FAS	TENER DIAMETER
	RANGE	RECOMMENDED
EDGE DISTANCE - CL* BOLT TO END	2.0-4.0	3.0
EDGE DISTANCE - CL* BOLT TO SIDE	1.5-3.5	2.5
BOLT PITCH - CL* TO CL*	4.0-5.0	5.0

#### WOOD CONSTRUCTION NOTES:

- . ALL EXISTING WOOD SHAPES ARE ASSUMED TO BE DOUGLAS FIR-LARCH WITH A REFERENCE DESIGN BENDING VALUE OF 1000 PSI MIN.
- ALL PROPOSED WOOD SHAPES ARE TO BE DOUGLAS FIR-LARCH WITH A REFERENCE DESIGN BENDING VALUE OF 1000 PSI MIN. U.N.O.
- ALL EXISTING AND PROPOSED GLUED LAMINATED TIMBERS ARE TO BE 24F-1.8C DOUGLAS FIR BALANCED WITH A REFERENCE DESIGN BENDING VALUE OF 2400 PSI MIN. U.N.O.

#### MASONRY CONSTRUCTION NOTES:

- ALL BRICK TO BE 1500 PSI MIN. REINFORCING BAR (IF APPLICABLE) TO CONFORM TO ASTM A615 GRADE 60 SPECIFICATIONS. ALL MORTAR TO BE 2000 PSI MIN.
  - FOR INTERIOR/ABOVE GRADE APPLICATIONS TYPE N MORTAR HAVING MINIMUM MODULUS OF RUPTURE OF 100 PSI SHALL BE USED. FOR EXTERIOR/BELOW GRADE APPLICATIONS TYPE M OR S MORTAR HAVING A MINIMUM MODULUS OF RUPTURE OF 133 PSI.
  - BRICK AND MORTAR INSTALLATION TO CONFORM TO MSJC BUILDING CODE REQUIREMENTS FOR MASONRY STRUCTURES.
- ALL CMU TO BE 1500 PSI MIN. REINFORCING BAR (IF APPLICABLE) TO CONFORM TO ASTM A615 GRADE 60 SPECIFICATIONS. ALL MORTAR TO BE 2000 PSI MIN.
  - FOR INTERIOR/ABOVE GRADE APPLICATIONS, TYPE N MORTAR HAVING MINIMUM MODULUS OF RUPTURE OF 64 PSI SHALL BE USED FOR UNGROUTED BLOCKS, AND 158 PSI FOR FULLY GROUTED BLOCKS.
  - FOR EXTERIOR/BELOW GRADE APPLICATIONS TYPE M OR S MORTAR HAVING A MINIMUM MODULUS OF RUPTURE OF 84 PSI SHALL BE USED FOR UNGROUTED BLOCKS, AND 163 PSI FOR FULLY GROUTED BLOCKS.
  - BRICK AND MORTAR INSTALLATION TO CONFORM TO MSJC BUILDING CODE REQUIREMENTS FOR MASONRY STRUCTURES.

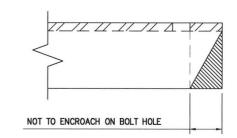
#### TOWER PLUMB & TENSION NOTES:

- PLUMB AND TENSION TOWER UPON COMPLETION OF STRUCTURAL MODIFICATIONS DETAILED IN THESE DRAWINGS.
- RETENSIONING OF EXISTING GUY WIRES SHALL BE PERFORMED AT A TIME WHEN THE WIND VELOCITY IS LESS THAN 10 MPH AT GROUND LEVEL AND WITH NO ICE ON THE STRUCTURE AND GUY WIRES.
- 3. PLUMB THE TOWER WHILE RETENSIONING THE EXISTING GUY WIRES. THE HORIZONTAL DISTANCE BETWEEN THE VERTICAL CENTERLINES AT ANY TWO ELEVATIONS SHALL NOT EXCEED 0.25% OF THE VERTICAL DISTANCE BETWEEN TWO ELEVATIONS FOR LATTICED STRUCTURES.
- 4. THE TWIST BETWEEN ANY TWO ELEVATIONS THROUGHOUT THE HEIGHT OF A LATTICE STRUCTURE SHALL NOT EXCEED 0.5 DEGREES IN 10 FEET. THE MAXIMUM TWIST OVER THE LATTICE STRUCTURE HEIGHT SHALL NOT EXCEED 5 DEGREES.

#### SPECIAL INSPECTIONS NOTES:

- A QUALIFIED INDEPENDENT TESTING LABORATORY, EMPLOYED BY THE OWNER AND APPROVED BY THE JURISDICTION, SHALL PERFORM INSPECTION AND TESTING IN ACCORDANCE WITH THE THE GOVERNING BUILDING CODE, APPLICABLE SECTION(S) AS REQUIRED BY PROJECT SPECIFICATIONS FOR THE FOLLOWING CONSTRUCTION WORK:
- a. STRUCTURAL WELDING (CONTINUOUS INSPECTION OF FIELD WELDS ONLY).
- HIGH STRENGTH BOLTS (PERIODIC INSPECTION OF A325 AND/OR A490 BOLTS) TO BE TIGHTENED PER "TURN-OF-THE-NUT" METHOD.
- c. MECHANICAL AND EPOXIED ANCHORAGES.
- d. FIBER REINFORCED POLYMER.
  - THE SPECIAL INSPECTOR MUST VERIFY THAT THE FRP MATERIAL SPECIFIED ON THE APPROVED DESIGN DOCUMENTS IS BEING INSTALLED.
  - THE SPECIAL INSPECTOR MUST VERIFY THAT ALL CUT EDGES AND DRILLED HOLES ARE PROPERLY SEALED USING A VINYL ESTER SEALING KIT SUPPLIED BY THE MANUFACTURER.
- THE SPECIAL INSPECTOR MUST VERIFY THAT THE STRUCTURE IS BUILT IN ACCORDANCE WITH THE APPROVED DESIGN DOCUMENTS.
- THE INSPECTION AGENCY SHALL SUBMIT INSPECTION AND TEST REPORTS TO THE BUILDING DEPARTMENT, THE ENGINEER OF RECORD, AND THE OWNER UNLESS THE FABRICATOR IS APPROVED BY THE BUILDING OFFICIAL TO PERFORM WORK WITHOUT THE SPECIAL INSPECTIONS.

# MAXIMUM ALLOWABLE ANGLE CLIP







0 ISSUED FOR REVIEW VEB 12/15, No Submittal Revision Appld Date: 12/15/17

esigned: NRO Date: 12/15/17
necked: JRJ Date: 12/15/17
oject Number:

MASSACHUSETTS AVENUE MAL02934

FA# 10546838 678 MASSACHUSETTS AVE CAMBRIDGE, MA 02139

Prepared For:



AS NOTED

Date:

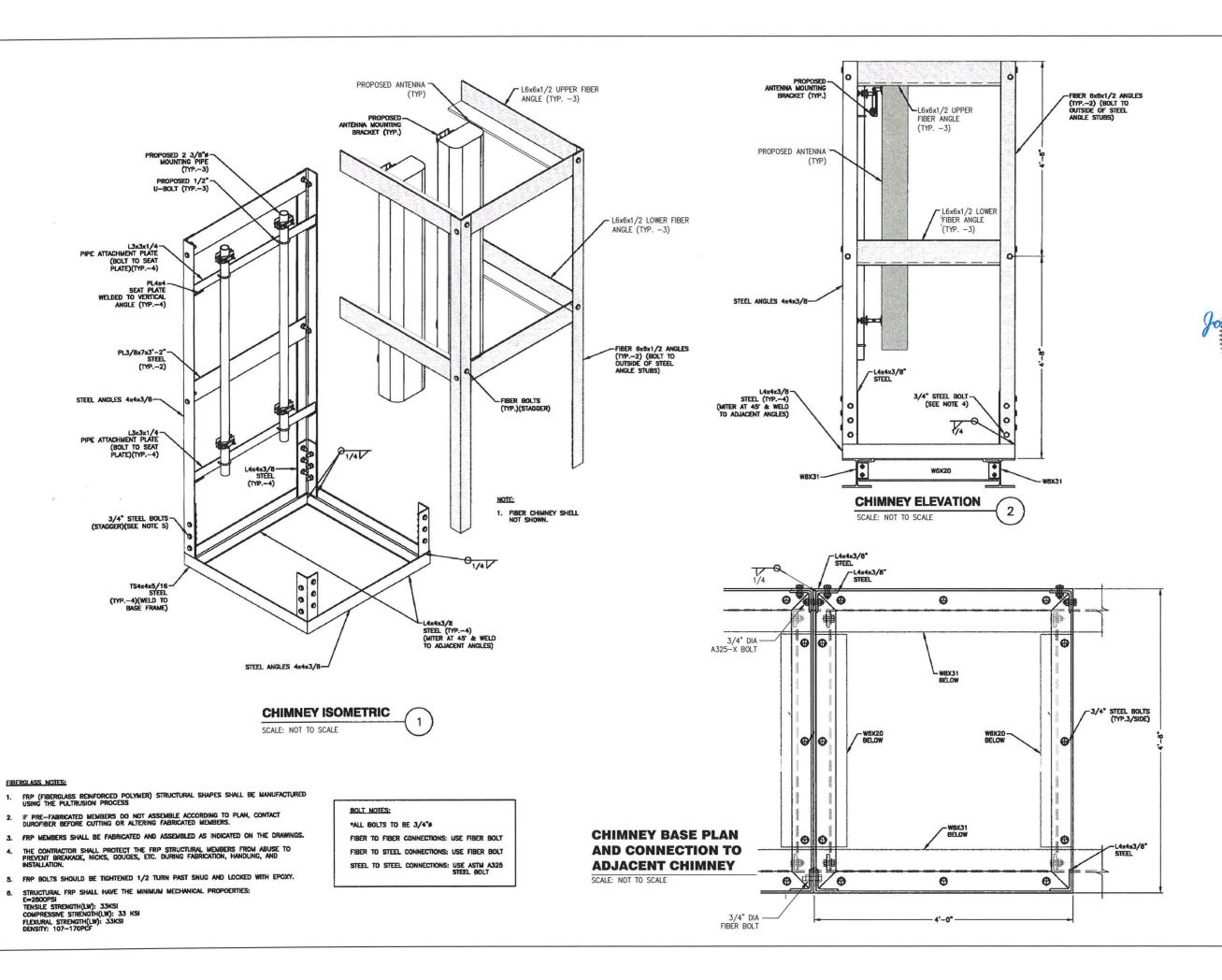
Date: 12/15/17

Drawing T

GENERAL NOTES

Drawing Number

**S2** 



INFINIG

at&t

JOSEPH R. JOHNSTON STRUCTURAL No. 5039 100

Prawn: VEB Date: 12/15/17
Designed: NRO Date: 12/15/17

hecked: JRJ Date: 12/15/17

CAMBRIDGE MASSACHUSETTS AVENUE

MAL02934

FA# 10546838 678 MASSACHUSETTS AVE

CAMBRIDGE, MA 02139

smartlink

**②** 

**ENCLOSURE** 

**DESIGN** 

**S3** 

Drawing Scale:
AS NOTED

12/15/17

awing Number

499-006

8-Port Antenna [Frequency Range]
Dual Polarization [HPBW]

698-960	698-960	1695-2690	1695-2690
X	X	X	X
65°	65°	65°	65°
2°-12°	2°-12°	2.5°-12°	2.5°-12°



Adjust. Electr. DT [ set by FlexRET

# 8-Port Antenna 698–960/698–960/1695–2690/1695–2690 65°/65°/65°/65° 15.5/15.5/18/18dBi 2°-12°/2°-12°/2.5°-12°/2.5°-12°T

R2

Type No.  Left side, lowband		80010965 R1, connector 1-2			
Frequency Range	MHz	698 – 806	790 – 862	824 – 894	880 - 960
Gain at mid Tilt	dBi	14.8	15.4	15.6	15.9
Gain over all Tilts	dBi	14.8 ± 0.6	15.4 ± 0.4	15.6 ± 0.2	15.8 ± 0.2
Horizontal Pattern:					
Azimuth Beamwidth	0	62 ± 3.9	61 ± 3.2	60 ± 2.7	60 ± 2.1
Front-to-Back Ratio, Total Power, ± 30°	dB	> 22	> 25	> 27	> 25
Vertical Pattern:					
Elevation Beamwidth	0	11.9 ± 0.8	11.0 ± 0.8	10.5 ± 0.4	10.2 ± 0.4
Electrical Downtilt continuously adjustable	0	2.0 – 12.0			
Tilt Accuracy	0	< 0.7	< 0.7	< 0.7	< 0.7
First Upper Side Lobe Suppression	dB	> 14	> 14	> 15	> 14
Cross Polar Isolation	dB	> 30			
Port to Port Isolation	dB	> 27 (R1 // R2) > 30 (R1 // Y1, Y2)			
Max. Effective Power per Port	W	400 (at 50 °C ambient temperature)			
Max. Effective Power Port 1–2	W	800 (at 50 °C ambient temperature)			



Values based on NGMN-P-BASTA (version 9.6) requirements.

Right side, lowband			R2, conne	ector 3-4	
			698-	-960	
Frequency Range	MHz	698 – 806	790 – 862	824 - 894	880 – 960
Gain at mid Tilt	dBi	14.8	15.3	15.5	15.8
Gain over all Tilts	dBi	$14.8 \pm 0.6$	15.3 ± 0.3	$15.5 \pm 0.3$	15.7 ± 0.3
Horizontal Pattern:					
Azimuth Beamwidth	0	$63 \pm 3.6$	62 ± 1.8	62 ± 2.1	$60 \pm 3.7$
Front-to-Back Ratio, Total Power, ± 30°	dB	> 22	> 24	> 26	> 27
Vertical Pattern:					
Elevation Beamwidth	0	11.6 ± 0.7	11.0 ± 0.6	10.7 ± 0.4	10.2 ± 0.5
Electrical Downtilt continuously adjustable	0	2.0 – 12.0			
Tilt Accuracy	0	< 0.7	< 0.6	< 0.6	< 0.5
First Upper Side Lobe Suppression	dB	> 14	> 16	> 16	> 16
Cross Polar Isolation	dB	> 30			
Port to Port Isolation	dB	> 27 (R2 // R1) > 30 (R2 // Y1, Y2)			
Max. Effective Power per Port	W	400 (at 50 °C ambient temperature)			
Max. Effective Power Port 3–4	W	800 (at 50 °C ambient temperature)			

Values based on NGMN-P-BASTA (version 9.6) requirements.

Left side, highband				Y1, connector 5-6		
				1695-2690		
Frequency Range	MHz	1695 - 1880	1850 – 1990	1920 – 2180	2300 – 2400	2490 - 2690
Gain at mid Tilt	dBi	17.6	17.9	18.3	18.1	18.1
Gain over all Tilts	dBi	$17.5 \pm 0.4$	17.8 ± 0.4	18.1 ± 0.5	18.0 ± 0.6	$18.0 \pm 0.4$
Horizontal Pattern:						
Azimuth Beamwidth	0	62 ± 5.1	65 ± 4.1	62 ± 7.2	56 ± 4.1	57 ± 5.1
Front-to-Back Ratio, Total Power, ± 30°	dB	> 22	> 25	> 25	> 25	> 25
Vertical Pattern:						
Elevation Beamwidth	٥	$6.4 \pm 0.5$	$5.9 \pm 0.3$	$5.5 \pm 0.4$	$4.8 \pm 0.3$	$4.4 \pm 0.2$
Electrical Downtilt continuously adjustable	0			2.5 – 12.0		
Tilt Accuracy	0	< 0.2	< 0.1	< 0.2	< 0.3	< 0.2
First Upper Side Lobe Suppression	dB	> 19	> 18	> 16	> 18	> 16
Cross Polar Isolation	dB	> 28				
Port to Port Isolation	dB	> 30 (Y1 // R1, R2, Y2)				
Max. Effective Power per Port	W	200 (at 50 °C ambient temperature)				
Max. Effective Power Port 5-6	W	400 (at 50 °C ambient temperature)				

Values based on NGMN-P-BASTA (version 9.6) requirements.

936.5306/b.1 ngmn 04.24.02.03 Subject to alteration.

Right side, highband				Y2, connector 7-8		
				1695-2690		
Frequency Range	MHz	1695 – 1880	1850 – 1990	1920 – 2180	2300 – 2400	2490 – 2690
Gain at mid Tilt	dBi	17.5	18.0	18.3	18.2	17.9
Gain over all Tilts	dBi	$17.4 \pm 0.4$	17.8 ± 0.4	18.1 ± 0.6	18.0 ± 0.7	17.8 ± 0.7
Horizontal Pattern:						
Azimuth Beamwidth	0	$65 \pm 4.7$	66 ± 4.7	62 ± 7.8	57 ± 3.8	59 ± 7.1
Front-to-Back Ratio, Total Power, ± 30°	dB	> 24	> 26	> 26	> 25	> 24
Vertical Pattern:			`			
Elevation Beamwidth	0	$6.4 \pm 0.4$	$5.9 \pm 0.3$	$5.5 \pm 0.5$	$4.8 \pm 0.3$	$4.4 \pm 0.3$
Electrical Downtilt continuously adjustable	0			2.5 – 12.0		
Filt Accuracy	0	< 0.2	< 0.2	< 0.2	< 0.3	< 0.2
First Upper Side Lobe Suppression	dB	> 18	> 18	> 15	> 17	> 16
Cross Polar Isolation	dB			> 28		
Port to Port Isolation	dB		> 30 (Y2 // R1, R2, Y1)			
Max. Effective Power per Port	W	200 (at 50 °C ambient temperature)				
Max. Effective Power	W	400 (at 50 °C ambient temperature)				

#### 8-Port Antenna

#### KATHREIN

Electrical specifications, all systems			
Impedance Ω		50	
VSWR		< 1.5	
Return Loss	dB	> 14	
Interband Isolation	dB	> 27	
Passive Intermodulation	dBc	< -153 (2 x 43 dBm carrier)	
Polarization	0	+45, -45	
Max. Effective Power for the Antenna	W	1200 (at 50 °C ambient temperature)	

Values based on NGMN-P-BASTA (version 9.6) requirements.

Mechanical specifications			
Input		8 x 4.3-10	female
Connector Position		botto	m
Adjustment Mechanism	l	FlexRi continuously a	
Wind load (at Rated Wind Speed: 150 km/h) (93 mph)	N   Ibf	Frontal: Maximal:	1130   254 1140   256
Max. Wind Velocity km/h mph		241 150	
Height / Width / Depth	mm inches	1999 / 508 / 175 78.7 / 20.0 / 6.9	
Category of Mounting Hardware		XH (X-He	eavy)
Weight k		44.3 / 49.3 (clamps incl.) 97.6 / 108.6 (clamps incl.)	
Packing Size	mm inches	2200 / 542 / 268 86.6 / 21.3 / 10.6	
Scope of Supply		Panel, FlexF clamps for 55- 2.2-4.5 inches	-115 mm

#### **Accessories** (order separately if required)

Type No.	Description	Remarks mm   inches	Weight approx. kg   lb	Units per antenna
85010097	2 clamps	Mast diameter: 110 - 220   4.3 - 8.7	9.4   20.7	1
85010099	1 downtilt kit	Downtilt angle: 0° – 13°	10.6   23.4	1
86010154	Site Sharing Adapter	3-way (see figure below)	0.7   1.5	
86010155	Site Sharing Adapter	6-way (see figure below)	1.4   3.1	
86010162	Gender Adapter	Solely to be used in combination with	0.045   0.099	1
86010163	Port Extender	the FlexRET module 86010153vo1	0.16   0.35	1

#### Accessories (included in the scope of supply)

85010096	2 clamps	Mast diameter: 55 - 115   2.2 - 4.5	5.0   11.0	1
86010153vo1	FlexRET			1

For downtilt mounting use the clamps for an appropriate mast diameter together with the downtilt kit. Wall mounting: No additional mounting kit needed.

Reflector screen: Aluminum.

Fiberglass housing: It covers totally the internal antenna components. The special design reduces the sealing areas to a minimum and guarantees the best weather protection. Fiberglass material guarantees optimum performance with regards to stability, stiffness, UV resistance and painting. The color of the radome is light grey. **All nuts and bolts:** Stainless steel or hot-dip galvanized steel.

BTS2

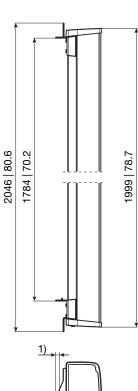
BTS3

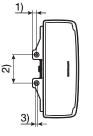
BTS4

#### **Grounding:** The metal parts of the antenna including the mounting kit and the inner conductors are DC grounded. Configuration example Configuration example with Site Sharing Adapter 86010154 with Site Sharing Adapter 86010155 FlexRET FlexRET FlexRET FlexRET FlexRET FlexRET Site Sharing Adapter Site Sharing Adapter 3-way 6-way AISG AISG BTS1 BTS2 BTS3

BTS1

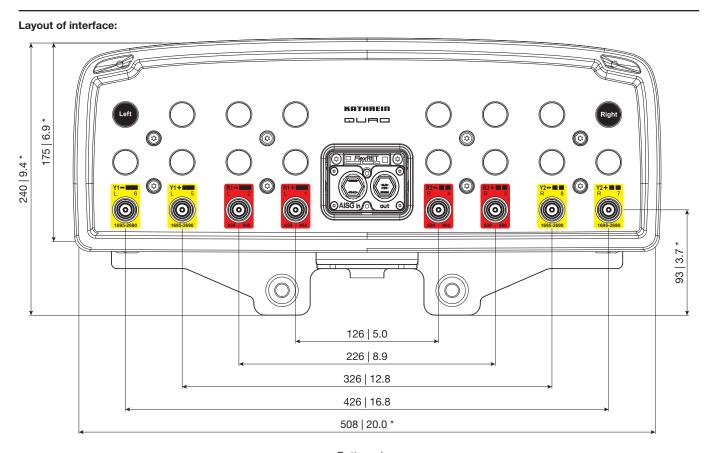
For more information please refer to the respective data sheets.





1) 22 | 0.9 2) 150 | 5.9 3) Ø 11 | 0.4

All dimensions in mm | inches



Bottom view
\* Dimensions refer to radome
All dimensions in mm | inches

#### **Correlation Table**

Frequency range	Array	Connector
698- 960 MHz	R1	1-2
698- 960 MHz	R2	3-4
1695-2690 MHz	Y1	5-6
1695-2690 MHz	Y2	7-8



#### **Order Information**

Model	Description
80010965	8-Port antenna with mounting bracket
80010965K	8-Port antenna with mounting bracket and mechanical tilt bracket

Any previous data sheet issues have now become invalid.

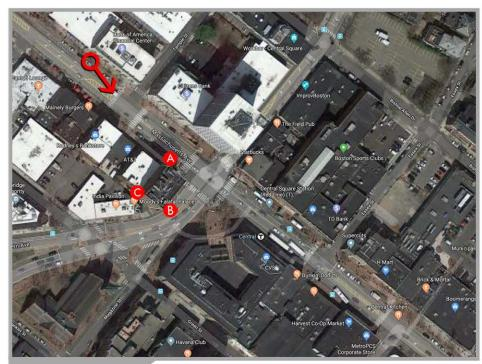
All specifications are subject to change without notice. The latest specifications are available at www.kathreinusa.com

**80010965** Page 5 of 5



## CAMBRIDGE MASSACHUSETTS AVENUE





@2016 Google Maps

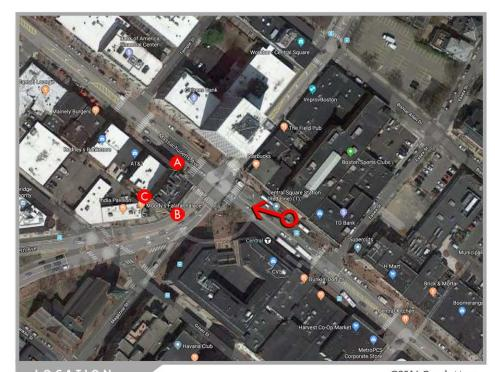






## CAMBRIDGE MASSACHUSETTS AVENUE





@2016 Google Maps





PROPOSE



## CAMBRIDGE MASSACHUSETTS AVENUE









EXISTING



## CAMBRIDGE MASSACHUSETTS AVENUE











# REPORT OF RADIO FREQUENCY ENGINEER

The undersigned hereby states the following in support of the application by New Cingular Wireless PCS, LLC by and through its manager AT&T Mobility Corporation ("AT&T") to install additional antennas and remote radio units on the existing building and as shown of the plans submitted with the application (the "Facility") located at 678 Massachusetts Ave., in Cambridge, MA 02139 (the "Site").

- 1. I am a Radio Frequency Engineer employed by AT&T, with an office located at 550 Cochituate Road, Framingham, Massachusetts. My primary responsibilities include radio frequency design and planning in the State of Massachusetts, including the City of Cambridge and surrounding communities.
- 2. As enabled under its Federal Communications Commission ("FCC") License, AT&T seeks to design its wireless network to provide reliable and adequate wireless services to its customers, whether those customers are on the street, in a vehicle, or in a building. Providing reliable and adequate service to its customers in each context is critical for AT&T to provide the quality of wireless service that customers demand, and to meet the objectives of Congress that a robust, competitive and low cost wireless communications capacity be developed to serve the entire nation.
- 3. AT&T is enhancing its high-speed data services network commonly referred to as "long term evolution" ("LTE"). AT&T is using its best efforts, to the maximum extent possible, to install the enhanced LTE network utilizing existing AT&T sites and facilities to avoid the need to construct new tower sites and antenna facilities.
- 4. I have thoroughly reviewed the radio frequency engineering studies, reports and computer models prepared by AT&T with respect to the Facility.
- 5. In order to build out its LTE network and meet customer demand, AT&T must modify the existing facility at 678 Massachusetts Ave., Cambridge, MA to provide better LTE coverage to area.
- 6. Based on the radio frequency studies, reports and computer models prepared in connection with this project, it is my professional assertion that there is inadequate LTE network service available across each licensed band to adequately address the demand of AT&T customers within the City of Cambridge, especially in the surrounding areas and neighborhoods surrounding the Site.
- 7. Based on the radio frequency studies, reports and computer models prepared in connection with this Facility, it is my further professional opinion that AT&T would be able to achieve the coverage objective by filling these significant gaps in coverage through the modification of the Facility at the Site.
- 8. The Facility will enhance AT&T's ability to provide adequate coverage in the area and will increase its capacity to better serve the residents and businesses around these areas of Cambridge and to individuals traveling through these areas.
- 9. The Facility will be in compliance with the FCC Guidelines for Evaluating the Environmental Effects of Radio Frequency Radiation. The proposed modifications to the Facility will not cause any adverse health risks. The proposed modifications will not interfere with emergency communications systems.





- 10. The Facility will be installed, erected, maintained and used in compliance with all applicable Federal, State and local regulations, including, but not limited to: the radio frequency emissions regulations set forth in the federal Telecommunications Act of 1996, and applicable regulations administered by the Federal Aviation Administration and the FCC.
- 11. The proposed modifications will generate no vibrations, noise or fumes.
- 12. Based upon the best radio frequency technology available at this time, it is my professional opinion that the Facility is at the height that is needed to ensure adequate service to area residents and businesses within the geographic area described above.

Executed this \_\_\_\_10th\_\_\_\_ day of May, 2018.

Jobet Mariano,

RF ENGINEER, AT&T



# **Structural Analysis Report**

January 30, 2018

AT&T Site Name	MAL02934
AT&T FA#	10546838
AT&T PACE #	MRCTB0293994 / MRCTB024160
AT&T PTN#	2101A0B8N1 / 2101A0B8M1
Infinigy Job Number	499-006
Client	Smartlink
Proposed Carrier	AT&T
Pace Job#:	MRCTB025054; MRCTB025082
PTN#:	2101A0CK0F; 2101A0CK0Z
Site Location	678 Massachusetts Ave, Cambridge, MA 02139 42.3654660° N NAD83
	71.1044240° W NAD83
Structure Type	Rooftop Concealment Frame
Overturning Increase	9.84%
Overall Result	Pass

Upon reviewing the results of this analysis, it is our opinion that the structure meets the specified TIA and ASCE code requirements. The rooftop frame is therefore deemed adequate to support the existing and proposed loading as listed in this report.



Nathaniel R. Ober, E.I.T. Northeast Structural Region Lead

#### Structural Analysis Report

## January 30, 2018

## **Contents**

Introduction	3
Supporting Documentation	3
Analysis Code Requirements	3
Conclusion	3
Final Loading Configuration	4
Structure Usages	5
Assumptions and Limitations	5
Calculations	Appended

MAL02934 Page | 2

January 30, 2018

#### **Introduction**

Infinigy Engineering has been requested to perform a structural analysis on the existing antenna supporting structure. All supporting documents have been obtained from the client and are assumed to be accurate and applicable to this site. The structure was analyzed using RISA-3D v. 16.0.1 structural analysis software.

#### **Supporting Documentation**

<b>Proposed Loading</b>	Infinigy CD's Site #MAL02934, dated December 11, 2017
Previous Design	Dewberry Job #50048587, dated February 5, 2014

#### **Analysis Code Requirements**

Wind Speed	128 mph (3-Second Gust, V <sub>ULT</sub> )
Wind Speed w/ ice	40 mph (3-Second Gust) w/ <sup>3</sup> / <sub>4</sub> " ice
TIA Revision	ANSI/TIA-222-G
Adopted IBC	2015 IBC / 2017 Massachusetts State Building Code, 9 <sup>th</sup> Ed.
Structure Class	II
Exposure Category	В
Topographic Category	1
Calculated Crest Height	0 ft

#### Conclusion

Upon reviewing the results of this analysis, it is our opinion that the structure meets the specified TIA and ASCE code requirements. The rooftop frame is therefore deemed adequate to support the existing and proposed loading as listed in this report.

If you have any questions, require additional information, or actual conditions differ from those as detailed in this report please contact me via the information below:

Nathaniel R Ober E.I.T. Northeast Structural Region Lead | Infinigy 1033 Watervliet Shaker Road, Albany, NY 12205 (O) (518) 690-0790 | (M) (303) 704-0322 nober@infinigy.com | www.infinigy.com

MAL02934 Page | 3

January 30, 2018

#### **Final Loading Configuration**

Rad Center (ft)	Qty.	Appurtenance	Mount Type	Carrier
	3	Kathrein 800-10965		AT&T
	9	CCI HPA-65R-BUU-H6		
	9	Ericsson RRUS-11	Rooftop Concealment Frame	
82.0	3	Ericsson RRUS-E2		
62.0	6	Ericsson RRUS-32		
	3	Ericsson B14 4478	Traine	
	9	Ericsson RRUS-12		
	6	Raycap DC6-48-60-18-8F		

<sup>\*\*</sup>Dishes are all mounted directly to the building, Per TIA-222-G Figure 2-11, no wind load increase occurs due to shielding.

#### **Structure Usages**

FRP Leg	46.1	Pass
FRP Horizontal	7.6	Pass
Steel Leg	11.7	Pass
Steel Horizontal	43.7	Pass
Mount Pipe	11.9	Pass
RATING =	46.1	Pass

#### **Assumptions and Limitations**

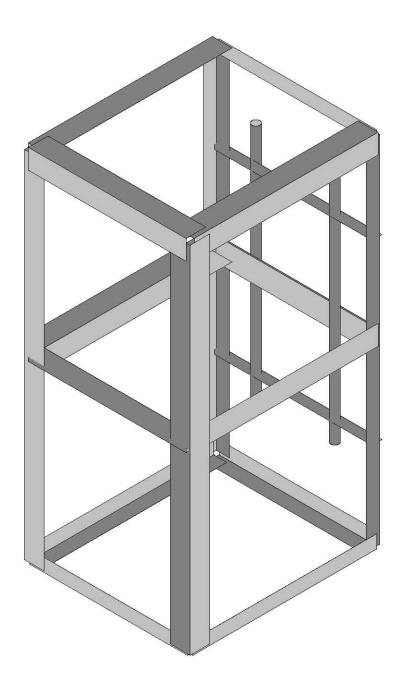
Our structural calculations are completed assuming all information provided to Infinigy Engineering is accurate and applicable to this site. For the purposes of calculations, we assume an overall structure condition of "like new" and all members, connections, anchors, and masonry to be free of corrosion and/or structural defects. The structure owner and/or contractor shall verify the structure's condition prior to installation of any proposed equipment. If actual conditions differ from those described in this report Infinigy Engineering should be notified immediately to complete a revised evaluation.

Our evaluation is completed using standard TIA, AISC, ACI, and ASCE methods and procedures. Our structural results are proprietary and should not be used by others as their own. Infinigy Engineering is not responsible for decisions made by others that are or are not based on our supplied assumptions and conclusions.

This report is an evaluation of the rooftop mounted equipment and/or antenna supporting structures to be proposed or modified as shown in the referenced construction drawings. Applicable building element adequacy to support these structures is also evaluated when the applied forces increase significantly based on engineering judgment.

MAL02934 Page | 4





#### Envelope Only Solution

Infinigy Engineering PLLC		
NRO	MAL02934	Dec 19, 2017 at 7:52 AM
499-006		MAL02934.r3d

MAL02934 Site Name: Client: Smartlink Carrier: AT&T Engineer: NRO 1/30/2018 Date:



INFINIGY WIND LOAD CALCULATOR 3.0.2

#### Site Information Inputs:

2015 IBC Adopted Building Code: Structure Load Standard: ASCE 7-10 Antenna Load Standard: ASCE 7-10 Structure Risk Category: Ш Structure Type: Rooftop Number of Sectors Structure Shape 1: Flat

Rooftop Inputs: Rooftop Wind Speed-Up?: No

#### Wind Loading Inputs:

Design Wind Velocity:	128	mph (ultimate 3-second gust)
Wind Centerline 1 ( $z_1$ ):	90.0	ft
Side Face Angle (θ):	90	degrees
Exposure Category:	В	
Topographic Category:	1	

Wind with No Ice							
q <sub>z</sub> (psf)	F <sub>ST</sub> (psf)						
34.19	0.85	53.76					

Wind with Ice						
q <sub>z</sub> (psf) Gh F <sub>ST</sub> (psf						
3.34	0.85	10.20				

#### Ice Loading Inputs:

Is Ice Loading Needed?:	Yes	
Ice Wind Velocity:	40	mph (ultimate 3-second gust)
Base Ice Thickness:	1.00	in

Input Appurtenance Information and Load Placements:											
A manusta managa Nama	Flavortian (ft)	Total	V-	Front	Side	q <sub>z</sub>	EPA	Fz	Fx	Fz(90)	Fx(0)
Appurtenance Name	Qua	Quantity	Ka	Shape	Shape	(psf)	(ft <sup>2</sup> )	(lbs)	(lbs)	(lbs)	(lbs)
Kathrein 800-10965	90.0	3	1.00	Flat	Flat	34.19	13.81	401.42	169.51	169.51	401.42
CCI HPA-65R-BUU-H6	90.0	3	1.00	Flat	Flat	34.19	9.49	275.66	159.42	159.42	275.66
CCI HPA-65R-BUU-H6	90.0	3	1.00	Flat	Flat	34.19	9.49	275.66	159.42	159.42	275.66
CCI HPA-65R-BUU-H6	90.0	3	1.00	Flat	Flat	34.19	9.49	275.66	159.42	159.42	275.66
Ericsson RRUS-11	90.0	9	1.00	Flat	Flat	34.19	2.78	80.92	34.50	34.50	80.92
Ericsson RRUS-E2	90.0	3	1.00	Flat	Flat	34.19	3.15	91.44	42.21	42.21	91.44
Ericsson RRUS-32	90.0	6	1.00	Flat	Flat	34.19	2.74	79.70	48.47	48.47	79.70
Ericsson B14 4478	90.0	3	1.00	Flat	Flat	34.19	3.15	91.44	42.21	42.21	91.44
Ericsson RRUS-12	90.0	9	1.00	Flat	Flat	34.19	3.14	91.35	36.70	36.70	91.35
Raycap DC6-48-60-18-8F	90.0	6	1.00	Round	Round	34.19	1.21	35.21	35.21	35.21	35.21



Company : Infinigy Engineering PLLC
Designer : NRO
Job Number : 499-006 Model Name : MAL02934

Dec 19, 2017 7:50 AM Checked By: JRJ

#### **Member Primary Data**

	Label	I Joint	J Joint	K Joint	Rotate(deg)	Section/Shape	Type	Design List	Material	Design Rules
1	M1	N1	N2		180	FRP Angle	Beam	Single Angle	FRP	Typical
2	M2	N2	N3		180	FRP Angle	Beam	Single Angle	FRP	Typical
3	M3	N4	N3		270	FRP Angle	Beam	Single Angle	FRP	Typical
4	M4	N5	N6		270	FRP Angle	Beam	Single Angle	FRP	Typical
5	M5	N7	N8		90	Steel Angle	Beam	Single Angle	A36 Gr.36	Typical
6	M6	N8	N9		90	Steel Angle	Beam	Single Angle	A36 Gr.36	Typical
7	M7	N10	N9			Steel Angle	Beam	Single Angle	A36 Gr.36	Typical
8	M8	N11	N12			Steel Plate	Beam	RECT	A36 Gr.36	Typical
9	M9	N8	N2		180	FRP Angle	Beam	Single Angle	FRP	Typical
10	M10	N11	N5		270	FRP Angle	Beam	Single Angle	FRP	Typical
11	M11	N12	N6			FRP Angle	Beam	Single Angle	FRP	Typical
12	M12	N3	N9		180	FRP Angle	Beam	Single Angle	FRP	Typical
13	M13	N13	N14		270	Mount Angle	Beam	Single Angle	A36 Gr.36	Typical
14	M14	N15	N16		270	Mount Angle	Beam	Single Angle	A36 Gr.36	Typical
15	M15	N21	N19			Mount Pipe	Beam	Pipe	A53 Gr.B	Typical
16	M16	N22	N20			Mount Pipe	Beam	Pipe	A53 Gr.B	Typical
17	M17	N1	N7			Steel Angle	Beam	Single Angle	A36 Gr.36	Typical
18	M18	N7	N10			Steel Angle	Beam	Single Angle	A36 Gr.36	Typical
19	M19	N10	N4			Steel Angle	Beam	Single Angle	A36 Gr.36	Typical
20	M20	N4	N1			Steel Angle	Beam	Single Angle	A36 Gr.36	Typical

#### **Material Takeoff**

	Material	Size	Pieces	Length[in]	Weight[K]
1	Hot Rolled Steel				
2	A36 Gr.36	L3x3x4	2	96	0
3	A36 Gr.36	L4x4x6	7	472	.4
4	A36 Gr.36	RE7X0.375	1	48	0
5	A53 Gr.B	PIPE 2.0	2	144	0
6	FRP	L6x6x8	8	536	.2
7	Total HR Steel		20	1296	.7

#### **Basic Load Cases**

	BLC Description	Category	X Gravity	Y Gravity	Z Gravity	Joint	Point	Distributed	Area(Me	Surface(P
1	Self Weight	DĽ		-1	•		4		,	,
2	Wind Load AZI 000	WLZ							1	
3	Wind Load AZI 090	WLX							1	
4	Ice Weight	OL1					4	20		
5	Wind + Ice Load AZI	OL2							1	
6	Wind + Ice Load AZI	OL3							1	
7	BLC 2 Transient Area	None						19		
8	BLC 3 Transient Area	None						14		
9	BLC 5 Transient Area	None						19		
10	BLC 6 Transient Area	None						14		

#### **Load Combinations**

	Description	SolPI	)SR.	.BLC	Fact																		
1	1.4D	Yes Y	<b>'</b>	DL	1.4																		
2	1.2D + 1W	Yes Y	<b>'</b>	DL	1.2	WLZ	1																
3	1.2D + 1W	Yes Y	<b>'</b>	DL	1.2	WLZ	.866	W	.5														
4	1.2D + 1W	Yes Y	<b>'</b>	DL	1.2	WLZ	.5	W	.866														
5	1.2D + 1W	Yes Y	<b>'</b>	DL	1.2			W	1														



Company Designer Job Number

: Infinigy Engineering PLLC: NRO: 499-006 Model Name : MAL02934

Dec 19, 2017 7:50 AM Checked By: JRJ

#### **Load Combinations (Continued)**

	Description SolPDS	RBLC Fact	BLC	Fact	.BLC	Fact	.BLC	Fact	BLC	Fact	.BLC	Fact								
6	1.2D + 1W. Yes Y			5																
7	1.2D + 1WYes Y	DL 1.2	WLZ	866	W	.5														
8	1.2D + 1W. Yes Y	DL 1.2																		
9	1.2D + 1W. Yes Y	DL 1.2			W	5														
10	1.2D + 1W. Yes Y			5		866														
11	1.2D + 1WYes Y	DL 1.2			W	-1														
12	1.2D + 1WYes Y		WLZ	.5	W	866														
13	1.2D + 1WYes Y	DL 1.2	WLZ	.866	W	5														
14	0.9D + 1WYes Y	DL .9																		
15	0.9D + 1WYes Y	DL .9	WLZ	.866	W	.5														
16	0.9D + 1WYes Y	DL .9			W	.866														
17	0.9D + 1WYes Y	DL .9			W	1														
18	0.9D + 1WYes Y	DL .9	WLZ	5	W	.866														
19	0.9D + 1WYes Y	DL .9	WLZ	866	W	.5														
20	0.9D + 1WYes Y	DL .9	WLZ	-1																
21	0.9D + 1WYes Y	DL .9	WLZ	866	W	5														
22	0.9D + 1WYes Y	DL .9	WLZ	5	W	866														
23	0.9D + 1WYes Y	DL .9			W	-1														
24	0.9D + 1WYes Y	DL .9	WLZ	.5	W	866														
25	0.9D + 1WYes Y	DL .9		.866	W	5														
	1.2D + 1.0 Yes Y	DL 1.2	OL1	1																
27	1.2D + 1.0 Yes Y		OL1		OL2															
28			OL1		OL2	.866														
29	1.2D + 1.0 Yes Y	DL 1.2	OL1	1	OL2	.5	OL3	.866												
30	1.2D + 1.0 Yes Y		OL1				OL3													
31	1.2D + 1.0 Yes Y	DL 1.2						.866												
32	1.2D + 1.0 Yes Y		OL1			866	OL3	.5												
33	1.2D + 1.0 Yes Y	DL 1.2			OL2															
34			OL1			866														
35	1.2D + 1.0 Yes Y		OL1		OL2			866												
36	1.2D + 1.0 Yes Y		OL1				OL3	_												
37	1.2D + 1.0 Yes Y		OL1		OL2	<u></u>		866												
38	1.2D + 1.0 Yes Y	DL 1.2	OL1	1	OL2	.866	OL3	5												

#### **Envelope Joint Reactions**

	Joint		X [lb]	LC	Y [lb]	LC	Z [lb]	LC	MX [k-ft]	LC	MY [k-ft]	LC	MZ [k-ft]	LC_
1	N1	max	332.927	16	713.535	34	435.436	15	1.421	4	.006	8	1.496	10
2		min	-327.273	10	-237.056	15	-431.201	9	-1.4	10	006	2	-1.502	16
3	N4	max	440.824	5	716.799	32	428.921	25	1.365	12	.038	11	1.511	24
4		min	-442.115	23	-250.352	25	-425.381	7	-1.359	6	038	5	-1.518	6
5	N7	max	692.06	6	1882.311	5	547.807	2	2.07	14	.002	6	1.519	25
6		min	-667.386	24	-1233.46	23	-549.172	20	-2.093	8	002	24	-1.542	7
7	N10	max	737.057	16	1878.17	11	547.5	2	2.069	14	.04	17	1.573	9
8		min	-763.465	10	-1285.609	17	-549.468	20	-2.094	8	04	11	-1.538	15
9	N25A	max	0	25	77.096	26	0	3	0	9	0	9	0	12
10		min	0	7	20.437	25	0	9	0	15	0	15	0	6
11	N26A	max	0	5	66.083	26	0	20	0	14	0	17	0	17
12		min	0	11	17.518	20	0	2	0	8	0	11	0	11
13	N27	max	254.016	5	77.096	26	0	13	0	19	0	24	0	10
14		min	-254.016	11	20.437	15	0	7	0	13	0	6	0	16
15	N28	max	0	17	66.083	26	98.28	2	0	2	0	13	0	5
16		min	0	23	17.518	14	-98.28	8	0	8	0	7	0	23
17	Totals:	max	2257.92	5	4217.141	32	1935.36	2						
18		min	-2257.92	11	785.253	14	-1935.36	8						



Company Designer Job Number

Model Name

: Infinigy Engineering PLLC: NRO: 499-006

: MAL02934

Dec 19, 2017 7:50 AM Checked By: JRJ

### Envelope AISC 14th(360-10): LRFD Steel Code Checks

	Member	Shape	Code Check	Loc[L0	Shear Che	. Loc[in]	Dir	LC	phi*Pnc [lb]	phi*Pnt [lb]	phi*Mnp	ohi*MnCb_ Eqn_
1	M3	L6x6x8	.461	0 5	.037	0	У	13	14655.647	36351	2.679	5.495 2 H2-1
2	M5	L4x4x6	.446	0 3	.050	27	Z	6	33615.013	92664	4.398	9.831 <sup>2</sup> H2-1
3	M1	L6x6x8	.444	0 1	.037	0	Z	3	14655.647	36351	2.639	5.495 2 H2-1
4	M7	L4x4x6	.437	0 13	.066	27	V	10	33615.013	92664	4.398	9.844 2 H2-1
5	M11	L6x6x8	.334	0 13	.046	0	Z	5	26019.363	36351	2.679	5.461 1 H2-1
6	M14	L3x3x4	.312	0 5	.045	12	Z	5	32732.795	46656	1.688	3.756 1 H2-1
7	M10	L6x6x8	.289	0 3	.019	0	Z	3	26019.363	36351	2.679	5.495 1 H2-1
8	M9	L6x6x8	.267	0 3	.023	0	V	4	26019.363	36351	2.639	5.495 1 H2-1
9	M12	L6x6x8	.238	56 13	.038	56	Z	5	26019.363	36351	2.639	5.495 1 H2-1
10	M13	L3x3x4	.202	12 1	.042	36	Z	11	32732.795	46656	1.688	3.756 1 H2-1
11	M8	RE7X0.375	.153	0 6	.033	0	У	5	3016.254	85050	.664	11.968 2H1-1b
12	M15	PIPE_2.0	.119	6 5	.076	6		5	20866.733	32130		1.872 1H1-1b
13	M16	PIPE_2.0	.118	6 1	.075	6		17	20866.733	32130	1.872	1.872 1H1-1b
14	M6	L4x4x6	.117	48 6	.023	0	V	5	75876.296	92664	4.398	9.886 2 H2-1
15	M4	L6x6x8	.076	24 8	.012	0	ý	3	27518.058	36351	2.639	5.495 1 H2-1
16	M2	L6x6x8	.039	24 2	.008	6.5	Z	4	27518.058	36351	2.679	5.495 1 H2-1
17	M19	L4x4x6	.011	28 1	.004	28	Z	5	70592.718	92664	4.398	9.886 1 H2-1
18	M20	L4x4x6	.004	24 8	.002	24	Z	2	75876.296	92664	4.398	9.886 1 H2-1
19	M17	L4x4x6	.003	56 33	.001	56	٧	27	70592.718	92664	4.398	9.886 1 H2-1
20	M18	L4x4x6	.003	24 2	.001	24	У	28	75876.296	92664	4.398	9.886 1 H2-1





Smartlink on behalf of AT&T Mobility, LLC Site FA – 10546838 Site ID – MA2934 (MRCTB024160) USID – 124255 Site Name – Cambridge Massachusetts Avenue

678 Massachusetts Ave Cambridge, MA 02139

Latitude: N42-21-55.68 Longitude: W71-6-15.93 Structure Type: Rooftop

Report generated date: March 23, 2018

Report by: Young Kim

Customer Contact: Patrick Baker

AT&T Mobility, LLC will be compliant when the remediation recommended in Section 5.2 or other appropriate remediation is implemented.



# **Table of Contents**

1 GENERAL SITE SUMMARY	2
Report SummarySignage Summary	
Fall Arrest Anchor Point Summary	
2 SCALE MAPS OF SITE	3
3 ANTENNA INVENTORY	5
4 EMISSION PREDICTIONS	7
5 SITE COMPLIANCE	13
<ul><li>5.1 SITE COMPLIANCE STATEMENT</li><li>5.2 ACTIONS FOR SITE COMPLIANCE</li></ul>	
6 REVIEWER CERTIFICATION	14
APPENDIX A - STATEMENT OF LIMITING CONDITIONS	15
APPENDIX B - REGULATORY BACKGROUND INFORMATION	N 16
FCC Rules and Regulations	
APPENDIX C - SAFETY PLAN AND PROCEDURES	18
APPENDIX D – RF EMISSIONS	19
APPENDIX E - ASSUMPTIONS AND DEFINITIONS	20
General Model Assumptions  Use of Generic Antennas  Definitions	20
APPENDIX F – REFERENCES	



#### 1 General Site Summary

#### **Report Summary**

AT&T Mobility, LLC	Summary
Access to Antennas Locked?	No
Max Cumulative Simulated RFE	3,978.9% General Public Limit 1" in front of AT&T
Level on the Rooftop	Mobility, LLC's Beta Sector Antenna #7
Max Cumulative Simulated RFE	<1% General Public Limit
Level on the Ground	
FCC & AT&T Compliant?	Will Be Compliant
Optional AT&T Mitigation Items?	No

Note: All existing signage was documented during a previous site visit 3/23/16.

The following documents were provided by the client and were utilized to create this report:

**RFDS:** NEW-ENGLAND\_BOSTON\_MA2934\_2018-LTE-Next-Carrier\_LTE\_om636a\_ 2101A0B8N1\_10546838\_124255\_05-30-2017\_As-Built-In-Progress\_v2.00

CD's: 10546838\_AE201\_180205\_MAL02934\_REV1

**RF Powers Used: RFDS** 

#### Signage Summary

AT&T Signage Locations		INFORMATION	Notice	Notice	CAUTION	CAUTION	
	Information1	Information 2	Notice	Notice 2	Caution	Caution 2	Barriers
Access Point(s)	[1]	<b>[</b> #]	<b>[#</b> ]	<b>[#</b> ]	<b>[#]</b>	<b>[</b> #]	
Alpha	<b></b> [1]	<b>[</b> #]	<b>[#</b> ]	<b>[#</b> ]	<b>[#</b> ]	<b></b> [1]	$\boxtimes$
Beta	<b>[</b> #]	<b>[</b> #]	<b>[#]</b>	<b>[#</b> ]	<b>[#]</b>	⊠[2]	
Gamma	<b>⊠</b> [1]	<b>[</b> #]	<b>[#</b> ]	<b>[#</b> ]	<b>[#]</b>	⊠[2]	

#### **Fall Arrest Anchor Point Summary**

Fall Arrest Anchor & Parapet Info	Parapet Available (Y/N)	Parapet Height (inches)	Fall Arrest Anchor Available (Y/N)
Roof Safety Info	Υ	30-48	N



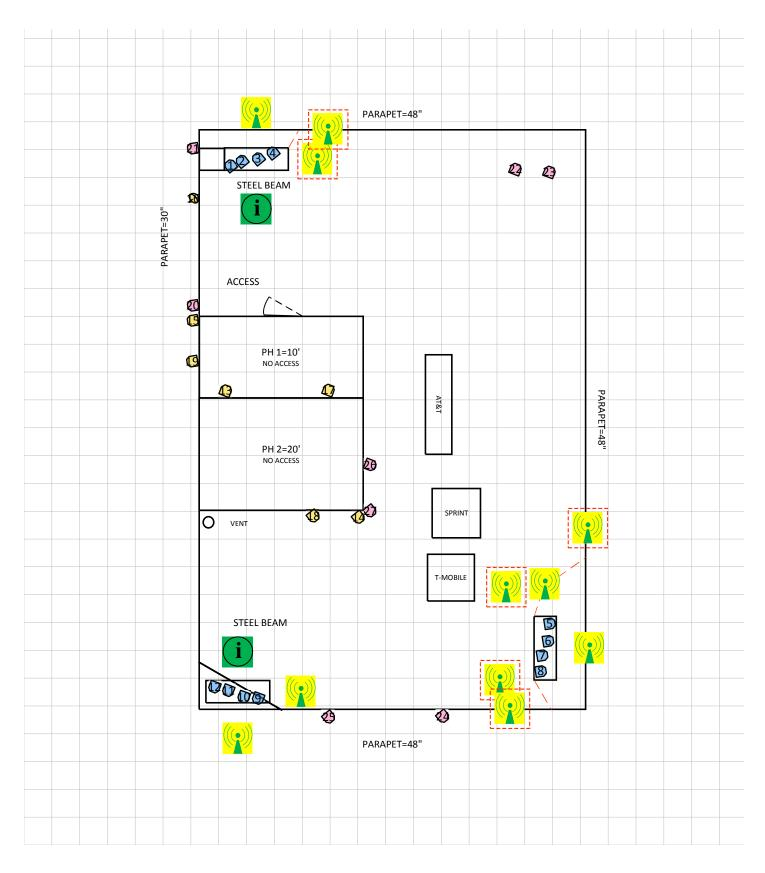
#### 2 Scale Maps of Site

The following diagrams are included:

- Site Scale Map
- RF Exposure Diagram Composite View
- RF Exposure Diagram Detailed View Alpha Sector
- RF Exposure Diagram Detailed View Beta Sector
- RF Exposure Diagram Detailed View Gamma Sector
- RF Exposure Diagram AT&T Mobility, LLC Contribution

#### Site Scale Map For: Cambridge Massachusetts Avenue









#### 3 Antenna Inventory

The following antenna inventory was obtained by the customer and was utilized to create the site model diagrams:

Ant ID	Operator	Antenna Make & Model	Туре	TX Freq (MHz)	Az (Deg)	Hor BW (Deg)	Ant Len (ft)	Ant Gain (dBd)	3G UMTS Radio(s)	4G Radio(s)	Total ERP (Watts)	x	Y	Z
1	AT&T MOBILITY LLC	CCI Antennas HPA-65R-BUU-H6	Panel	850	0	66.2	6	11.68	1	0	321.4	76.8'	179.8'	4'
2	AT&T MOBILITY LLC	CCI Antennas HPA-65R-BUU-H6	Panel	737	0	66.2	6	11.68	0	2	1475.7	78.3'	180.4'	4'
2	AT&T MOBILITY LLC (Proposed)	CCI Antennas HPA-65R-BUU-H6	Panel	850	0	66.2	6	11.68	0	2	1000	78.3'	180.4'	4'
2	AT&T MOBILITY LLC	CCI Antennas HPA-65R-BUU-H6	Panel	2300	0	61.1	6	14.53	0	4	1285.3	78.3'	180.4'	4'
3	AT&T MOBILITY LLC (Proposed)	Kathrein-Scala 800-10965	Panel	737	0	63.9	6.6	12.5	0	4	2951.4	80.5'	180.8'	3.7'
3	AT&T MOBILITY LLC (Proposed)	Kathrein-Scala 800-10965	Panel	2100	0	65.2	6.6	16.48	0	4	5070.3	80.5'	180.8'	3.7'
4	AT&T MOBILITY LLC	CCI Antennas HPA-65R-BUU-H6	Panel	737	0	66.2	6	11.68	0	2	1475.7	82.5'	181.6'	4'
4	AT&T MOBILITY LLC	CCI Antennas HPA-65R-BUU-H6	Panel	1900	0	61.1	6	14.53	0	4	7328.8	82.5'	181.6'	4'
5	AT&T MOBILITY LLC	CCI Antennas HPA-65R-BUU-H6	Panel	850	120	66.2	6	11.68	1	0	321.4	119.8'	118.1'	4'
6	AT&T MOBILITY LLC	CCI Antennas HPA-65R-BUU-H6	Panel	737	120	66.2	6	11.68	0	2	1475.7	119.6'	115.7'	4'
6	AT&T MOBILITY LLC (Proposed)	CCI Antennas HPA-65R-BUU-H6	Panel	850	120	66.2	6	11.68	0	2	1000	119.6'	115.7'	4'
6	AT&T MOBILITY LLC	CCI Antennas HPA-65R-BUU-H6	Panel	2300	120	61.1	6	14.53	0	4	1285.3	119.6'	115.7'	4'
7	AT&T MOBILITY LLC (Proposed)	Kathrein-Scala 800-10965	Panel	737	120	63.9	6.6	12.5	0	4	2951.4	118.8'	113.8'	3.7'
7	AT&T MOBILITY LLC (Proposed)	Kathrein-Scala 800-10965	Panel	2100	120	65.2	6.6	16.48	0	4	5070.3	118.8'	113.8'	3.7'
8	AT&T MOBILITY LLC	CCI Antennas HPA-65R-BUU-H6	Panel	737	120	66.2	6	11.68	0	2	1475.7	118.6'	111 <i>.7</i> '	4'
8	AT&T MOBILITY LLC	CCI Antennas HPA-65R-BUU-H6	Panel	1900	120	61.1	6	14.53	0	4	7328.8	118.6'	111.7'	4'
9	AT&T MOBILITY LLC	CCI Antennas HPA-65R-BUU-H6	Panel	850	240	66.2	6	11.68	1	0	321.4	80.5'	108'	4'
10	AT&T MOBILITY LLC	CCI Antennas HPA-65R-BUU-H6	Panel	737	240	66.2	6	11.68	0	2	1475.7	78.6'	108.2'	4'
10	AT&T MOBILITY LLC (Proposed)	CCI Antennas HPA-65R-BUU-H6	Panel	850	240	66.2	6	11.68	0	2	1000	78.6'	108.2'	4'
10	AT&T MOBILITY LLC	CCI Antennas HPA-65R-BUU-H6	Panel	2300	240	61.1	6	14.53	0	4	1285.3	78.6'	108.2'	4'
11	AT&T MOBILITY LLC (Proposed)	Kathrein-Scala 800-10965	Panel	737	240	63.9	6.6	12.5	0	4	2951.4	76.5'	109.1'	3.7'
11	AT&T MOBILITY LLC (Proposed)	Kathrein-Scala 800-10965	Panel	2100	240	65.2	6.6	16.48	0	4	5070.3	76.5'	109.1'	3.7'
12	AT&T MOBILITY LLC	CCI Antennas HPA-65R-BUU-H6	Panel	737	240	66.2	6	11.68	0	2	1475.7	74.6'	109.5'	4'
12	AT&T MOBILITY LLC	CCI Antennas HPA-65R-BUU-H6	Panel	1900	240	61.1	6	14.53	0	4	7328.8	74.6'	109.5'	4'
13	SPRINT	RFS APXVSPP18-C-A20	Panel	862	60	65	6	13.37	-	-	869.1	76.2'	149.5'	12'
13	SPRINT	RFS APXVSPP18-C-A20	Panel	1900	60	65	6	16.27	-	-	2541.9	76.2'	149.5'	12'
14	SPRINT	RFS APXVSPP18-C-A20	Panel	862	180	65	6	13.37	-	-	869.1	94.1'	132.4'	12'
14	SPRINT	RFS APXVSPP18-C-A20	Panel	1900	180	65	6	16.27	-	-	2541.9	94.1'	132.4'	12'
15	SPRINT	RFS APXVSPP18-C-A20	Panel	862	300	65	6	13.37	-	-	869.1	71.7'	158.9'	0'
15	SPRINT	RFS APXVSPP18-C-A20	Panel	1900	300	65	6	16.27	-	-	2541.9	71.7'	158.9'	0'
16	SPRINT	Generic	Aperture	22075	267.1	2	1	32.66	-	-	73.2	71.8'	175.4'	0'
17	SPRINT	Generic	Panel	2500	60	65	4.1	15.01	-	-	355	90'	149.6'	13'



Ant				TX Freq	Az	Hor BW	Ant Len	Ant Gain	3G UMTS	4G	Total ERP			
ID	Operator	Antenna Make & Model	Type	(MHz)	(Deg)	(Deg)	(ft)	(dBd)	Radio(s)	Radio(s)	(Watts)	X	Y	Z
18	SPRINT	Generic	Panel	2500	180	65	4.1	15.01	-	-	355	88'	132.6'	-2'
19	SPRINT	Generic	Panel	2500	300	65	4.1	15.01	-	-	355	71.7'	153.4'	-2'
20	T-MOBILE	Ericsson AIR 21 B2A B4P	Panel	1900	300	65	4.7	15.37	-	-	2066.1	71.8'	161'	4.7'
21	T-MOBILE	Ericsson AIR 21 B4A B2P	Panel	2100	300	65	4.7	15.37	-	-	2066.1	71.8'	182.1'	4.7'
22	T-MOBILE	Ericsson AIR 21 B2A B4P	Panel	1900	60	65	4.7	15.37	-	-	2066.1	115.2'	179.3'	4.7'
23	T-MOBILE	Ericsson AIR 21 B4A B2P	Panel	2100	60	65	4.7	15.37	-	-	2066.1	119.8'	179'	4.7'
24	T-MOBILE	Ericsson AIR 21 B2A B4P	Panel	1900	180	65	4.7	15.37	-	-	2066.1	105.5'	105.6'	4.7'
25	T-MOBILE	Ericsson AIR 21 B4A B2P	Panel	2100	180	65	4.7	15.37	-	-	2066.1	90.1'	105.5'	4.7'
26	T-MOBILE	Ericsson AIR 21 B2A B4P	Panel	1900	150	65	4.7	15.37	-	-	2066.1	95.6'	139.5'	12.7'
27	T-MOBILE	Ericsson AIR 21 B2A B4P	Panel	2100	180	65	4.7	15.37	-	-	2066.1	95.6'	133.3'	12.7'

NOTE: X, Y and Z indicate relative position of the bottom of the antenna to the origin location on the site, displayed in the model results diagram. Specifically, the Z reference indicates the bottom of the antenna height above the main site level unless otherwise indicated. The distance to the bottom of the antenna is calculated by subtracting half of the length of the antenna from the antenna centerline. Effective Radiated Power (ERP) is provided by the operator or based on Sitesafe experience. The values used in the modeling may be greater than are currently deployed. For other operators at this site the use of "Generic" as an antenna model or "Unknown" for a wireless operator means the information with regard to operator, their FCC license and/or antenna information was not available nor could it be secured while on site. Other operator's equipment, antenna models and powers used for modeling are based on obtained information or Sitesafe experience.

Note: The 850MHz LTE technology is being added to an existing antenna.



#### 4 Emission Predictions

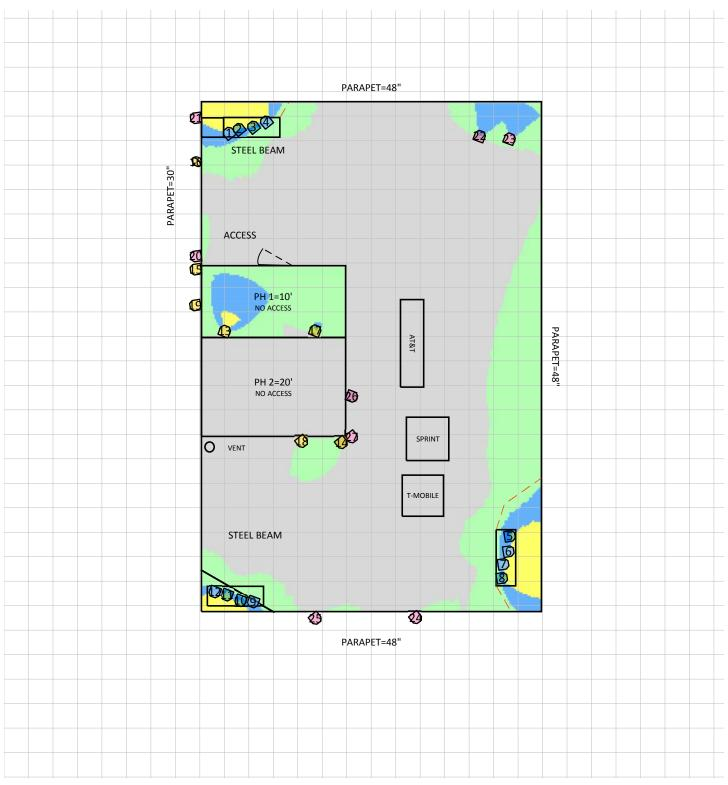
In the RF Exposure Simulations below all heights are reflected with respect to main site level. In most rooftop cases this is the height of the main rooftop and in other cases this can be ground level. Each different height area, rooftop, or platform level is labeled with its height relative to the main site level. Emissions are calculated appropriately based on the relative height and location of that area to all antennas. The total analyzed elevations in the below RF Exposure Simulations are listed below.

- MAIN LEVEL = 0'
- PH 1 = 10'
- PH 2 = 20'

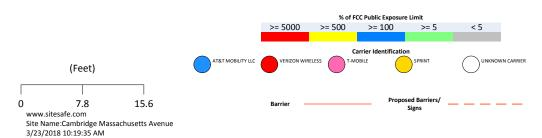
The Antenna Inventory heights are referenced to the same level.

# RF Exposure Simulation For: Cambridge Massachusetts Avenue Composite View



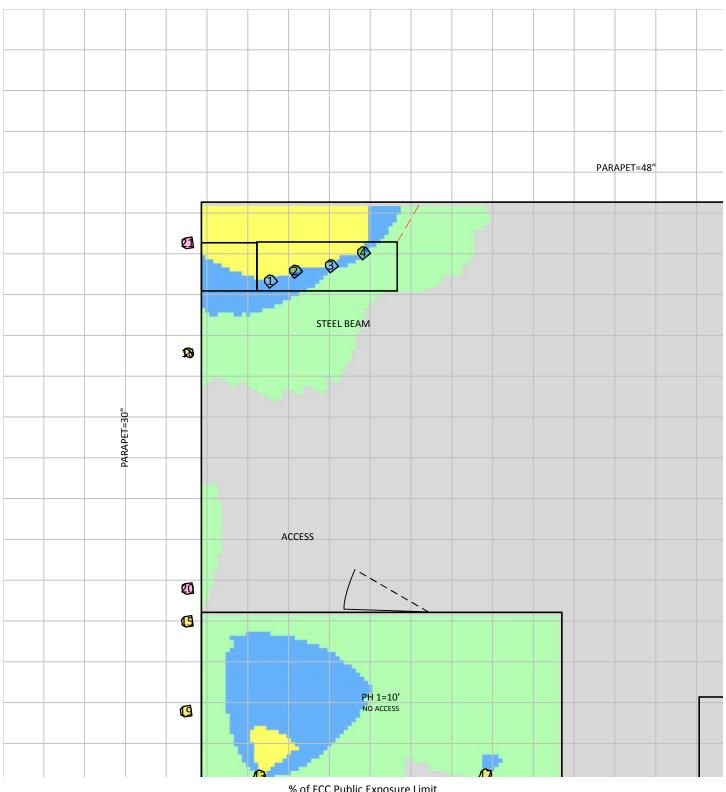


% of FCC Public Exposure Limit Spatial average 0' - 6'

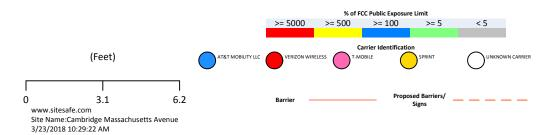


#### RF Exposure Simulation For: Cambridge Massachusetts Avenue Detailed View – Alpha Sector



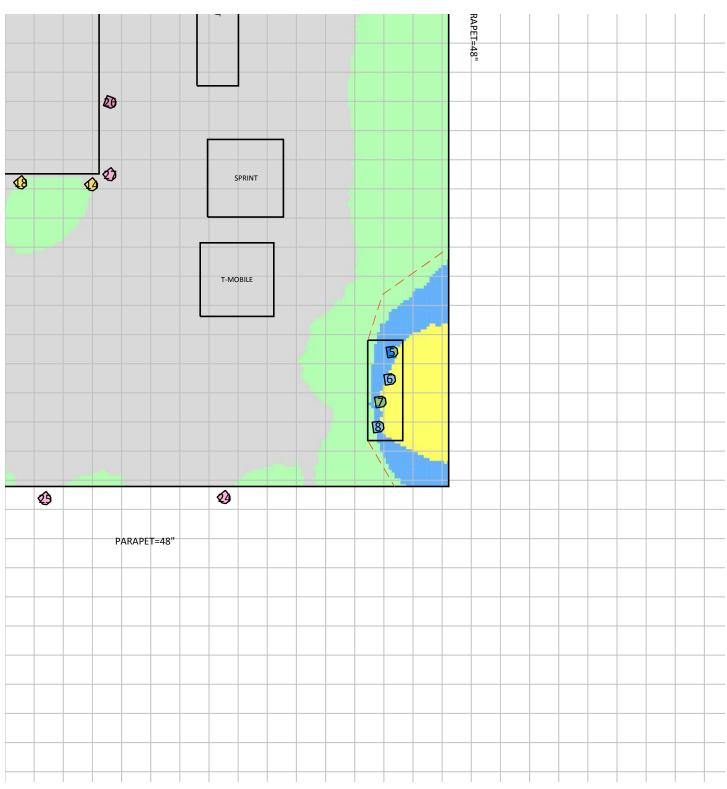


% of FCC Public Exposure Limit Spatial average 0' - 6'

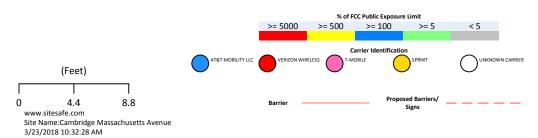


#### RF Exposure Simulation For: Cambridge Massachusetts Avenue Detailed View – Beta Sector



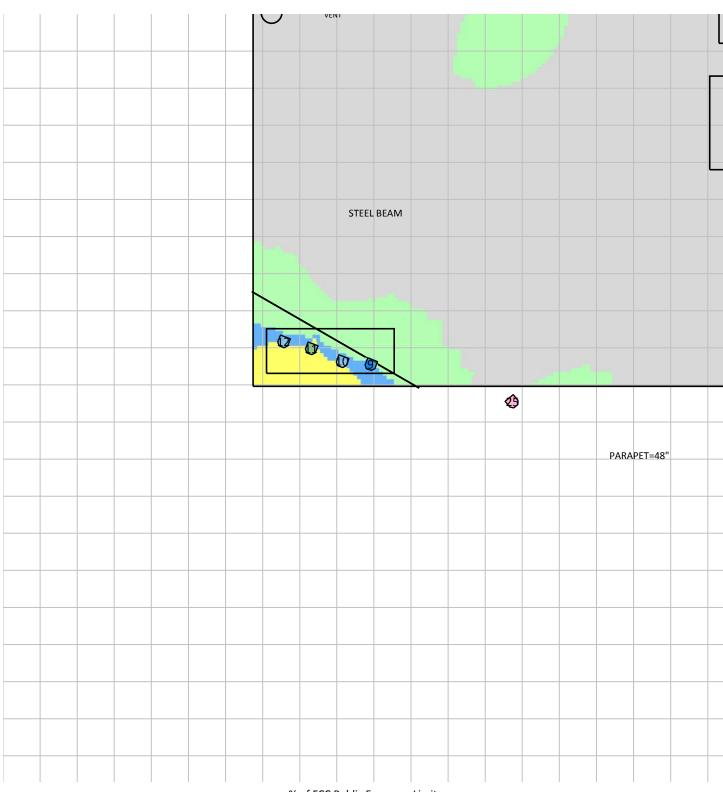


% of FCC Public Exposure Limit Spatial average 0' - 6'

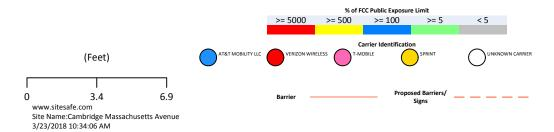


#### RF Exposure Simulation For: Cambridge Massachusetts Avenue Detailed View – Gamma Sector



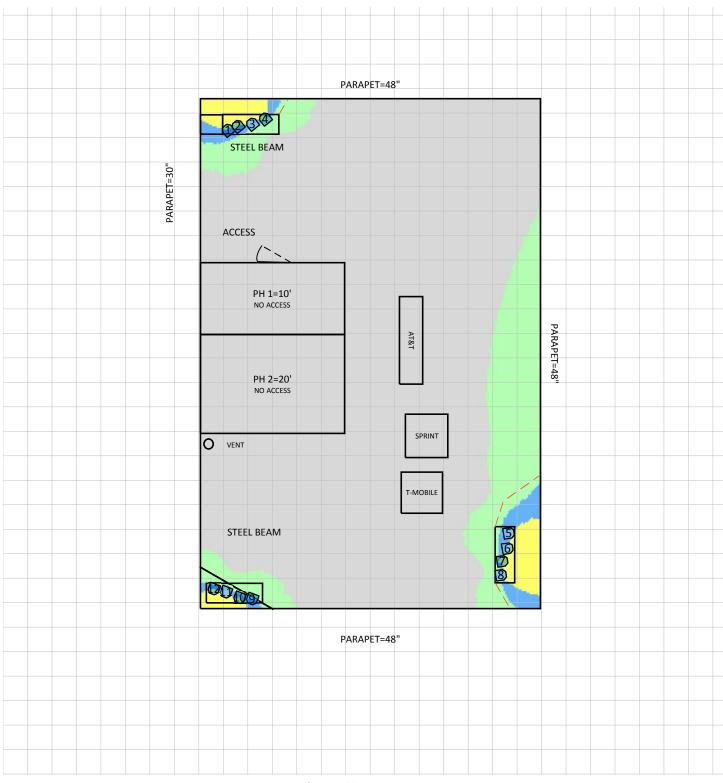


% of FCC Public Exposure Limit Spatial average 0' - 6'

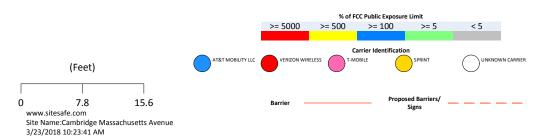


# RF Exposure Simulation For: Cambridge Massachusetts Avenue AT&T Mobility, LLC Contribution





% of FCC Public Exposure Limit Spatial average 0' - 6'





#### 5 Site Compliance

#### 5.1 Site Compliance Statement

Upon evaluation of the cumulative RF emission levels from all operators at this site, RF hazard signage and antenna locations, Sitesafe has determined that:

AT&T Mobility, LLC will be compliant when the remediation recommended in Section 5.2 or other appropriate remediation is implemented.

The compliance determination is based on General Public RFE levels derived from theoretical modeling, RF signage placement, proposed antenna inventory and the level of restricted access to the antennas at the site. Any deviation from the AT&T Mobility, LLC's proposed deployment plan could result in the site being rendered non-compliant.

Modeling is used for determining compliance and the percentage of MPE contribution.

#### 5.2 Actions for Site Compliance

Based on FCC regulations, common industry practice, and our understanding of AT&T Mobility, LLC RF Safety Policy requirements, this section provides a statement of recommendations for site compliance. Recommendations have been proposed based on our understanding of existing access restrictions, signage, and an analysis of predicted RFE levels.

AT&T Mobility, LLC will be made compliant if the following changes are implemented:

#### AT&T Mobility, LLC Proposed Alpha Sector Location

(1) Yellow Caution 2 sign(s) required (At the right side of the sector). Install a barrier that is 3' long, comprised of 1 segment(s) and an estimated 2 stanchions, as depicted in the site scale map.

Install 1 total Yellow Caution 2 sign(s) on the proposed barrier stanchions.

3' segment: (1) Yellow Caution 2 sign(s)

#### AT&T Mobility, LLC Proposed Beta Sector Location

(1) Yellow Caution 2 sign(s) required (At the right side of the sector). Install a barrier that is 11' long, comprised of 2 segment(s) and an estimated 3 stanchions, as depicted in the site scale map.

Install 2 total Yellow Caution 2 sign(s) on the proposed barrier stanchions.

- 4' segment: (1) Yellow Caution 2 sign(s)
- 7' segment: (1) Yellow Caution 2 sign(s)

#### Notes:

- Signage on the barriers should be placed on the barrier stanchions no more than 8' apart from each other.
- Barriers were only recommended in areas predicted to exceed the General Public MPE limit greater than 6' from the unprotected roof edge.
   All other predicted to exceed areas are within 6' of the unprotected roof edge.
- Sitesafe recommends that all AT&T Mobility, LLC signage be removed from all access points, as they are not required by AT&T Mobility, LLC's signage policy.
- Ensure all existing signage documented in this report still exist at the site, unless otherwise indicated.



#### **6** Reviewer Certification

The reviewer whose signature appears below hereby certifies and affirms:

That I am an employee of Sitesafe, Inc., in Arlington, Virginia, at which place the staff and I provide RF compliance services to clients in the wireless communications industry; and

That I am thoroughly familiar with the Rules and Regulations of the Federal Communications Commission (FCC) as well as the regulations of the Occupational Safety and Health Administration (OSHA), both in general and specifically as they apply to the FCC Guidelines for Human Exposure to Radio-frequency Radiation; and

That I have thoroughly reviewed this Site Compliance Report and believe it to be true and accurate to the best of my knowledge as assembled by and attested to by Young Kim.

March 23, 2018



#### Appendix A – Statement of Limiting Conditions

Sitesafe has provided computer generated model (s) in this Site Compliance Report to show approximate dimensions of the site, and the model is included to assist the reader of the compliance report to visualize the site area, and to provide supporting documentation for Sitesafe's recommendations.

Sitesafe may note in the Site Compliance Report any adverse physical conditions, such as needed repairs, that Sitesafe became aware of during the normal research involved in creating this report. Sitesafe will not be responsible for any such conditions that do exist or for any engineering or testing that might be required to discover whether such conditions exist. Because Sitesafe is not an expert in the field of mechanical engineering or building maintenance, the Site Compliance Report must not be considered a structural or physical engineering report.

Sitesafe obtained information used in this Site Compliance Report from sources that Sitesafe considers reliable and believes them to be true and correct. Sitesafe does not assume any responsibility for the accuracy of such items that were furnished by other parties. When conflicts in information occur between data collected by Sitesafe provided by a second party and data collected by Sitesafe, the data will be used.



#### Appendix B – Regulatory Background Information

#### **FCC Rules and Regulations**

In 1996, the Federal Communications Commission (FCC) adopted regulations for the evaluating of the effects of RF emissions in 47 CFR § 1.1307 and 1.1310. The guideline from the FCC Office of Engineering and Technology is Bulletin 65 ("OET Bulletin 65"), Evaluating Compliance with FCC Guidelines for Human Exposure to Radio Frequency Electromagnetic Fields, Edition 97-01, published August 1997. Since 1996 the FCC periodically reviews these rules and regulations as per their congressional mandate.

FCC regulations define two separate tiers of exposure limits: Occupational or "Controlled environment" and General Public or "Uncontrolled environment". The General Public limits are generally five times more conservative or restrictive than the Occupational limit. These limits apply to accessible areas where workers or the general public may be exposed to Radio Frequency (RF) electromagnetic fields.

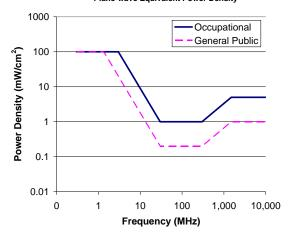
Occupational or Controlled limits apply in situations in which persons are exposed as a consequence of their employment and where those persons exposed have been made fully aware of the potential for exposure and can exercise control over their exposure.

An area is considered a Controlled environment when access is limited to these aware personnel. Typical criteria are restricted access (i.e. locked or alarmed doors, barriers, etc.) to the areas where antennas are located coupled with proper RF warning signage. A site with Controlled environments is evaluated with Occupational limits.

All other areas are considered Uncontrolled environments. If a site has no access controls or no RF warning signage it is evaluated with General Public limits.

The theoretical modeling of the RF electromagnetic fields has been performed in accordance with OET Bulletin 65. The Maximum Permissible Exposure (MPE) limits utilized in this analysis are outlined in the following diagram:

## FCC Limits for Maximum Permissible Exposure (MPE) Plane-wave Equivalent Power Density





#### Limits for Occupational/Controlled Exposure (MPE)

Frequency Range (MHz)	Electric Field Strength (E) (V/m)	Magnetic Field Strength (H) (A/m)	Power Density (S) (mW/cm²)	Averaging Time  E  <sup>2</sup> ,  H  <sup>2</sup> or S (minutes)
0.3-3.0	614	1.63	(100)*	6
3.0-30	1842/f	4.89/f	(900/f <sup>2</sup> )*	6
30-300	61.4	0.163	1.0	6
300-1500			f/300	6
1500-			5	6
100,000				

#### Limits for General Population/Uncontrolled Exposure (MPE)

Frequency Range (MHz)	Electric Field Strength (E) (V/m)	Magnetic Field Strength (H) (A/m)	Power Density (S) (mW/cm <sup>2</sup> )	Averaging Time  E  <sup>2</sup> ,  H  <sup>2</sup> or S (minutes)
0.3-1.34	614	1.63	(100)*	30
1.34-30	824/f	2.19/f	(180/f <sup>2</sup> )*	30
30-300	27.5	0.073	0.2	30
300-1500			f/1500	30
1500-			1.0	30
100,000				

f = frequency in MHz

#### **OSHA Statement**

The General Duty clause of the OSHA Act (Section 5) outlines the occupational safety and health responsibilities of the employer and employee. The General Duty clause in Section 5 states:

- (a) Each employer -
  - shall furnish to each of his employees employment and a place of employment which are free from recognized hazards that are causing or are likely to cause death or serious physical harm to his employees;
  - (2) shall comply with occupational safety and health standards promulgated under this Act.
- (b) Each employee shall comply with occupational safety and health standards and all rules, regulations, and orders issued pursuant to this Act which are applicable to his own actions and conduct.

OSHA has defined Radiofrequency and Microwave Radiation safety standards for workers who may enter hazardous RF areas. Regulation Standards 29 CFR § 1910.147 identify a generic Lock Out Tag Out procedure aimed to control the unexpected energization or start up of machines when maintenance or service is being performed.

<sup>\*</sup>Plane-wave equivalent power density



# Appendix C – Safety Plan and Procedures

The following items are general safety recommendations that should be administered on a site by site basis as needed by the carrier.

<u>General Maintenance Work</u>: Any maintenance personnel required to work immediately in front of antennas and / or in areas indicated as above 100% of the Occupational MPE limits should coordinate with the wireless operators to disable transmitters during their work activities.

<u>Iraining and Qualification Verification:</u> All personnel accessing areas indicated as exceeding the General Population MPE limits should have a basic understanding of EME awareness and RF Safety procedures when working around transmitting antennas. Awareness training increases a workers understanding to potential RF exposure scenarios. Awareness can be achieved in a number of ways (e.g. videos, formal classroom lecture or internet based courses).

**Physical Access Control:** Access restrictions to transmitting antennas locations is the primary element in a site safety plan. Examples of access restrictions are as follows:

- Locked door or gate
- Alarmed door
- Locked ladder access
- Restrictive Barrier at antenna (e.g. Chain link with posted RF Sign)

**<u>RF Signage:</u>** Everyone should obey all posted signs at all times. RF signs play an important role in properly warning a worker prior to entering into a potential RF Exposure area.

Assume all antennas are active: Due to the nature of telecommunications transmissions, an antenna transmits intermittently. Always assume an antenna is transmitting. Never stop in front of an antenna. If you have to pass by an antenna, move through as quickly and safely as possible thereby reducing any exposure to a minimum.

<u>Maintain a 3 foot clearance from all antennas:</u> There is a direct correlation between the strength of an EME field and the distance from the transmitting antenna. The further away from an antenna, the lower the corresponding EME field is.

Site RF Emissions Diagram: Section 4 of this report contains an RF Diagram that outlines various theoretical Maximum Permissible Exposure (MPE) areas at the site. The modeling is a worst case scenario assuming a duty cycle of 100% for each transmitting antenna at full power. This analysis is based on one of two access control criteria: General Public criteria means the access to the site is uncontrolled and anyone can gain access. Occupational criteria means the access is restricted and only properly trained individuals can gain access to the antenna locations.



#### Appendix D - RF Emissions

The RF Emissions Simulation(s) in this report display theoretical spatially averaged percentage of the Maximum Permissible Exposure for all systems at the site unless otherwise noted. These diagrams use modeling as prescribed in OET Bulletin 65 and assumptions detailed in Appendix E.

The key at the bottom of each RF Emissions Simulation indicates percentages displayed referenced to FCC General Public Maximum Permissible Exposure (MPE) limits. Color coding on the diagram is as follows:

- Areas indicated as Gray are predicted to be below 5% of the MPE limits. Gray represents areas more than 20 times below the most conservative exposure limit.
- Green represents areas are predicted to be between 5% and 100% of the MPE limits. Green areas are accessible to anyone.
- Blue represents areas predicted to exceed the General Public MPE limits but are less than Occupational limits. Blue areas should be accessible only to RF trained workers
- Yellow represents areas predicted to exceed Occupational MPE limits. Yellow areas should be accessible only to RF trained workers able to assess current exposure levels.
- Red represents areas predicted to have exposure more than 10 times the
  Occupational MPE limits. Red indicates that the RF levels must be reduced prior to
  access. An RF Safety Plan is required which outlines how to reduce the RF energy in
  these areas prior to access.



# Appendix E – Assumptions and Definitions

#### **General Model Assumptions**

In this site compliance report, it is assumed that all antennas are operating at **full power at all times**. Software modeling was performed for all transmitting antennas located on the site. Sitesafe has further assumed a 100% duty cycle and maximum radiated power.

The modeling is based on recommendations from the FCC's OET-65 bulletin with the following variances per AT&T guidance. Reflection has not been considered in the modeling, i.e. the reflection factor is 1.0. The near / far field boundary has been set to 1.5 times the aperture height of the antenna and modeling beyond that point is the lesser of the near field cylindrical model and the far field model taking into account the gain of the antenna.

The site has been modeled with these assumptions to show the maximum RF energy density. Areas modeled with exposure greater than 100% of the General Public MPE level may not actually occur, but are shown as a prediction that could be realized. Sitesafe believes these areas to be safe for entry by occupationally trained personnel utilizing appropriate personal protective equipment (in most cases, a personal monitor).

#### **Use of Generic Antennas**

For the purposes of this report, the use of "Generic" as an antenna model, or "Unknown" for an operator means the information about a carrier, their FCC license and/or antenna information was not provided and could not be obtained while on site. In the event of unknown information, Sitesafe will use our industry specific knowledge of equipment, antenna models, and transmit power to model the site. If more specific information can be obtained for the unknown measurement criteria, Sitesafe recommends remodeling of the site utilizing the more complete and accurate data. Information about similar facilities is used when the service is identified and associated with a particular antenna. If no information is available regarding the transmitting service associated with an unidentified antenna, using the antenna manufacturer's published data regarding the antenna's physical characteristics makes more conservative assumptions.

Where the frequency is unknown, Sitesafe uses the closest frequency in the antenna's range that corresponds to the highest Maximum Permissible Exposure (MPE), resulting in a conservative analysis.



#### **Definitions**

**5% Rule** – The rules adopted by the FCC specify that, in general, at multiple transmitter sites actions necessary to bring the area into compliance with the guidelines are the shared responsibility of all licensees whose transmitters produce field strengths or power density levels at the area in question in excess of 5% of the exposure limits. In other words, any wireless operator that contributes 5% or greater of the MPE limit in an area that is identified to be greater than 100% of the MPE limit is responsible taking corrective actions to bring the site into compliance.

**Compliance** – The determination of whether a site is safe or not with regards to Human Exposure to Radio Frequency Radiation from transmitting antennas.

**Decibel (dB)** – A unit for measuring power or strength of a signal.

**Duty Cycle** – The percent of pulse duration to the pulse period of a periodic pulse train. Also, may be a measure of the temporal transmission characteristic of an intermittently transmitting RF source such as a paging antenna by dividing average transmission duration by the average period for transmission. A duty cycle of 100% corresponds to continuous operation.

**Effective (or Equivalent) Isotropic Radiated Power (EIRP)** – The product of the power supplied to the antenna and the antenna gain in a given direction relative to an isotropic antenna.

**Effective Radiated Power (ERP)** – In a given direction, the relative gain of a transmitting antenna with respect to the maximum directivity of a half wave dipole multiplied by the net power accepted by the antenna from the connecting transmitter.

**Gain (of an antenna)** – The ratio of the maximum intensity in a given direction to the maximum radiation in the same direction from an isotropic radiator. Gain is a measure of the relative efficiency of a directional antennas as compared to an omni directional antenna.

**General Population/Uncontrolled Environment** – Defined by the FCC, as an area where exposure to RF energy may occur to persons who are **unaware** of the potential for exposure and who have no control of their exposure. General Population is also referenced as General Public.

**Generic Antenna** – For the purposes of this report, the use of "Generic" as an antenna model means the antenna information was not provided and could not be obtained while on site. In the event of unknown information, Sitesafe will use our industry specific knowledge of antenna models to select a worst case scenario antenna to model the site.

**Isotropic Antenna** – An antenna that is completely non-directional. In other words, an antenna that radiates energy equally in all directions.

**Maximum Measurement** – This measurement represents the single largest measurement recorded when performing a spatial average measurement.

**Maximum Permissible Exposure (MPE)** – The maximum levels of RF exposure a person may be exposed to without harmful effect and with acceptable safety factor.

**Occupational/Controlled Environment** – Defined by the FCC, as an area where Radio Frequency Radiation (RFR) exposure may occur to persons who are **aware** of the



potential for exposure as a condition of employment or specific activity and can exercise control over their exposure.

**OET Bulletin 65** – Technical guideline developed by the FCC's Office of Engineering and Technology to determine the impact of Radio Frequency radiation on Humans. The guideline was published in August 1997.

**OSHA (Occupational Safety and Health Administration)** – Under the Occupational Safety and Health Act of 1970, employers are responsible for providing a safe and healthy workplace for their employees. OSHA's role is to promote the safety and health of America's working men and women by setting and enforcing standards; providing training, outreach and education; establishing partnerships; and encouraging continual process improvement in workplace safety and health. For more information, visit <a href="https://www.osha.gov">www.osha.gov</a>.

**Radio Frequency (RF)** – The frequencies of electromagnetic waves which are used for radio communications. Approximately 3 kHz to 300 GHz.

**Radio Frequency Exposure (RFE)** – The amount of RF power density that a person is or might be exposed to.

**Spatial Average Measurement** – A technique used to average a minimum of ten (10) measurements taken in a ten (10) second interval from zero (0) to six (6) feet. This measurement is intended to model the average power density an average sized human will be exposed to at a location.

**Transmitter Power Output (TPO)** – The radio frequency output power of a transmitter's final radio frequency stage as measured at the output terminal while connected to a load.



# Appendix F - References

The following references can be followed for further information about RF Health and Safety.

Sitesafe, Inc.

http://www.sitesafe.com

FCC Radio Frequency Safety

http://www.fcc.gov/encyclopedia/radio-frequency-safety

National Council on Radiation Protection and Measurements (NCRP)

http://www.ncrponline.org

Institute of Electrical and Electronics Engineers, Inc., (IEEE)

http://www.ieee.org

American National Standards Institute (ANSI)

http://www.ansi.org

Environmental Protection Agency (EPA)

http://www.epa.gov/radtown/wireless-tech.html

National Institutes of Health (NIH)

http://www.niehs.nih.gov/health/topics/agents/emf/

Occupational Safety and Health Agency (OSHA)

http://www.osha.gov/SLTC/radiofrequencyradiation/

International Commission on Non-Ionizing Radiation Protection (ICNIRP)

http://www.icnirp.org

World Health Organization (WHO)

http://www.who.int/peh-emf/en/

National Cancer Institute

http://www.cancer.gov/cancertopics/factsheet/Risk/cellphones

American Cancer Society (ACS)

http://www.cancer.org/docroot/PED/content/PED 1 3X Cellular Phone Towers.asp?sit earea=PED

European Commission Scientific Committee on Emerging and Newly Identified Health Risks

http://ec.europa.eu/health/ph risk/committees/04 scenihr/docs/scenihr o 022.pdf

Fairfax County, Virginia Public School Survey


http://www.fcps.edu/fts/safety-security/RFEESurvey/

UK Health Protection Agency Advisory Group on Non-ionising Radiation

http://www.hpa.org.uk/webw/HPAweb&HPAwebStandard/HPAweb C/1317133826368

Norwegian Institute of Public Health

http://www.fhi.no/dokumenter/545eea7147.pdf



# THE COMMONWEALTH OF MASSACHUSETTS OFFICE OF THE ATTORNEY GENERAL

CENTRAL MASSACHUSETTS DIVISION 10 MECHANIC STREET, SUITE 301 WORCESTER, MA 01608

> (508) 792-7600 (508) 795-1991 fax www.mass.gov/ago

June 12, 2013

Gail Garrett, Town Clerk Town of Mount Washington 118 East Street Mount Washington, MA 01258

> RE: Mount Washington Special Town Meeting of April 1, 2013 - Case # 6642 Warrant Articles # 1, 2, and 3 (Zoning)

Dear Ms. Garrett:

Articles 1, 2, and 3 - We approve the amendments to the Town by-laws adopted under Articles 1, 2, and 3 on the warrant for the Mount Washington Special Town Meeting that convened on April 1, 2013, and the map pertaining to Article 3. Our comments on Articles 1 and 2 are provided below.

<u>Article 1</u> - The amendments adopted under Article 1 add a new Section 215-27 to the zoning by-laws entitled "Wireless Telecommunication Facility Zoning Bylaw." We approve the new Section 215-27, but offer the following comments.

# I. <u>Applicable Law</u>

The federal Telecommunications Act of 1996, 47 U.S.C. § 332 (7) preserves state and municipal zoning authority to regulate personal wireless service facilities, subject to the following limitations:

- 1. Zoning regulations "shall not unreasonably discriminate among providers of functionally equivalent services." 47 U.S.C. §332(7) (B) (i) (I)
- 2. Zoning regulations "shall not prohibit or have the effect of prohibiting the provisions of personal wireless services." 47 U.S.C. § 332 (7) (B) (i) (II).
- 3. The Zoning Authority "shall act on any request for authorization to place, construct, or modify personal wireless service facilities within a reasonable period of time." 47 U.S.C.

§ 332 (7) (B) (ii).

- 4. Any decision "to deny a request to place, construct, or modify personal wireless service facilities shall be in writing and supported by substantial evidence contained in a written record." 47 U.S.C. § 332 (7) (B) (iii).
- 5. "No state or local government or instrumentality thereof may regulate the placement, construction and modification of personal wireless service facilities on the basis of the environmental effects of radio frequency emissions to the extent that such facilities comply with the [Federal Communications] Commission's regulations concerning emissions." 47 U.S.C. § 332(7) (B) (iv).

Federal courts have construed the limitations listed under 47 U.S.C. § 332(7) as follows. First, even a facially neutral by-law may have the effect of prohibiting the provision of wireless coverage if its application suggests that no service provider is likely to obtain approval. "If the criteria or their administration effectively preclude towers no matter what the carrier does, they may amount to a ban 'in effect'...." Town of Amherst, N.H. v. Omnipoint Communications Enters, Inc., 173 F.3d 9, 14 (1st Cir. 1999).

Second, local zoning decisions and by-laws that prevent the closing of significant gaps in wireless coverage have been found to effectively prohibit the provision of personal wireless services in violation of 47 U.S.C. § 332(7). See, e.g., Nat'l Tower, LLC v. Plainville Zoning Bd. of Appeals, 297 F.3d 14, 20 (1st Cir. 2002) ("local zoning decisions and ordinances that prevent the closing of significant gaps in the availability of wireless services violate the statute"); Omnipoint Communications MB Operations, LLC v. Town of Lincoln, 107 F. Supp. 2d 108, 117 (D. Mass. 2000) (by-law resulting in significant gaps in coverage within town had effect of prohibiting wireless services).

Third, whether the denial of a permit has the effect of prohibiting the provision of personal wireless services depends in part upon the availability of reasonable alternatives. See 360 Degrees Communications Co. v. Bd. of Supervisors, 211 F.3d 79, 85 (4th Cir. 2000). Zoning regulations must allow cellular towers to exist somewhere. Towns may not effectively ban towers throughout the municipality, even under the application of objective criteria. See Virginia Metronet, Inc. v. Bd. of Supervisors, 984 F. Supp. 966, 971 (E.D. Va. 1998).

State law also establishes certain limitations on a municipality's authority to regulate wireless communications facilities and service providers. Under General Laws Chapter 40A, Section 3, wireless service providers may apply to the Department of Telecommunications and Cable for an exemption from local zoning requirements. If a telecommunication provider does not apply for or is not granted an exemption under c. 40A, § 3, it remains subject to local zoning requirements pertaining to cellular towers. See Building Comm'r of Franklin v. Dispatch Communications of New England, Inc., 48 Mass. App. Ct. 709, 722 (2000). Also, G.L. c. 40J, § 6B, charges the Massachusetts Broadband Institute with the task of promoting broadband access throughout the state. Municipal regulation of broadband service providers must not frustrate the achievement of this statewide policy.

In addition, Section 6409 of the Middle Class Tax Relief and Job Creation Act of 2012

requires that "[A] state or local government *may not deny, and shall approve*, any eligible facilities request for a modification of an existing wireless tower or base station that does not substantially change the physical dimensions of such tower or base station." (emphasis added). The Act defines "eligible facilities request" as any request for modification of an existing wireless tower or base station that involves: 1) collocation of new transmission equipment; 2) removal of transmission equipment; or 3) replacement of transmission equipment. The Act applies "[n]otwithstanding section 704 of the Telecommunications Act of 1996." The Act's requirement that a local government "may not deny, and shall approve, any eligible facilities request" means that a request for modification to an existing facility that does not substantially change the physical dimensions of the tower or base station must be approved. Such qualifying requests also cannot be subject to a discretionary special permit.

We approve the new Section 215-27. However, the Town must apply the by-law in a manner consistent with the applicable law outlined above. In particular, Section IV of the new by-law requires that Wireless Telecommunication Facilities are only allowed by special permit in the Wireless Telecommunication Overlay District. This requirement cannot be applied to eligible facilities requests for modification to existing facilities which qualify for required approval under Section 6409 of the Act, as described above. We urge the Town to consult closely with Town Counsel regarding the appropriate response to applications for collocation in light of these recent amendments.

# II. Analysis of Mount Washington's Wireless Telecommunication Facility By-Law

### A. Section VIII "Criteria For Approval and Conditions".

This section provides as follows:

5. The applicant will remove the Facility, should the Facility be abandoned or cease to operate. The Planning Board may require the applicant to provide a bond, or other form of financial guarantee acceptable to the Planning Board to cover the cost of removal of the Facility, should the Facility be abandoned or cease to operate, and ensure other compliance hereunder.

The Town must apply any bond or other financial guarantee proceeds in a manner consistent with state law. Bond proceeds do not become Town funds unless and until the applicant defaults on the obligation under the proposed by-law. Moreover, if the Town must use the bond to pay for removal of a wireless communication facility or the repair and/or restoration of the premises, an appropriation is required before expenditure is made to do the work. General Laws Chapter 44, Section 53, provides that "[a]ll moneys received by a city, town or district officer or department, except as otherwise provided by special acts and except fees provided for by statute, shall be paid by such officers or department upon their receipt into the city, town or district treasury." Under Section 53 all moneys received by the Town become a part of the general fund, unless the Legislature has expressly made other provisions that are applicable to such receipt. In the absence of any general or special law to the contrary, performance security funds of the sort contemplated here must be deposited with the Town Treasurer and made part of the Town's general fund, pursuant to G.L. c. 44, § 53. The Town must then appropriate the money for the specific purpose of completing the work required for removal and/or restoration.

#### B. Section X "Permit Revocation For Non-Performance".

Section X authorizes the Planning Board to revoke a special permit for failure to comply with certain conditions. We approve Section X. However, before the Planning Board revokes a permit for failure to comply with certain conditions provided in Section X, the Planning Board should discuss with Town Counsel what due process, including notice and hearing requirements, are required. We suggest that the Town discuss this issue in more detail with Town Counsel.

Finally, the word "ordinance" is used in the by-law. Towns enact "by-laws" and cities enact "ordinances." The Town may wish delete the word "ordinance" from the new Section 215-27 and insert the word "by-law" at a future Town Meeting.

Article 2 - The amendments adopted under Article 2 add a new Section 215-28, "Solar Photovoltaic Installation Moratorium Bylaw," to the Town's zoning by-laws. The temporary moratorium (through one year from the date of enactment of Section 215-28) on solar photovoltaic installation other than those mounted on an existing structure provides as follows:

Whereas, the Town of Mount Washington is undertaking a comprehensive study with respect to regulating the use of land for Solar Photovoltaic Installations, and

Whereas, there have been significant changes in law regarding Solar Photovoltaic Installations; and,

Whereas, the Town wishes to act carefully in a field with evolving law and technology, to investigate ways to preserve the character of the community while serving the needs of its people, and to devise an orderly process for granting permits by drafting an amendment to the Bylaw which is comprehensive, practical, equitable, and addresses the concerns of the Town on number, size, appearance, site standards, and location of Solar Photovoltaic Installations; and.

Whereas, it is desired to protect the Town from ill-advised and inappropriate development of Solar Photovoltaic Installations pending a thorough review and the formulation of such a zoning amendment; and,

Whereas, the Planning Board has determined that one year is necessary for such a comprehensive review and development of a Bylaw Subsection on Solar Photovoltaic Installations.

Now, therefore, no Solar Photovoltaic Installations other than those mounted on an existing structure, in the usual manner, shall be permitted for one year from the date of enactment of this Bylaw.

We approve the temporary moratorium adopted under Article 2 because the Town has the authority to "impose reasonable time limitations on development, at least where those restrictions are temporary and adopted to provide controlled development while the municipality engages in comprehensive planning studies." <u>Sturges v. Chilmark</u>, 380 Mass. 246, 252-253 (1980). Such a temporary moratorium is within the Town's zoning power where there is a stated need for "study, reflection and decision on a subject matter of [some] complexity..." <u>W.R.</u>

Grace v. Cambridge City Council, 56 Mass. App. Ct. 559, 569 (2002) (City's temporary moratorium on building permits in two districts was within city's authority to zone for public purposes.) The time limit Mount Washington has selected for its temporary moratorium (one year from the date of enactment of the by-law) appears to be reasonable in the circumstances. The moratorium is limited in time period and scope (to the use of land and structures for solar photovoltaic installations), and thus does not present the problem of a rate-of-development bylaw of unlimited duration which the Zuckerman court determined was unconstitutional. Zuckerman v. Hadley, 442 Mass. 511, 512 (2004) ("[A]bsent exceptional circumstances not present here, restrictions of unlimited duration on a municipality's rate of development are in derogation of the general welfare and thus are unconstitutional.")

While we approve the temporary one year moratorium on solar photovoltaic installations, we note that G.L. c. 40A, § 3, protects solar energy systems and the building of structures that facilitate the collection of solar energy from certain local zoning requirements. General Laws Chapter 40A, Section 3, provides in pertinent part as follows:

No zoning ordinance or by-law shall prohibit or unreasonably regulate the installation of solar energy systems or the building of structures that facilitate the collection of solar energy, except where necessary to protect the public health, safety or welfare.

General Laws Chapter 40A, Section 3, prohibits towns from adopting zoning by-laws that prohibit or *unreasonably regulate* the installation of solar energy systems or the building of structures that facilitate the collection of solar energy, except where necessary to protect the public health, safety or welfare. A temporary moratorium longer than one year may be vulnerable to a challenge in court that it is an unreasonable regulation of solar energy systems under G.L. c. 40A, § 3. We suggest the Town consult closely with Town Counsel on this issue.


Note: Pursuant to G.L. c. 40, § 32, neither general nor zoning by-laws take effect unless the Town has first satisfied the posting/publishing requirements of that statute. Once this statutory duty is fulfilled, (1) general by-laws and amendments take effect on the date these posting and publishing requirements are satisfied unless a later effective date is prescribed in the by-law, and (2) zoning by-laws and amendments are deemed to have taken effect from the date they were approved by the Town Meeting, unless a later effective date is prescribed in the by-law.

Very truly yours, MARTHA COAKLEY ATTORNEY GENERAL

Kelli E. Gunagan

By: Kelli E. Gunagan Assistant Attorney General Municipal Law Unit 10 Mechanic Street, Suite 301 Worcester, MA 01608 (508) 792-7600

cc: Town Counsel Joel Bard (via electronic mail)



# THE COMMONWEALTH OF MASSACHUSETTS OFFICE OF THE ATTORNEY GENERAL

CENTRAL MASSACHUSETTS DIVISION 10 MECHANIC STREET, SUITE 301 WORCESTER, MA 01608

> (508) 792-7600 (508) 795-1991 fax www.mass.gov/ago

February 23, 2015

Debra A. Bourbeau, Town Clerk Town of Montague 1 Avenue A Montague, MA 01376

> RE: Montague Special Town Meeting of October 29, 2014 - Case # 7451 Warrant Article # 17 (Zoning)

Dear Ms. Bourbeau:

Article 17 - We approve Article 17 from the October 29, 2014 Montague Special Town Meeting. Article 17 amends several portions of the Town's zoning by-laws pertaining to site plan review.

### 1. Section 5.2 (d), Permitted Uses and Special Permits - Procedures

Section 5.2 (d) was deleted in its entirety and replaced with new text that provides as follows (with emphasis added):

All applications for Special Permits and Site Plan Review from the Board of Appeals or the Planning Board shall be subject to the procedural requirements established by the respective Board. The Board of Appeals or Planning Board may determine that the assistance of outside professional expertise is required due to the size, scale, or complexity of a given project or its potential impact on the health, safety, and welfare of the Town. When outside review is determined to be necessary, the Board may require the applicant pay all reasonable expenses for this purpose, in accordance with the Board's regulations and M.G.L. Chapter 44 Section 53G.

General Laws Chapter 44, Section 53G, authorizes zoning boards, planning boards, boards of health, and conservation commissions, acting under authority conferred by G.L. c. 40A, § 9 and 12, c. 41, § 81Q, c. 40B, § 21, c. 111; and c. 40, § 8C, to impose consultant review fees, to disburse the funds collected, and to return unused portions to the applicant. However, the Legislature did not include Boards acting under the authority conferred solely by a local law within the small class of local boards that enjoy the benefits of G.L. c. 44, § 53G. When the Board is reviewing a site plan application based solely on the authority granted under local law, it cannot avail itself of the provisions of G.L. c. 44, § 53G. We suggest that the Town discuss this issue in more detail with Town Counsel.

#### 2. Section 7.5.2, Telecommunication Facilities - General Provisions

Section 7.5.2, was deleted in its entirety and replaced with new text that provides as follows:

Telecommunication Facilities may be allowed by Special Permit from the Board of Appeals pursuant to Sections 5.2 and Section 7.5. Conditions shall maximize the shared use of any new or existing structures to minimize the required number of such facilities; and shall minimize[e] adverse visual impacts through careful design, siting, and screening. No facility shall be located in a (RS) Residential District. (see: Section 2, Definitions).

Section 7.5.2 must be applied in a manner consistent with Section 6409 of the Middle Class Tax Relief and Job Creation Act of 2012, which requires that "[A] state or local government *may not deny, and shall approve*, any eligible facilities request for a modification of an existing wireless tower or base station." (emphasis added). The Act defines "eligible facilities request" as any request for modification of an existing wireless tower or base station that involves: 1) collocation of new transmission equipment; 2) removal of transmission equipment; or 3) replacement of transmission equipment. The Act applies "[n]otwithstanding section 704 of the Telecommunications Act of 1996." The Act's requirement that a local government "may not deny, and shall approve, any eligible facilities request" means that a request for modification to an existing facility that does not substantially change the physical dimensions of the tower or base station must be approved. Such qualifying requests also cannot be subject to a discretionary special permit.

The Town must apply Section 7.5.2 in a manner consistent with the applicable law outlined above. We also urge the Town to consult closely with Town Counsel regarding the appropriate response to applications for collocation in light of these recent amendments.

Note: Pursuant to G.L. c. 40, § 32, neither general nor zoning by-laws take effect unless the Town has first satisfied the posting/publishing requirements of that statute. Once this statutory duty is fulfilled, (1) general by-laws and amendments take effect on the date these posting and publishing requirements are satisfied unless a later effective date is prescribed in the by-law, and (2) zoning by-laws and amendments are deemed to have taken effect from the

date they were approved by the Town Meeting, unless a later effective date is prescribed in the by-law.


Very truly yours,

MAURA HEALEY ATTORNEY GENERAL

Nicole B. Caprioli

By: Nicole B. Caprioli Assistant Attorney General Municipal Law Unit 10 Mechanic Street, Suite 301 Worcester, MA 01608 (508) 792-7600 ext. 4418 nicole.caprioli@state.ma.us

cc: Town Counsel Gregg J. Corbo



# THE COMMONWEALTH OF MASSACHUSETTS OFFICE OF THE ATTORNEY GENERAL

CENTRAL MASSACHUSETTS DIVISION 10 MECHANIC STREET, SUITE 301 WORCESTER, MA 01608

> (508) 792-7600 (508) 795-1991 fax www.mass.gov/ago

February 10, 2015

Trudy L. Reid, Town Clerk Town of Lynnfield 55 Summer Street Lynnfield, MA 01940

RE: Lynnfield Fall Annual Town Meeting of October 20, 2014 - Case # 7408

Warrant Articles # 12, 13 and 14 (Zoning) Warrant Articles # 16 and 17 (General)

Dear Ms. Reid:

Articles 12, 13, 14, 16 and 17 - We approve Articles 12, 13, 14, 16 and 17 from the October 20, 2014 Lynnfield Fall Annual Town Meeting. Our comments regarding Article 14 are provided below.

Article 14 — Article 14 makes a number of changes to the Town's zoning by-laws pertaining to Radio Telecommunication Facilities (RTF) and Personal Wireless Service Facilities (PWSF) including adding new definitions to Section 2, amending Section 7.4, "Site Plan" to add a new sub-section 7.4A "Additional Requirements for Personal Wireless Service Facilities"; and amending Section 8, "Special Permits" to add a new sub-section 8.7, "Siting of Radio Telecommunications Facilities."

### I. Applicable Law

The federal Telecommunications Act of 1996, 47 U.S.C. § 332 (7) preserves state and municipal zoning authority to regulate personal wireless service facilities, subject to the following limitations:

- 1. Zoning regulations "shall not unreasonably discriminate among providers of functionally equivalent services." 47 U.S.C. §332(7) (B) (i) (I)
- 2. Zoning regulations "shall not prohibit or have the effect of prohibiting the provisions of personal wireless services." 47 U.S.C. § 332 (7) (B) (i) (II).
- 3. The Zoning Authority "shall act on any request for authorization to place, construct, or modify personal wireless service facilities within a reasonable period of time." 47 U.S.C. § 332 (7) (B) (ii).

- 4. Any decision "to deny a request to place, construct, or modify personal wireless service facilities shall be in writing and supported by substantial evidence contained in a written record." 47 U.S.C. § 332 (7) (B) (iii).
- 5. "No state or local government or instrumentality thereof may regulate the placement, construction and modification of personal wireless service facilities on the basis of the environmental effects of radio frequency emissions to the extent that such facilities comply with the [Federal Communications] Commission's regulations concerning emissions." 47 U.S.C. § 332(7) (B) (iv).

Federal courts have construed the limitations listed under 47 U.S.C. § 332(7) as follows. First, even a facially neutral by-law may have the effect of prohibiting the provision of wireless coverage if its application suggests that no service provider is likely to obtain approval. "If the criteria or their administration effectively preclude towers no matter what the carrier does, they may amount to a ban 'in effect'...." <u>Town of Amherst, N.H. v. Omnipoint Communications</u> Enters, Inc., 173 F.3d 9, 14 (1st Cir. 1999).

Second, local zoning decisions and by-laws that prevent the closing of significant gaps in wireless coverage have been found to effectively prohibit the provision of personal wireless services in violation of 47 U.S.C. § 332(7). See, e.g., Nat'l Tower, LLC v. Plainville Zoning Bd. of Appeals, 297 F.3d 14, 20 (1st Cir. 2002) ("local zoning decisions and ordinances that prevent the closing of significant gaps in the availability of wireless services violate the statute"); Omnipoint Communications MB Operations, LLC v. Town of Lincoln, 107 F. Supp. 2d 108, 117 (D. Mass. 2000) (by-law resulting in significant gaps in coverage within town had effect of prohibiting wireless services).

Third, whether the denial of a permit has the effect of prohibiting the provision of personal wireless services depends in part upon the availability of reasonable alternatives. See 360 Degrees Communications Co. v. Bd. of Supervisors, 211 F.3d 79, 85 (4th Cir. 2000). Zoning regulations must allow cellular towers to exist somewhere. Towns may not effectively ban towers throughout the municipality, even under the application of objective criteria. See Virginia Metronet, Inc. v. Bd. of Supervisors, 984 F. Supp. 966, 971 (E.D. Va. 1998).

State law also establishes certain limitations on a municipality's authority to regulate wireless communications facilities and service providers. Under General Laws Chapter 40A, Section 3, wireless service providers may apply to the Department of Telecommunications and Cable for an exemption from local zoning requirements. If a telecommunication provider does not apply for or is not granted an exemption under c. 40A, § 3, it remains subject to local zoning requirements pertaining to cellular towers. See Building Comm'r of Franklin v. Dispatch Communications of New England, Inc., 48 Mass. App. Ct. 709, 722 (2000). Also, G.L. c. 40J, § 6B, charges the Massachusetts Broadband Institute with the task of promoting broadband access throughout the state. Municipal regulation of broadband service providers must not frustrate the achievement of this statewide policy.

In addition, Section 6409 of the Middle Class Tax Relief and Job Creation Act of 2012 requires that "[A] state or local government may not deny, and shall approve, any eligible

facilities request for a modification of an existing wireless tower or base station that does not substantially change the physical dimensions of such tower or base station." (emphasis added). The Act defines "eligible facilities request" as any request for modification of an existing wireless tower or base station that involves: 1) collocation of new transmission equipment; 2) removal of transmission equipment; or 3) replacement of transmission equipment. The Act applies "[n]otwithstanding section 704 of the Telecommunications Act of 1996." The Act's requirement that a local government "may not deny, and shall approve, any eligible facilities request" means that a request for modification to an existing facility that does not substantially change the physical dimensions of the tower or base station must be approved. Such qualifying requests also cannot be subject to a discretionary special permit.

The Town must apply Article 14 in a manner consistent with the applicable law outlined above. In particular, Section 8.7.5.1 requires that PWSF may only be erected upon the grant of a special permit. The Town cannot apply this requirement to eligible facilities requests for modification to existing facilities that qualify for required approval under Section 6409 of the Act. We also urge the Town to consult closely with Town Counsel regarding the appropriate response to applications for collocation in light of these recent amendments.

#### II. Section 8.7, Siting of Radio Telecommunications Facilities

#### A. Section 8.7.2, Purpose

Section 8.7.2 provides that the purpose of the by-law is to establish general guidelines for the siting of RTFs. Section 8.7.2 (4) establishes one of the by-law's goals as "[t]o make all RTF locations available for municipal agencies use where feasible."

It is unclear whether Section 8.7.2 (4) would require the Town's use of the RTF, and whether such use would be compensated or uncompensated. When applying the by-law, the Town cannot require an applicant to transfer property to the public without fair compensation. "The Fifth Amendment to the United States Constitution, made applicable to the States through the Fourteenth Amendment, provides that private property shall not 'be taken for public use, without just compensation." This protection is "designed to bar Government from forcing some people alone to bear public burdens which, in all fairness and justice, should be borne by the public as a whole." Giovanella v. Conservation Commission of Ashland, 447 Mass. 720, 724 (2006) (quoting Armstrong v. United States, 364 U.S. 40, 49 (1960). More recently, the court in Collins v. Stow, 79 Mass. App. Ct. 447 (2011) ruled that a town cannot condition subdivision approval on the dedication of open space for public use and actual conveyance of the land to the Town in exchange for waivers. "Although a planning board's authority under the subdivision control law certainly encompasses, in appropriate circumstances, requiring open space, it does not extend to requiring the transfer of that open space to the public for reasons unrelated to adequate access and safety of the subdivision without providing just compensation." Id. at 453. We suggest that the Town consult with Town Counsel regarding the proper application of Section 8.7.2 (4).

#### B. Section 8.7.5.4, General

Section 8.7.5.4.1 provides in relevant part that:

An undertaking shall be required, secured by a BOND appropriate in form and amount for removal of the PWSF within 6 months of cessation of operation of said facility or such other activity which may be appropriate to prevent the structures from becoming a nuisance or aesthetic blights.

The Town must apply any bond proceeds in a manner consistent with state law. Bond proceeds do not become Town funds unless and until the applicant defaults on the obligation under the by-law. Moreover, if the Town must use the bond to pay for removal of a PWSF or for other activity to prevent nuisance or blight, an appropriation is required before expenditure is made to do the work. General Laws Chapter 44, Section 53, provides that "[a]ll moneys received by a city, town or district officer or department, except as otherwise provided by special acts and except fees provided for by statute, shall be paid by such officers or department upon their receipt into the city, town or district treasury." Under Section 53 all moneys received by the Town become a part of the general fund, unless the Legislature has expressly made other provisions that are applicable to such receipt. In the absence of any general or special law to the contrary, performance security funds of the sort contemplated here must be deposited with the Town Treasurer and made part of the Town's general fund, pursuant to G.L. c. 44, § 53. The Town must then appropriate the money for the specific purpose of completing the work required for removal and/or other activities. The Town should consult with Town Counsel regarding the proper application of Section 8.7.5.4.

#### C. Section 8.7.5.5, Application Procedures

Section 8.7.5.5 pertaining to the Special Permit application provides in relevant part, that:

The Application Phase of the process begins with the receipt by the SPGA of a complete application including all materials required by the Zoning Bylaw and any applicable regulations.

\*\*\*\*

Within 30 days of receipt, the SPGA or its designee shall review the application for consistency and completeness with respect to the Application Requirements in the bylaw and any applicable regulations and shall notify the Applicant in writing of any deficiency in the completeness of the application.

\*\*\*\*

The SPGA shall take regulatory notice of the Federal Communications Commission (FCC) presumption that the final action of the SPGA on a new Antenna Tower should take no more than 150 days from the date of receipt of the completed application, and that final action on a Collocation or Site Sharing application should take no more than 90 days from the date of receipt of the completed application except upon written

extension of these timelines by mutual agreement between the SPGA and the Applicant.

Section 8.7.5.5 must be applied in a manner consistent with the time limits established in G.L. c. 40A, § 9. General Laws Chapter 40A, Section 9, requires that the special permit granting authority "shall hold a public hearing for which notice has been given as provided in section eleven, on any application for a special permit within sixty-five days from the date of filing of such application. . . . The decision of the special permit granting authority shall be made within ninety days following the date of such public hearing. . . Failure by the special permit granting authority to take final action within . . . ninety days . . . shall be deemed to be a grant of the special permit." (emphasis added).

Pursuant to G.L. c. 40A, § 9, the filing of a special permit application "starts the clock" on the time period within which the special permitting authority must act. Section 8.7.5.5 cannot be applied in a manner that "starts the clock" only when a *completed* application is filed. The Town must apply Section 8.7.5.5 consistent with G.L. c. 40A, § 9. *See* Massachusetts Broken Stone Co. v. Town of Weston, 430 Mass. 637, 642 (2000). The Town should consult with Town Counsel regarding the proper application of Section 8.7.5.5.

Note: Pursuant to G.L. c. 40, § 32, neither general nor zoning by-laws take effect unless the Town has first satisfied the posting/publishing requirements of that statute. Once this statutory duty is fulfilled, (1) general by-laws and amendments take effect on the date these posting and publishing requirements are satisfied unless a later effective date is prescribed in the by-law, and (2) zoning by-laws and amendments are deemed to have taken effect from the date they were approved by the Town Meeting, unless a later effective date is prescribed in the by-law.

Very truly yours,

MAURA HEALEY ATTORNEY GENERAL

Nicole B. Caprioli

By: Nicole B. Caprioli Assistant Attorney General Municipal Law Unit 10 Mechanic Street, Suite 301 Worcester, MA 01608 (508) 792-7600 ext. 4418 nicole.caprioli@state.ma.us

cc: Town Counsel Thomas Mullen

CITY OF CAMBRIDGE, MASSACHUSETTS

# PLANNING BOARD

CITY HALL ANNEX, 344 BROADWAY, CAMBRIDGE

January 27, 2016

To: The Board of Zoning Appeal

From: The Planning Board

RE: BZA #9059- 2016, 1815 Massachusetts Avenue

The Planning Board reviewed the Special Permit application for the communication antenna at Lesley University and finds that the proposals no worse than the current installations. The Planning Board does suggest that the antennas be located in such a way as to not break the roof line when viewed from the street, and that they be painted to match the facades. For example to match either the edbrick or the graystone band around the top of the tower.

5

5

#### DEED

John Niles and Thomas H. Niles, Trustees of 678 Mass. Ave.

Trust under Declaration of Trust dated July 16, 1982 filed as

Document No. 625365 with the South Middlesex Registry District
of the Land Court for consideration of One Million Eight

Hundred Fifty Thousand and 00/100 (\$1,850,000.00) Dollars grant
to 678 Massachusetts Avenue Associates Limited Partnership, a

Massachusetts limited partnership, having its address c/o

Graham Gund Associates, Inc., 12 Arrow Street, Cambridge,

Middlesex County, Massachusetts 02138, with QUITCLAIM covenants
a certain parcel of registered land with the building thereon
known as and numbered 678 Massachusetts Avenue, Cambridge,

Middlesex County, Massachusetts described as follows:

NORTHEASTERLY by the Southwesterly line of Massachusetts Avenue, forty-nine and 69/100 feet;

SOUTHEASTERLY by Central Square, eighty-six and 44/100 feet;

SOUTHWESTERLY by land now or formerly of Annie E. Southwick, forty-nine and 58/100 feet; and

NORTHWESTERLY by said Southwick land, the line running in part through a party wall, eighty-six and 53/100 feet.

All of said boundaries are determined by the Court to be located as shown on a Plan, as modified and approved by the Court, filed rin the Land Registration Office, a copy of a portion of which is filed in the Registry of Deeds for the South Registry District of

7

-0.0

Middlesex County in Registration Book 155, Page 457, with Certificate 24604, (Plan No. 11735^).

So much of the above described land as is included within the limits of the Way eight feet wide, as shown on said plan, is subject to easements reserved in a deed given by Daniel U. Chamberlin et al to Chester W. Kingsley, dated January 31, 1885, duly recorded in Book 1693, Page 74.

The northwesterly part of said land is subject to provisions as to party wall as set forth in two deeds, one given by Maria E. Hyde et al Executors to the Cambridge Young Men's Christian Association, dated June 13, 1885, duly recorded in Book 1708, Page 396, and as set forth in a deed given by Daniel U. Chamberlin to the Cambridge Young Men's Christian Association, dated June 15, 1885, duly recorded in Book 1708, Page 397.

Said land is also subject to a party wall agreement between Annie E. Scuthwick and John Druker, Trustee, dated August 13, 1926, duly recorded in Book 5111, Page 265, and to an agreement relating thereto between said Druker, Trustee and said Southwick, dated(Sept). 14, 1926, duly recorded in Book 5111, Page 268.

The above described land is subject to an Order by the City of Cambridge for construction of sidewalk on Central Square, Document No. 313816.


The above described land is also subject to all restrictions, easements and leases of record, including, without limitation, those specifically referred to or noted on Certificate of Title

No. 165668 and to all rights of tenants of the above described land and improvements located thereon.

For Grantor's title see Certificate of Title No. 165668 filed with said Registry District in Book 958, Page 118.

The Premises are conveyed subject to real estate taxes for fiscal years 1985 and 1986, which, by acceptance of this deed, Grantee assumes and agrees to pay.

Witness our hands and seals this 15 12 day of February, 1985.



John Niles, Trustee as aforesaid and not individually

Thomas H. Niles, Trustee as aforesaid, and not individually

#### COMMONWEALTH OF MASSACHUSETTS

Suffolk,

5

65.

February /5, 1985

Then personally appeared the above named John Niles and Thomas H. Niles and each of them acknowledged the foregoing instrument to be his free act and deed as Trustee, before me,



My Commission Expires: July 2, 1985



678 Man Are

(07)	nan ni	
107-1 759 Massachusetts Ave 757 Massachusetts Ave	5 Temple St 107-138	130 Bishop Allen Dr Allen Dr
751 Massachusetts Ave	7-139	130 Bishop Allen Dr Allen Dr
739 Massachusetts Ave 735 Massachusetts Ave		
731 Massachusetts Ave729 Massachusetts Ave	LE CONTROL OF THE PARTY OF THE	
727 Massachusetts Ave <sub>107-8</sub>	TOTIO	45 Prospect St
750 Massachusetts Ave		107-136
4 Pleasant St 746 Massachusetts Ave 744 Massachusetts Ave 738 Massachusetts Ave	107-135	21 Prospect St
736 Massachusetts Ave 730 Massachusetts Ave	689 Massachusetts Ave	36 Prospect St 32 Prospect St 30 Prospect St 30 Prospect St
720 Massachusetts Ave 714 Massachusetts Ave 704 Massachusetts Ave		19 Prospect St 30 Prospect St 90-162
105-67 698 Massachuset	ts Ave 675 Massachi	usetts Ave Q 105 16 Prospect St
692 Massachusetts Ave 586 M		90-162  usetts Ave 2100 Prospect St 10 Prospect St 1 Massachusetts Ave
359 Green St 355 Green St 105-81	Massachusetts Ave 655 Massach	90-161
371 Green St 105-93	674 Massachusetts Ave	653 Massachusetts Ave
362 Green St. 105-	74	645 Massachusetts Ave 90-170 638 Massachusetts Ave 625 Massachusetts Ave 625 Massachusetts Ave 90-169
105-82	26 Central Sq	625 Massachusetts Ave
105-61 15 Western Ave 15 Central Sc	640 Massac	chusetts Ave 90-169
5 Western Ave		Plaza 630 Massachusetts Ave
Western Ave	632 Mass	sachusetts Ave
<sub>105-90</sub> Western Ave. and River St.	2 Central Sq / 3 Central Sq	
	4 Central Sq 106-105	622 Massachusetts Ave 620 Massachusetts Ave
Western Ave. and River St.	100-105	614 Massachusetts Ave
	291 Green St	
105-66 10-D Mag.	azine St	106-123
5 Magazine St 10-C Magazine 105-119	St 288 Green St	
105-119 280 Franklin St 105-123	288 Green St 288-B Green St 280 Green St	106-124
106-125	106-117	
105-83 Tranklin St. 9 Magazine St. St.	106-109 270 Gr	een St
105-84	106-122	106-103
11 Magazine St 14 Magazine St 105-42 106-108		260 Green St

90-161 CHOICE REALTY LLC 825 BEACON ST., #1

NEWTON CENTRE, MA 02459

105-81-82 CENTRAL PROPERTY LIMITED PARTNERSHIP C/O RIVERSIDE MANAGEMENT P.O. BOX #440317 WEST SOMERVILLE, MA 02144

107-136 U.S. REIF CENTRAL PLAZA MASS. LLC. C/O INTERCONTINENTAL MGMT CORP 1270 SOLIDIERS FIELD RD BOSTON, MA 02135

107-135
THE UNITARIAN UNIVERSALIST SERVICE
COMMITTEE, INC.
689 MASSACHUSETTS AVE
ATTN: CFO
CAMBRIDGE, MA 02139

678 mars fre

105-66 FIRST BAPTIST CHURCH OF CAMBRIDGE, THE 5 MAGAZINE ST CAMBRIDGE, MA 02139

105-74 678 MASS AVE. LLC 825 BEACON ST.,SUITE 1 NEWTON CENTER, MA 02159

106-105 CENTRAL SQUARE LLC, C/O HUNNEMAN REAL ESTATE CORP. 303 CONGRESS ST. BOSTON, MA 02210 SMARTLINK, LLC
C/O RYAN LYNCH, AGENT FOR AT&T
85 RANGEWAY RD. BLDG 3, Suite 102
NORTH BILLERICA, MA 01862

105-89-93 720 MASS AVE REALTY, LLC, 720 MASS AVE CAMBRIDGE, MA 02139

106-125 EQR-CHURCH CORNER, L.L.C. EQR-RE TAX DEPARTMENT P.O BX 87407 LEDGER NO.19231 CHICAGO, IL 60606