# Cambridge Urban Forest Master Plan

## Public meeting #1

October 03, 2018



AFA





REED HILDERBRAND

(V) ASSOCIATES



# **PROJECT SCOPE ANALYTICS / RESEARCH**

## PRACTICE

### **REGULATORY / POLICY RESEARCH**

**OPENHOUSE** 



# **PROJECT SCOPE ANALYTICS / RESEARCH**

## PRACTICE


## **REGULATORY / POLICY RESEARCH**

**OPENHOUSE** 

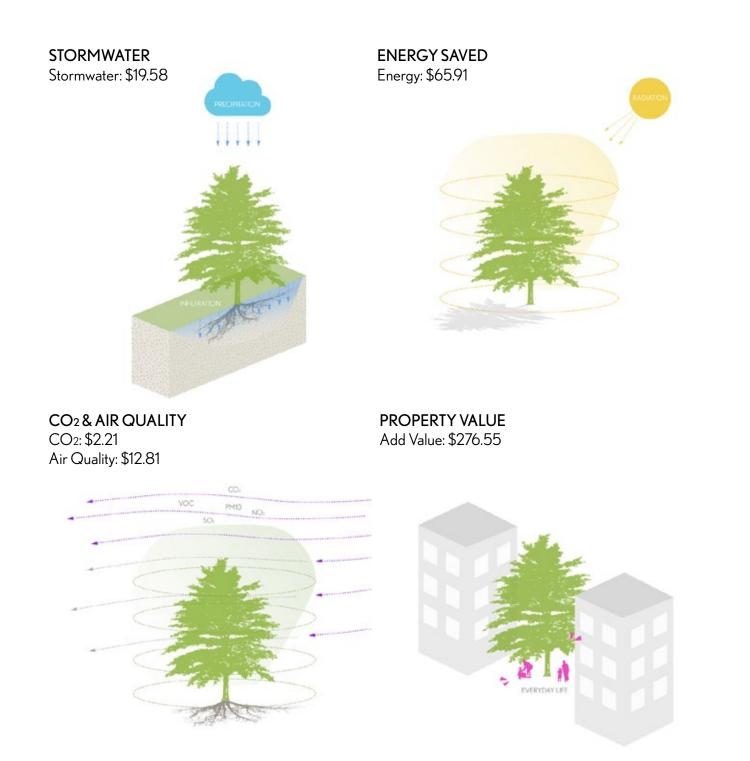



## To maintain, plan, build, and sustain a healthy, connective urban forest at a time when the urban forest is more important than ever before.

#### HEALTHY AND CONNECTED SYSTEMS



#### THE BENEFITS OF THE URBAN FOREST





### Ecosystem services for an average Pin Oak in Cambridge

Source: i-Tree Streets - Annual Savings for Average Pin Oak in Cambridge

### Cultural Value

CAMBRIDGE URBAN FOREST MASTER PLAN

#### THE CONDITION OF OUR URBAN FOREST



**OPEN PIT** 

PLANTING BED

MULCH

TREE GRATE

FLEXIPAVE

#### THE CHALLENGES OF PLANTING IN THE PUBLIC REALM



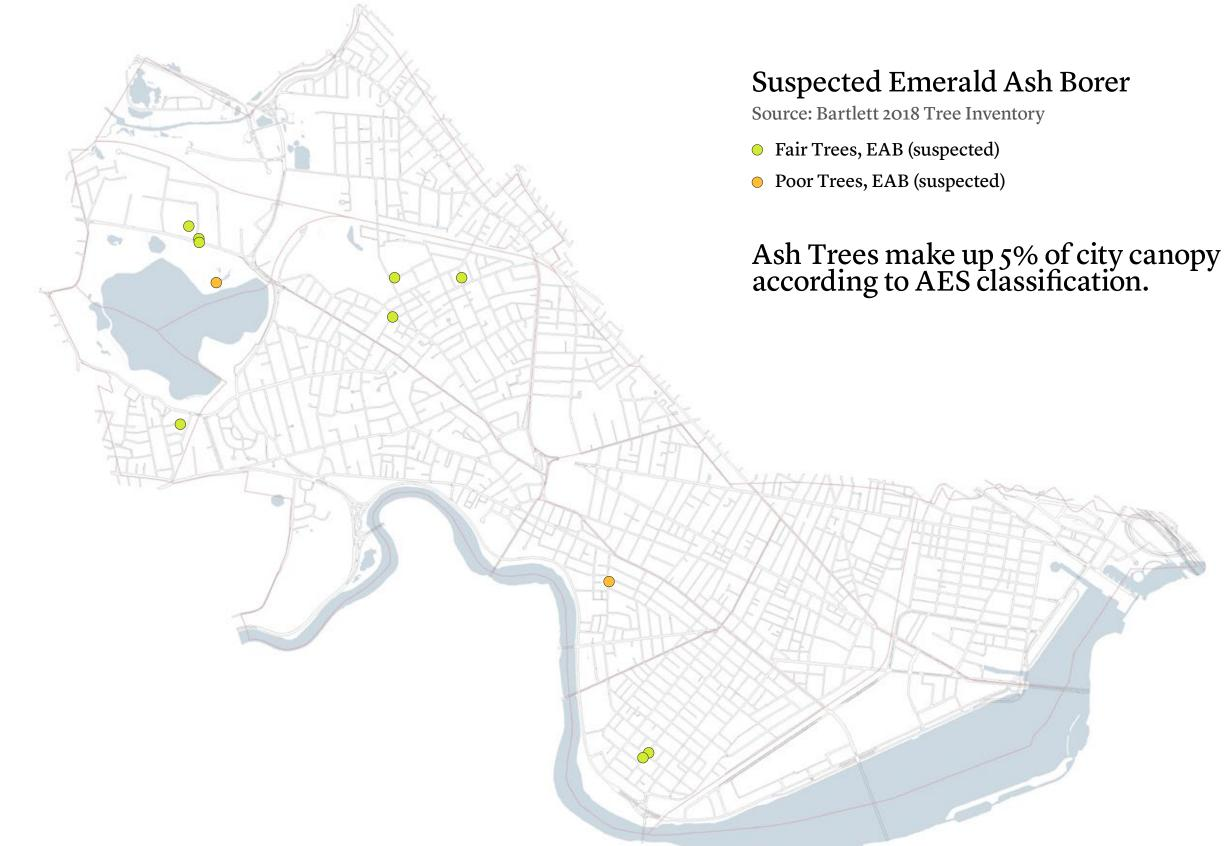
MASS AVE BETWEEN HUDSON ST AND SHEPARD ST

MASS AVE BETWEEN MARTIN ST AND HUDSON ST



#### EXETER PARK TREE WELL

### **OUR FOREST IS AT RISK – PESTS AND DISEASES**







Public Works > News and Events > News > Emerald Ash Borer (EAB) Confirmed in Cambridge

#### Emerald Ash Borer (EAB) Confirmed in Cambridge

#### 8/23/2018

CAMBRIDGE, Mass. - August 23, 2018 - On Monday, August 20, 2018, the Department of Conservation and Recreation (DCR) confirmed that Emerald Ash Borer (EAB) has been found in Cambridge. EAB is particularly concerning because of the speed at which it kills Ash trees, generally within 1-3 years. Standing dead ash trees present a public safety risk due to how quickly their brittle branches will fail.

The City of Cambridge was the first municipality in New England to develop a comprehensive treatment strategy to protect the ash tree population on city property. Healthy Ash trees on city property, including street trees, have been protected from EAB through proactive treatments of TreeAzin over the past 3 years. TreeAzin is a product derived from seed extracts of the Neem tree and is administered by injection at the trunk of the tree. TreeAzin is listed by the Organic Materials Review Institute (OMRI) for use in organic production in the U.S. This pesticide is not hazardous to humans or animals. For more information on the City's treatment program for EAB, please visit: cambridgema.gov/EAB

#### How do I know if I have an Ash tree?

According to University of Connecticut College of Agriculture, Health and Natural Resources Tree Guide, Ash trees have four identifying features:

- 1. Ash trees have compound leaves comprised of 7 to 11 leaflets.
- 2. The twigs are smooth, rigid and gravish and resemble bones
- 3. The bark of mature trees is deeply furrowed
- They have opposing branches



#### I have an Ash tree. What do I do?

If you have an ash tree on your property, please consider one of the following:

- · Treat- If you have not yet begun a treatment program, we recommend that you work with a certified arborist to develop an ongoing treatment plan for your Ash tree. It is far more cost-effective to treat a healthy Ash tree than it is to remove it. You can find a certified arborist at www.massarbor.org
- · Remove- Dead and dying trees become a risk for public safety. Remove and replace unhealthy Ash trees with different species. Doing nothing may put you and your property at unnecessary risk

For additional questions or concerns regarding Emerald Ash Borer in Cambridge, contact the City's Urban Forestry staff at cambridgetree@cambridgema.gov.



Aspects of climate change that impact the urban forest:

— Increasing temperatures

- More frequent drought

- Increased flooding (Precipitation / Sea Level Rise)

- New pests and diseases

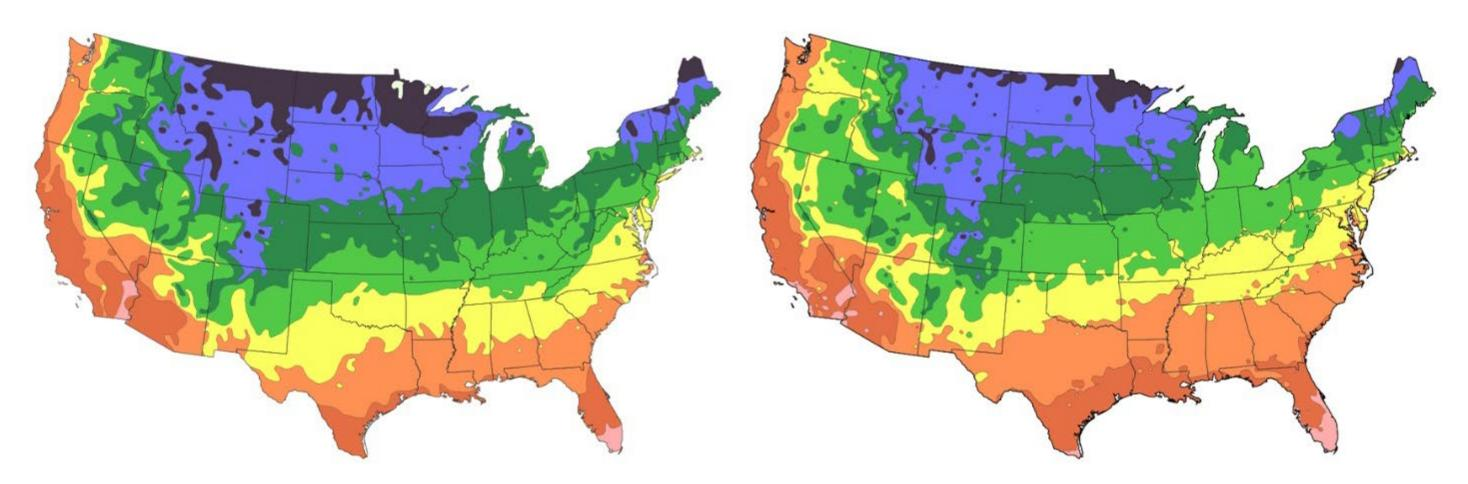
#### OUR FOREST IS AT RISK – CLIMATE CHANGE

5	М	Т	W	Т	F	S	S	Μ	Т	W	T	F	s	S	Μ	T	W	Т	F	5
1	2	3	4	5	6	7	1	2	З	4	5	6	7	1	2	З	4	5	6	
8	9	10	11	12	13	14	8	9	10	11	12	13	14	8	9	10	11	12	13	1
15	16	17	18	19	20	21	15	16	17	18	19	20	21	15	16	17	18	19	20	2
22	23	24	25	26	27	28	22	23	24	25	26	27	28	22	23	24	25	26	27	2
29	30	1	2	3	4	5	29	30	1	2	3	4	5	29	30	1	2	3	4	
6	7	8	9	10	11	12	6	7	8	9	10	11	12	6	7	8	9	10	11	1
13	14	15	16	17	18	19	13	14	15	16	17	18	19	13	14	15	16	17	18	1
20	21	22	23	24	25	26	20	21	22	23	24	25	26	20	21	22	23	24	25	2
27	28	29	30	31	1	2	27	28	29	30	31	1	2	27	28	29	30	31	1	8
3	4	5	6	7	8	9	3	4	5	6	7	8	9	3	4	5	6	7	8	
10	11	12	13	14	15	16	10	11	12	13	14	15	16	10	11	12	13	14	15	1
17	18	19	20	21	22	23	17	18	19	20	21	22	23	17	18	19	20	21	22	2
24	25	26	27	28	29	30	24	25	26	27	28	29	30	24	25	26	27	28	29	3
<b>1971 - 2000</b> (Baseline)						<b>2015 - 2044</b> (2030)						<b>2055 - 2084</b> (2070)								

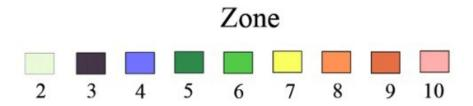
 $\ast {\rm Summer}$  is considered to be the 91 days of June through August

Source: CCVA

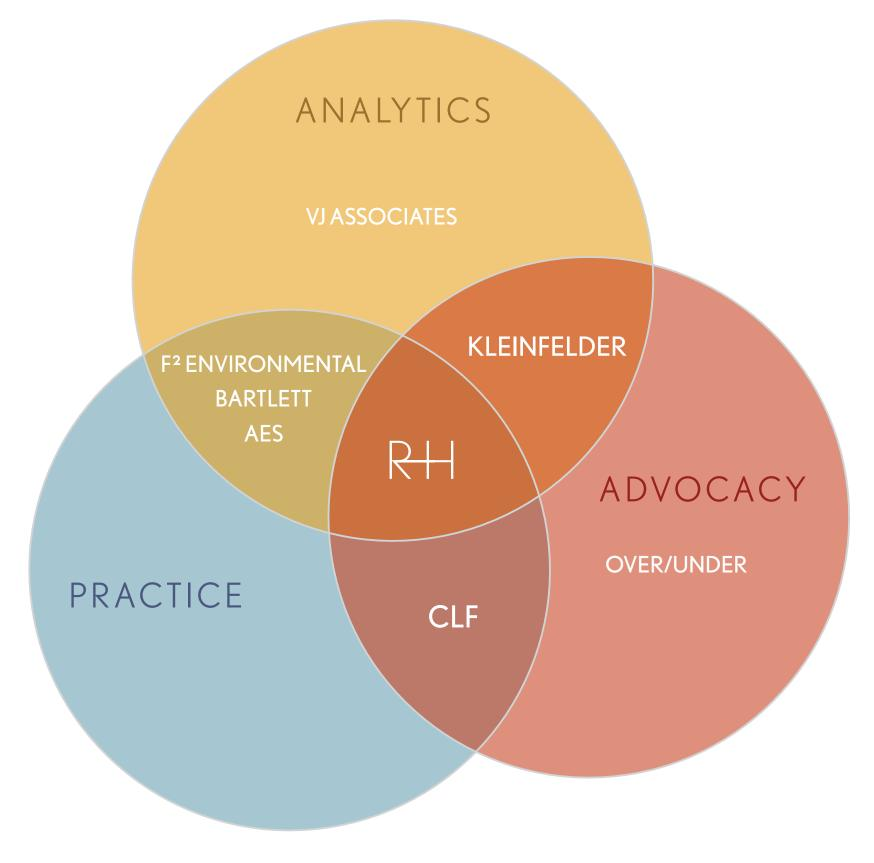
### OUR FOREST IS AT RISK – CLIMATE CHANGE



### 1990 USDA Plant Hardiness Zone Maps

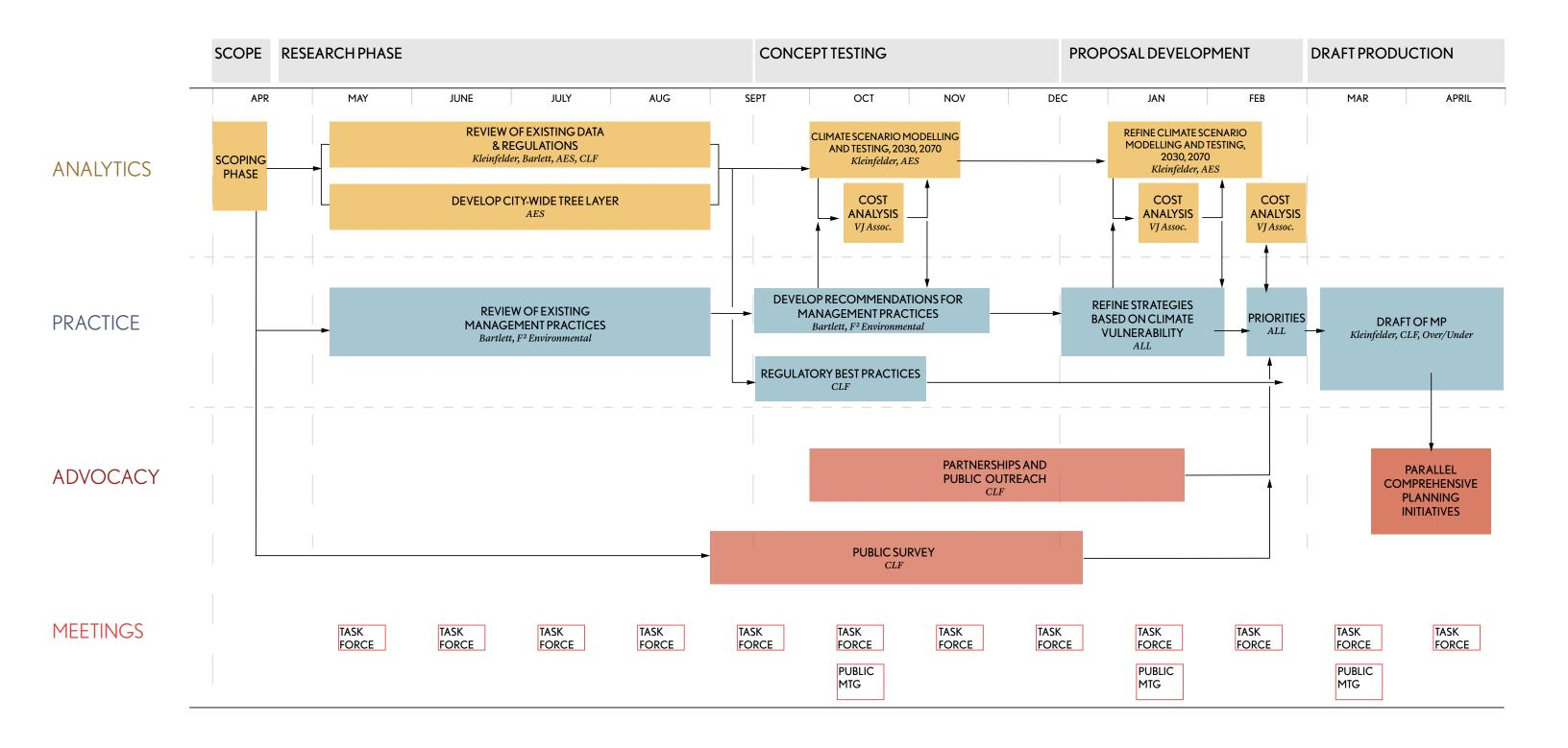


### 2015 USDA Plant Hardiness Zone Maps





#### **PROJECT SCHEDULE**



# **PROJECT SCOPE ANALYTICS / RESEARCH**

## PRACTICE

## **REGULATORY / POLICY RESEARCH**

**OPENHOUSE** 



### Today, Cambridge has **25.3%** of its land area covered by canopy.

### Cambridge has had an average net loss of **31 acres** of canopy cover every year.

At this rate, canopy cover will be 16.2% in 2030.



#### A TREND OF CANOPY LOSS

#### Change Between 2009-2014

2009	30.8% COVER
2014	28.3% COVER
GAIN	2.5% (101 ACRES)

LOSS 4.9% (200 ACRES) NET – 99 ACRES

0.48% AVERAGE LOSS OF PERCENT CANOPY COVER PER YEAR

Area of Canopy Loss

2014 Canopy Cover

Open Areas



Source: Prepared by RH Team from the UVM Study, 2017

DRAFT

#### A TREND OF CANOPY LOSS

Change Between 2014-2018

28.3% COVER 2014 2018 25.3% COVER (1,027 ACRES)

5% (206 ACRES) GAIN 8.1% (330 ACRES) LOSS - 124 ACRES NET

0.76% AVERAGE LOSS OF PERCENT CANOPY COVER PER YEAR

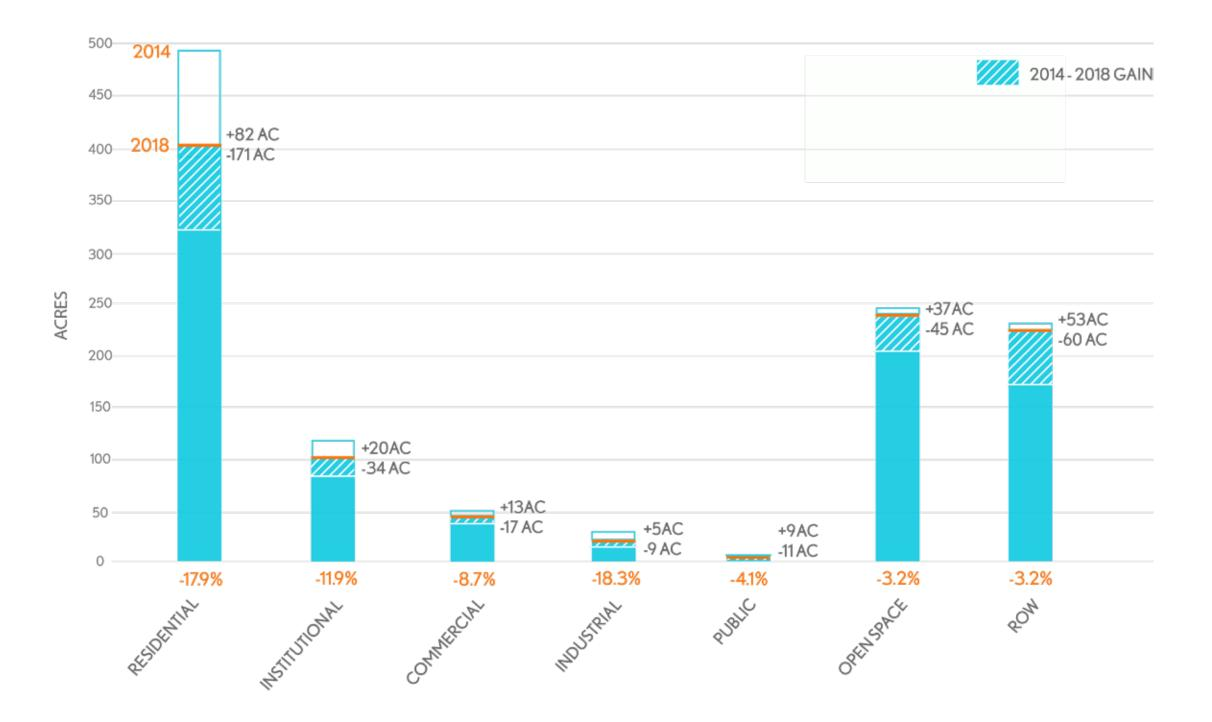


Source: Prepared by RH Team from the 2018 AES classification data.

Open Areas

DRAFT

#### WHERE ARE THE LOSSES HAPPENING? Canopy change by land use



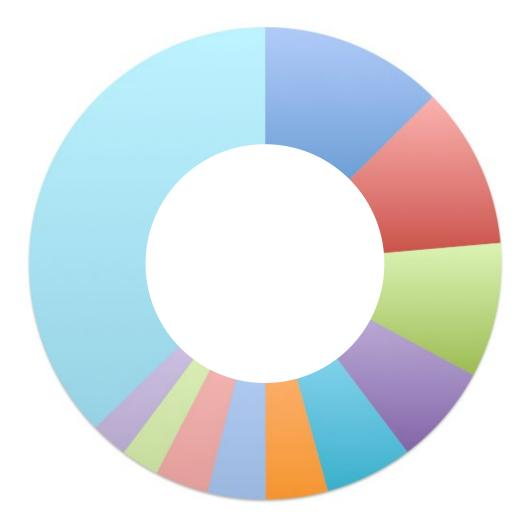
#### DRAFT

Source: Prepared by RH Team from the 2018 AES classification data and City GIS data.

### Today, **3 species** make up over **30%** of the Cambridge forest.

Catastrophic loss of those 3 species would result in 17% remaining total canopy cover.

#### WHAT IS THE MAKEUP OF THE CURRENT CAMBRIDGE FOREST?



Other	36.4%
Norway Maple	12.5%
Pin Oak	11%
Honey locust	9.2%
Red Maple	6.8%
Red Oak	6%
Littleaf Linden	4.2%
Callery Pear	3.9%
London Planetree	3.6%
Ash	3.4%
Crabapple	2.5%

#### DRAFT

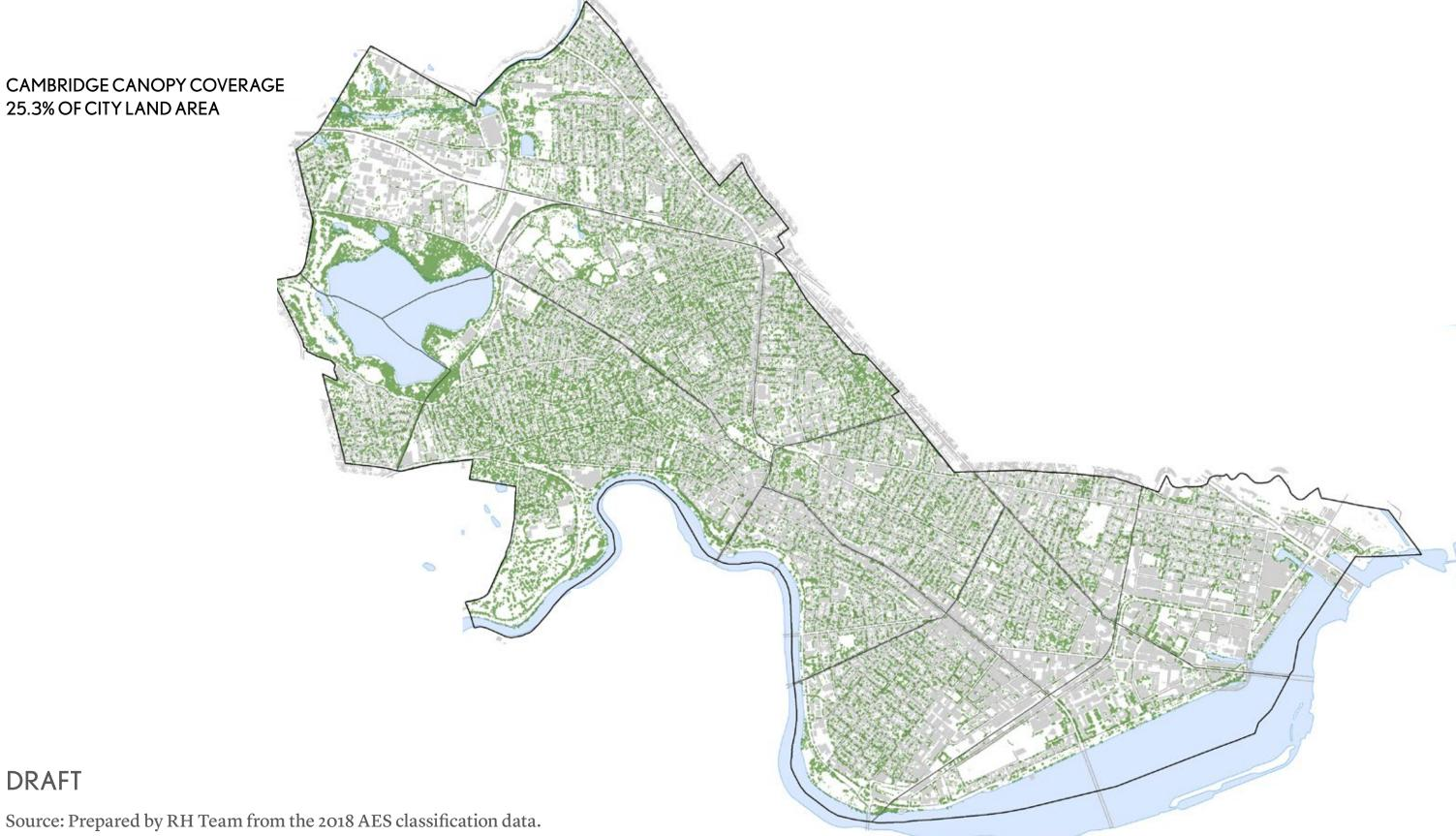
Source: Prepared by RH Team according to the 2018 AES classification data.

### More vulnerable populations tend to live in areas of Cambridge with less canopy cover.

Density, urban form, and land use tend to limit opportunities for tree planting in these neighborhoods.

#### WHERE IS CANOPY COVER TODAY?

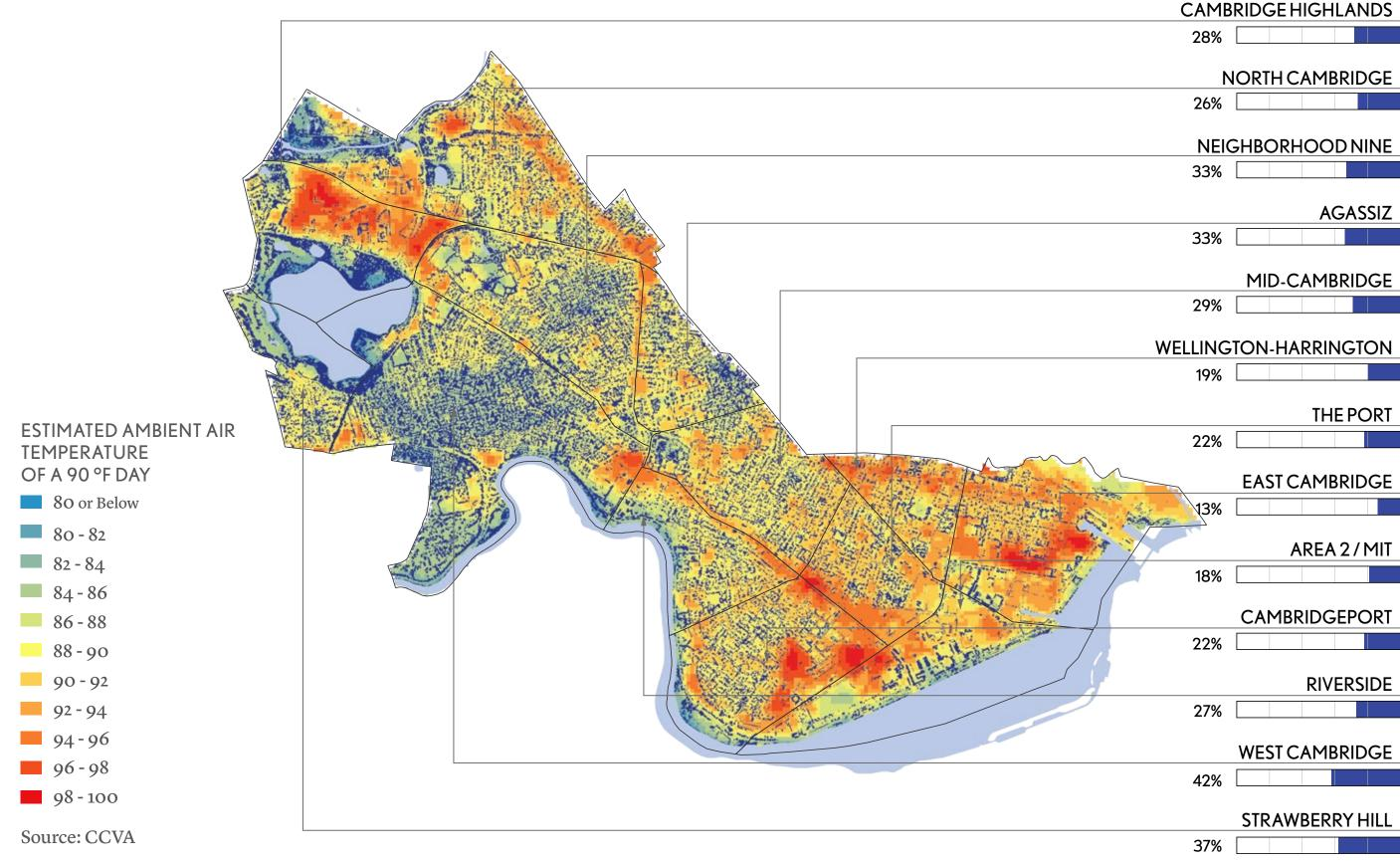
CAMBRIDGE CANOPY COVERAGE 25.3% OF CITY LAND AREA



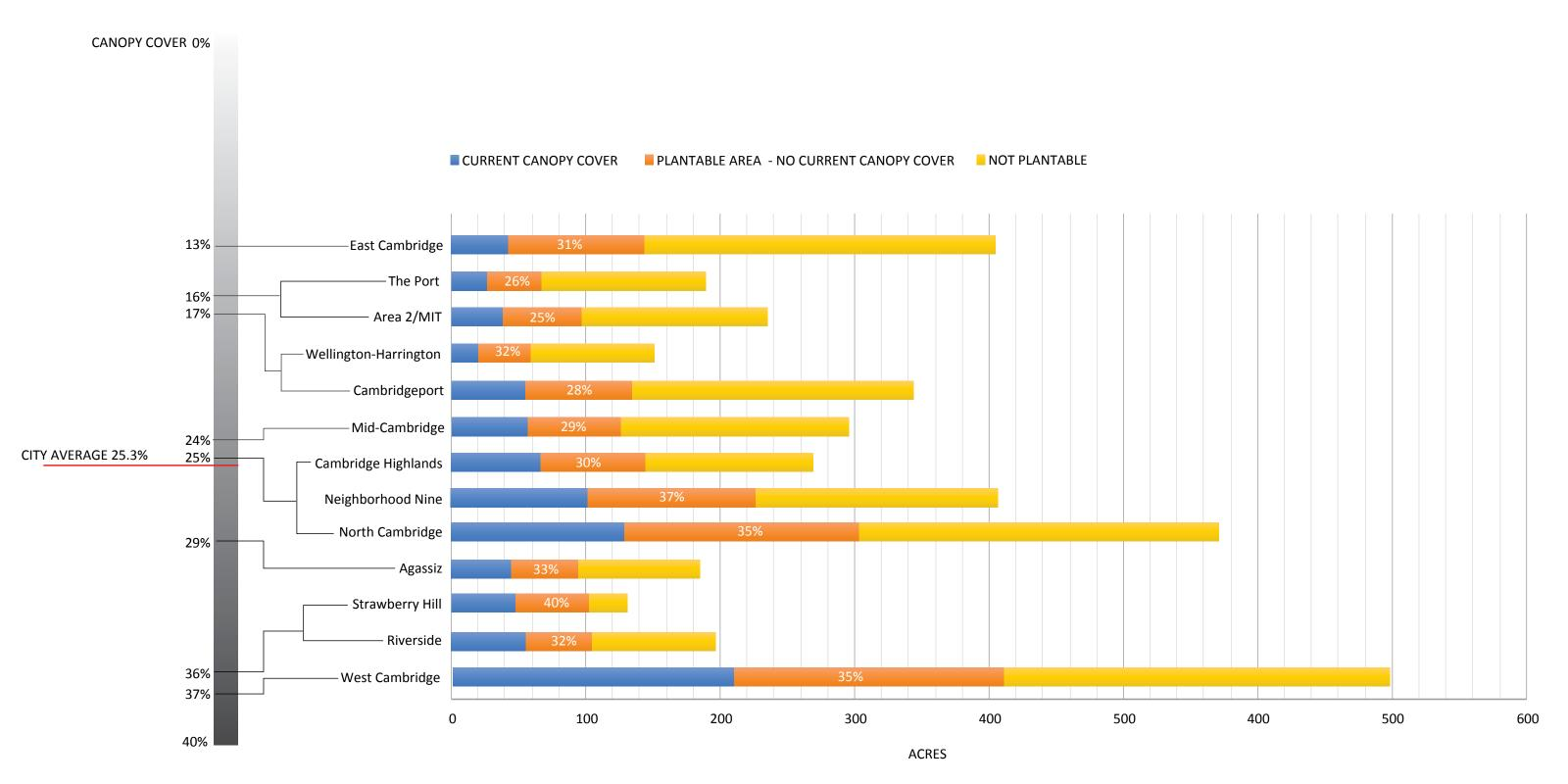
#### **REED HILDERBRAND**

DRAFT

#### **URBAN HEAT ISLANDS ALIGN WITH LACK OF CANOPY**



#### CANOPY COVER AND PLANTABLE AREA BY NEIGHBORHOOD



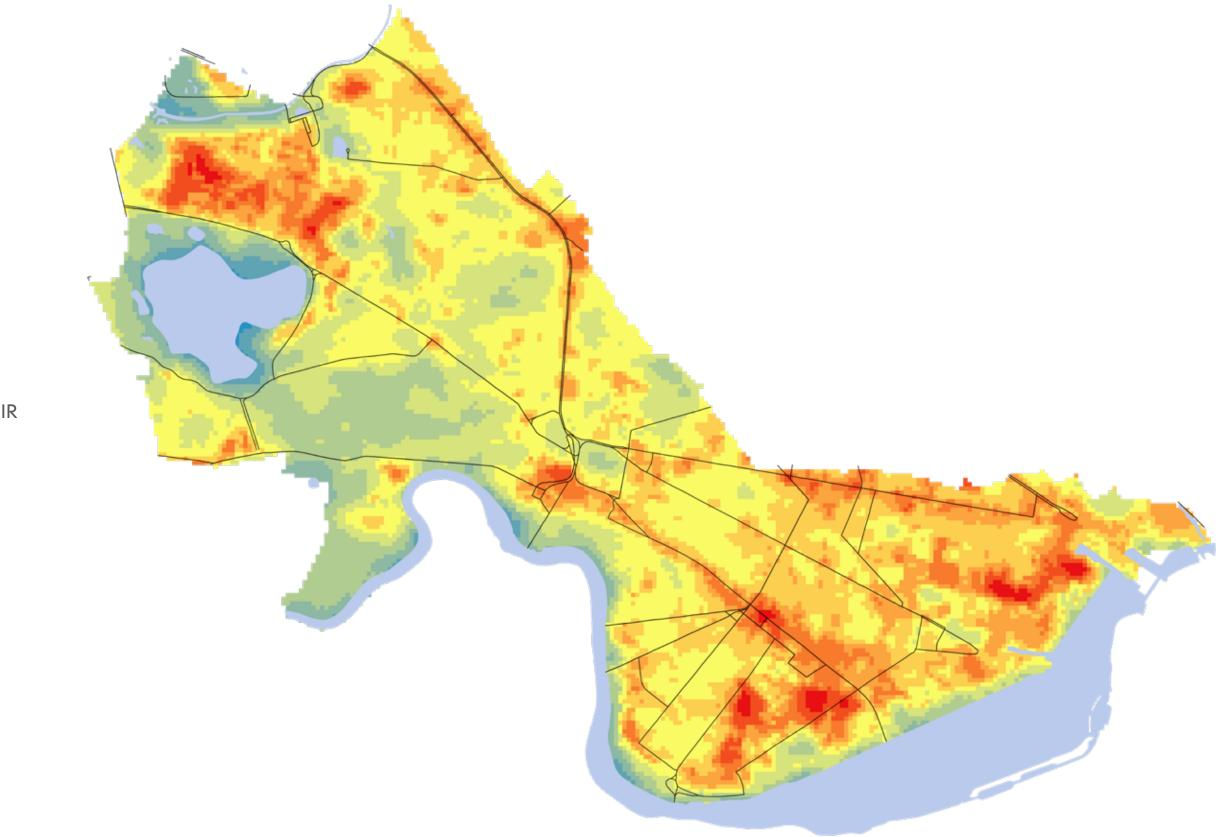
#### DRAFT

Source: Prepared by RH Team from the 2018 AES classification data.


### Lack of shade, resulting in **heat island** effect, is often aligned with primary pedestrian corridors and commercial centers (squares).

As summer temperatures rise, developing connective corridors of shade (cool corridors) will be increasingly important.

#### **CRITICAL URBAN CORRIDORS LACK SHADE** Heat island + bus routes (cool corridors)

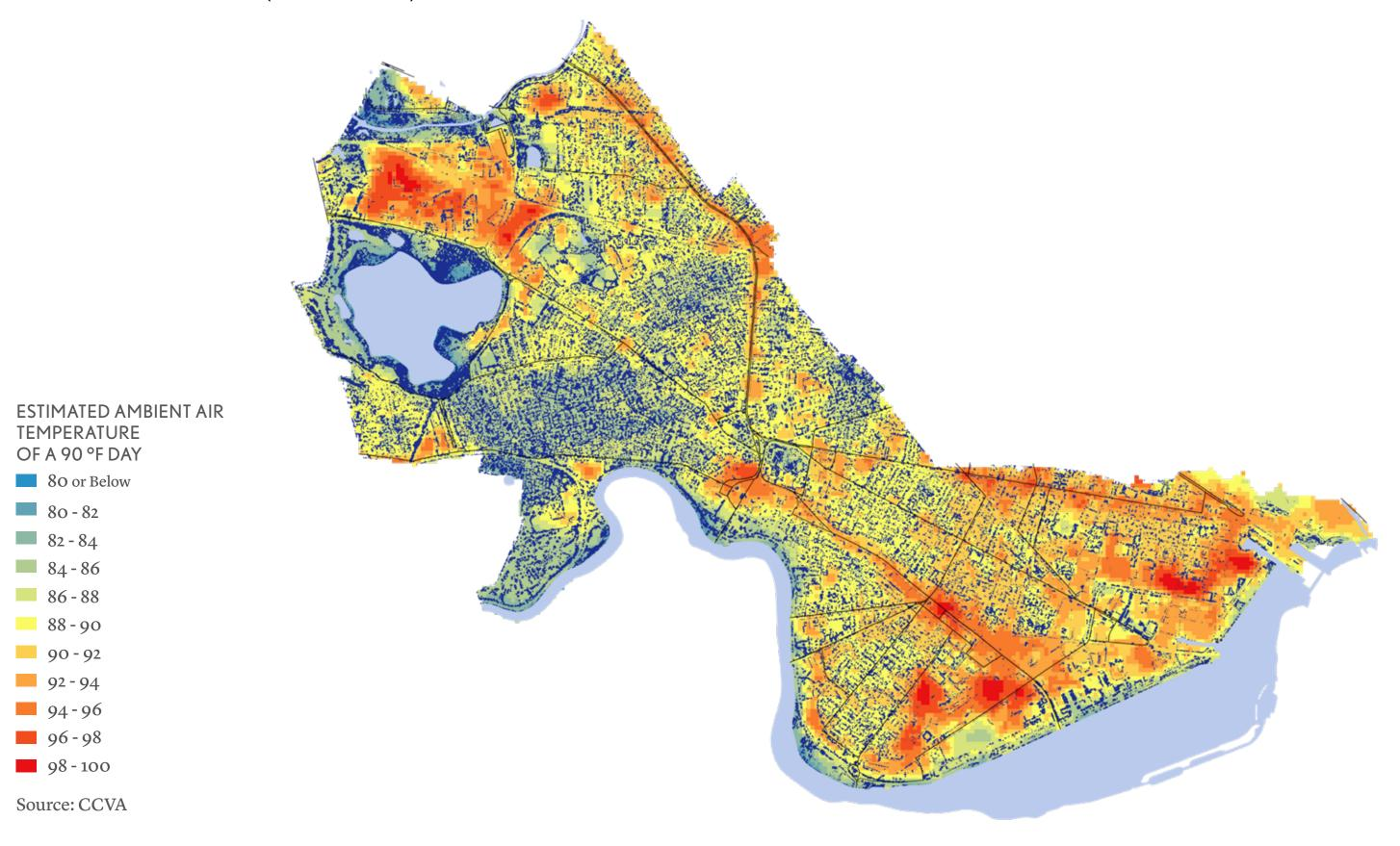


ESTIMATED AMBIENT AIR TEMPERATURE OF A 90 °F DAY



Source: CCVA

#### **CRITICAL URBAN CORRIDORS LACK SHADE** Heat island + bus routes (cool corridors)



**REED HILDERBRAND** 

# **PROJECT SCOPE ANALYTICS / RESEARCH**

## PRACTICE

## **REGULATORY / POLICY RESEARCH**

**OPENHOUSE** 

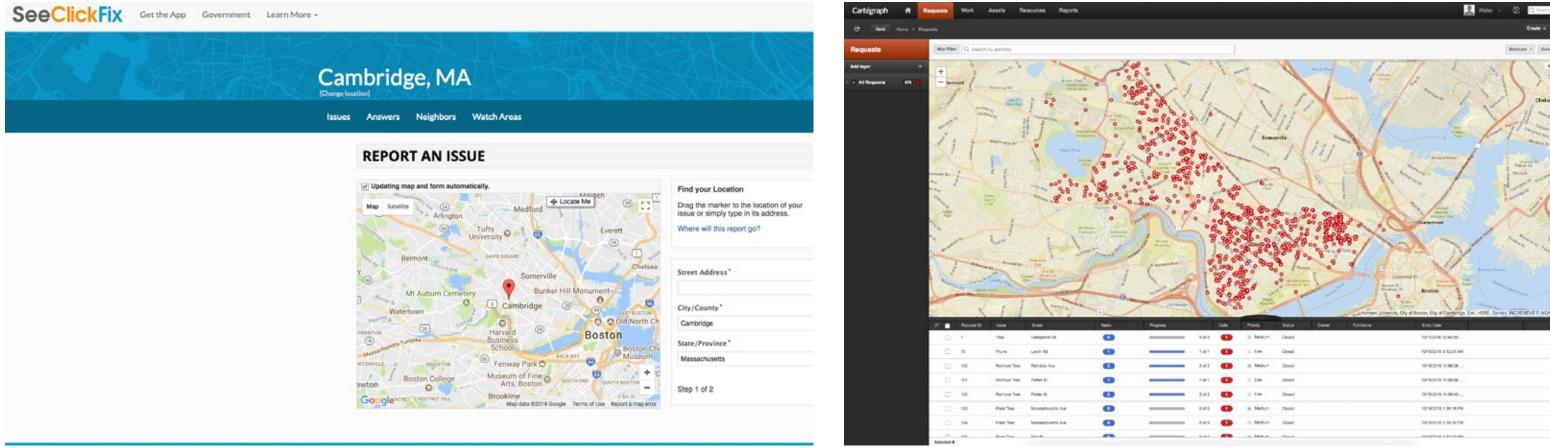


PRACTICE | URBAN FORESTRY Cambridge has a strong and growing department

- Forestry Budget: \$18 per capita in 2016 and \$19.75 per capita 2017. (Compare with \$7.30 average per capita spending for other Tree Cities in MA)
- Today the average municipal expenditure on tree planting in U.S. is \$5.83 per capita (Nature Conservancy report)
- 6 out of 8 forestry staff are certified arborists
- Forestry division growing
- Cartegraph, new Tree tracking system



#### ABOVE GROUND | TREE REMOVALS Canopy issues are currently identified and tracked electronically




**SEE - CLICK-FIX** 

CARTEGRAPH

	0.040	•	III MODUT	CBMP.	TOPTSUCHE NOHOODS
	1.41		= LON	Owed	1918/2010 8:12:21 AM
	545	•	# Medun	Owed	10/18/2018 10:58:28
	1.011	•	= toe	Cheff	10180278 115858
_	2.02		= 1.0w	Closed	15/18/2018 10:08/45
_	e dista	0	e Medun	Creat	torrectore 138 te PM
	0.00		I Medure	Closed	10/10/2016 1 38/32 PM
		-	- 144.0	Planet	characteristics, is an oral gala

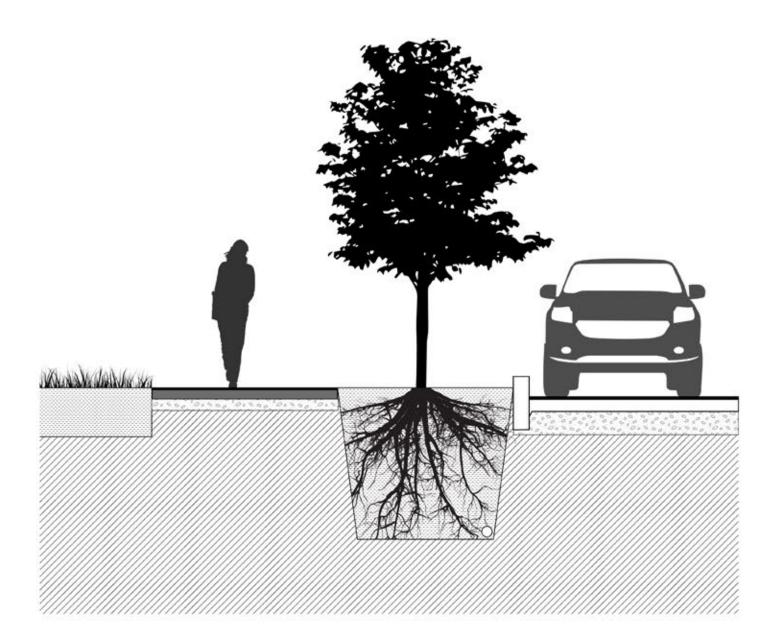
#### SOILS MANAGEMENT IS AS IMPORTANT AS CANOPY MANAGEMENT



### Tree soils section / axonometric view


Soil sample analysis

#### PLANTING DETAILS IMPACT LONG TERM SURVIVAL OF STREET TREES Strategies maximize soil volumes Ideal volume: 1250 cu ft per tree



#### TREES CONFINED IN PITS

#### TREEWAYS WITH STRUCTURAL SOIL UNDER SIDEWALKS



# **PROJECT SCOPE ANALYTICS / RESEARCH**

## PRACTICE

## **REGULATORY / POLICY RESEARCH**

**OPENHOUSE** 



### M.G.L. Chapter 87: Shade Trees

- Applies to trees within the public right of way or within 20 feet of the public way with Tree Warden & Owner's consent
- Establishes powers for tree wardens
- Removal of healthy public shade trees requires advertised public hearing
- Trees that pose immediate hazards do not require a hearing to be removed



#### **CURRENT CITY REGULATIONS**

### **City Tree Removal Policy**

City Tree Protection Ordinance

- Tree Replacement Fund
- Enforcement
- City Zoning Articles 5 & 19
- Tree Study
- Tree Protection Plan

City Zoning Article 20 (Overlay Districts)

- Parkway Overlay
- Prospect Street Overlay



https://www.urbanforestprofessionals.com/wp-content/uploads/UrbanForestPro-68.jpg

### **Committee on Public Planting**

- Advises City Council, City Manager, Public Works Commissioner, and other department heads on public planting issues

### Tree Ambassador/Water by bike

- Paid summer position inspect, weed, and water young street trees via bicycle and cargo trailer

### **Planting Requests**

- If a tree was removed from an existing well and you would like a replacement there is no expense to you
- If you'd like to have a tree planted where no tree well currently exists, the City will inspect the area and determine if it is suitable

### **Back of Sidewalk Program**

 If a tree cannot be planted within the public right of way, the City will plant trees along the back of the sidewalk (up to 20 feet from the public way) on private property of interested, eligible owners

### **Adopt-a-Tree Program**

 Residents commit to water and tending a tree near a specific address (home, school, business, etc.)

### **Commemorative Tree Program**

 For cost of \$200 you can receive purchase a tree in remembrance of a loved one or important event



#### A-TREE

sign up online ung tree get through our ee program. nore, visit:

magoy/adoptatres

#### **BEST PRACTICES RESEARCH**

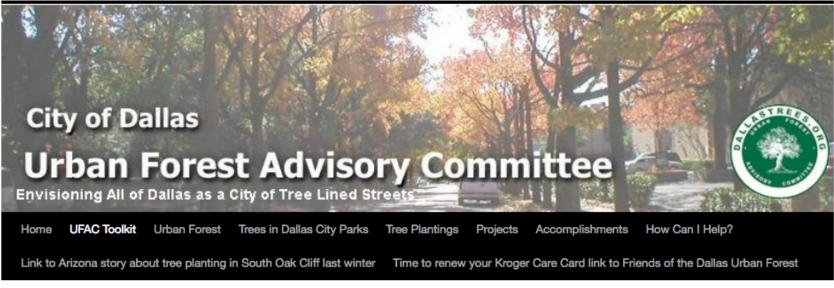
#### Seattle, WA

Atlanta, GA

Nashville, TN

Arlington, VA

Dallas, TX



#### **UFAC** Toolkit

UFAC has prepared a **Toolkit** to assist neighborhood associations and groups interested in organizing tree planting events that qualify for free trees that may be provided through the City of Dallas MOWmentum and for the Reforestation Fund. Trees from these programs are targeted for planting in City of Dallas street medians and in the "parkway", which in most neighborhoods is the strip of grassy area between the sidewalk and the street.

#### TOOLKIT

In the Toolkit Table 3.1 List of Sample Forms, Letters, and Checklist consists of examples of Forms/Letters/Checklist to assist Neighborhoods to organize a tree planting project, identify volunteers and supporters, obtain and plant trees, and follow-up after the treeplanting event. These sample documents are go-by's and can to altered for your specific Neighborhood Tree Planting Project needs. Below are links to editable versions of the examples shown in the Toolkit that you can download and modify.

#### **Coming Events**

- June 19, 2018
- UFAC Meeting at 6:00 pm

#### **UFAC on Facebook**



#### Helpful Links

- 1. Dallas City Arborist
- 2. TAMU Tree Guide
- 3. UFAC Tree Guide
- 4. MOWmentum Program
- 5. UFAC Bulletin
- 6. UFAC BOLETIN INFORMATIVO
- 7. Planting & caring for trees in your vard
- 8. Plantación y cuidado de los árboles de su jardín
- 9. Alliance for Community Trees
- 10. Turtle Creek Park Study
- 11. Texas Forest Service

Feasibility Survey/Study

- Why are things working or not working
- Insights about what will be well-suited for Cambridge
- Narrowing the world of possibilities not supporting a particular policy or proposal



https://nexusofchange.wordpress.com/ society/

https://nexusofchange.wordpress.com/2012/04/08/occupy-atlanta-surveys-public-opinion-for-better-

# PROJECT SCOPE **ANALYTICS / RESEARCH**

## PRACTICE

## **REGULATORY / POLICY RESEARCH**

**OPENHOUSE** 



## www.cambridgema.gov/ufmp