City of Cambridge Community Development Department

Joint Meeting of Bicycle, Pedestrian, Transit Advisory Committees

June 9, 2021











Meeting Agenda

- 1. Zoom meeting protocols
- 2. Alewife Park
- 3. Public Comment
- Walden Square II
- 5. Public Comment
- 6. Other Updates and Announcements



Committee Member Instructions

- Committee members may speak and show webcam video
- Use "Raise Hand" button to help manage discussion
 - Located at the bottom of the Participants panel (See A1-2 below) OR at the bottom of the screen (see B below)
 - *9 to Raise Hand by phone
- Please stay muted unless speaking
 - *6 to mute/unmute by phone







Public Comment Instructions

- Members of the public are muted and cannot show webcam video
- Public can write questions or ask for assistance in Q&A window at any time
 - Questions may be submitted at any time and will be addressed as time allows, during discussion/comment periods
- During the Public Comment period, use the "Raise Hand" button to signal you have a question/comment. A staff member will then enable you to unmute yourself and you will have 3 minutes to speak.
 - *9 to Raise Hand by phone
 - *6 to Mute/Unmute by phone
- Please be respectful! Participants will be removed for inappropriate behavior

Bottom Panel of Zoom Screen



Bicycle Committee Minutes

Alewife Park



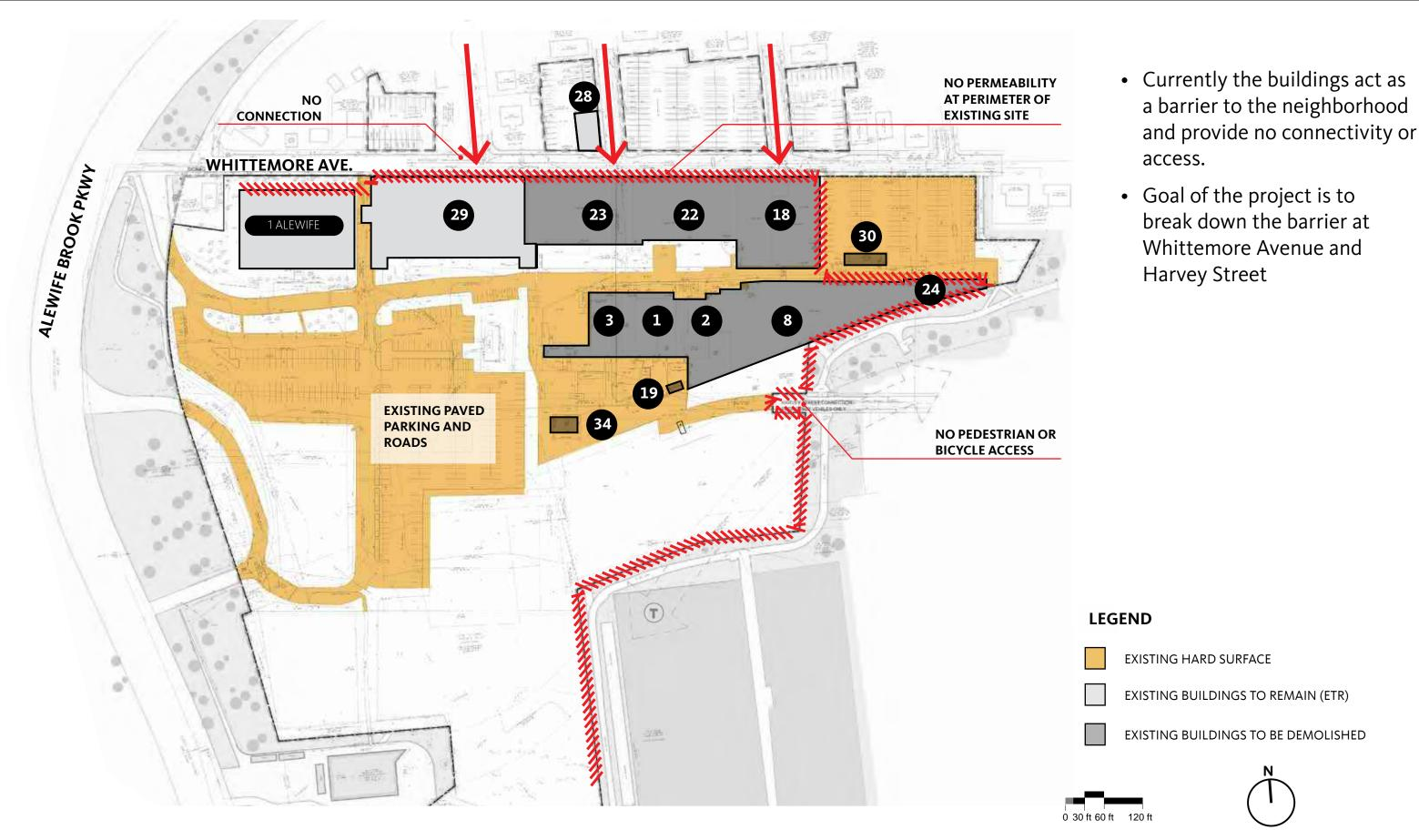




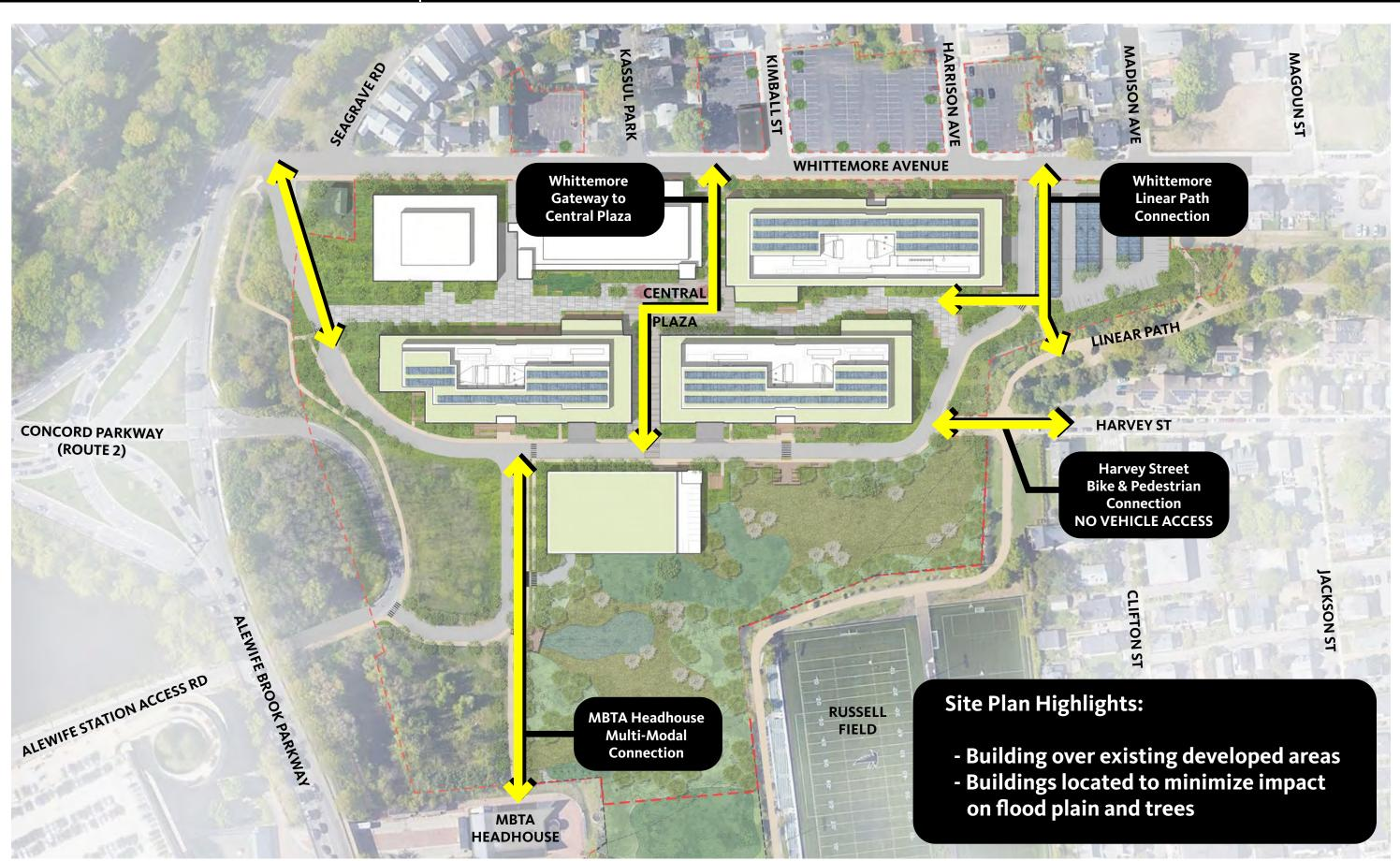
EXISTING SITE



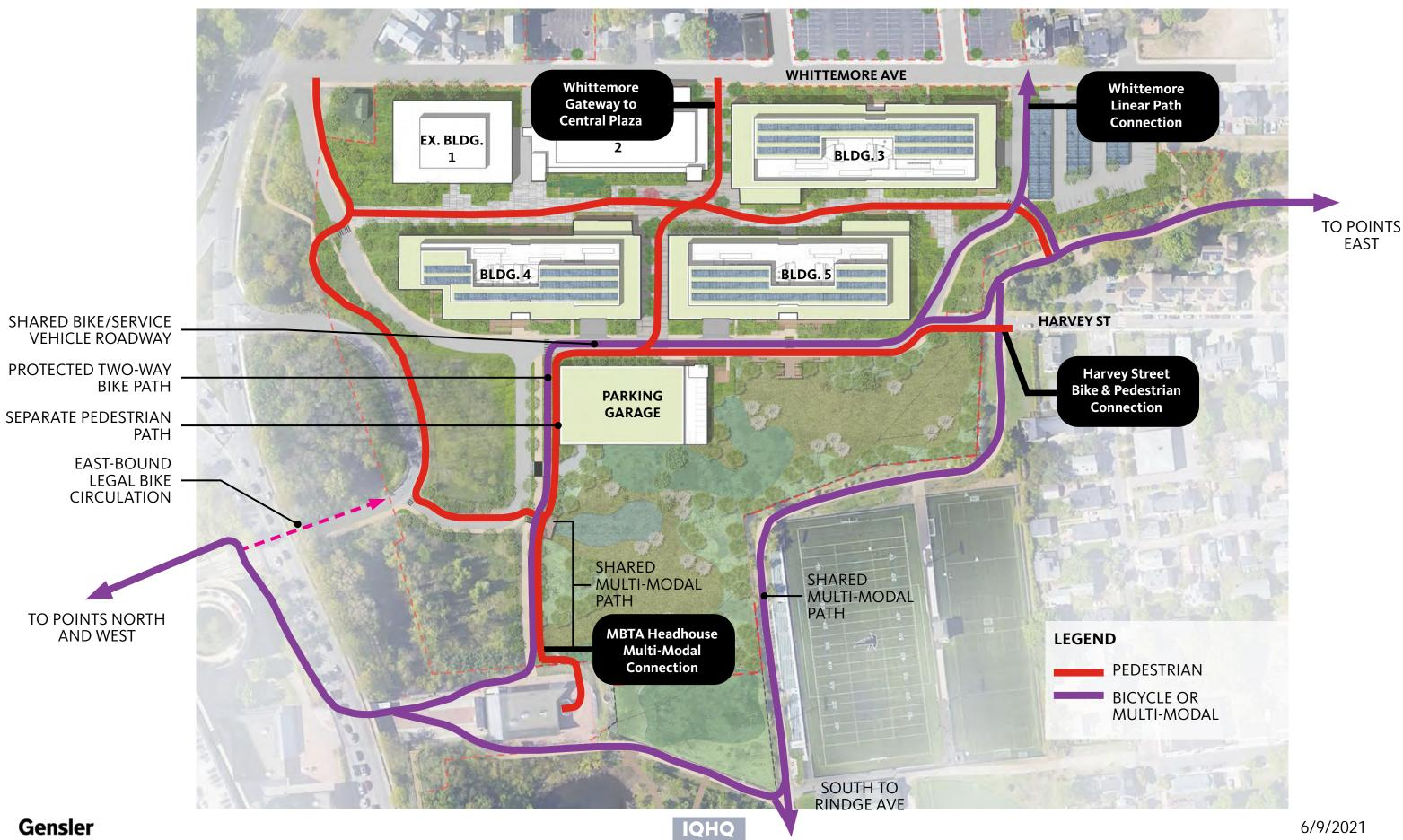
EXISTING SITE | PERIMETER WALL WITH NO CONNECTIONS



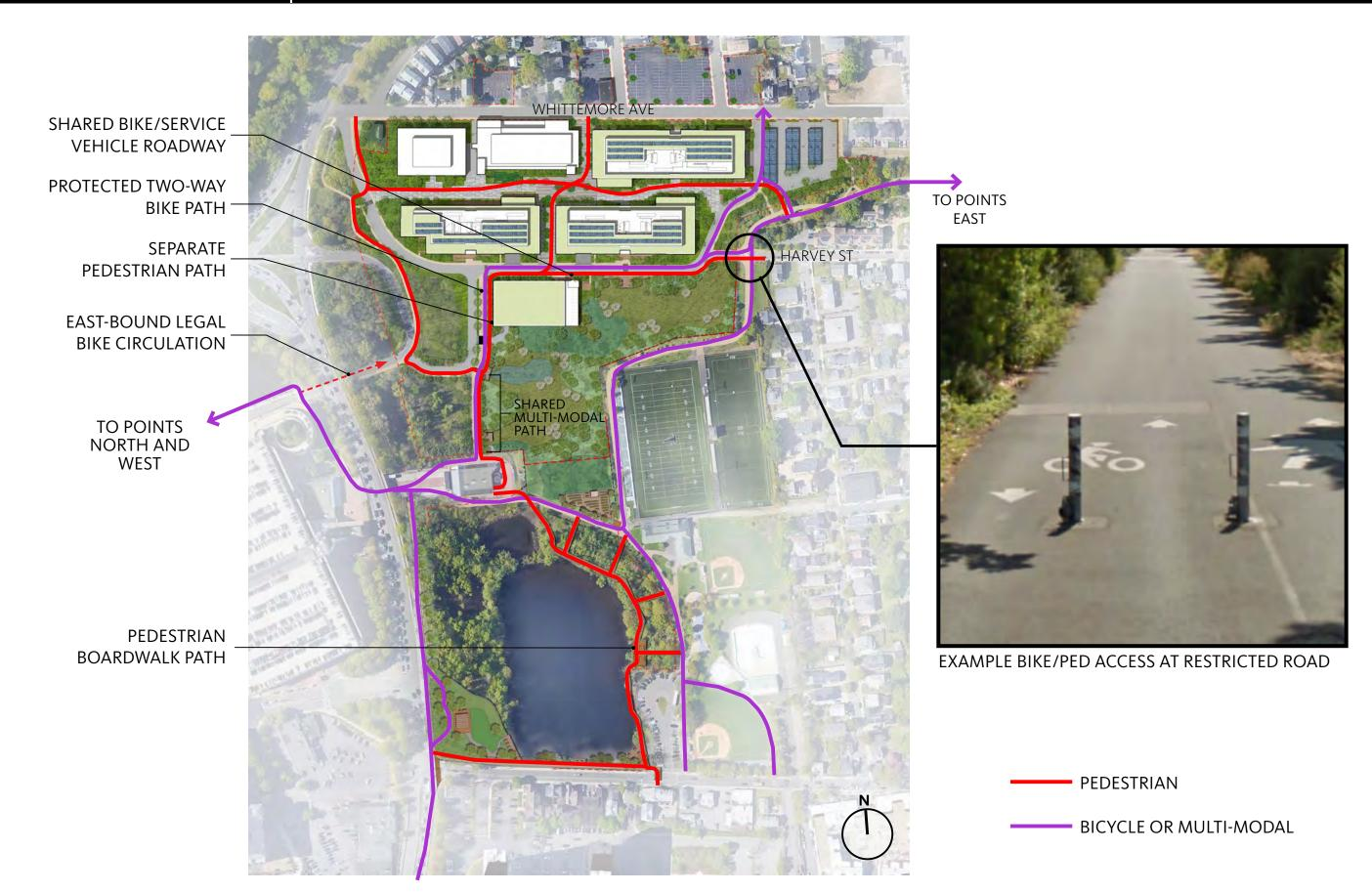
UPDATED SITE PLAN | CONNECTIONS



UPDATED SITE PLAN | CONNECTIONS & PATHS



6/9/2021



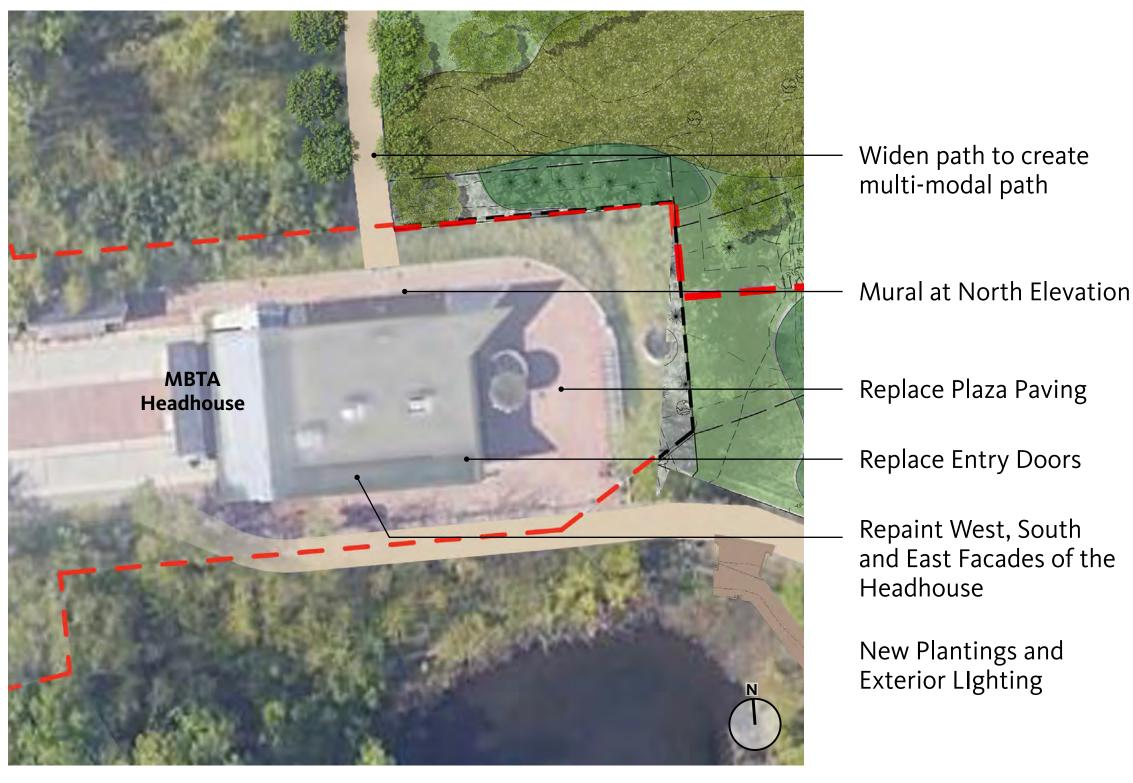
MBTA PLAZA - PLAZA & HEADHOUSE IMPROVEMENTS



Tree Planters for Shade



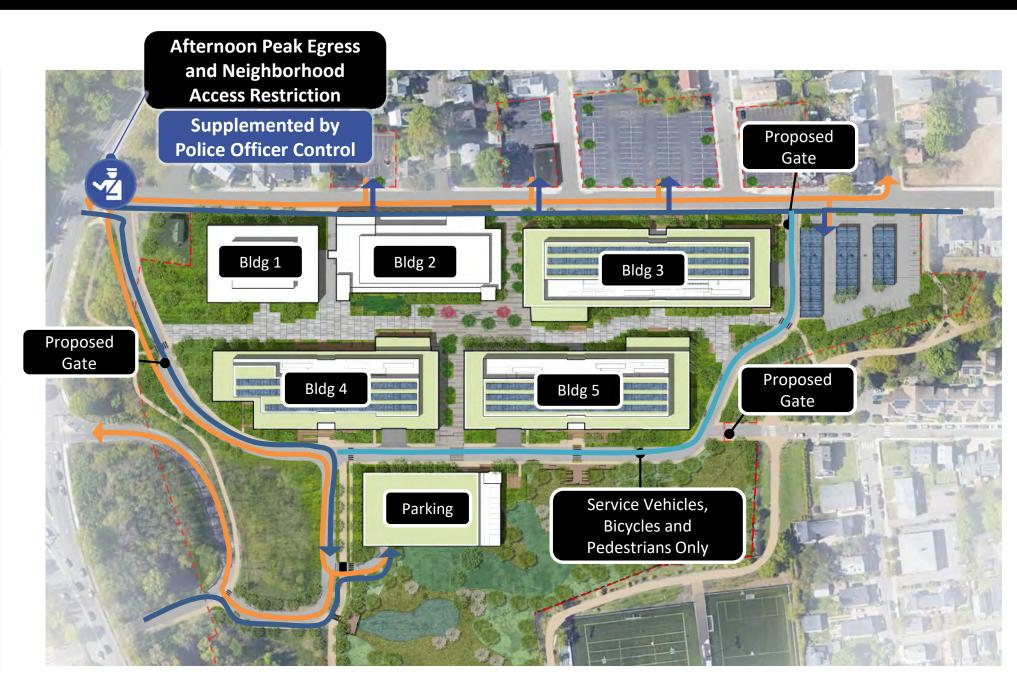
Example Mural



MBTA Plaza & Headhouse Plan

TRANSPORTATION SITE PLANNING + MITIGATION MEASURES

Community Concern	Site Planning Mitigation Measure
Garage location + neighborhood cut-through vehicle trips	Site access and garage location to take advantage of road network to the west (Proximity to Rte 2)
	Gates located to prevent convenience cut-throughs
	Maintaining police detail
Net-new vehicle trip increase	Transit oriented site location helps reduce vehicle mode share
	Transportation Demand Management measures to reduce single-occupancy vehicle trips



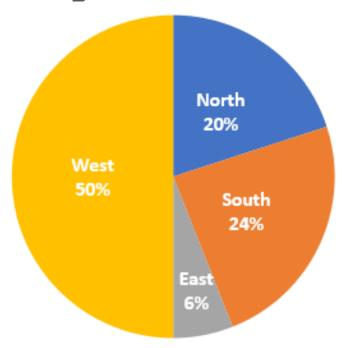
Vehicular Access

Vehicle Egress



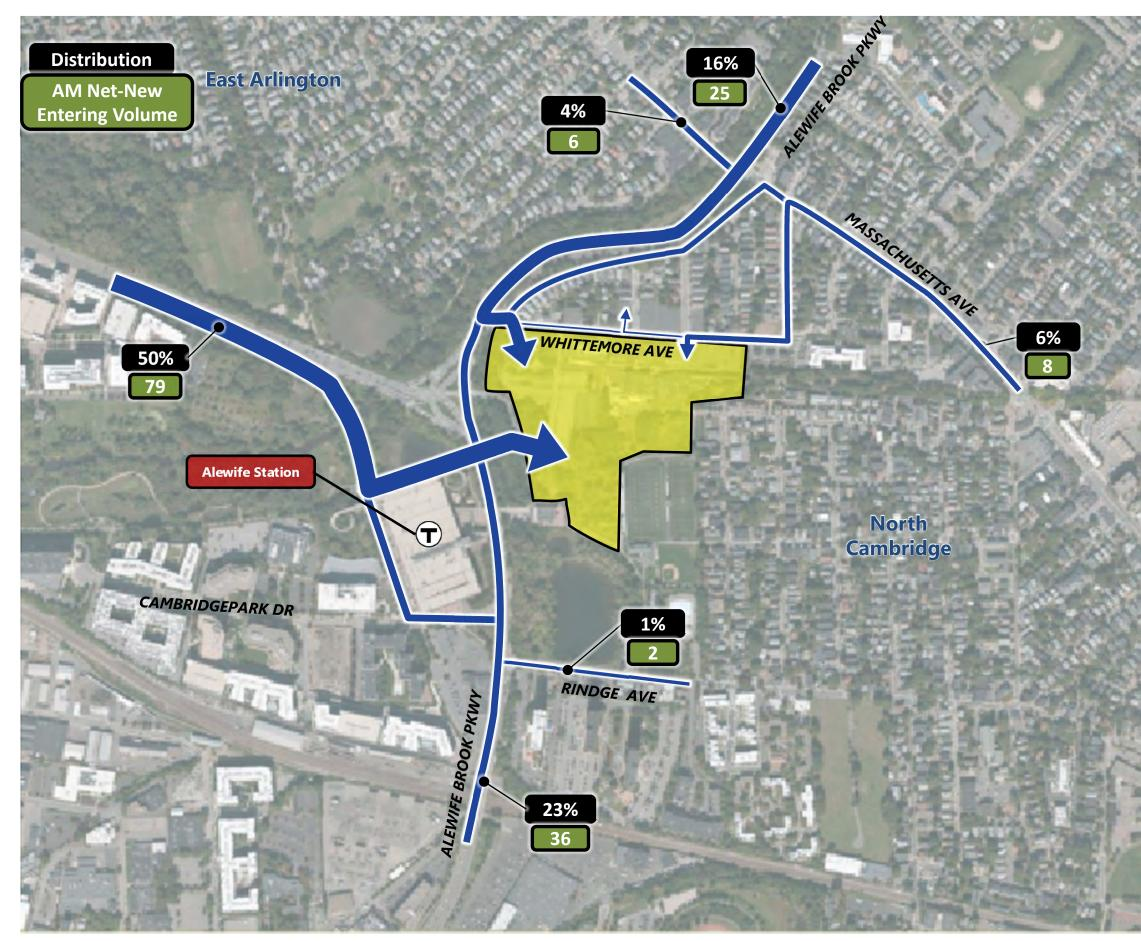


Entering Vehicle Distribution

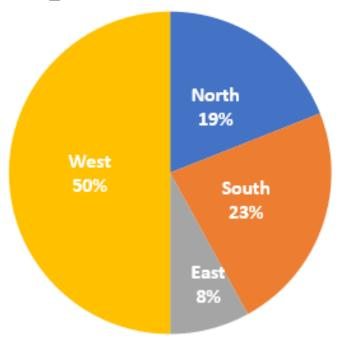


- 1. Mass Ave at Alewife Brook Pkwy
- 2. Mass Ave at Columbus Ave
- 3. Mass Ave at Magoun St
- 4. Columbus Ave at Madison Ave
- 5. Whittemore Ave at Magoun St
- 6. Whittemore Ave at Madison Ave
- 7. Whittemore Ave at East Site Driveway
- 8. Whittemore Ave at Seagrave St
- 9. Whittemore Ave at West Site Driveway
- 10. Alewife Brook Pkwy at Whittemore Ave
- 11. Route 2/Route 16 Interchange
- 12. Steel Pl at Alewife Station Access Rd
- 13. Alewife Station Access Rd at Site Driveway
- 14. Alewife Brook Pkwy at Cambridgepark Dr
- 15. Alewife Brook Pkwy at Rindge Ave



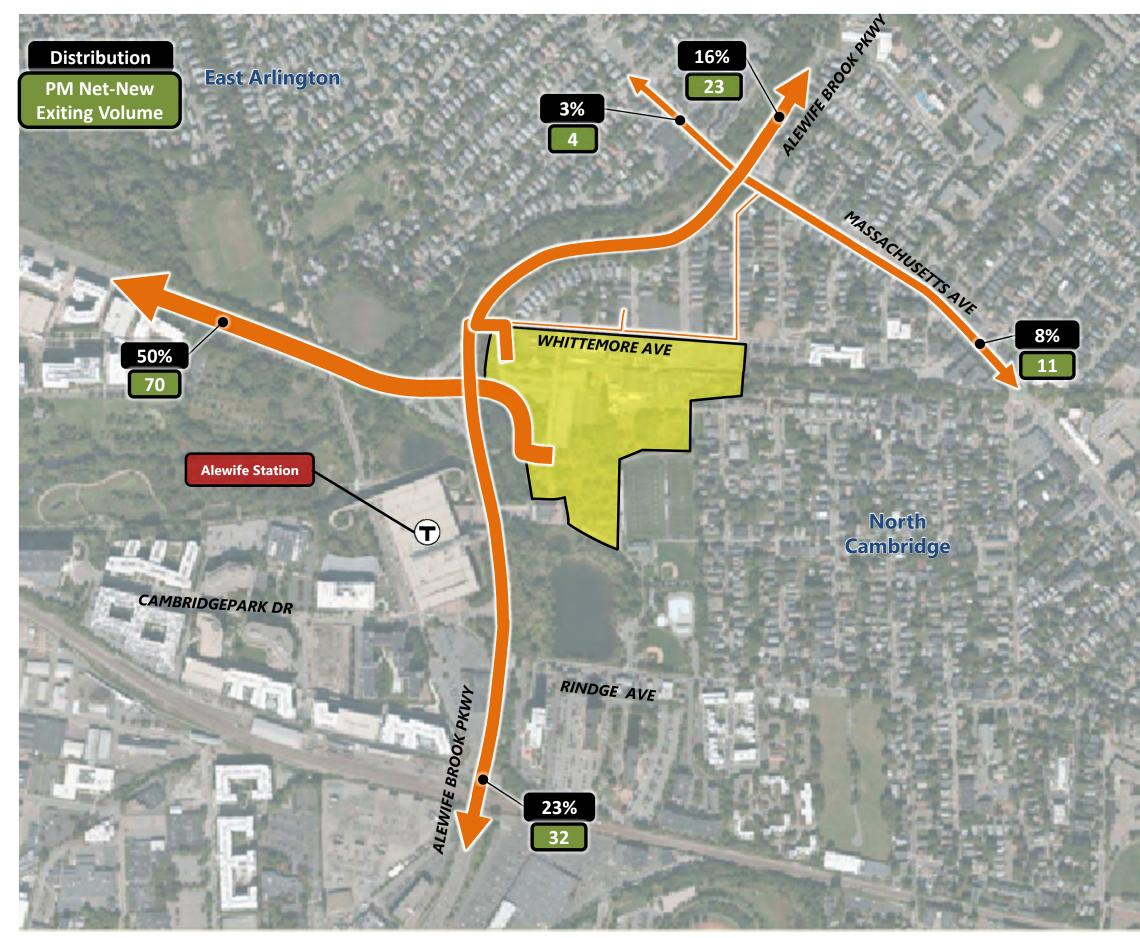


Exiting Vehicle Distribution



- 1. Mass Ave at Alewife Brook Pkwy
- 2. Mass Ave at Columbus Ave
- 3. Mass Ave at Magoun St
- 4. Columbus Ave at Madison Ave
- 5. Whittemore Ave at Magoun St
- 6. Whittemore Ave at Madison Ave
- 7. Whittemore Ave at East Site Driveway
- 8. Whittemore Ave at Seagrave St
- 9. Whittemore Ave at West Site Driveway
- 10. Alewife Brook Pkwy at Whittemore Ave
- 11. Route 2/Route 16 Interchange
- 12. Steel Pl at Alewife Station Access Rd
- 13. Alewife Station Access Rd at Site Driveway
- 14. Alewife Brook Pkwy at Cambridgepark Dr
- 15. Alewife Brook Pkwy at Rindge Ave





SITE PLAN - 2 ACRE NATURAL HABITAT



The two (2) acre natural habitat will:

- Provide meaningful habitat
- Engage the open space with both the community and the campus plan through overlooks and vistas through the site

SITE PLAN - 2 ACRE NATURAL HABITAT ENLARGED PLAN



The two (2) acre natural habitat will contain the following:

- Woodland Preserves (Existing)
- Proposed Woodland (New)
- Native Wildflower
 Meadow with Pollinator &
 Butterfly Species (New)
- Bioswale
- Overlooks and seating capacity of 60


COMMUNAL GARDEN



Community Garden:

- Working closely with Green Cambridge
- Located on a raised platform
- ADA accessible ramp
- Small shed for gardening supplies
- Raised garden beds
- Green Cambridge distributes extra food produced to food pantries

COMMUNAL GARDEN



JERRY'S POND - PEDESTRIAN PATH



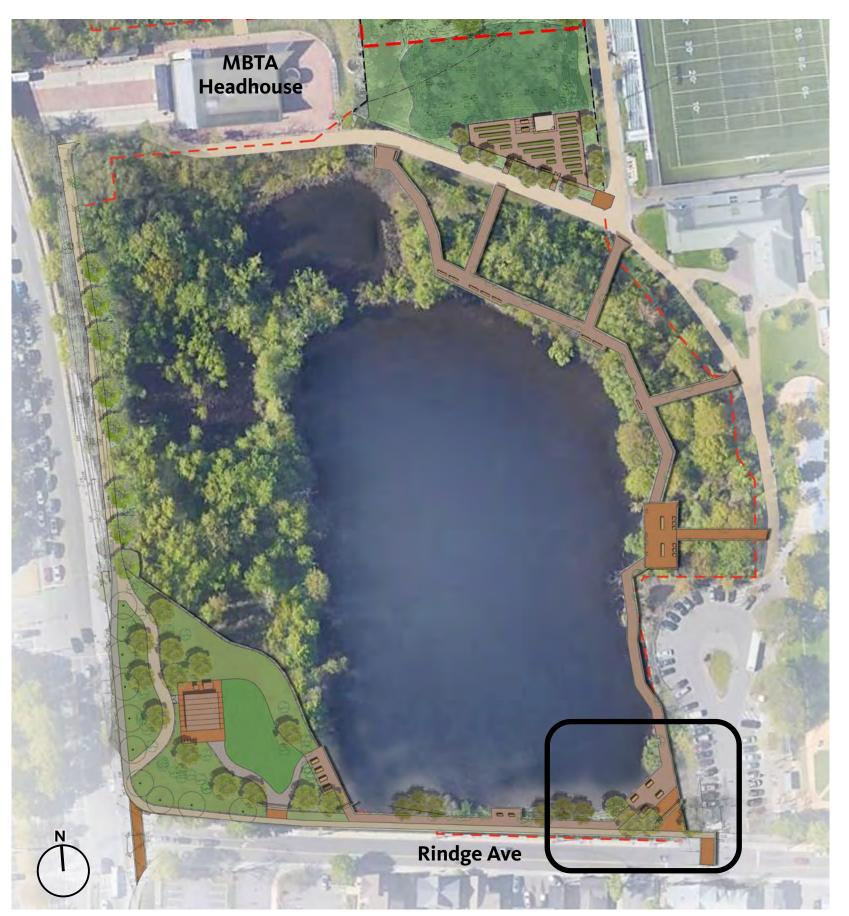
Jerry's Pond Public Access Plan will provide:

- Overall Seating Capacity of 114
- Pedestrian Only Boardwalk
 Connection from Rindge Avenue
 north to the MBTA Headhouse
- Expanded Paths along Rindge Avenue
- Improved Signalized Crosswalks Across Rindge Avenue
- Improved Path Along Rte 16

JERRY'S POND - BOARDWALK TOWARD MBTA HEADHOUSE



JERRY'S POND - GATEWAY & OVERLOOK



Rindge Avenue Crosswalk, Gateway Entrance and Overlook


- Signalized Corssing at Rindge Avenue
- Gateway Entrance
- Pond Overlook
- Picnic Area for 24
- Boardwalk access North and West

JERRY'S POND - CROSSWALK & GATEWAY



Crosswalk & Jerry's Pond Park Entrance

JERRY'S POND - GATEWAY



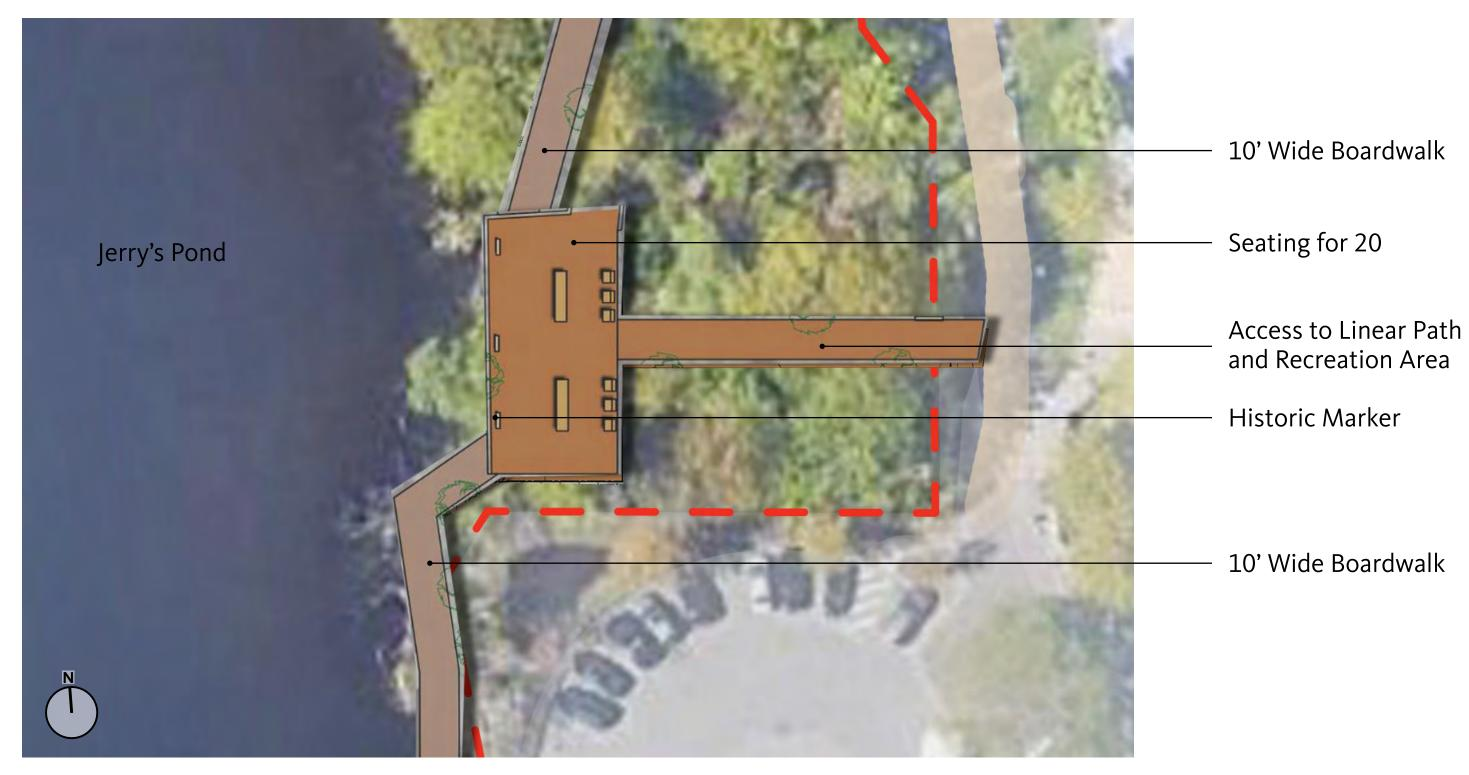
JERRY'S POND - OVERLOOK AT HISTORIC BATH HOUSE



Overlook at the Historic Bath House

- Seating for 20
- Interpretive Signage Program

JERRY'S POND - OVERLOOK AT HISTORIC BATH HOUSE

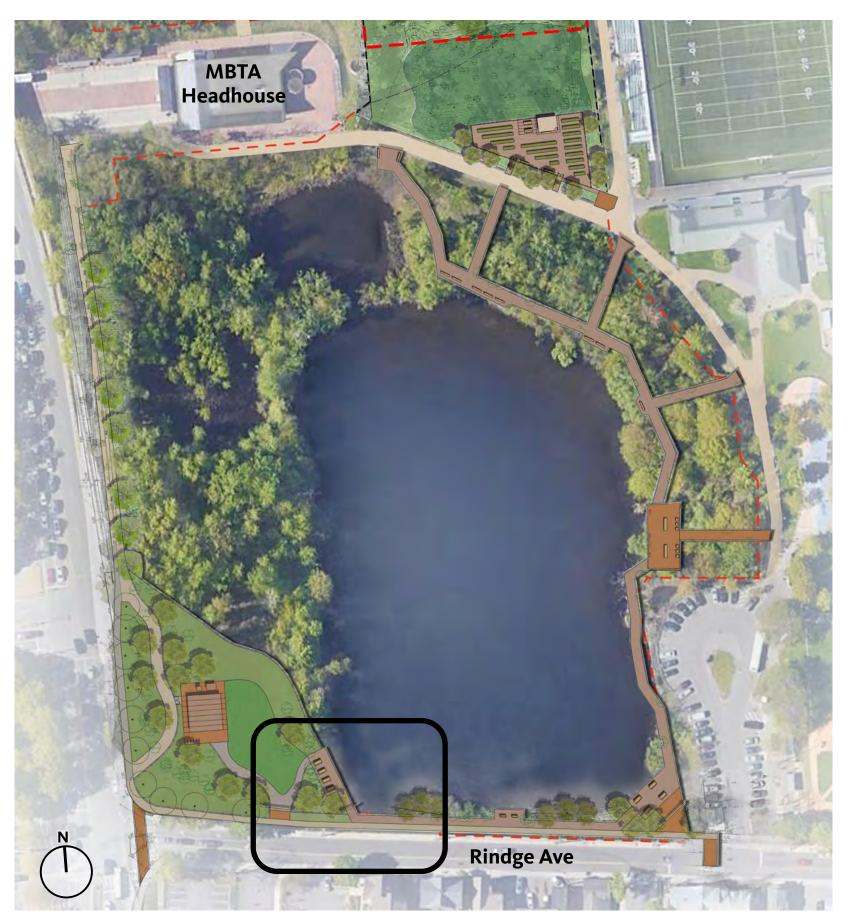


Overlook at Location of Historic Bath House

JERRY'S POND - OVERLOOK AT HISTORIC BATH HOUSE



JERRY'S POND - OVERLOOK AT RINDGE AVENUE PICNIC AREA



Overlook at the Rindge Avenue Picnic Area

• Picnic Area for 24

JERRY'S POND - OVERLOOK AT RINDGE AVENUE PICNIC AREA



Overlook at Rindge Avenue Picnic Area

JERRY'S POND - OVERLOOK AT RINDGE AVENUE PICNIC AREA



JERRY'S POND - ECOCENTER PAVILION



EcoCenter at SW corner of Jerry's Pond

- Outdoor classrooms
- Microscopes and supplies in storage building
- Minimizes impacts to the sensitive Heron rookery area

JERRY'S POND - ECOCENTER PAVILION

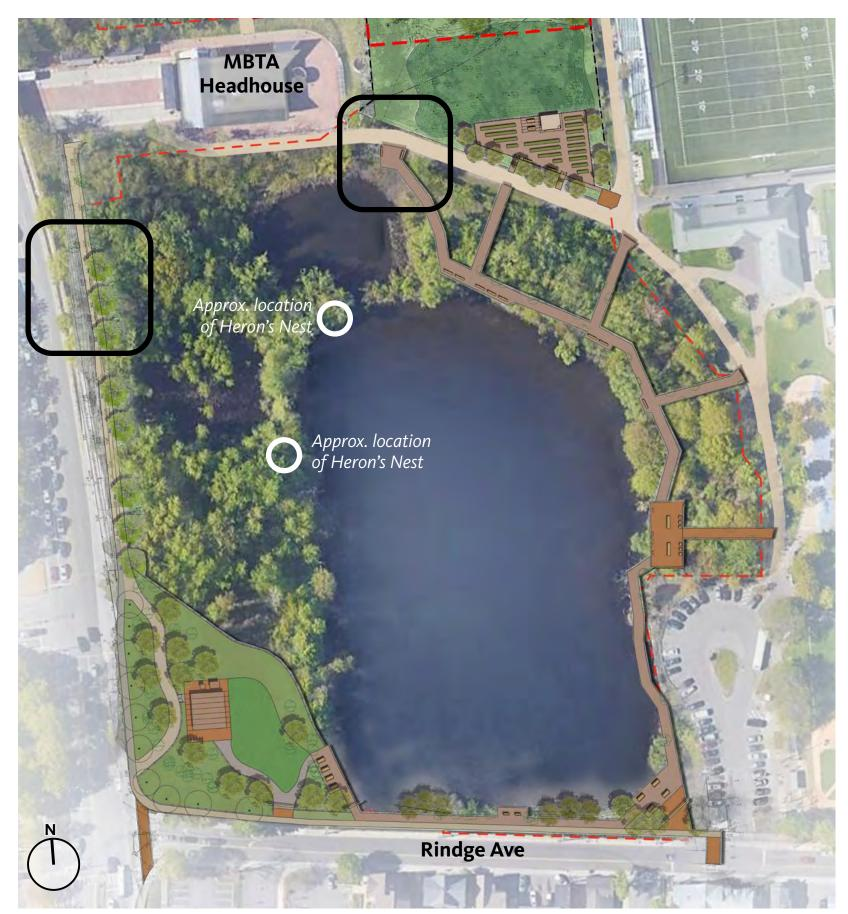


Overlook at Rindge Avenue Picnic Area

JERRY'S POND - ECOCENTER PAVILION



JERRY'S POND - BOARDWALK TO MBTA HEADHOUSE






Seating Area & Boardwalk to MBTA Headhouse Seating for 8



Enlarged Plan at Improved Rte 16 Path

Gensler 6/9/2021

JERRY'S POND - RINDGE AVENUE SIDEWALK & BOARDWALK



Public comment

Public Comment Instructions

- Use the "Raise Hand" button to signal you have a question/comment.
 A staff member will then enable you to unmute yourself.
 - *9 to Raise Hand by phone
 - *6 to Mute/Unmute by phone
- You will have 3 minutes to speak.
- Questions can also be submitted using the Q&A button.

Bottom Panel of Zoom Screen



Walden Square II



Walden Square Phase II

21 Walden Square Road June 9, 2021



Overview

- Introduction to Project Team
- Project Overview
- Site Circulation
- Bike Parking
- Northern Pathway Basis of Design




Project Team

- WinnCompanies
 - Matthew Robayna, Project Director
- VHB Engineers/ Designers
 - Erik Bednarek, Landscape Architect
 - Phil Goff, Senior Active Transportation Planner
 - Jocelyn Gambone, Civil Engineer





Walden Square – Project Goals



- Provide new affordable housing in Cambridge to meet extensive need in the City, including for families
- Make improvements to the existing Walden Square site which benefit existing Walden Square residents
- Improve circulation through the site for all modes of transportation, including community members accessing the site via the Yerxa underpass
- Improve site's green spaces and enhance placemaking throughout the site
- Designing to high sustainability standards





Illustrative Site Plan









View from Raymond St







Proposed View from Richdale Ave







View After Yerxa Underpass







Proposed View from Bolton St

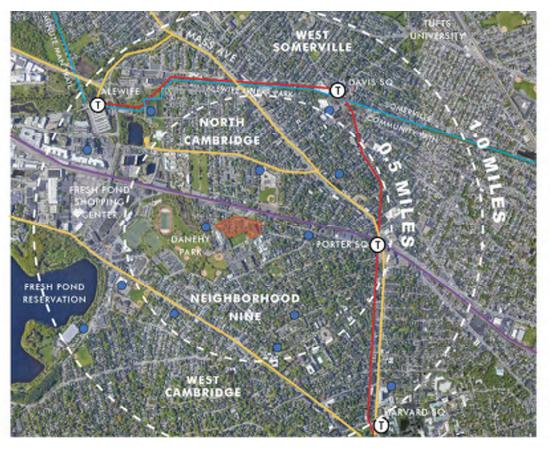






Site Context - Transportation











Illustrative Site Plan

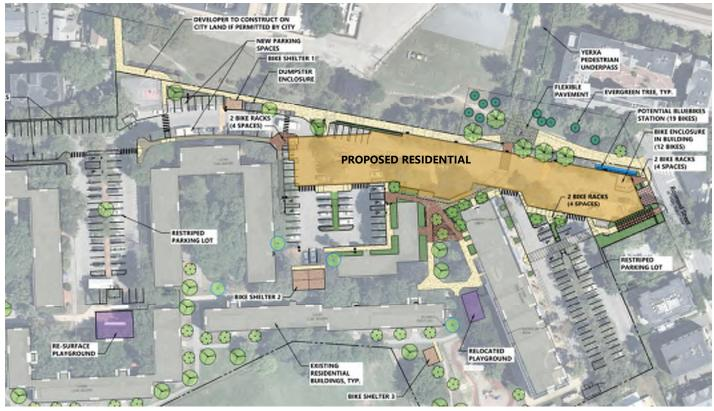








Enlarged Site Plan







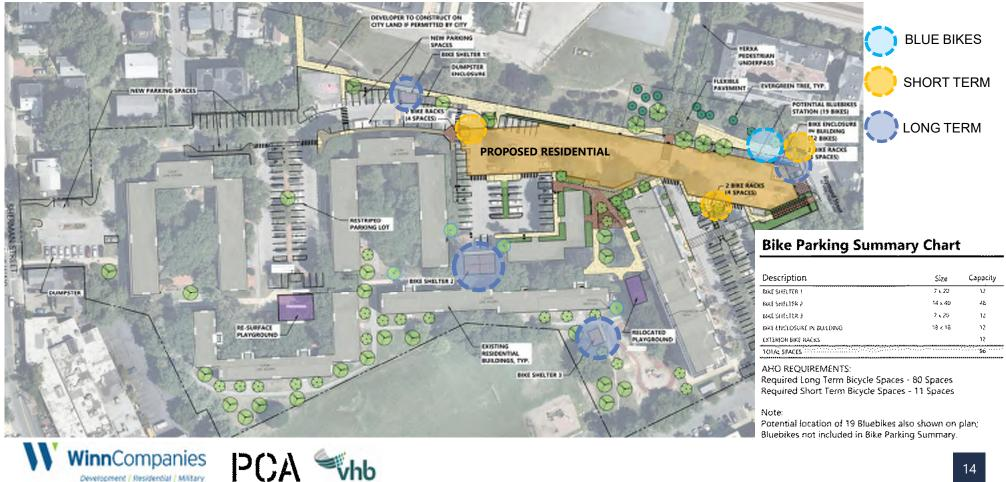




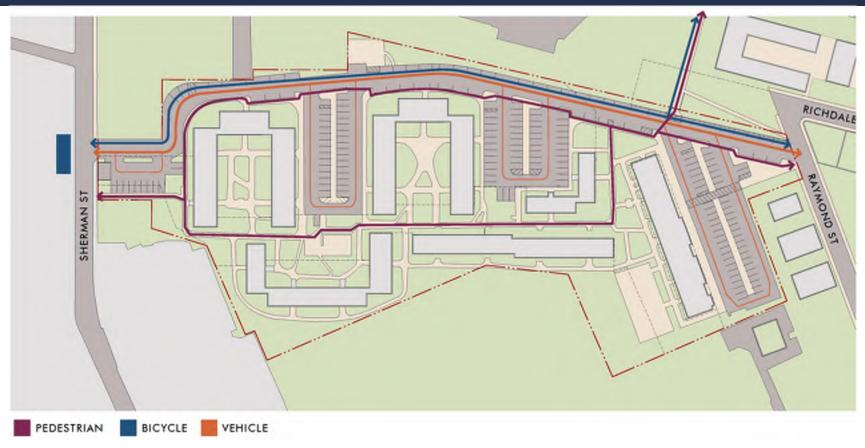


Bike Parking

Development | Residential | Military



Existing Site Circulation

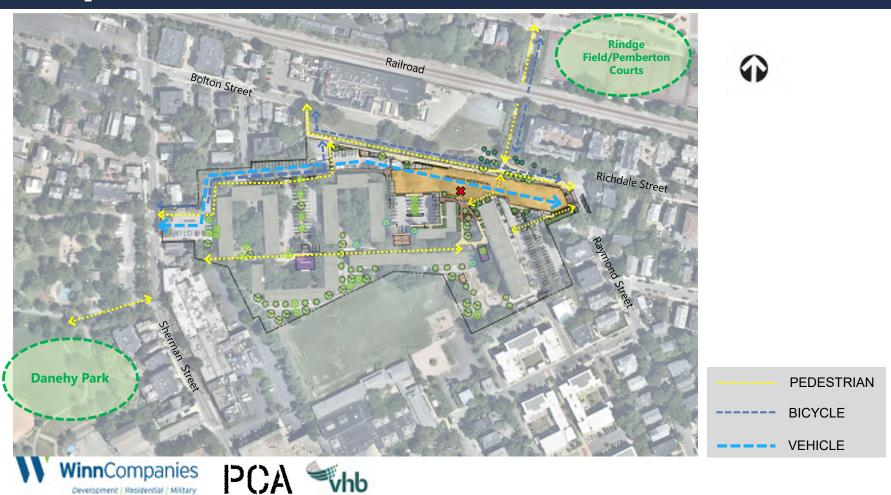






Proposed Circulation

Development | Residential | Military



Northern Path



- City property
- 14'/10' paths
- Raymond & Bolton Street connections
- Enhance landscape/buffer
- Relocated light poles
- Enhanced gateway entrances








Northern Path








Existing View Before Yerxa Underpass








Proposed View Before Yerxa Underpass








Existing View After Yerxa Underpass







Proposed View After Yerxa Underpass







Public comment

Public Comment Instructions

- Use the "Raise Hand" button to signal you have a question/comment.
 A staff member will then enable you to unmute yourself.
 - *9 to Raise Hand by phone
 - *6 to Mute/Unmute by phone
- You will have 3 minutes to speak.
- Questions can also be submitted using the Q&A button.

Bottom Panel of Zoom Screen



Other Announcements

MBTA Service Restorations

- MBTA restored ferry services on May 22
 - Charlestown Rowes Wharf Weekdays + weekends
 - Hingham-Hull-Boston Weekdays + weekends
 - Hingham-Boston (Direct) Weekdays-only
- MBTA to restore all weekend commuter rail service on Saturday July 3
 - Fitchburg Line currently does not have weekend service Expected to begin service in July
 - Schedules not yet published

MBTA Service Restoration - Buses

- MBTA planning to restore some bus service on June 20
 - Restore
 - Route 68 all day service to be restored
 - Route 72 no restoration
 - Routes to remain combined
 - Route 62/76 Alewife to Bedford
 - Route 78/84 Harvard to Arlmont
 - Route 79 Alewife to Arlington Heights

MBTA Service Restoration - Buses

- MBTA planning to restore some bus service on June 20
 - Increase peak frequencies Added trips on the following routes
 - Route 47 Weekday trips, including peak
 - Route 62/76 Weekday trips, including peak
 - Route 70 Saturday and Sunday trips
 - Route 91 Weekday midday trips, Saturday and Sunday trips
 - Increased frequencies and route diversions
 - Route 71/73 Weekday, Saturday, and Sunday trips; temporary terminal on Mount Auburn
 - Route 77 Weekday, Saturday, and Sunday; temporary terminal on Brattle
 - Route 78 Weekday, Saturday, and Sunday; temporary terminal on Brattle
 - Other routes have minor changes to trips

MBTA Service Restorations

- Public meeting to review schedule changes on June 20
 - Thursday, June 10, 2021 6:00 PM
 - Register at website linked below
- Additional information: <u>https://www.mbta.com/customer-support/summer-2021-service-changes</u>
- MBTA to schedule meeting in July/August to review expected schedule changes for September

Upcoming Meetings

- MXD Substation proposed bike valet
 - Interest in holding an additional meeting in June?
- Pedestrian Committee walk of Alewife Park project area
 - Thursday, June 24, 6:00 PM 8:00 PM
 - Meet at wavy benches by Steel Place entrance to Alewife T Station and pickup/dropoff
- Bicycle Committee July meeting (July 14)
 - Ride?

Thank You