River Street Infrastructure and Streetscape Design

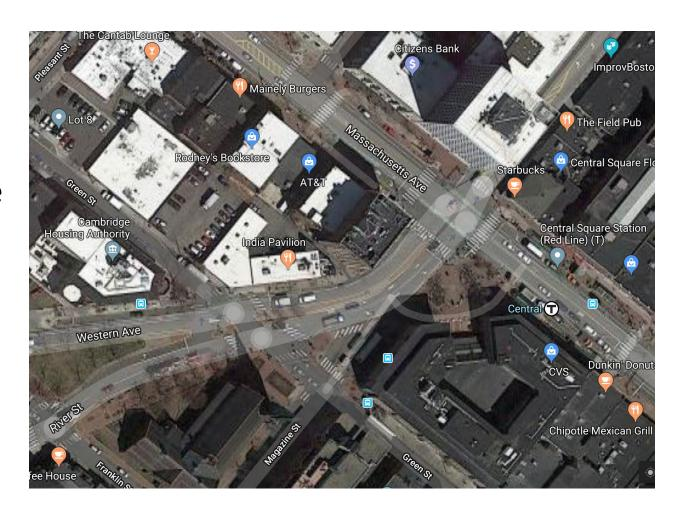
Update to Transit Advisory Committee
November 7, 2018

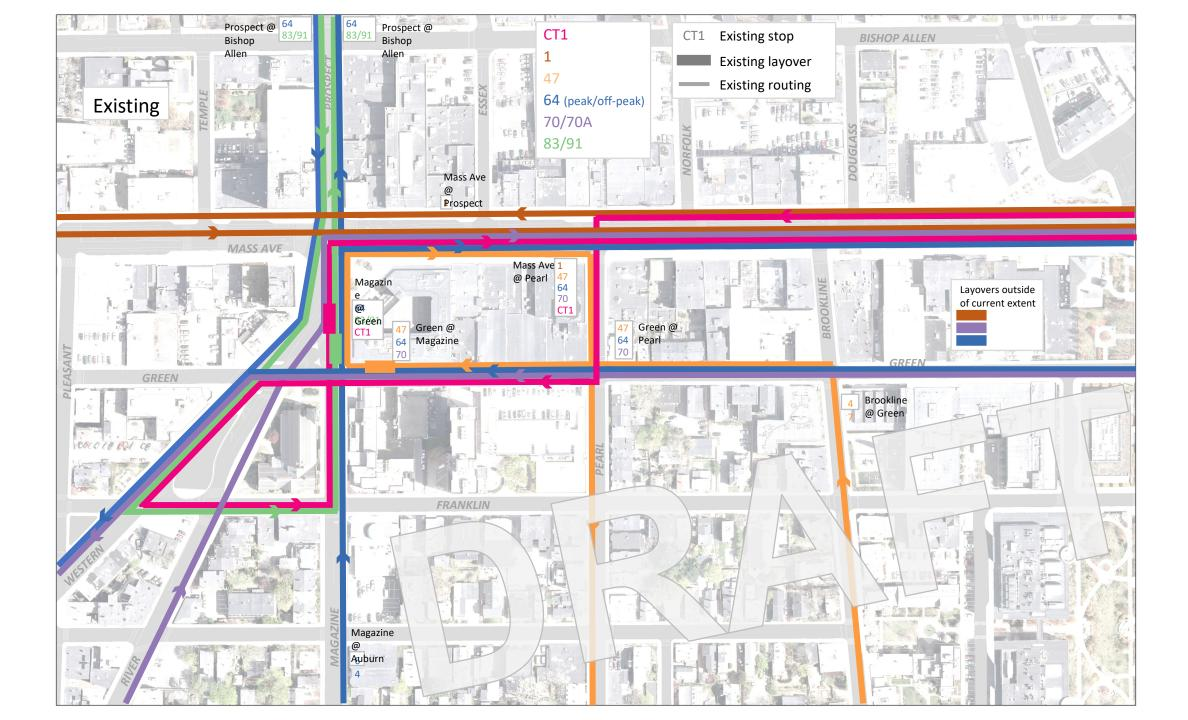
Objective of River Street Project

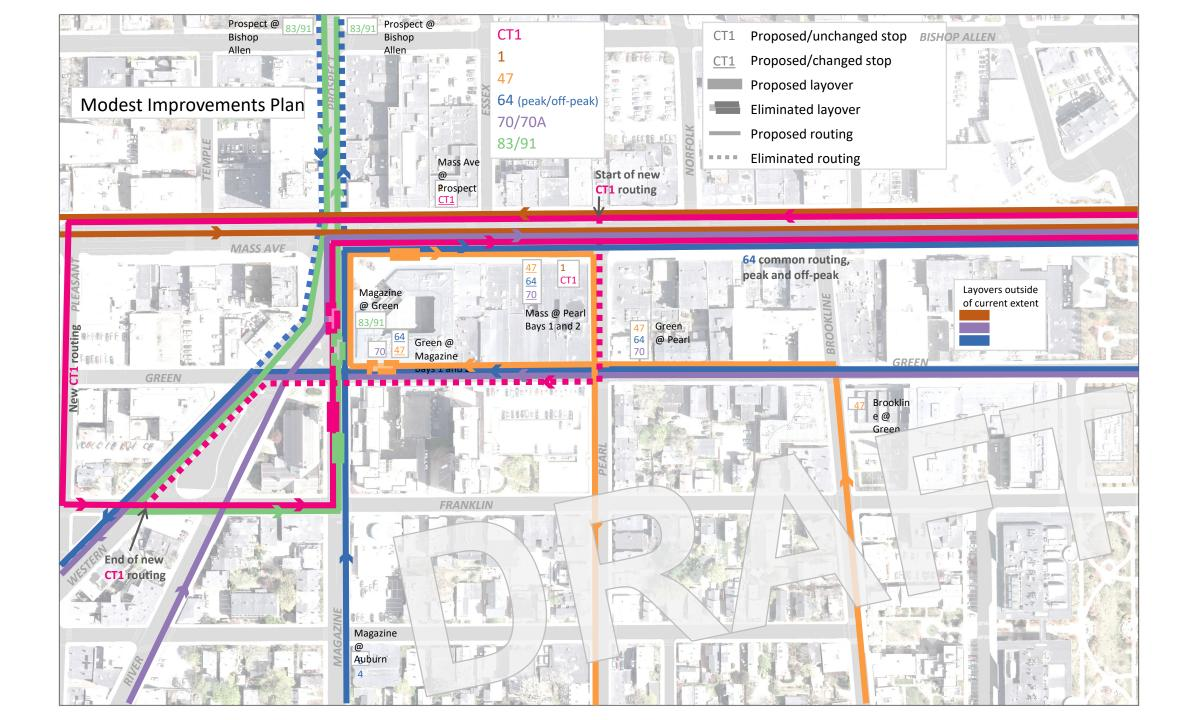
- Provide, to the extent necessary, new sanitary sewer, stormwater and water infrastructure to ensure adequate utility levels of service.
- Provide new surface infrastructure that meets the needs of all the various users and does so in a way that engages the local community, contributes to overall enhancement of the neighborhood, and meets the City's goals related to infrastructure, transportation, and urban design.
 - Meet multi-modal transportation goals (Complete Streets, Vision Zero, Climate Action Plan, Vehicle Trip Reduction Ordinance)
 - Redesign Carl Barron Plaza

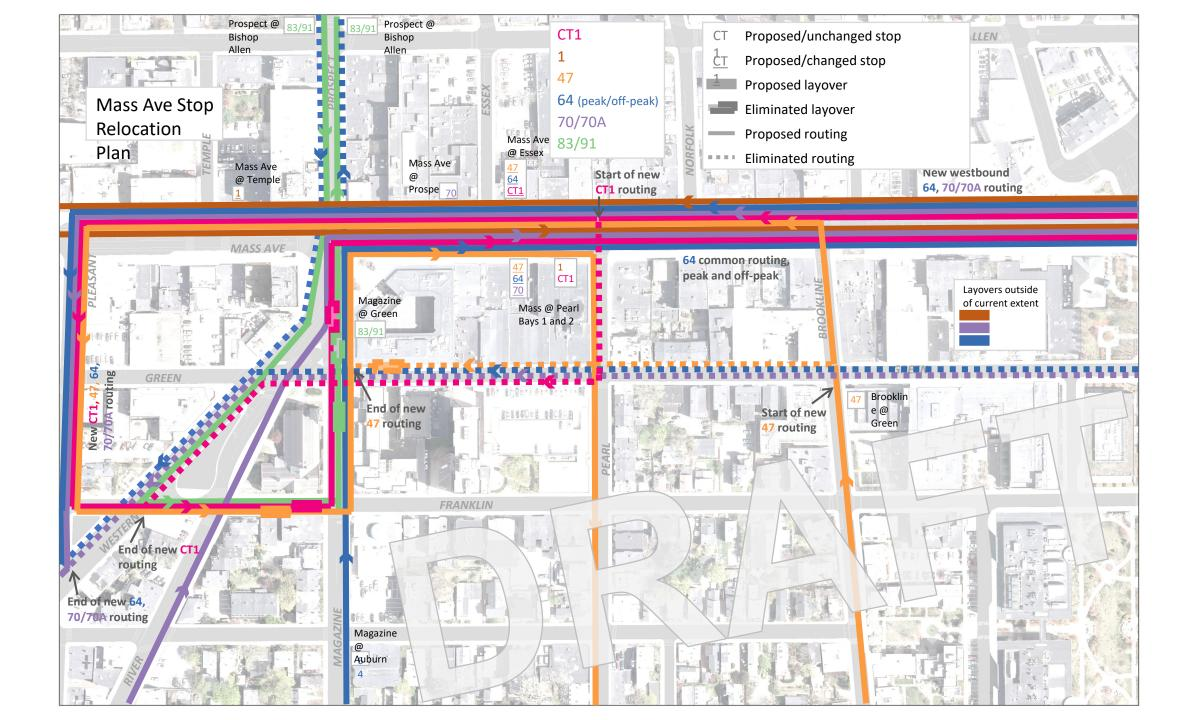
Transit Elements

- Design includes the bus bays at River/Green/Magazine
- Early stage Vissim microsimulation modeling and Carl Barron Plaza design charrette to consider the future of Central Square in the River St design process
- C2Bus Access and Circulation Study reviewed and recommended consideration of multiple alternative transit routing options









Transit Elements

 More recent bus service analysis indicates area of worst delay and unreliability



Transit Elements

 More recent bus service analysis indicates area of worst delay and unreliability



Public Process

- Stakeholder working group
 - Solicitation in October 2018
 - Likely ~ 15 members, including TAC representative
 - Will meet approximately monthly throughout 2019 to provide input into development of conceptual design
- Communications/outreach
 - Website, emails, wikimap, survey, public meetings, flyers, booklets, community walks, events in Carl Barron plaza, etc.
- Separate Central Square visioning process with charrette and microsimulation modeling
- Conceptual design work throughout 2019, construction expected to begin in 2020.