



City of Cambridge Community Development Department

## **Bus service updates**

November 6, 2019









## **Topics**

- Updates on Better Bus Project Implementations
- New bus stop location Cambridge @ Columbia
- Comment letter re: GLX Lechmere bus bridge

## Updates on MBTA BBP Implementation

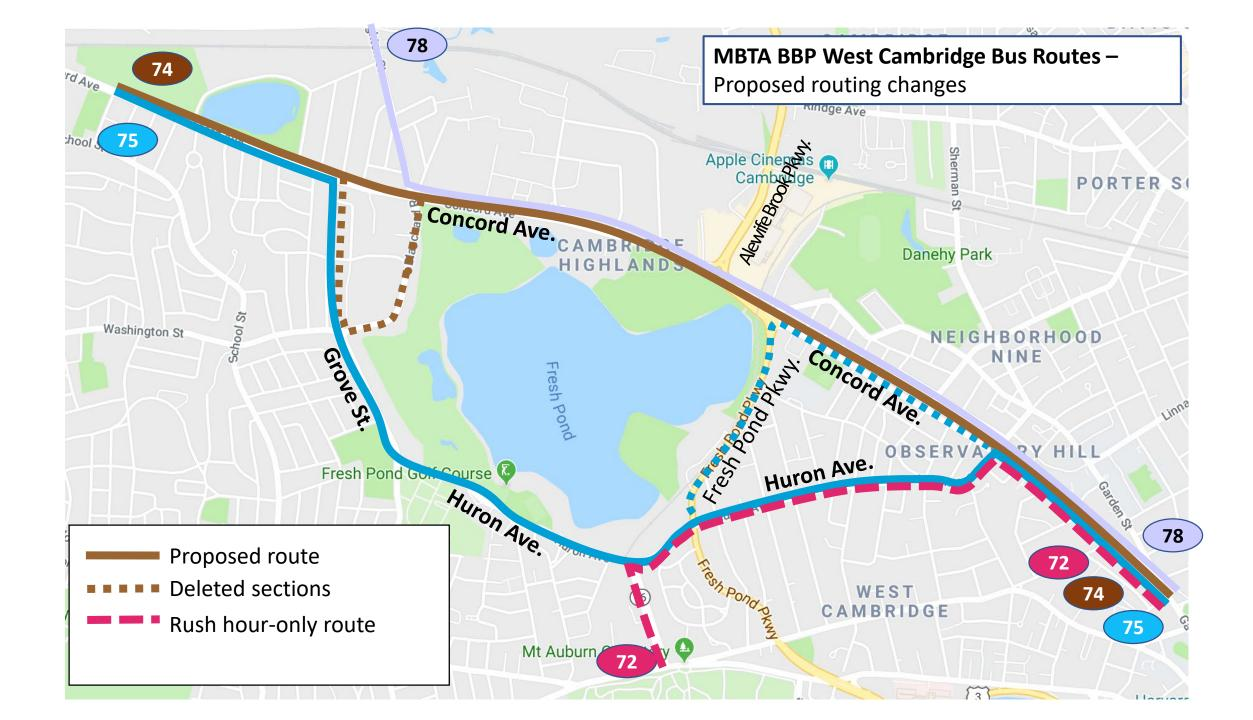
MBTA route changes and implementation timelines

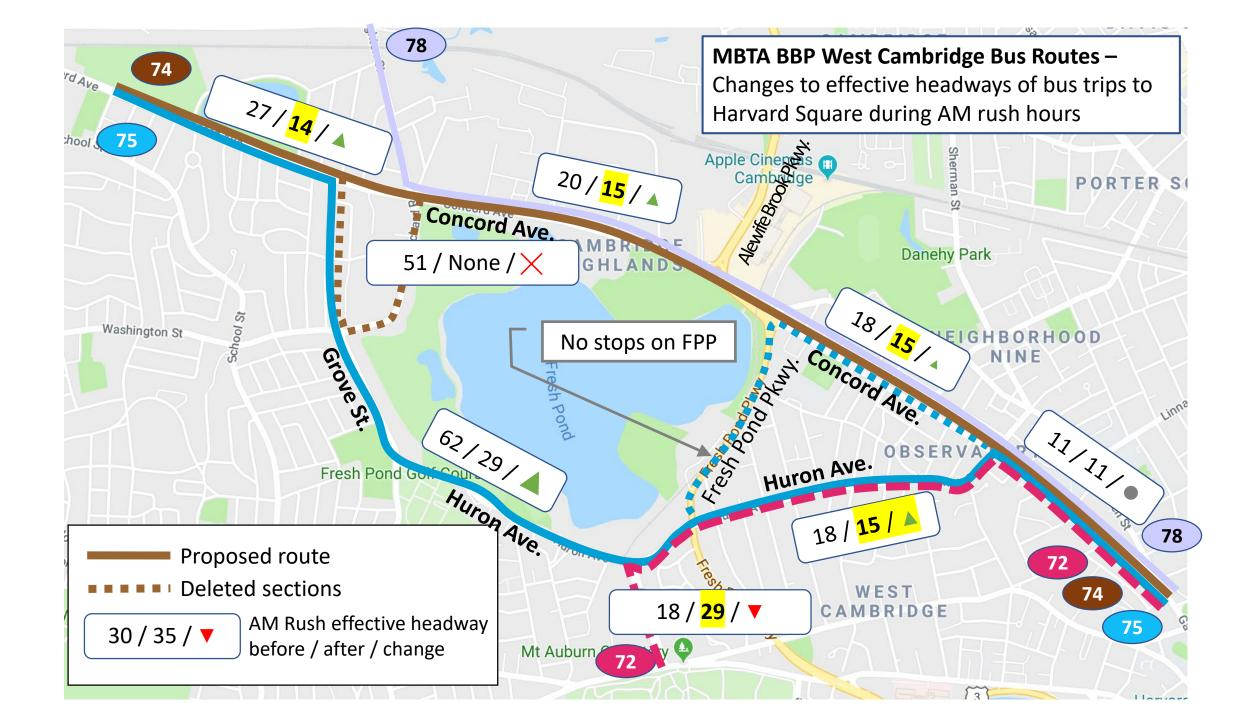
## MBTA Better Bus Project team is implementing 36 route changes until March 2020

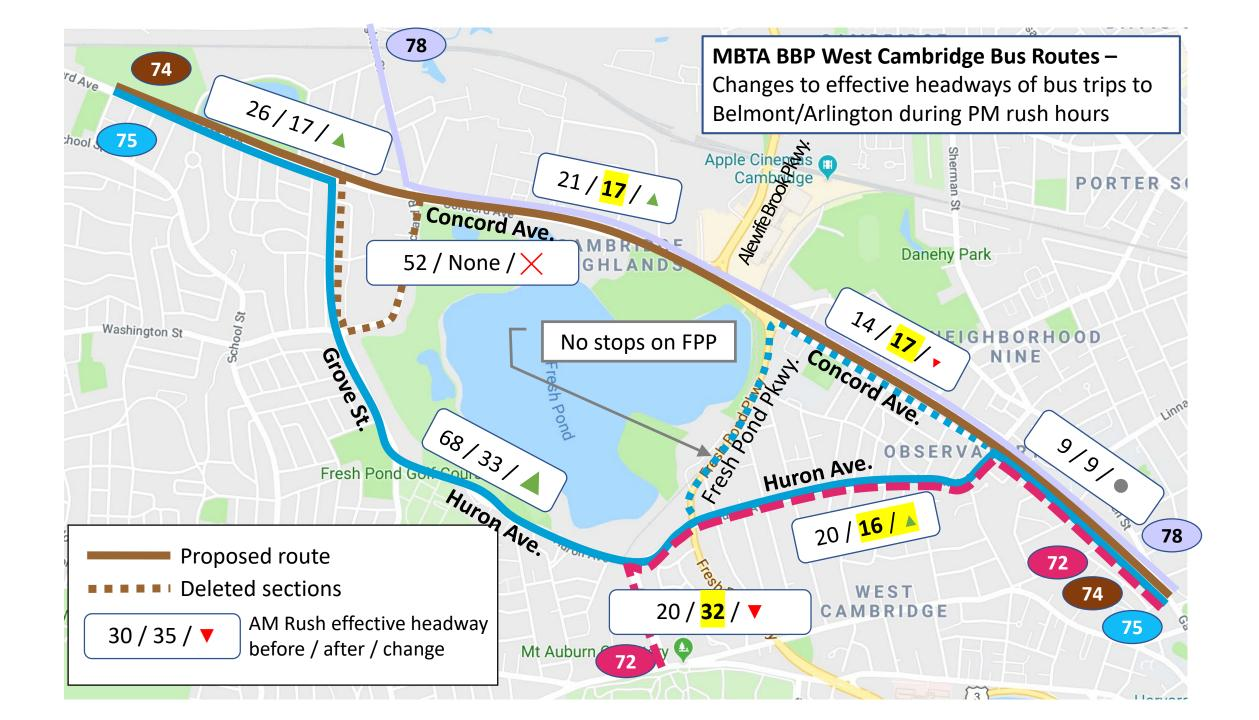
- Implemented 29 changes including the combining of Routes 1 and CT1 in September
- In late December 2019, 17 more changes:
  - Route changes in West Cambridge/Fresh Pond
  - Extension of Route 64
  - Reorganization of Routes 70/70A into Routes 61 and 70
- Route 1 on Dunster St in mid-March 2020
- Evaluation report in September 2020

## West Cambridge/Fresh Pond route changes

- Original proposal
  - Route 72 rush-hours only
  - Straighten routing for Routes 74/75
- City staff have worked with MBTA to refine the proposal and scheduling
  - Route 72 rush-hours only, peak-direction only
  - Coordinate schedules for all routes with nearly clockface schedules





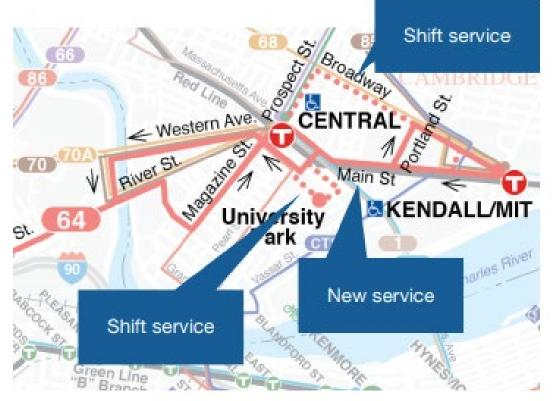


## West Cambridge/Fresh Pond route changes

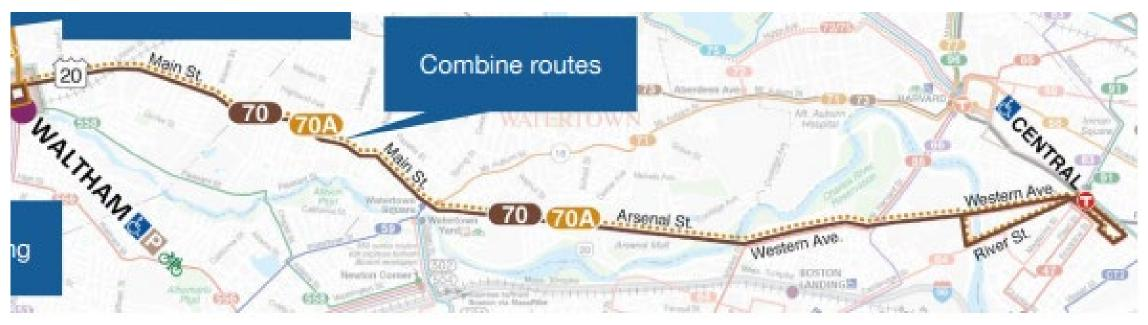
- MBTA's initial analysis shows that in the AM rush hour headways are:
  - Better for 69% of riders
  - About the same for 27% of riders
  - Worse for 5% of riders
- For the PM rush hour, headways are:
  - Better for 53% of riders
  - About the same for 33% of riders
  - Worse for 14% of riders

## **Changes to Route 64 in late December**

- Extend route to Kendall/MIT
  - Currently peak-hours only
  - All day on weekdays
  - Weekends: University Park
- MBTA is planning to use current routing on Prospect St and Broadway



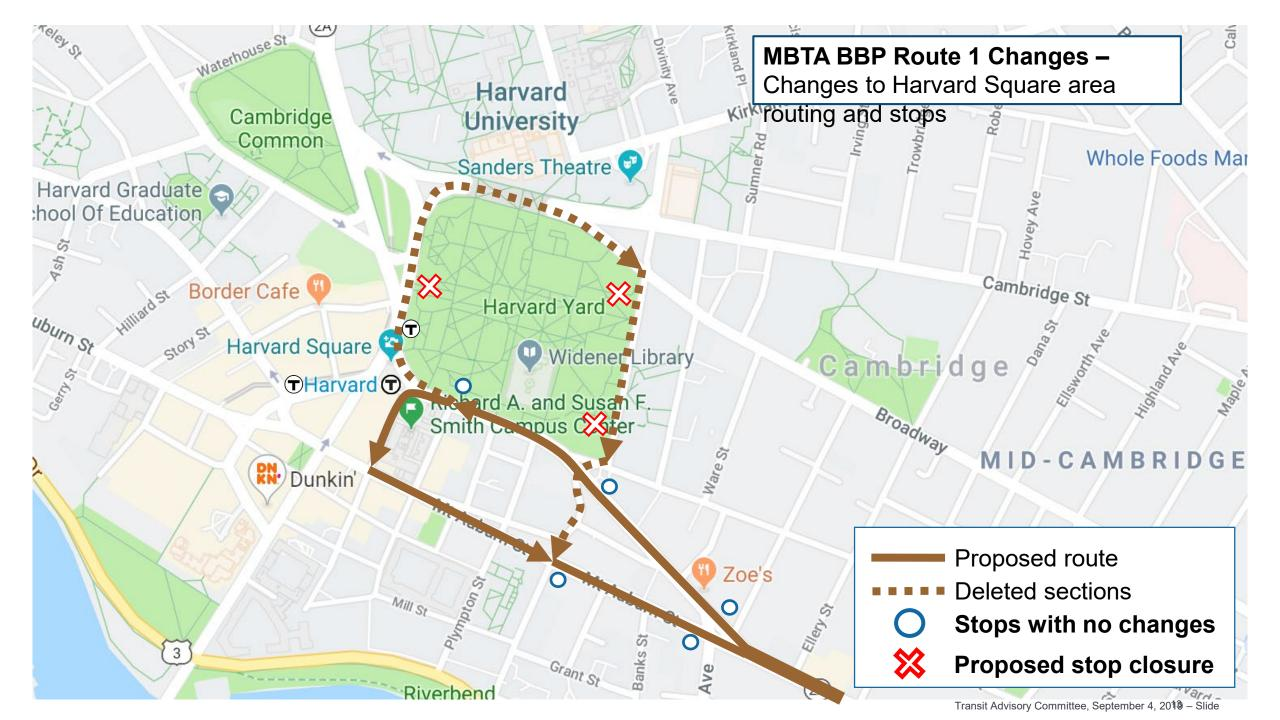
### **Changes to Route 70/70A in late December**



- Combine Route 70/70A between Central Sq. and Waltham Center
- Current frequency xx mins in peak; future, xx mins in peak

# Route 1 on Dunster St has additional work required

- MBTA has completed a set of travel-time runs to use Dunster Street but analysis is not yet complete
- City is evaluating:
  - Curb-use changes on Dunster St (location of loading zones and parking spaces
  - Additional changes through the Inner Mount Auburn project

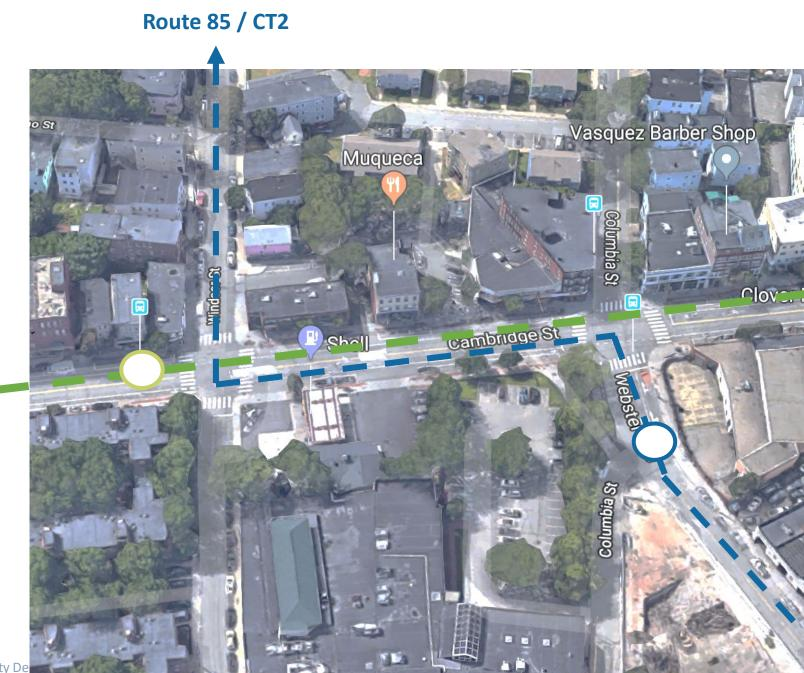


## Proposed bus stop changes at Cambridge @ Columbia

Relocating bus stops for Routes 69, 85, and CT2

## **Consolidate two bus stops at Columbia St**

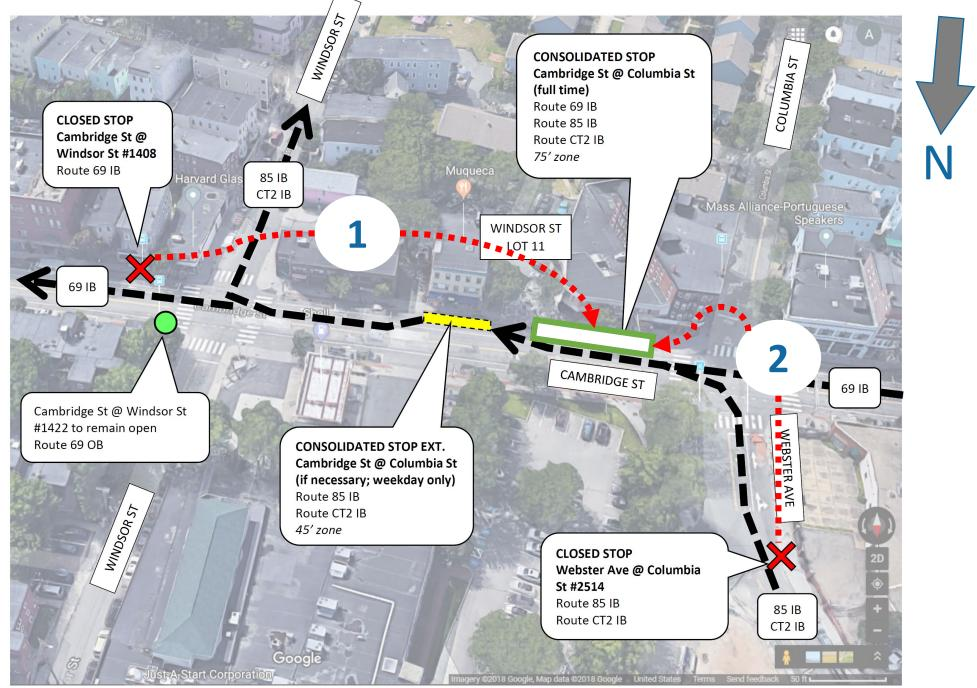
- 1. Cambridge St @ Windsor St | Route 69 Lechmere to Harvard via Cambridge St
  - Narrow sidewalk with no space for bench/shelter
- 2. Webster Ave @ Cambridge St
  - 1. Route 85 Spring Hill to Kendall via Webster
  - 2. Route CT2 Sullivan to Kendall via Webster, Kendall to Ruggles via LMA
  - Awkward place for bus stop before bus needs to turn left
  - Narrow sidewalk with no space for bench/shelter



Route 69

#### **Consolidate two bus stops at Columbia**

- 1. Move bus stop for routes 85 and CT2 from nearside Webster Avenue southbound to far side Cambridge St at Columbia St eastbound (*move diagonally across the intersection*)
- 2. Move bus stop for route 69 toward Lechmere from far side Cambridge St at Windsor St to far side Cambridge St at Columbia St eastbound (*move 1 block "back"*)
- **3.** Maintain bus stops for other directions for 69, 85, CT2



City of Cambridge - Community Development Department

#### **Consolidate two bus stops at Columbia**

- 1. Move bus stop for routes 85 and CT2 from nearside Webster Avenue southbound to far side Cambridge St at Columbia St eastbound (*move diagonally across the intersection*)
- 2. Move bus stop for route 69 toward Lechmere from far side Cambridge St at Windsor St to far side Cambridge St at Columbia St eastbound (*move 1 block "back"*)
- **3.** Maintain bus stops for other directions for 69, 85, CT2

## **Consolidate two bus stops at Columbia**

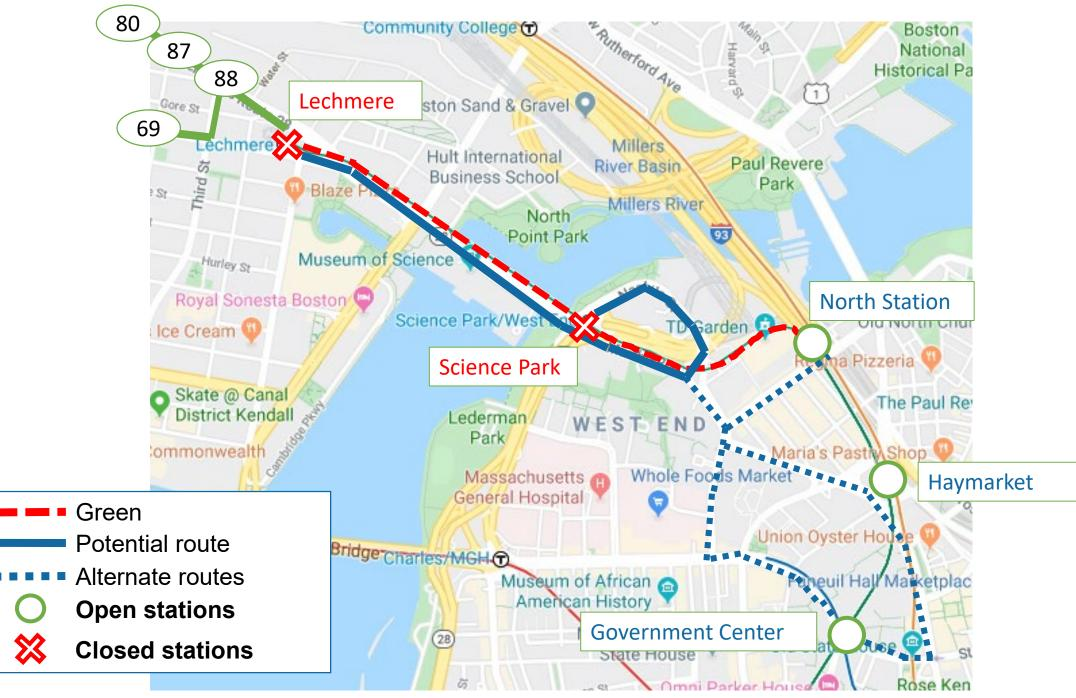
Implementation around the time of the late December schedule change

## Discussion on a letter to MBTA and GLX Constructors

Advocating for changes to bus bridge

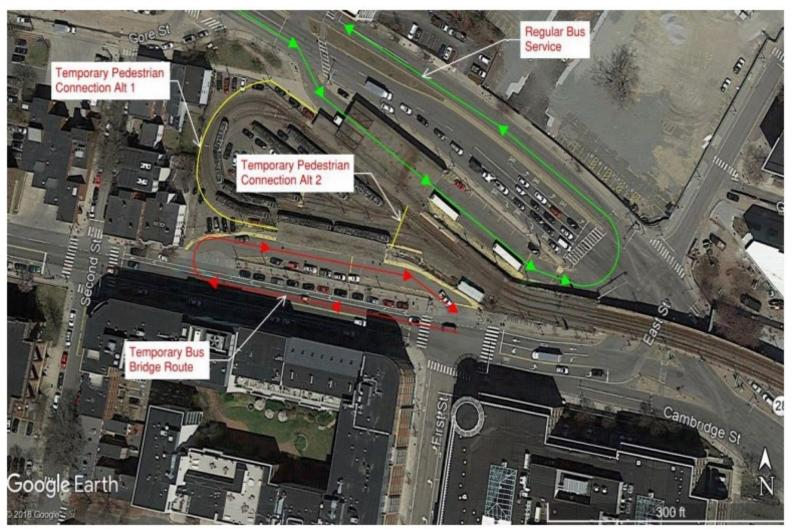
### **Green Line-replacement Bus Service Plan**

- **1. GLX project will close Lechmere viaduct and station** between May 2020 and April 2021
- 2. Current plan is for a **bus shuttle between Lechmere** Station and North Station.
  - 1. Stops will be Lechmere, Science Park, and North Station
  - 2. Approximately 15-20 buses needed during rush hours between Lechmere and North Station



City of Cambridge - Community Development Department

#### **At Lechmere Station**



## **Transit Advisory Committee letters**

- **1. Advisory Committees** have written letters to state agencies advocating for specific items during project planning, design, and construction
  - Cambridge City Manager, Council, staff are copied
- 2. Letters are signed by chair on behalf of the advisory committee
- 3. Discussion is based on consensus decision-making model; simple majority required for quorum, simple majority to decide