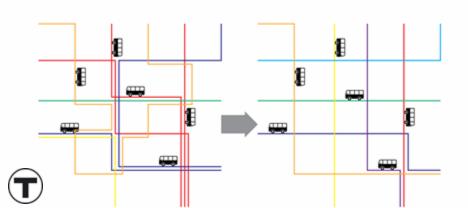


What is Bus Network Redesign?

A complete re-imagining of the MBTA's bus network to better reflect the travel needs of the region and create a better experience for current and future bus riders.



Why are we doing this?

The region has changed.

But our bus network has not changed with it.

Transit is essential to the region's economy. And the bus serves our most transit-dependent populations.

However, there isn't enough frequent service when people need it, and the network is difficult to understand due to route variations/deviations.

So it's essential that our bus network changes.

What Went Into Bus Network Redesign



Research + Outreach

- State of the Bus System
- Market Analysis
- Route Profiles



LBS Data on travel demand and demographics



Network Design

- Definition of Success
- Design Principles
- Tradeoffs
- Resource Scenarios



Draft Network Map May 2022

- Neighborhood brochures
- Maps
- Trip Planner
- Metrics



2022 Public Outreach

9,000 rider interactions

- 20,000 public comments
- Design workshops
- Public meetings
- Briefings
- Travel Survey
- Title VI
- External Task Force

Final Network

Board
Approved
Dec. 2022



<u>Underway Now:</u>

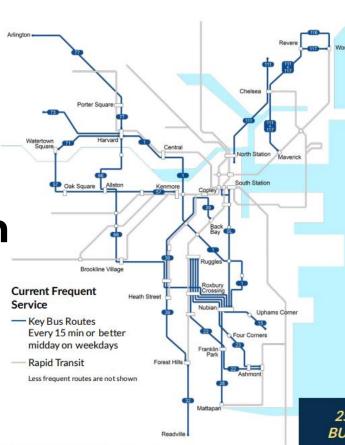
- Phasing Plan
- Capital Plan
- Comms Plan

2018-2019 2021 2022 2023

CURRENT HIGH FREQUENCY NETWORK

NEW HIGH FREQUENCY NETWORK

Bus Network Redesign



Only frequent service shown



Preparations Underway to Improve Bus Service



Bus Operator Headcount Is Still Trending Positively

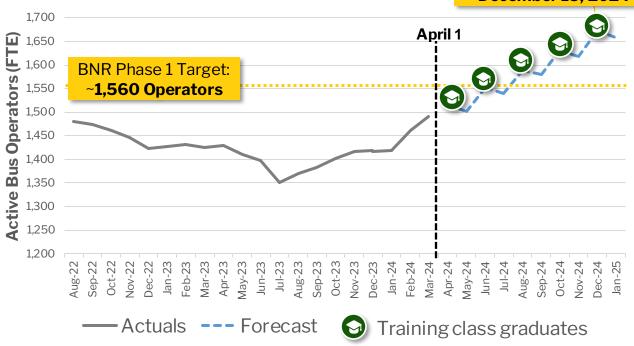
BNR Phase 1 Launch: **December 15, 2024**

GOALS



Restore service

Decrease dropped trips



We Are Piloting New Signs

Launch: Spring 2024





Multilingual survey open through May 3!

Schedule for Phase 2+ is in the Works



Location: Roxbury, Dorchester, Mattapan, and surrounding neighborhoods.

Status: Identifying capital needs for Phase 2, and bundling based on geography and service dependencies.



Location: Very conceptual, with intent to alternate north/south sides. Some changes depend on infrastructure changes by others.

Status: Preliminary planning.



Communications Playbook Timeline



6-9 Months Ahead **Planning**



3-6 Months Ahead **Awareness**



1-3 Months Ahead Pre-Launch



1 Month Before & After Launch

Coordination with MBTA stakeholders

Solicit outreach strategies from community and grassroots partners

Development of community partner inventory

Creation of messaging guidelines and templates

Website information available

Community partner engagement

Prepare materials for outreach

Finalize schedule of in-person meetings and outreach

Begin social media and external marketing

Distribute community information toolkits

Continue coordination with community partners

Station and bus stop signage installation

Begin operator engagement and education

Provide information and present at community meetings

Complete signage installation at stops and stations

Service advisory installation

Begin digital communication directly to riders

Continue community meetings

On-street and station outreach Internal framework for consistent communication to riders, operators, and communities about each phase

- Community-Based Organization Engagement
- Community Meeting & Events
- Bus Operator In-reach
- Street Team Ambassadors
- "Look and Feel," common vocabulary
- Communicating "Frequent Routes" across all touchpoints and channels

BNR Phase 1 Set to Begin December 2024

4 new Frequent routes, all day, every day

- 60% increase in service over today on five routes*
- More consistent schedules
- Expanding snow removal

New connections
from Malden and
Everett to Airport
and Harvard

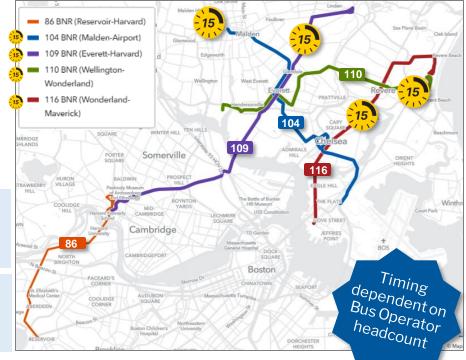
6 new fully accessible bus stop pairs

Better bus stop
signs and a new
bus network
map

Easy transfer experience on Broadway in Revere

Expanding operator restroom access

Improving operator schedules



Rou	ute 10	9 West N	Lawrence Memorial Hospital Glenwood Medford Edgeworth	
	109 Today	109 BNR	Giondale	
Frequency	20 mins (peak) 30-45 mins (off-peak)	15 mins or better, 7 days a week	Medford Hillside Wellington West Everett Everett Tufts University SOUTH MEDFORD Hendersonville SQUARE Medford Hillside West Everett FRATTVILLE	
Rail Connections	Orange Line	Orange Line, Green Line, Red Line	ORTH DAVIS SQUARE ORTH DAVIS SQUARE MAGOUN SQUARE TEN HILLS Chelsea ADMIRALS CHELSEA HILL SQUARE SUBJECT: SQUARE SUBJECT: SQUARE SUBJECT: SQUARE Chelsea	
Cities Served	Malden, Everett, Boston	Malden, Everett, Boston, <u>Cambridge,</u> <u>Somerville</u>	WILSON SQUARE BALDWIN PROSPECT HILL Peabody Museum of Archaeology PORTUGUE FAST PORTUGUE FAST PORTUGUE FAST PORTUGUE FAST PORTUGUE FAST 109 BNR (Everett-Harvard and Ethnology) PORTUGUE FAST 109 Today (Linden Square)	
Change in Service- Hours*	N/A	<u>+234%</u>	Station Somerville Station HURAN CAMBRIDGE Square Station Square Station Somerville Station Station Station Station Gove Street	

Malden Highlands

^{*} Approximate change vs. Fall 2023, subject to change as schedules are refined to address crowding or on-time performance.

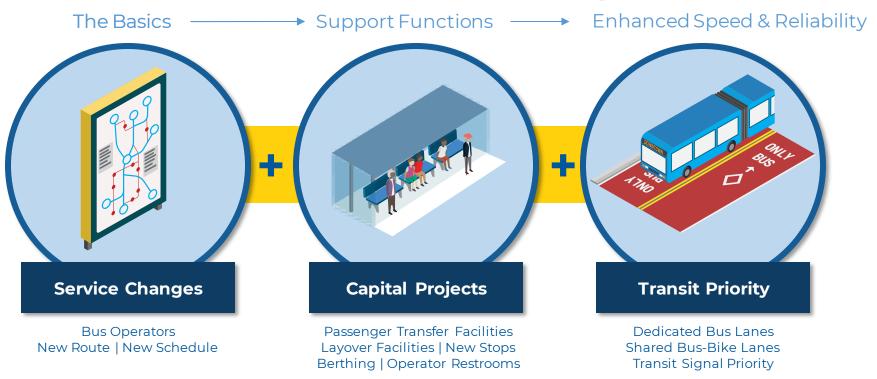
Route 86

	86 Today	86 BNR
Frequency	12 mins (peak) 30-45 mins (off- peak)	16 mins (peak) 22-29 mins (off- peak)
Rail Connections	<u>Orange Line,</u> Green Line, Red Line	Green Line, Red Line
Cities Served	Boston (Charlestown, Allston, Brighton), Somerville, Cambridge, Brookline	Boston (Allston, Brighton), Cambridge, Brookline
Change in Service- Hours*	N/A	-31% (Service hours per mile: +9%)

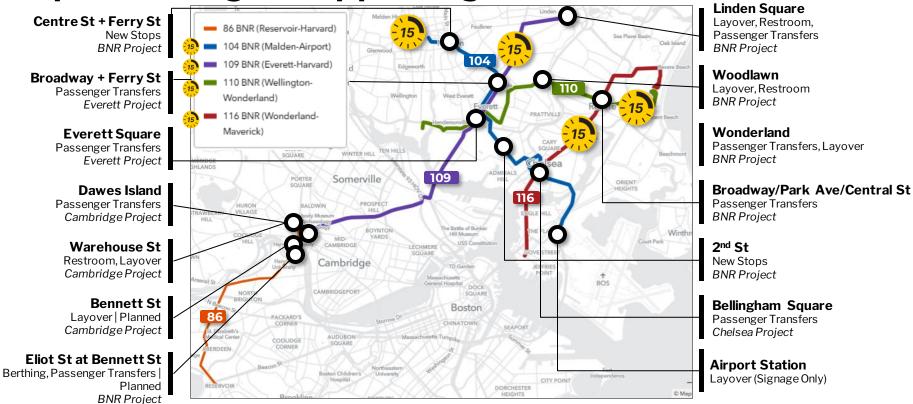
PORTER Somerville Sullivan Square SQUARE Station WILSON 86 BNR (Reservoir - Harvard) SOMERVILLE SQUARE *** 86 Today (Sullivan - Reservoir) **Union Square** BALDWIN Station O HILL INNER BELT Harvard PORTUGUES T **Harvard** East University Station Somerville COOLIDGE HILL MID: Station CAMBRIDGE WELLINGTON LECHMERE HARRINGTON SQUARE ERTOWN EAST Cambridge Harvard Business CAMBRIDGE School THE PORT Arsenal St Massachusetts CAMBRIDGEPORT NORTH Institute of Technology BRIGHTON Storrow Dr PACKARD'S CORNER St. Elizabeth's Medical Center Massachusetts AUDUBON COOLIDGE SQUARE Fenway Park CORNER ABERDEEN on College on Campus Matthews Arena Beacon St Northeastern University Boston Children's BEACONSFIELD Hospital RESERVOIR 0 Brookline ROXBURY Reservoir CROSSING PILL HILL Station HISTORIC DISTRICT 77 remix © Mapbox © OpenStreetMap

^{*}Approximate change vs. Fall 2023, subject to change as schedules are refined to address crowding or on-time performance.

What it takes to deliver new Frequent service



Capital Changes Supporting BNR Phase 1



Thank you

Contact

 For other questions and comments related to Bus Network Redesign, please email <u>BetterBusProject@mbta.com</u>

For more information

- Bus Network Redesign: <u>mbta.com/bnr</u>
- Better Bus Newsletter: sign up here

Q&A and Feedback