







## **City of Cambridge Community Development Department**

## Transit Advisory Committee

May 2024



## Welcome

#### **Purpose**

Get feedback from appointed members of the TAC, the City's "community experts"

#### **Outcomes**

TAC members know recent updates on MBTA initiatives and updates from the City on various projects

#### **Process**

TAC to 'raise hand' during presentations and discussions

Public to type in questions in zoom Q&A or speak verbal comments during public comment period

## TAC, City, and MBTA Updates

Andy Reker, City of Cambridge

## **Updates: Transit Advisory Committee**

## **Upcoming Meetings**

- Next Transit Advisory Committee meeting
  - Thursday, June 6, 2024
- Options for formats for upcoming meetings
  - Hybrid with virtual and in-person participation 344 Broadway
  - Do we think that a start time at 5:30 p.m. works?
  - Small amount of snacks available any dietary needs to consider?
- Scheduled joint meetings of Transit Advisory, Bicycle, Pedestrian Committees
  - Wednesday, May 15, 2024
  - Thursday, June 20, 2024

## Working on the following topics

## Working to schedule presentations on:

- Alewife bridges zoning changes, infrastructure
- MBTA AFC 2.0/Fare Transformation
- MBTA wayfinding and elnk signage



A bus E Ink sign at the Harvard Square @ Garden Street stop in Cambridge (February 2020). Source: MBTA.

## Selected City projects

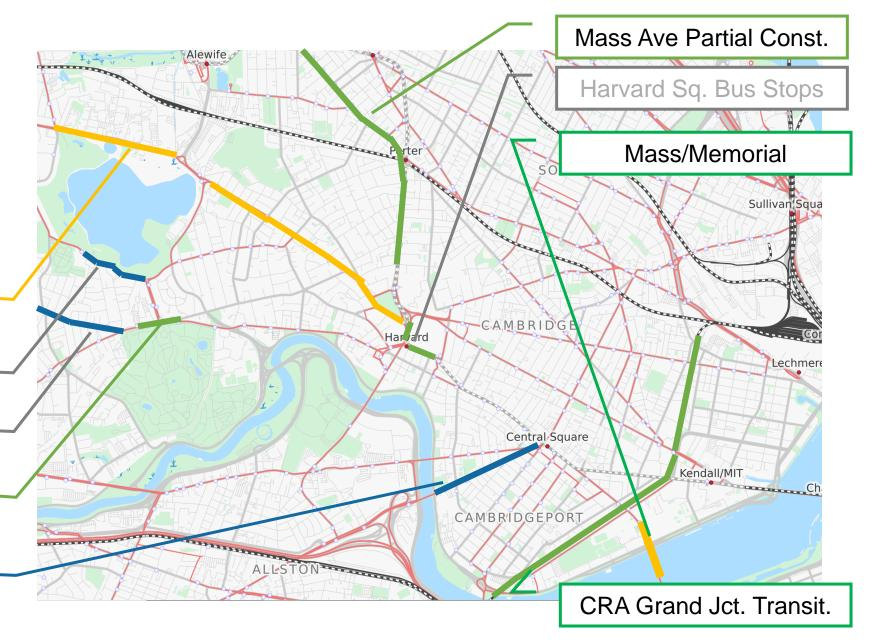
Concord Transit Signal Priority

Huron Ave Reconstr.

Belmont Street Reconstr.

Mt Auburn/Aberdeen Improvements

River Street Reconstr.



### **Mass Ave Partial Construction**

#### **Upcoming events**

- May 15: Meeting of Ped/Bike/Transit Committees
  - Review designs for Porter Square area – Linnaean to Rindge
  - Update on designs for Waterhouse to Linnaean
- Developing designs ongoing
  - Northern section (Rindge and to north)

Joint Meeting
May 15
"Science-fair
style" Open
House
Late June

### **Mass Ave Partial Construction**

#### **Upcoming events**

- May 15: Meeting of Ped/Bike/Transit Committees
  - Review designs for Porter Square area – Linnaean to Rindge
  - Update on designs for Waterhouse to Linnaean
- Developing designs ongoing
  - Northern section (Rindge and to north)

Joint Meeting
May 15
"Science-fair
style" Open
House
Late June

#### 

Full time bus lanes

- Curbside access on one side at a time
- Benefits to bus operations

Part time bus lane on one side

- Continuous curbside access on one side, off-peak access on other
- Benefits to buses during peak periods



Bus lane

Bike lane

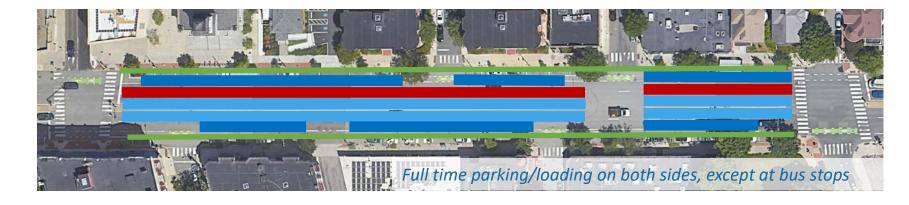
Parking/loading on one side (side may vary)

Curbside access


General vehicle travel

Bus lane on one side only

- Continuous curbside access on both sides
- Southbound bus in mixed traffic



### **Transit Ridership**



Average Weekday Bus Ridership (2023)

- Route 77 4,853
- Route 83 1,302
- Route 96 1,041

Average daily boardings - Porter Square Station

- Red Line ~ 8,100 (2020)
- Commuter Rail ~ 1,500 (2018)





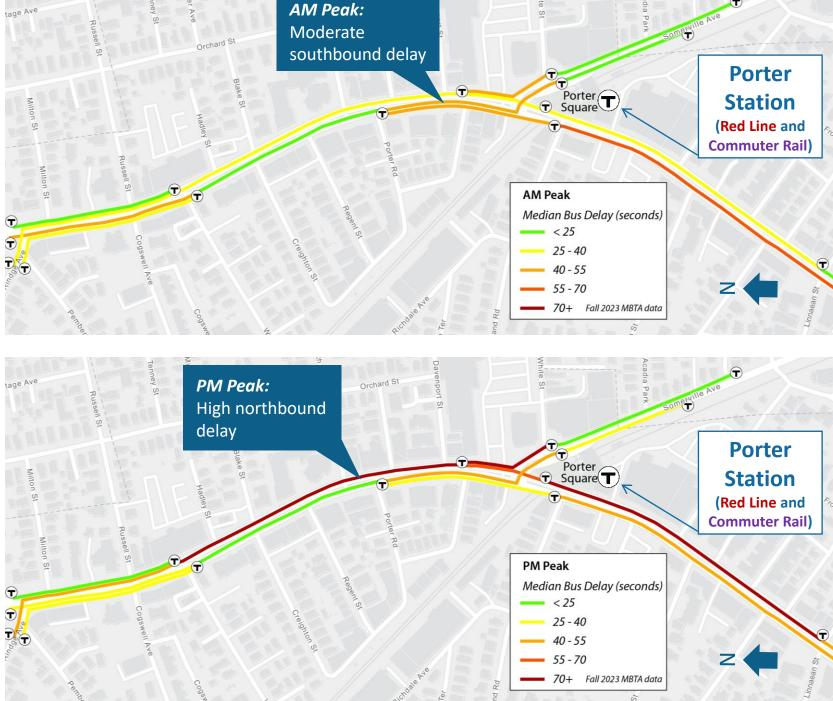
1 Important connections



## **Existing Bus Delay**



This shows a recent analysis of bus delay. We do not have a recentanalysis for bus travel time variability or unreliability.



#### **Potential Options to Balance Curbside Uses** and Bus Operations Northbound- Alewife Brook Parkway Southbound - Harvard Square →

Bus lane

Curbside access

General vehicle travel

Bike lane

#### Full time bus lanes

- Curbside access on one side at a time
- Benefits to bus operations




#### Part time bus lane on one side

- Continuous curbside access on one side, off-peak access on other
- Benefits to buses during peak periods

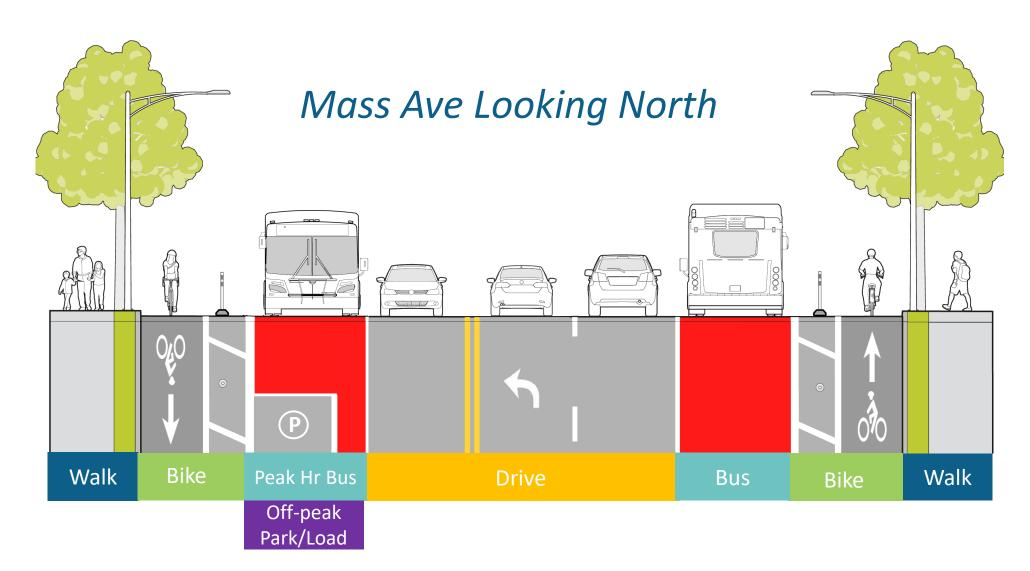


#### Bus lane on one side only

- Continuous curbside access on both sides
- Southbound bus in mixed traffic



## Typical Proposed Cross Section: Rindge Avenue to Linnaean Street



## Working Group / Joint Meeting

**WG** Representative

Makayla Comas, TAC member

Joint Meeting
May 15


"Science-fair
style" Open
House
Late June

### Mount Auburn at Aberdeen Avenue

Extension of bus lane and additional changes to bike lanes on Mount Auburn Street

Signal, street layout changes complete

Signage and markings next week

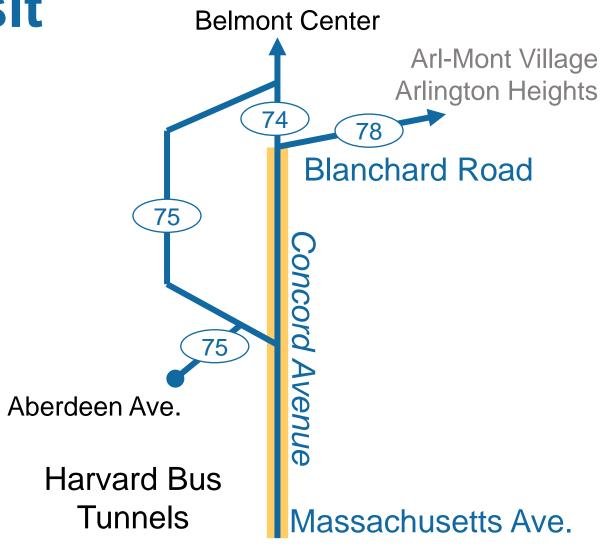


**Concord Ave Transit Signal Priority** 

#### Work is in progress

MBTA to award contract to:

- Install wirelessly-connected
   TSP request generators
- Upgrade signal controllers at two locations
- Develop programing and signal controller logic for TSP



## **Huron Avenue + Cushing Plaza**



## **Belmont Street Reconstruction**

Final inspection and "punchlist" – full reconstruction of Belmont Street

 Some remaining final work to be complete – markings, signage, bike parking, etc.



### **Real Time Transit Screens**

- City staff requested proposals for up to 10 locations
  - Existing city owned bus shelters with no advertising panels
- City staff are rebidding
- Funded by Participatory Budgeting grant and bus stop improvement capital funds

#### **Target locations**

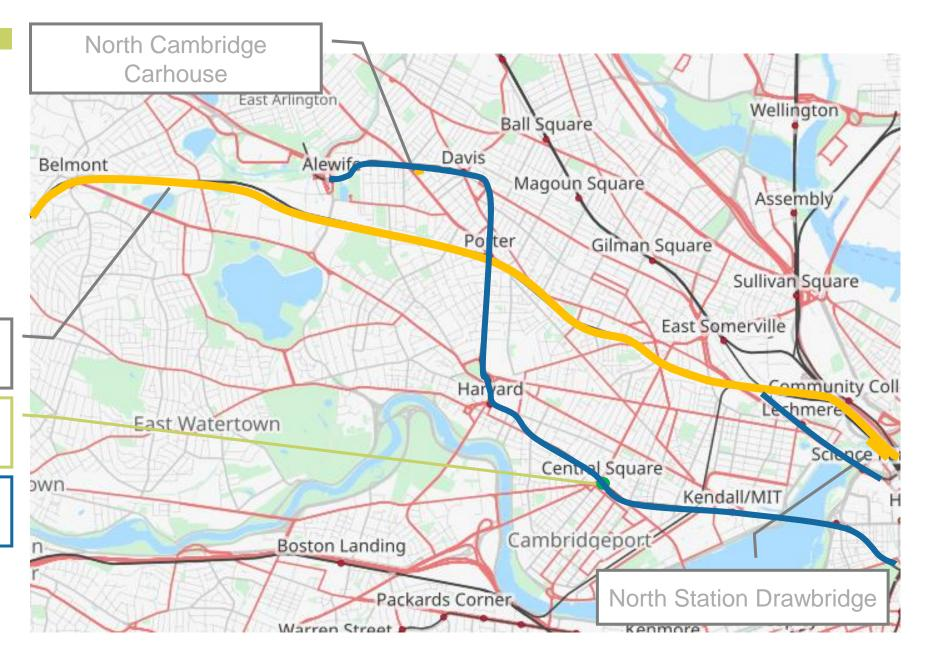
Focused on neighborhood centers: Inman Square, Porter Square, Riverside/ Cambridgeport Neighborhoods

# Selected MBTA projects

Fitchburg Line CIP project

Central Square Accessibility Improvemts.

2024 Track Improvement Program



## 2024 Track Improvement Program

- MBTA will rebuild subway tracks to:
  - Increase train speed
  - Reduce delay & disruptions
  - Improve safety
  - Delivery timely, reliable, consistent trips

Rapid Transit Track Program Website

MBTA.com/ TrackProgram

## Bus shuttles required for many days this year

Red Line closures outside of Cambridge are:

- Park to JFK/Umass May 2 to 10
- JFK/Umass to Braintree September 3 to 18

Red Line closures are planned in 2024 for:

- Alewife to Kendall July 8 to 23
- Kendall/MIT to Broadway October 15 to 20
- Harvard to Park December 14 to 19

Rapid Transit Track Program Website

MBTA.com/ TrackProgram

## Bus shuttles have impacts to travelling in Cambridge

City staff are working with the MBTA to plan for shuttle operations and evaluate mitigations

- On-street mitigations dedicated lanes for shuttles, dedicated shuttle stops, sidewalk and street repairs (potholes, cracked sidewalks)
- Off-street mitigations free or reduced fares for alternate service on Commuter Rail and local buses, temporary operational changes and improvements for BlueBikes
- Communications to constituents

Do you have other ideas and suggestions?

Thank you for participating in this Transit Advisory Committee meeting.

Stay healthy, dry, and warm!

### Thank You