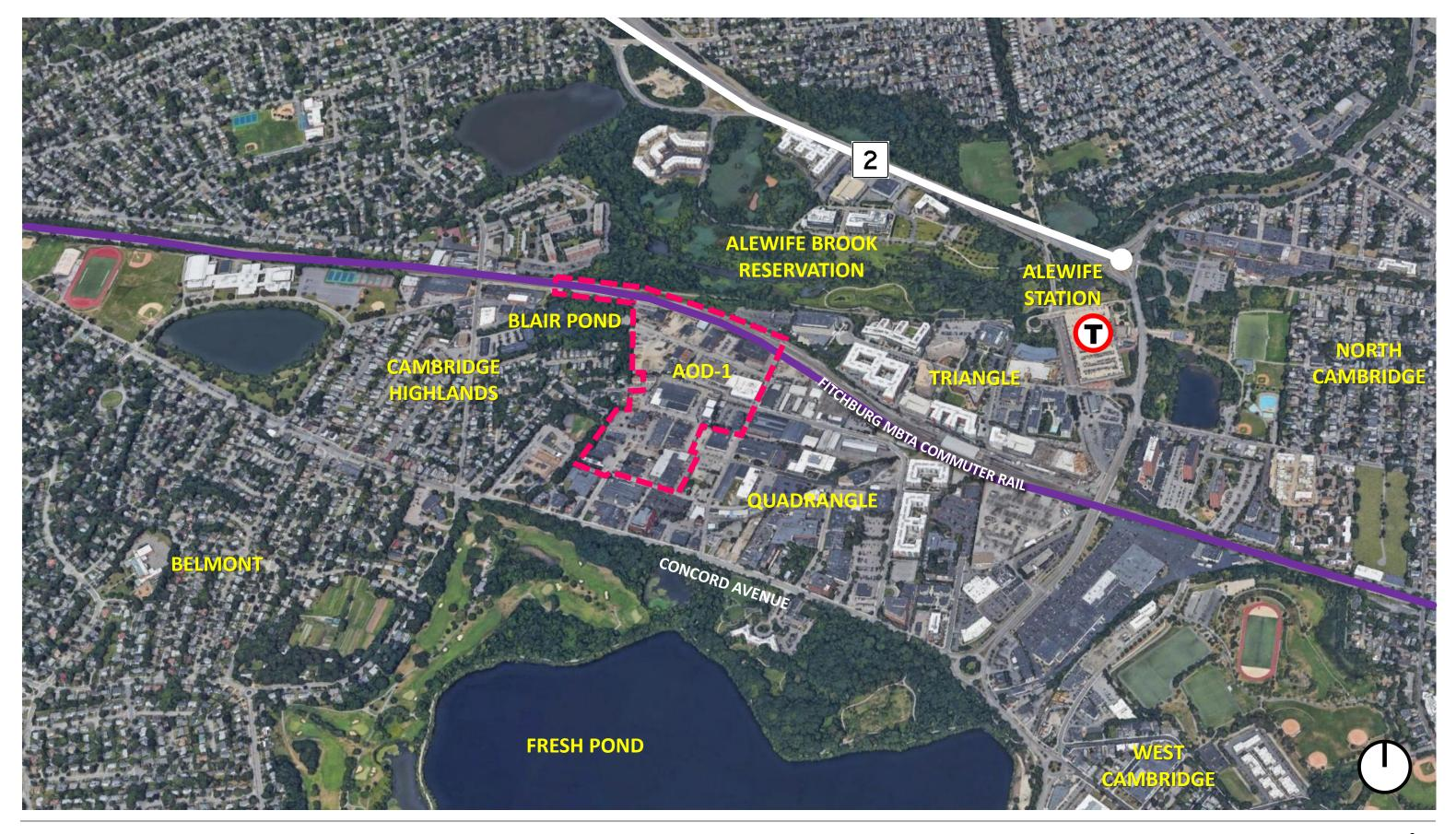


SITE CONTEXT

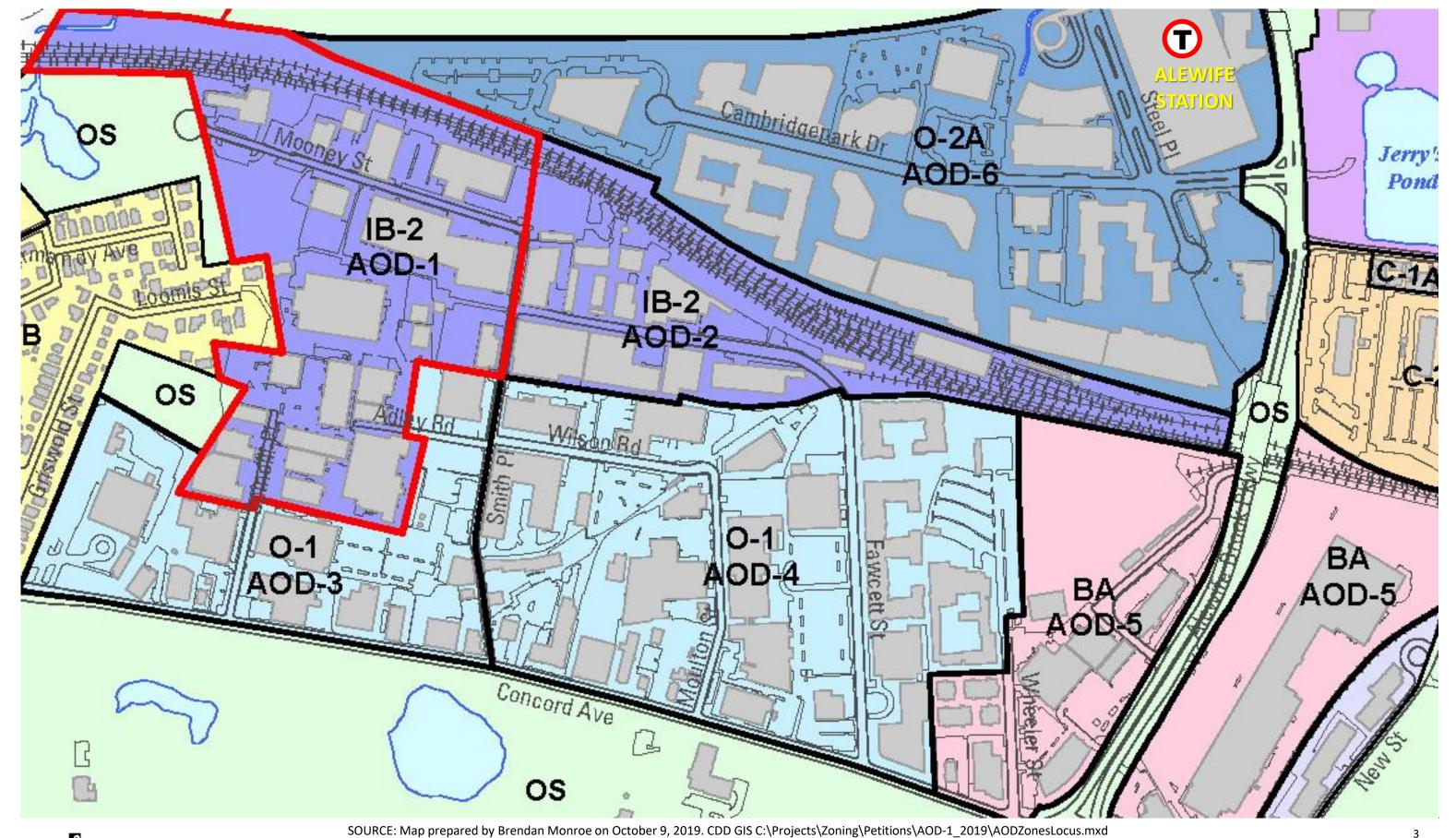









ALEWIFE OVERLAY DISTRICTS





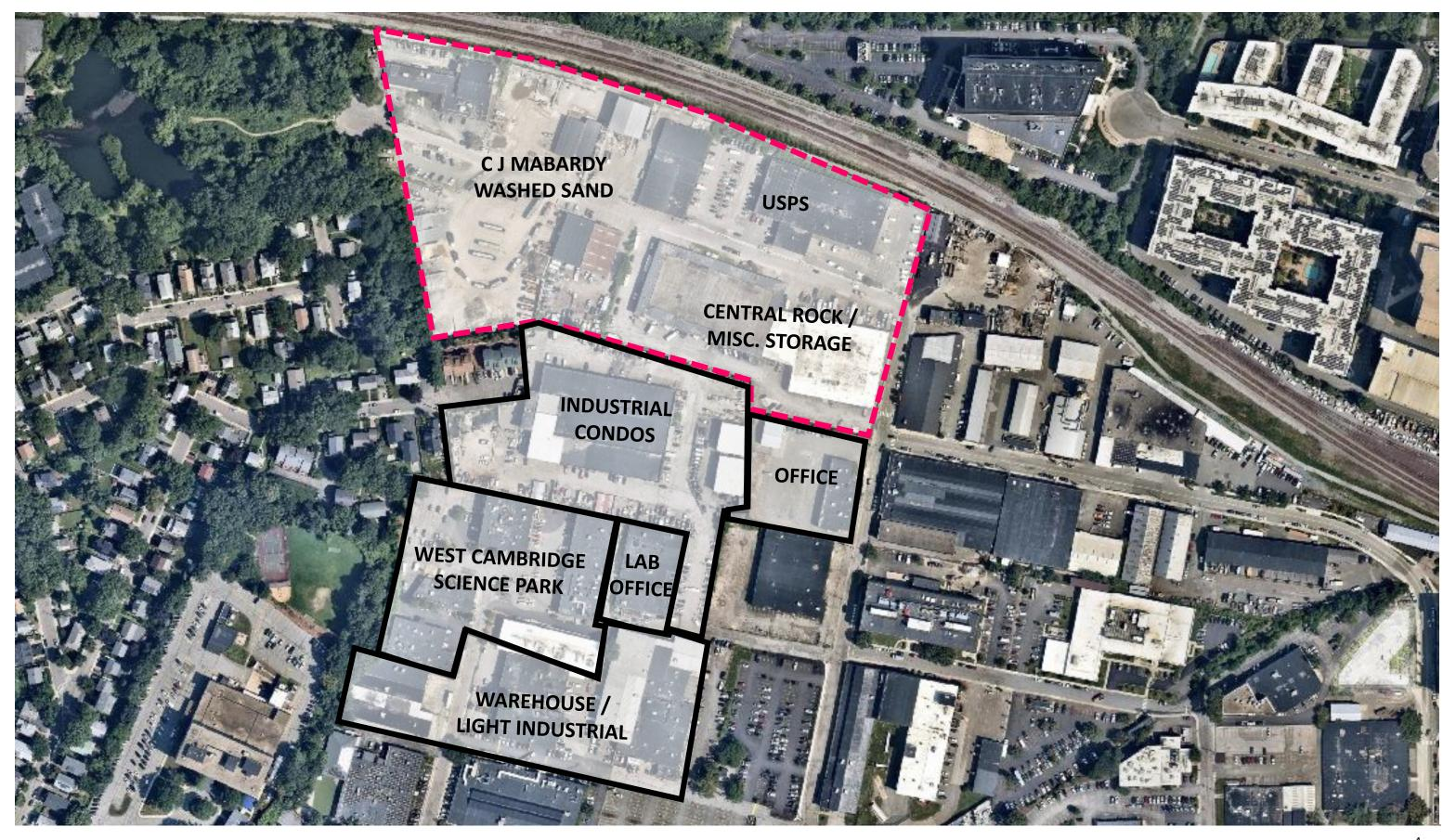






Oct 22 2019

AOD-1 NW: EXISTING USES












EXISTING SITE CONDITIONS: SMITH PLACE / MOONEY STREET


SMITH PLACE LOOKING NORTH







MOONEY STREET LOOKING EAST



127 SMITH PLACE





MOONEY STREET LOOKING WEST











EXISTING SITE CONDITIONS: MOONEY STREET

MOONEY STREET LOOKING SOUTH




30 MOONEY STREET LOOKING SOUTH



13 MOONEY STREET LOOKING NORTH



50 MOONEY STREET LOOKING SOUTH EAST



45-67 MOONEY STREET LOOKING NORTH



50 MOONEY STREET LOOKING SOUTH EAST











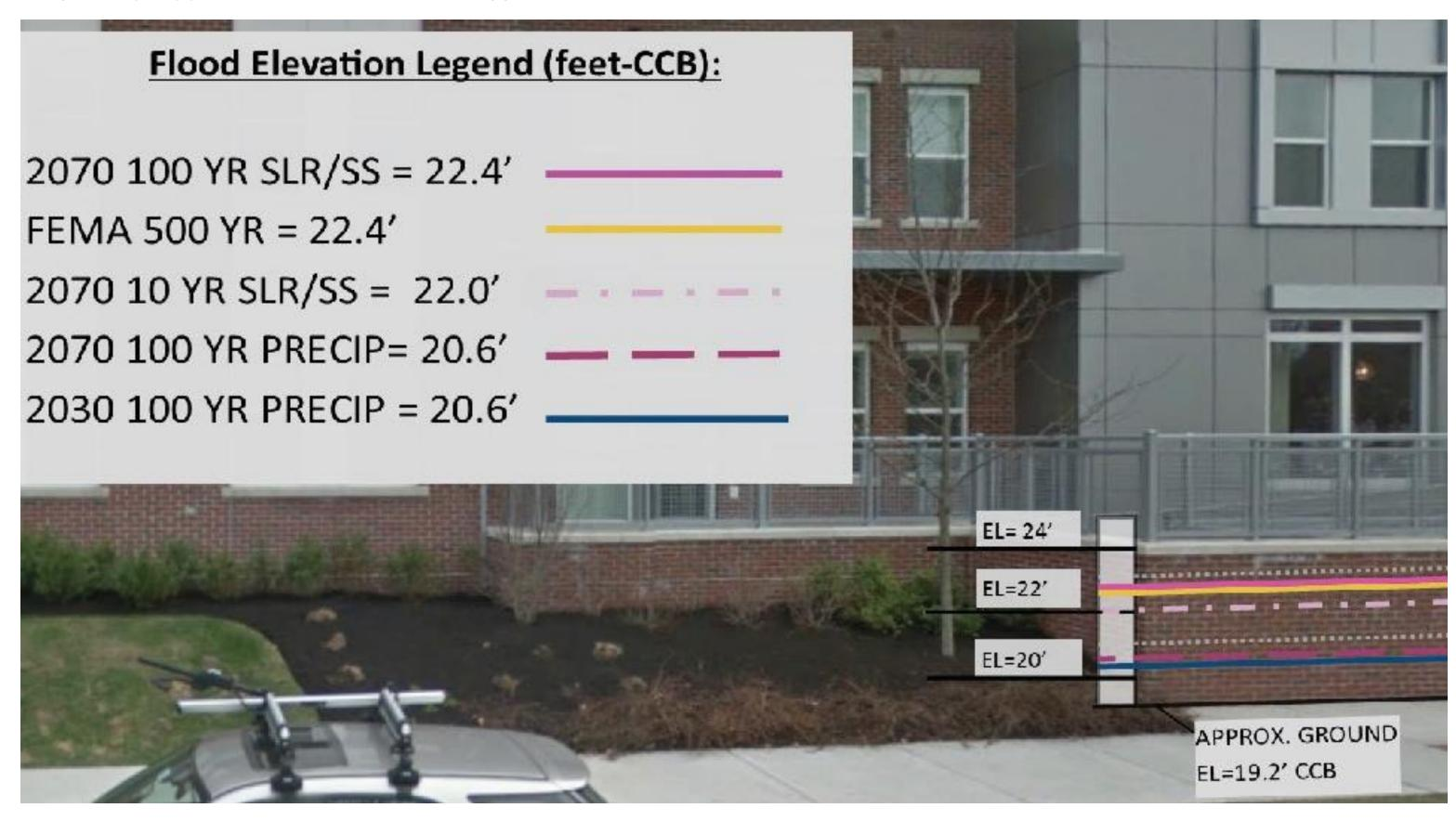
PLANNING GOALS & RECOMMENDATIONS

- RESILIENCY
- AMENITIY USES / LOW BARRIER-TO-ENTRY JOBS
- PUBLIC INFRASTRUCTURE
- STREETSCAPE / UTILITIES
- BRIDGE CONNECTION

















Alewife Subdistricts

Quadrangle: Raised Plinth













City of Cambridge

utlle

Envision Cambridge

Alewife Public Meeting-May 16, 2018

envison.cambridgema.gov

21









ENVISION CAMBRIDGE: RESILIENCY









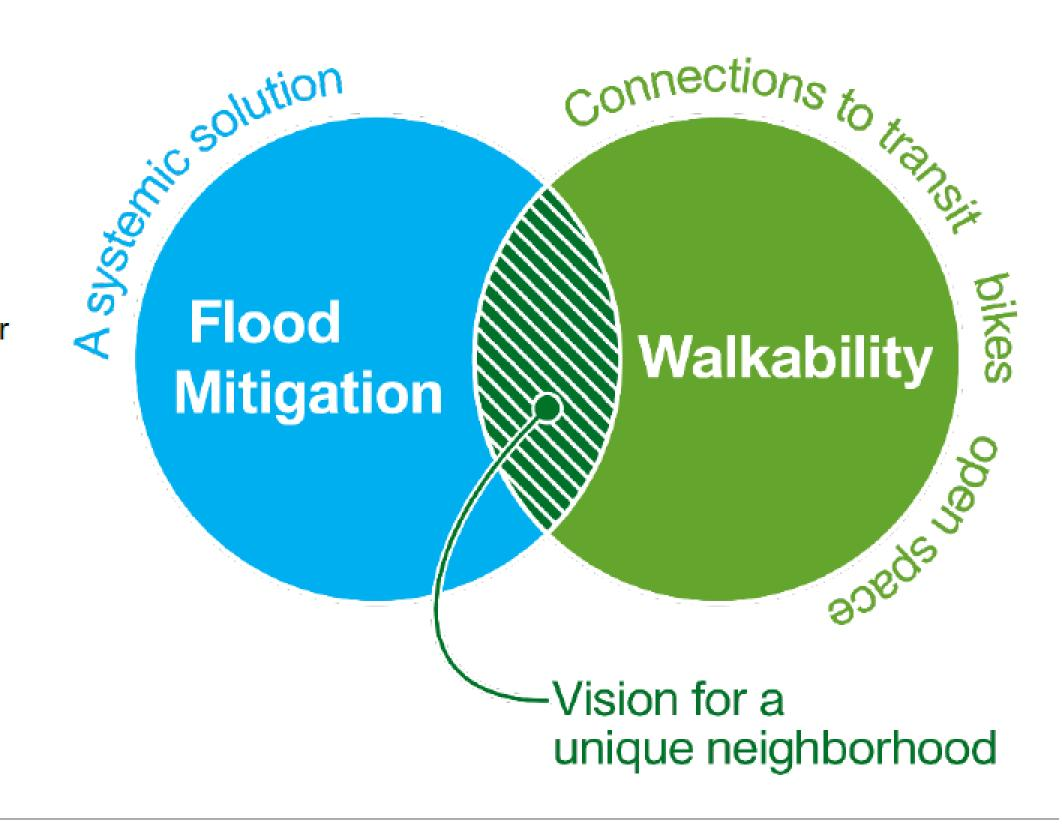







Find a systemic solution to the impacts of climate change by aligning with the preparedness planning process

Build to an elevation of 4' or over for the first habitable floor level, which reduces flood risk from 2070 SLR/SS



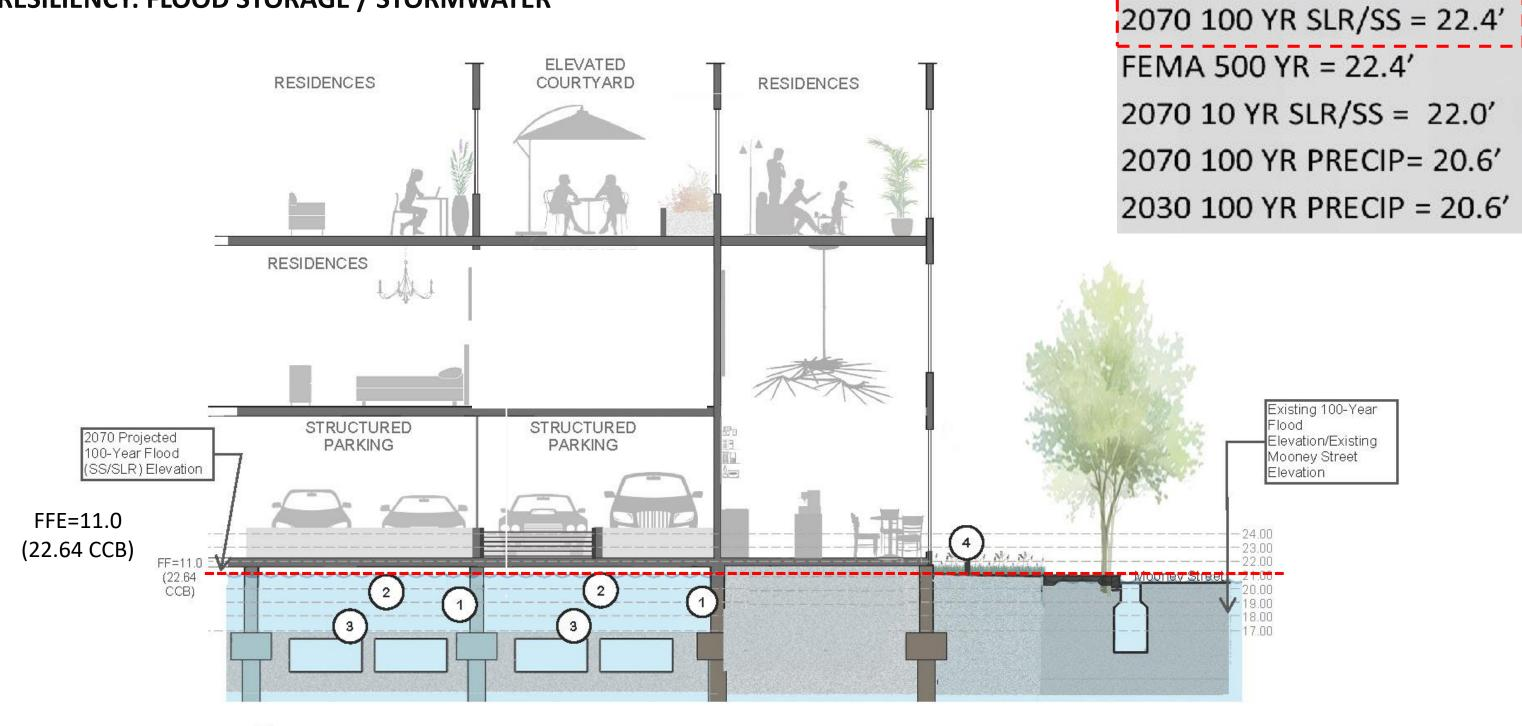




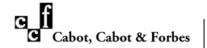




RESILIENCY: FLOOD STORAGE / STORMWATER



- Foundations designed to be structurally stable in flood conditions.
- Flood Storage Area allows natural passage of flood water below structure through open grates along northern building perimeter. Increased flood storage for present and future conditions (in excess of projected 2070 10-year flood elevation).
- 3 Stormwater detention precast concrete chambers designed to provide attenuation to reduce peak runoff rates
- Building Flood Protection Measures building first floors set above the projected 2070 100 year (SLR/SS) flood elevation (project will strive to exceed the City of Cambridge recommendations).








ENVISION CAMBRIDGE: AMENITIES









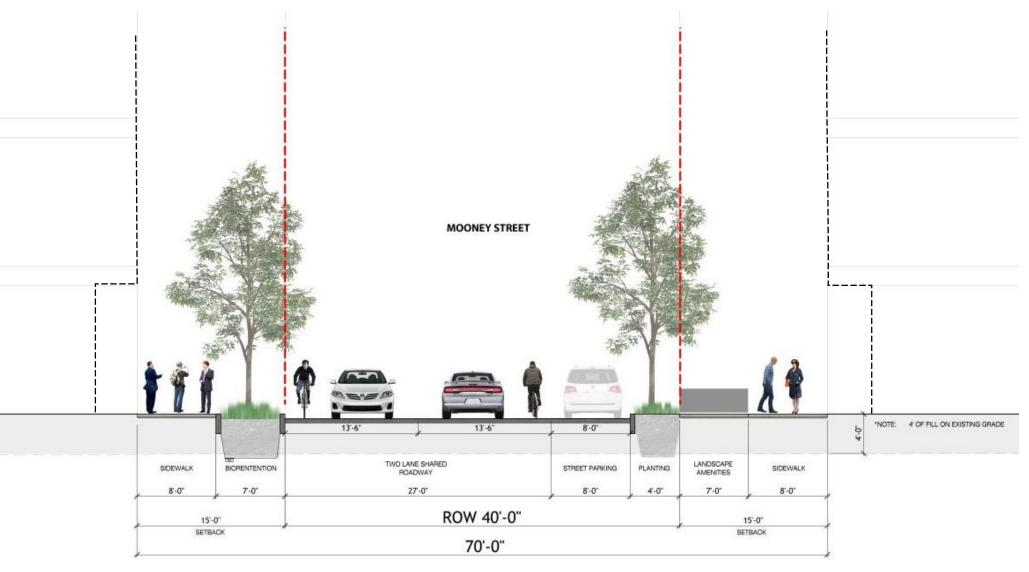


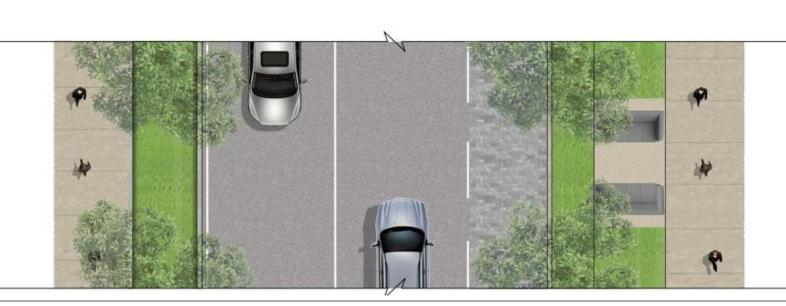




MOONEY STREET: SECTION















MOONEY STREET: PRECEDENTS (COMPLETE STREET / PLAZA – WOONERF STREET)

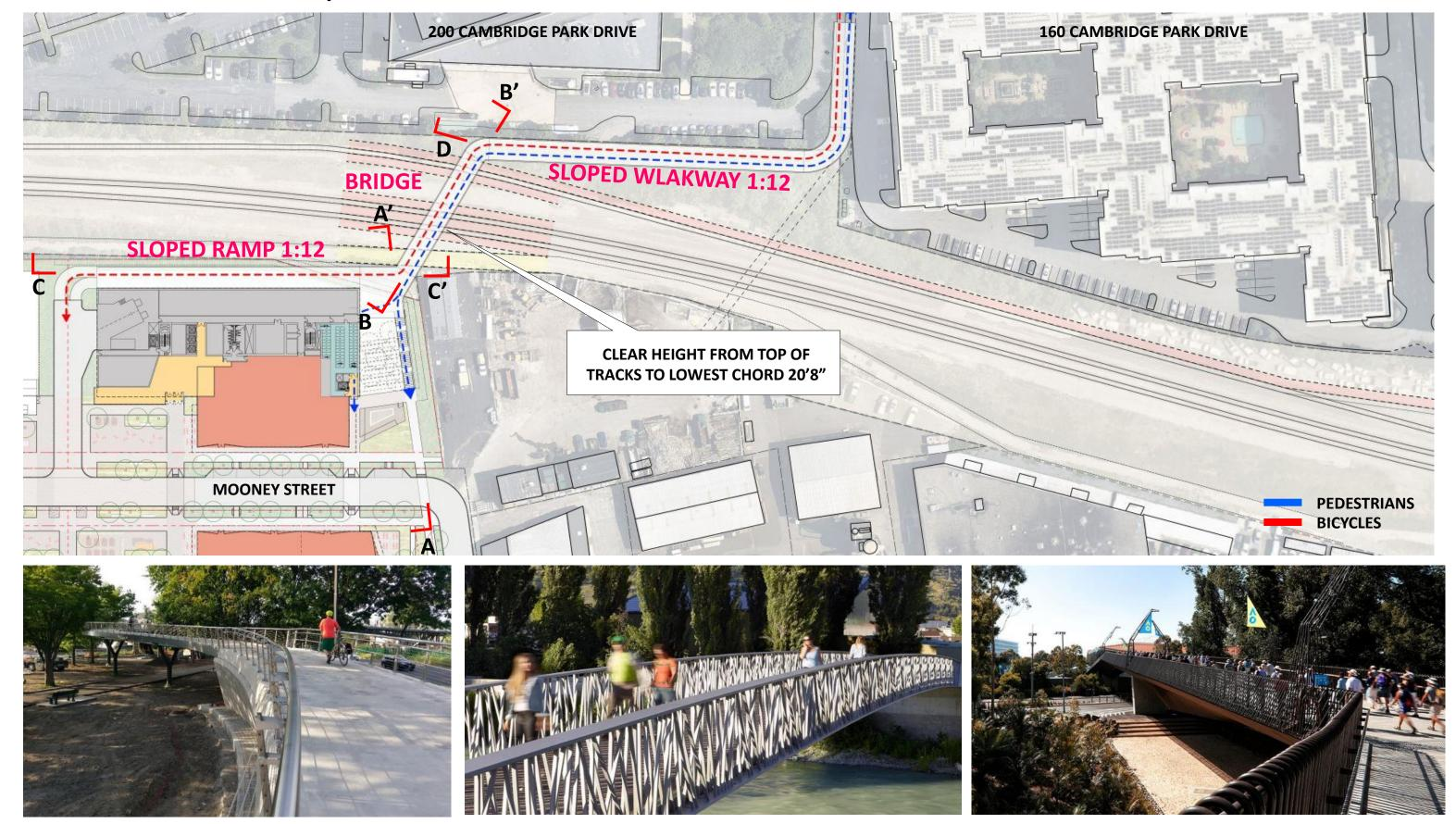








PUBLIC INFRASTRUCTURE / BRIDGE







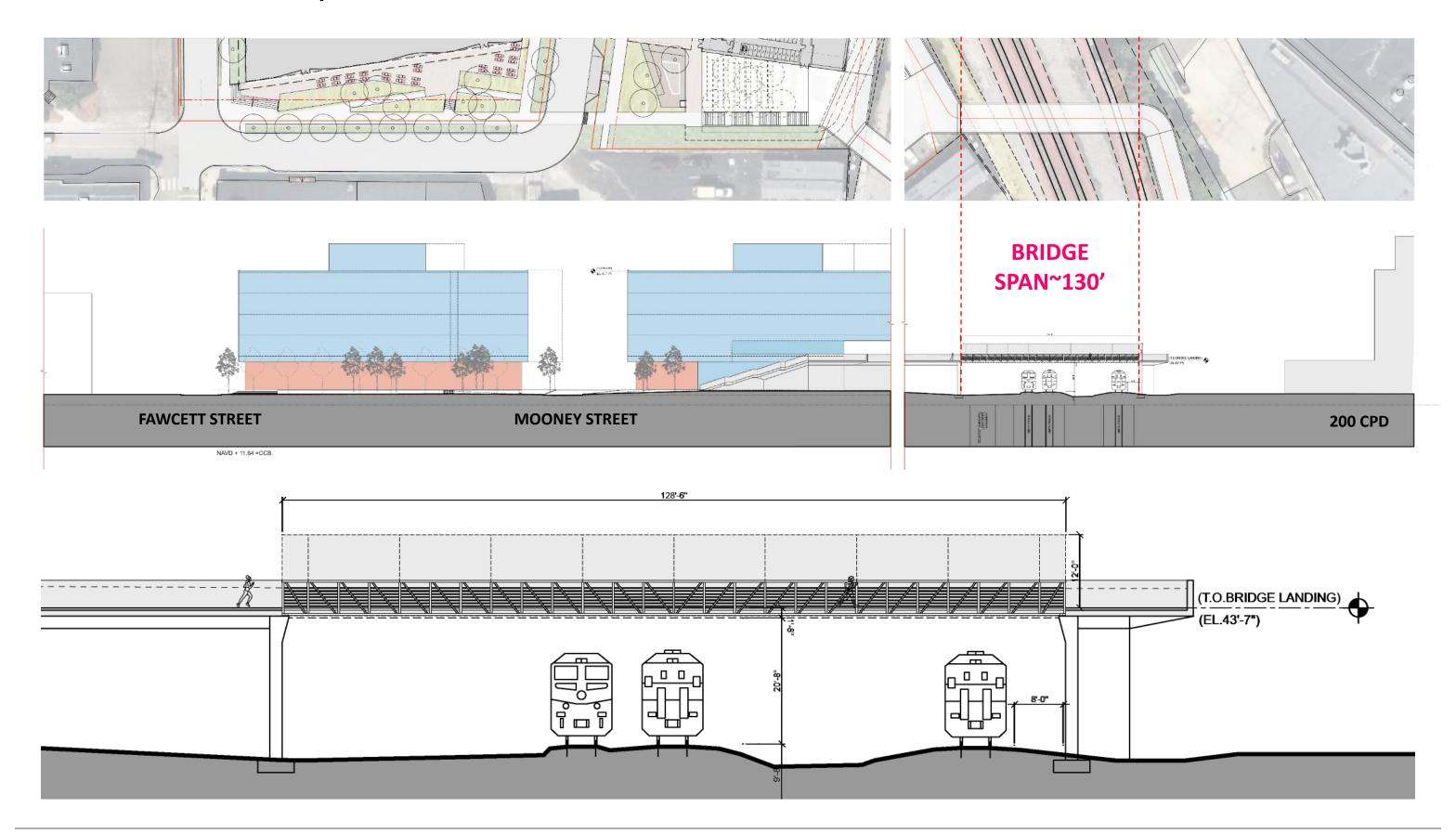




AOD-1

PUBLIC INFRASTRUCTURE / BRIDGE: SECTION A-A'

SECTION B-B'

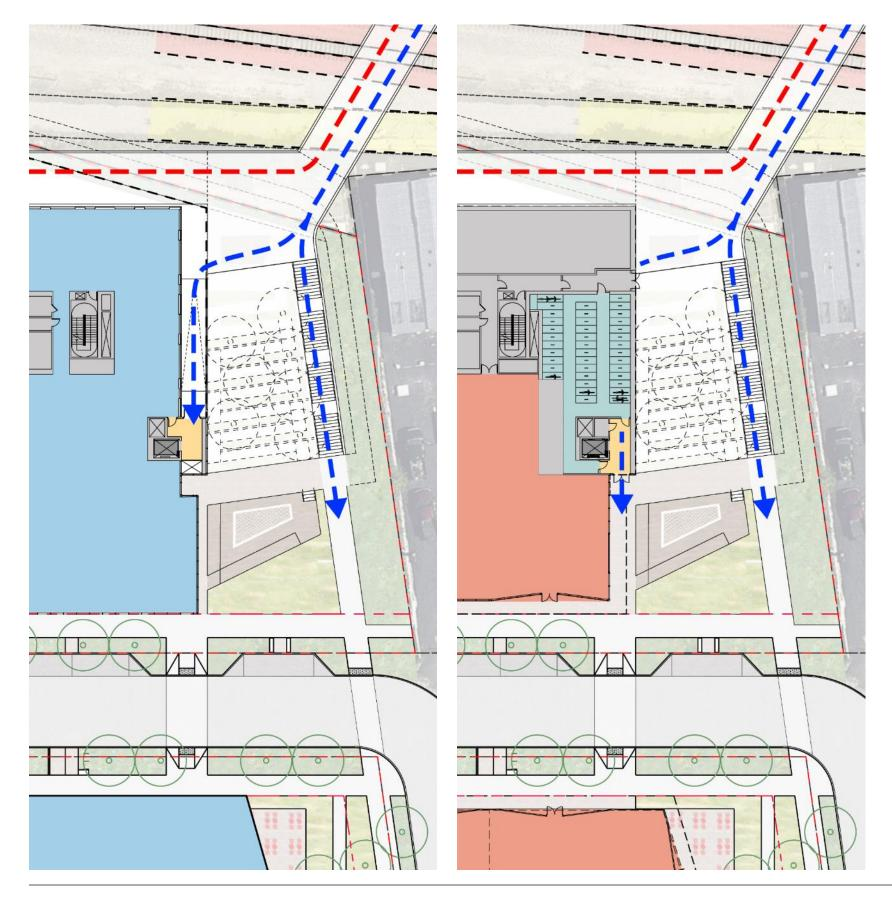


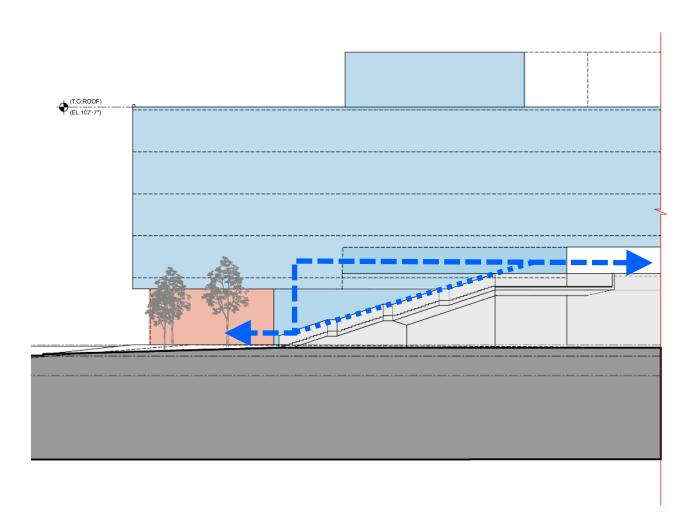






PUBLIC INFRASTRUCTURE / BRIDGE: ELEVATOR ACCESS









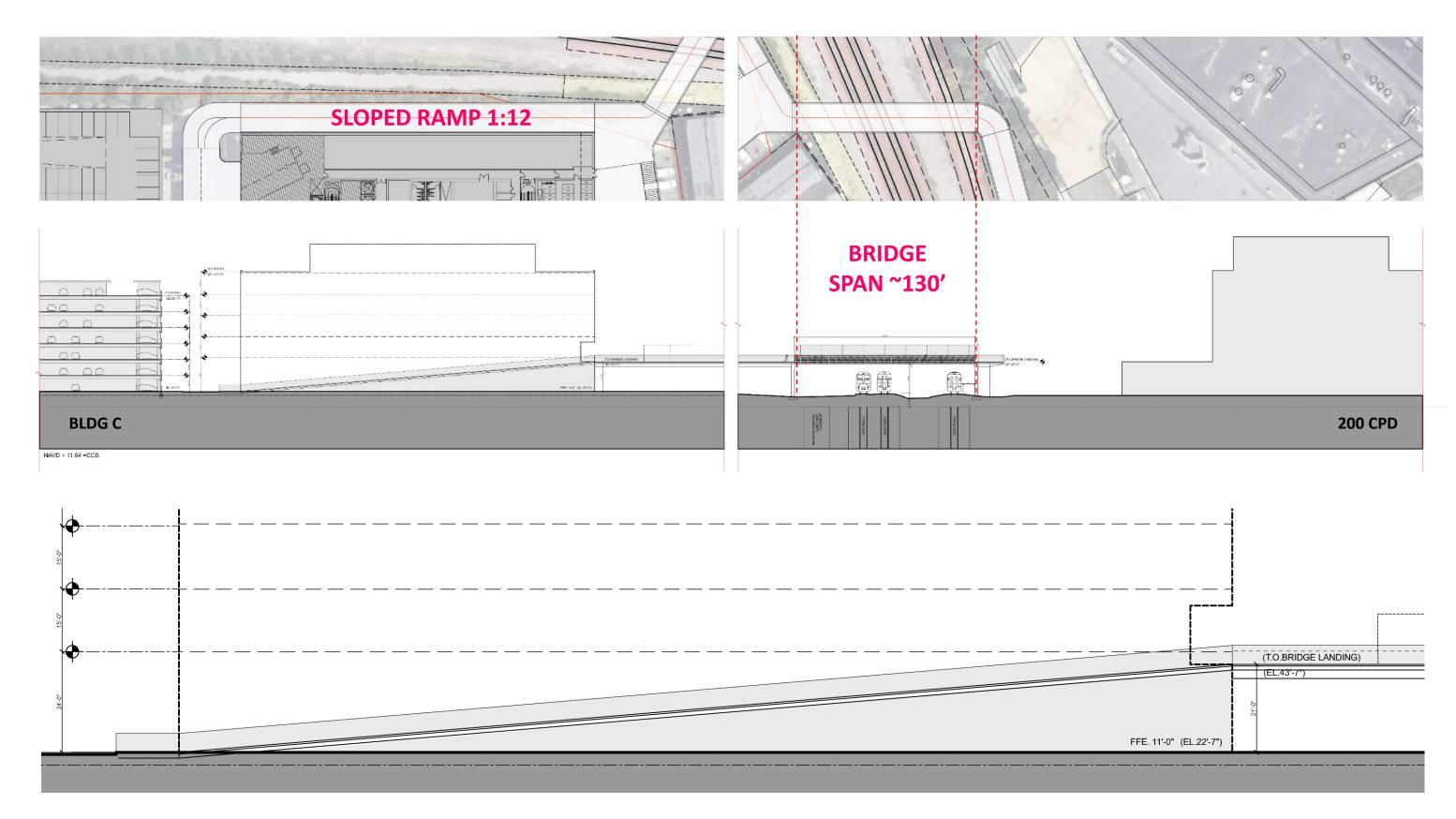






PUBLIC INFRASTRUCTURE / BRIDGE: SECTION C-C'

SECTION B-B'








AOD-1

PUBLIC INFRASTRUCTURE / BRIDGE **LANDING LOOKING NORTH**












PUBLIC INFRASTRUCTURE / BRIDGE



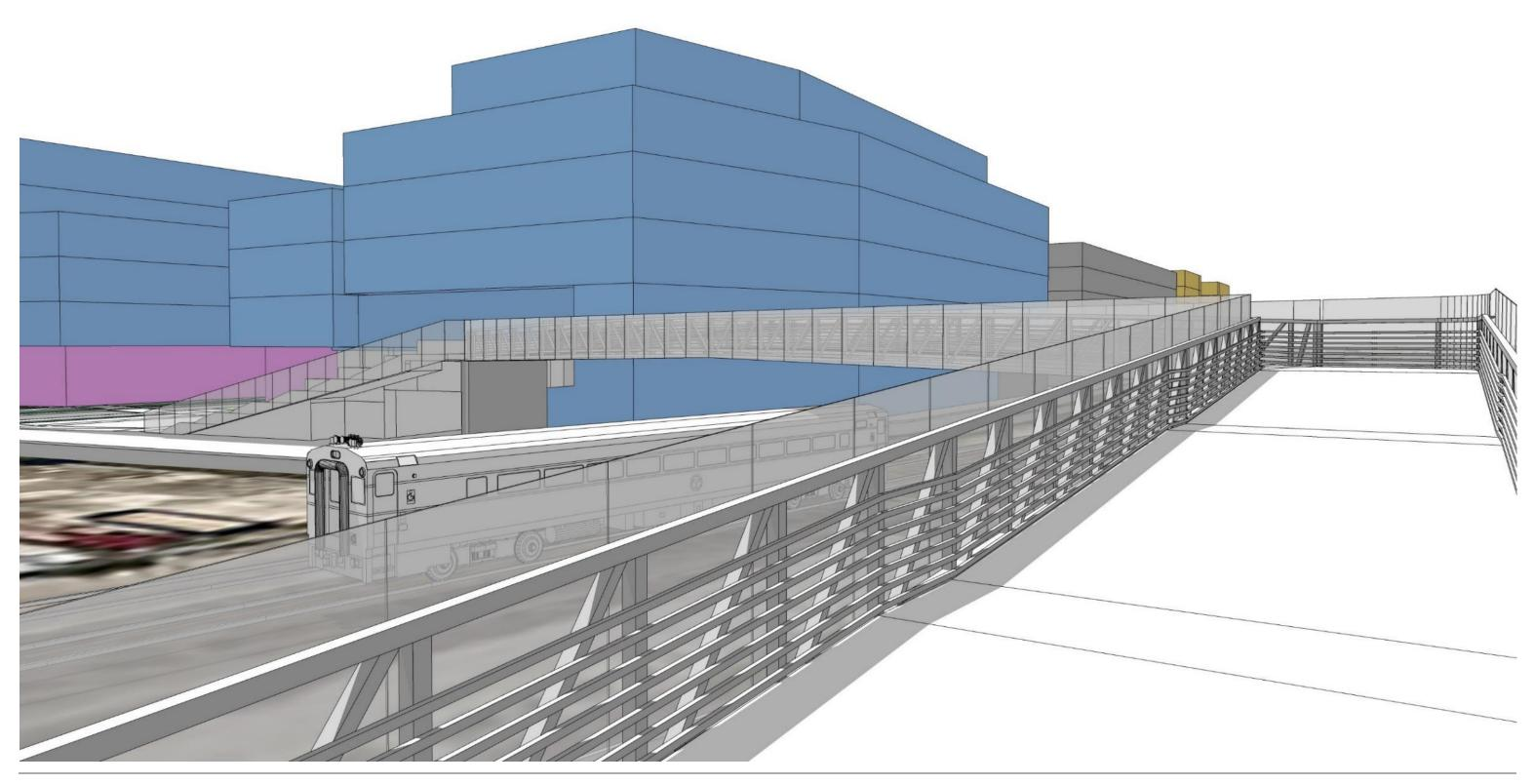








PUBLIC INFRASTRUCTURE / BRIDGE **SLOPED WALKWAY LOOKING WEST**

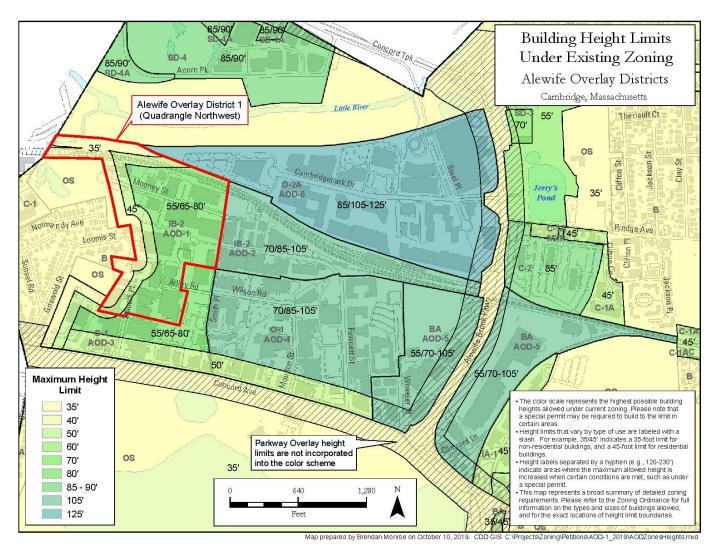


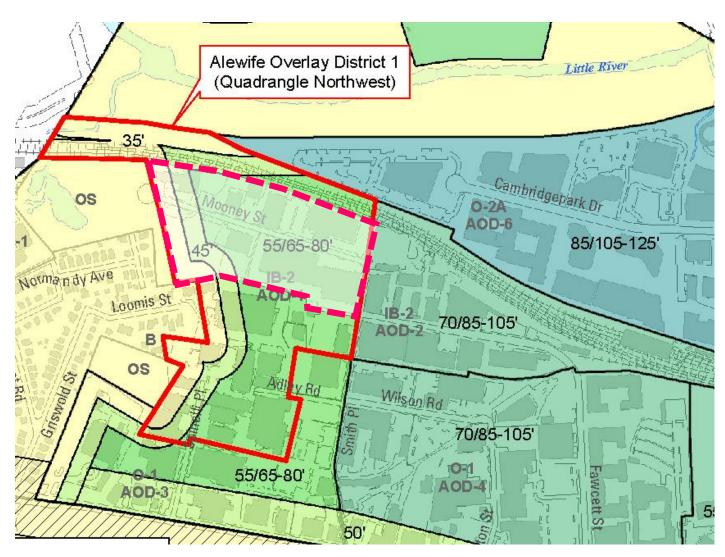







AOD: CURRENT ZONING HEIGHTS





	CURRENT AOD-1	PROPOSED AOD-1
FAR	 1.5 (ALL USES) 1.75 (WITH PUBLIC IMPROVEMENTS, E.G. BRIDGE) 	 1.5 (ALL USES) 1.75 (WITH PUBLIC IMPROVEMENTS, E.G. BRIDGE)
HEIGHT	 55' NON-RESIDENTIAL USES 65' RESIDENTIAL OR LOCAL GOVERNMENT UP TO 80' – RESIDENTIAL WITH ADDL FAR FOR PUBLIC IMPROVEMENTS HEIGHT BUFFERS FROM RESIDENTIAL AND OPEN SPACE DISTRICT 	 55' NON-RESIDENTIAL USES 65' RESIDENTIAL OR LOCAL GOVERNMENT UP TO 80' – RESIDENTIAL WITH ADDL FAR FOR PUBLIC IMPROVEMENTS UP TO 85' – NON-RESIDENTIAL USE WITH ADDITIONAL FAR FOR PUBLIC IMPROVEMENTS, CRITERIA FOR GROUND FLOORS, AND FLOOD RESILIENCE MAINTAIN HEIGHT BUFFERS FROM RESIDENTIAL AND OPEN SPACE DISTRICT

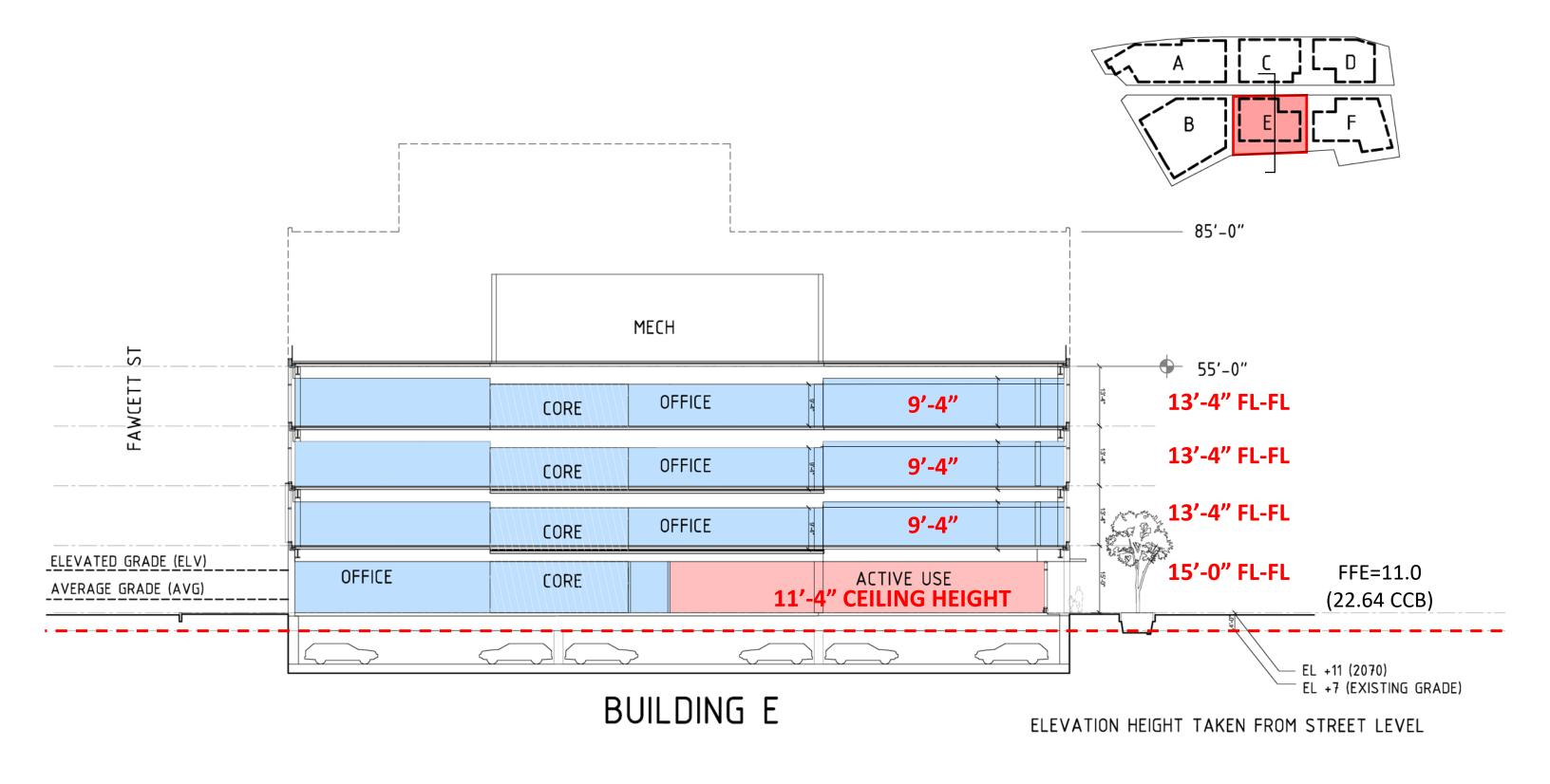








BUILDING SECTION: TYPICAL SECTION LAB / OFFICE-AS OF RIGHT



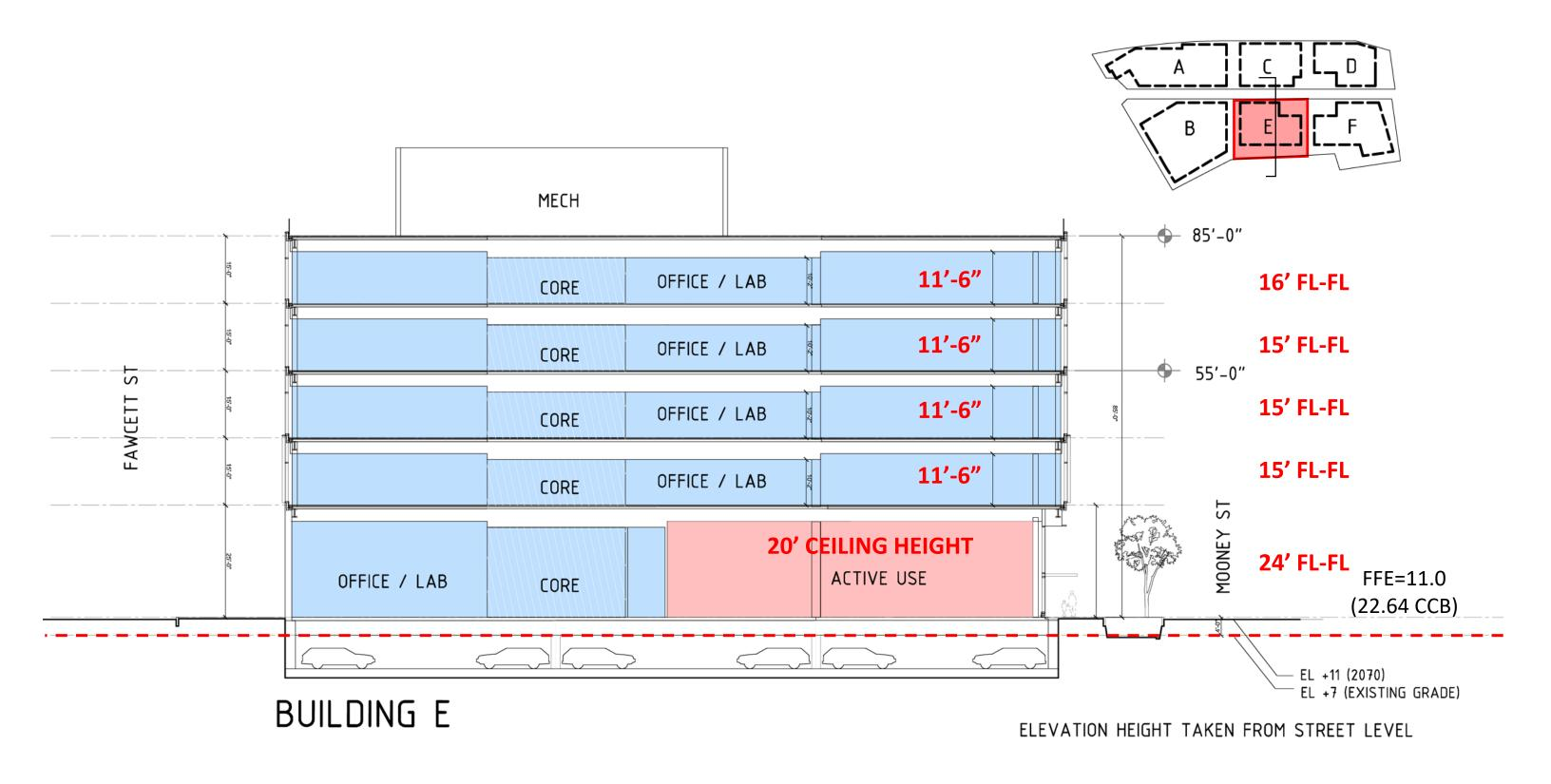






24

BUILDING SECTION: TYPICAL SECTION LAB / OFFICE- PROPOSED

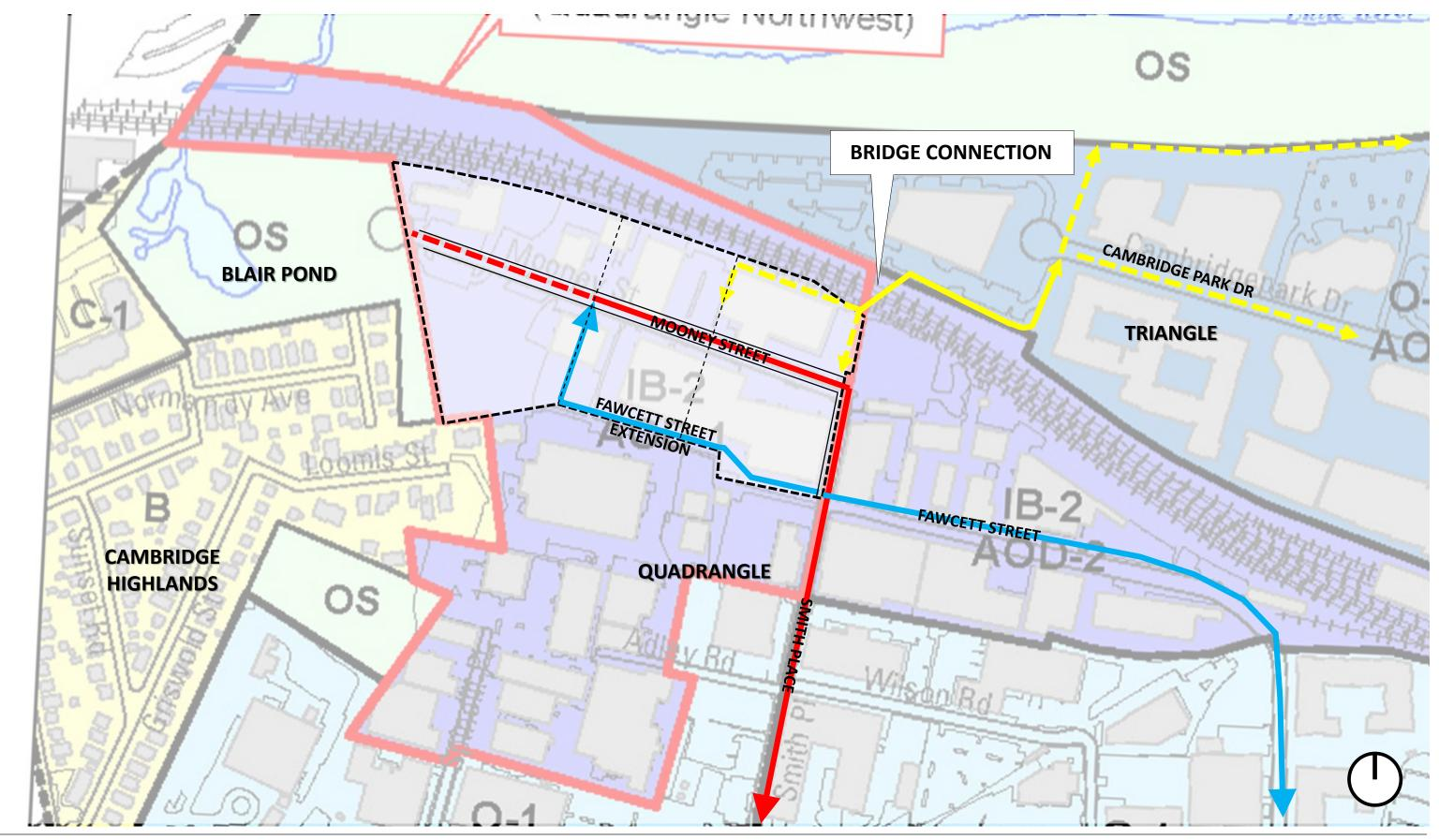






25

NW QUAD SITE: SITE CONNECTIVITY

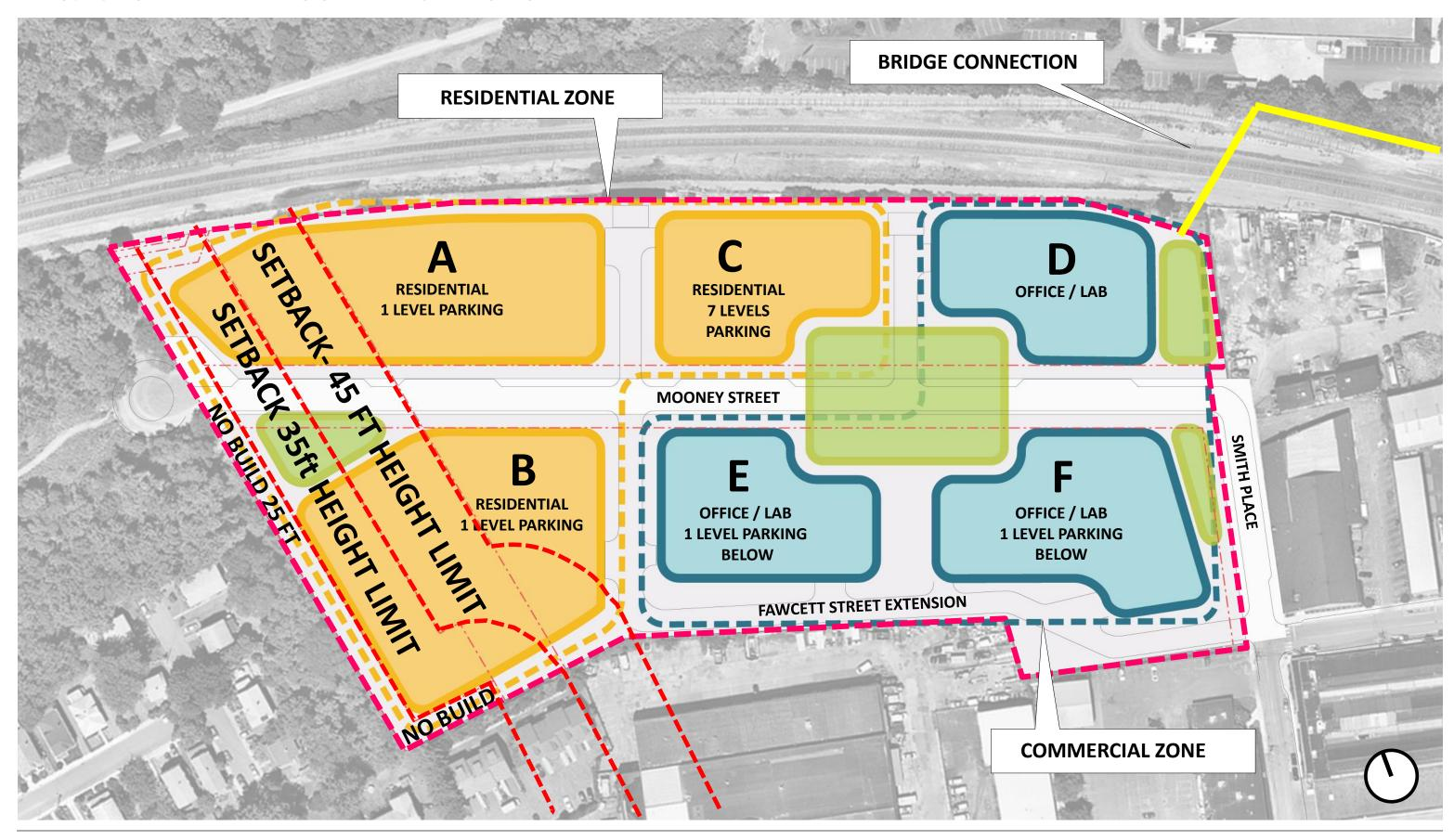








PROJECT OVERVIEW: PROGRAM DISTRIBUTION











PROJECT OVERVIEW: DRAFT MASTERPLAN

