

FIRST STREET

PUD & PROJECT REVIEW SPECIAL PERMIT APPLICATION
REVISED MAJOR AMENDMENT PB #213A DEVELOPMENT PROPOSAL

NOVEMBER 4TH, 2015

APPLICANT

First Street - US, LLC



ARCHITECT

Perkins Eastman

PLANNING

Boyes-Watson Architects

EXPANDED DEVELOPMENT PARCEL



FIRST STREET P.U.D. APPLICATION REVISED MAJOR AMENDMENT PB #231A

TABLE OF CONTENTS	FIGURE NUMBER	TABLE OF CONTENTS	FIGURE NUMBER
EXHIBIT 1 SITE PLANS		PARCEL C EXISTING CONDITION @ HURLEY STREET MID-BLOCK	FIGURE 25
APPROVED PB #231A DEVELOPMENT PARCEL	FIGURE 1	PARCELC PROPOSED RESIDENTIAL RENDER	FIGURE 26
APPROVED AMENDMENT TO PB #231A DEVELOPMENT PARCEL 4.14.2015	FIGURE 2	PARCEL C EXISTING CONDITION @ HURLEY STREET TOWARDS SECOND STREET	FIGURE 27
		PARCEL C PROPOSED HURLEY STREET EDGE RENDER	FIGURE 28
EXHIBIT 2 AMENDED DEVELOPMENT PARCEL		PARCEL D EXISTING CONDITIONS HURLEY STREET CORNER	FIGURE 29
PB #231A EXPANDED DEVELOPMENT PARCEL 7.24.2015	FIGURE 3	PARCEL D PROPOSED HURLEY STREET CORNER RENDER	FIGURE 30
PB #231A EXPANDED DEVELOPMENT PARCEL AXONOMETRIC	FIGURE 4	PARCEL D EXISTING CONDITIONS FIRST STREET EDGE	FIGURE 31
EXPANDED DEVELOPMENT SITE SETBACK PLAN	FIGURE 5	PARCELD PROPOSED FIRST STREET EDGE RENDER	FIGURE 32
ENTANCED DEVELOT MENT STITE SET BANKEN I BIN	TIGORES	PARCEL D EXISTING CONDISITONS HURLEY STREET EDGE	FIGURE 33
EVILIDITA L. CEA DIACDAM		PARCEL D PROPOSED HURLEY STREET EDGE RENDER	FIGURE 34
EXHIBIT3 GFA DIAGRAM	FIGURE	PARCEL D EXISTING CONDITIONS AT FIRST STREET PEDESTRIAN LEVEL	FIGURE 35
SQUARE FOOTAGE DIAGRAM (G.F.A.)	FIGURE 6	PARCELD PROPOSED FIRST STREET SIDEWALK VIEW RENDER	FIGURE 36
		PARCEL B EXISTING CONDITIONS AT FIRST STREET PEDESTRIAN LEVEL	FIGURE 37
EXHIBIT 4 NEIGHBORHOOD MAPS		PARCELB PROPOSED RESIDENTIAL RENDER	FIGURE 38
CONTEXT SITE PLAN AND OPEN SPACE	FIGURE 7		
EAST CAMBRIDGE ZONING MAP	FIGURE 8	EXHIBIT 7 OPEN SPACE DESIGN	
		PUD LANDSCAPE OPEN SPACE DESIGN	FIGURE 39
EXHIBIT 5 INTROTO PROPOFIGURESED LANDSCAPE PLANS		PARCELB + PARCELC OPEN SPACE DESIGN	FIGURE 40
PROPOSED EXPANDED LANDSCAPE PLAN	FIGURE 9	CHARLES STREET OPEN SPACE DESIGN	FIGURE 41
SITE PLAN UPDATES @ STREET EDGE	FIGURE 10	HURLEY STREET OPEN SPACE DESIGN	FIGURE 42
		CHARLES STREET PERSPECTIVE SKETCH	FIGURE 43
EXHIBIT 6 ARCHITECTURE		HURLEY STREET EDGE SCREENING	FIGURE 44
PARCELA EXISTING CONDITION @ BENT STREET CORNER	FIGURE 11	MIDBLOCK PATH PERSPECTIVE SKETCH	FIGURE 45
PARCELA PROPOSED RETAIL AND OFFICE RENDER	FIGURE 12	SURFACE PARKING LOADING TURNING RADIUS DIAGRAM	FIGURE 46
PARCELA EXISTING CONDITION @ CHARLES STREET CORNER	FIGURE 13		
PARCELA PROPOSED OFFICE RENDER	FIGURE 14	EXHIBIT 8 BUILDING DESIGNS	
PARCELA EXISTING CONDITIONS AT BENT STREET CORNER	FIGURE 15	PARCELA DESIGN PROPOSAL	FIGURE 47
PARCELA PROPOSED OFFICE RENDER AT BENT STREET	FIGURE 16	PARCELA OFFICE FLOOR PLANS	FIGURE 48
PARCEL B EXISTING CONDITION @ CHARLES STREET CORNER	FIGURE 17	PARCELA OFFICE ELEVATIONS	FIGURE 49
PARCELB PROPOSED RESIDENTIAL AND RETAIL RENDER	FIGURE 18	PARCELA OFFICE DESIGN	FIGURE 50
PARCEL B EXISTING CONDITION PEDESTRIAN @ CHARLES STREET	FIGURE 19	PARCELA OFFICE CORNER RE-DESIGN	FIGURE 51
PARCELB PROPOSED RESIDENTIAL RENDER	FIGURE 20	PARCELB RESIDENTIAL DESIGN	FIGURE 52
PARCEL B EXISTING CONDITION @ CHARLES STREET TOWARDS FIRST STREET	FIGURE 21	PARCEL B RESIDENTIAL CHARLES STREET FLOOR PLANS	FIGURE 53
PARCELB PROPOSED RESIDENTIAL RENDER	FIGURE 22	PARCELB RESIDENTIAL DESIGN	FIGURE 54
PARCEL C EXISTING CONDITION @ CHARLES STREET MID-BLOCK	FIGURE 23	PARCELB RESIDENTIAL DESIGN	FIGURE 55
PARCEL C PROPOSED MIDBLOCK CONNECTION RENDER	FIGURE 24	PARCELB RESIDENTIAL DESIGN	FIGURE 56

FIRST STREET P.U.D. APPLICATION REVISED MAJOR AMENDMENT PB #231A

FIGURE NUMBER	TABLE OF CONTENTS	FIGURE NUMBER	TABLE OF CONTENTS
FIGURE 84	MID-BLOCK ELEVATION OFFICE BUILDING	FIGURE 57	PARCELB RESIDENTIAL DESIGN
FIGURE 85	BENT STREET ELEVATION OFFICE BUILDING	FIGURE 58	PARCELB RESIDENTIAL DESIGN
		FIGURE 59	PARCELC RESIDENTIAL DESIGN
		FIGURE 60	PARCEL C RESIDENTIAL HURLEY STREET DESIGN
		FIGURE 61	PARCELC RESIDENTIAL DESIGN
		FIGURE 62	PARCEL C HURLEY STREET ELEVATIONS
		FIGURE 63	PARCEL D RETAIL DESIGN
		FIGURE 64	PARCEL D RETAIL FLOOR PLAN
		FIGURE 65	PARCEL D RETAIL ELEVATIONS
		FIGURE 66	PARCELD RETAIL DESIGN
			EXHIBIT 9 BICYCLE PARKING PLAN AND GARAGE PLAN
		FIGURE 67	BICYCLE PARKING PLAN SHORT TERM PARKING LOCATIONS
		FIGURE 68	BICYCLE PARKING PLAN LONG TERM PARKING IN LOWER LEVEL GARAGE
		FIGURE 69	PARCELB LOWER LEVEL GARAGE
			EXHIBIT 10 PUD SOLAR STUDY
		FIGURE 70	SOLAR STUDY
		FIGURE 71	SOLAR STUDY
			EXHIBIT 11 EXISTING SITE SURVEY
		FIGURE 72	EXISTING SITE SURVEY PB #231A EXISTING
			EXHIBIT 12 SITE CONTEXT ELEVATIONS
		FIGURE 73	FIRST STREET ELEVATION
		FIGURE 74	FIRST STREET ELEVATION
		FIGURE 75	FIRST STREET ELEVATION OFFICE BUILDING
		FIGURE 76	
		FIGURE 77	HURLEY STREET ELEVATION RETAIL BUILDING
		FIGURE 78	FIRST STREET ELEVATION OFFICE AND RESIDENTIAL BUILDING
		FIGURE 79	FIRST STREET ELEVATION RESIDENTIAL AND RETAIL BUILDING
		FIGURE 80	MID-BLOCK ELEVATION RESIDENTIAL BUILDING
		FIGURE 81	MID-BLOCK ELEVATION RETAIL AND BOTH RESIDENTIAL BUILDINGS
		FIGURE 82	CHARLES STREET ELEVATION RESIDENTIAL BUILDING
		FIGURE 83	CHARLES STREET ELEVATION OFFICE BUILDING
		FIGURE 73 FIGURE 74 FIGURE 75 FIGURE 76 FIGURE 77 FIGURE 78 FIGURE 79 FIGURE 80 FIGURE 81 FIGURE 82	EXHIBIT 12 SITE CONTEXT ELEVATIONS FIRST STREET ELEVATION FIRST STREET ELEVATION FIRST STREET ELEVATION OFFICE BUILDING HURLEY STREET ELEVATION RESIDENTIAL BUILDING HURLEY STREET ELEVATION RETAIL BUILDING FIRST STREET ELEVATION OFFICE AND RESIDENTIAL BUILDING FIRST STREET ELEVATION RESIDENTIAL AND RETAIL BUILDING MID-BLOCK ELEVATION RESIDENTIAL BUILDING MID-BLOCK ELEVATION RETAIL AND BOTH RESIDENTIAL BUILDINGS CHARLES STREET ELEVATION RESIDENTIAL BUILDING

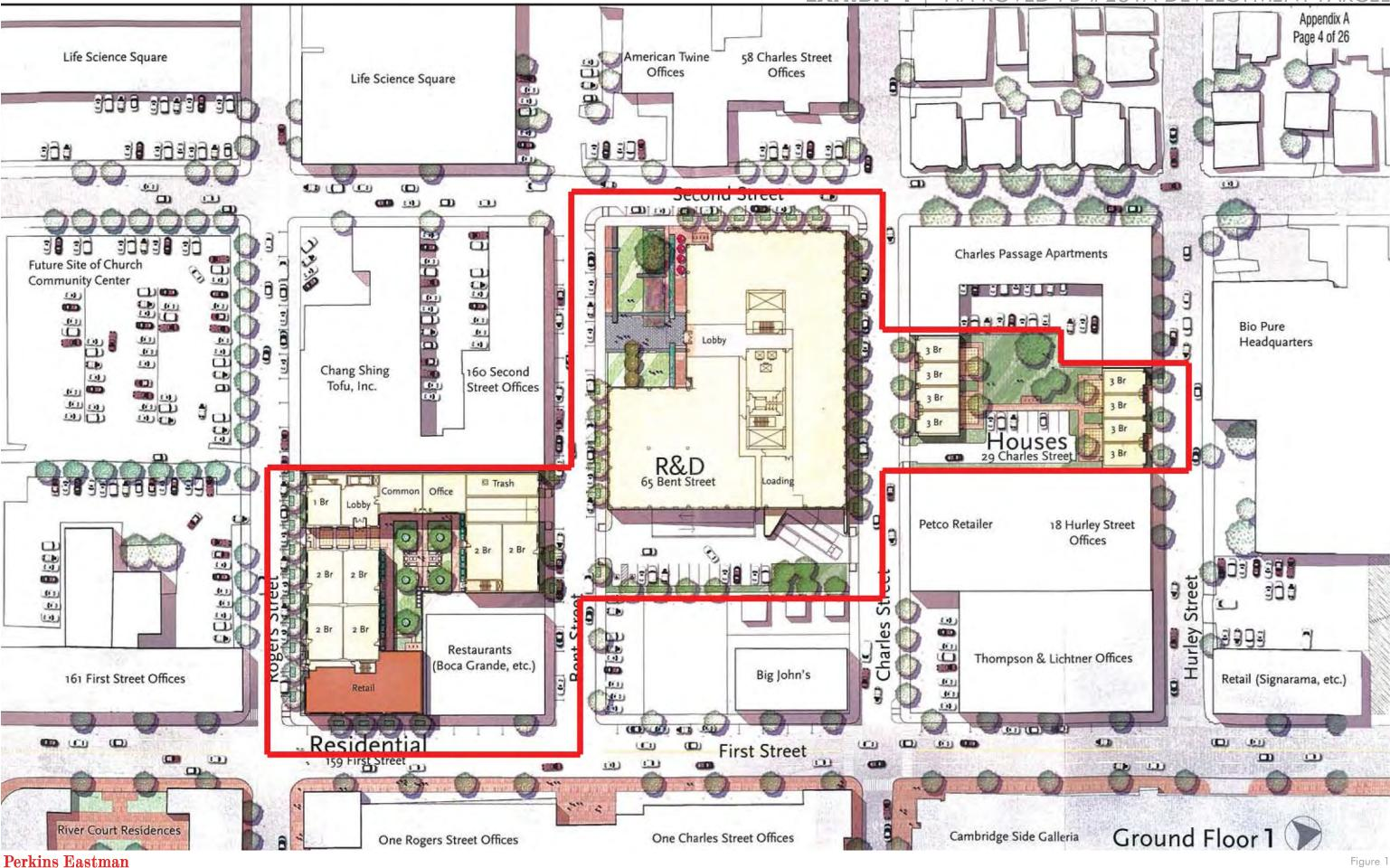
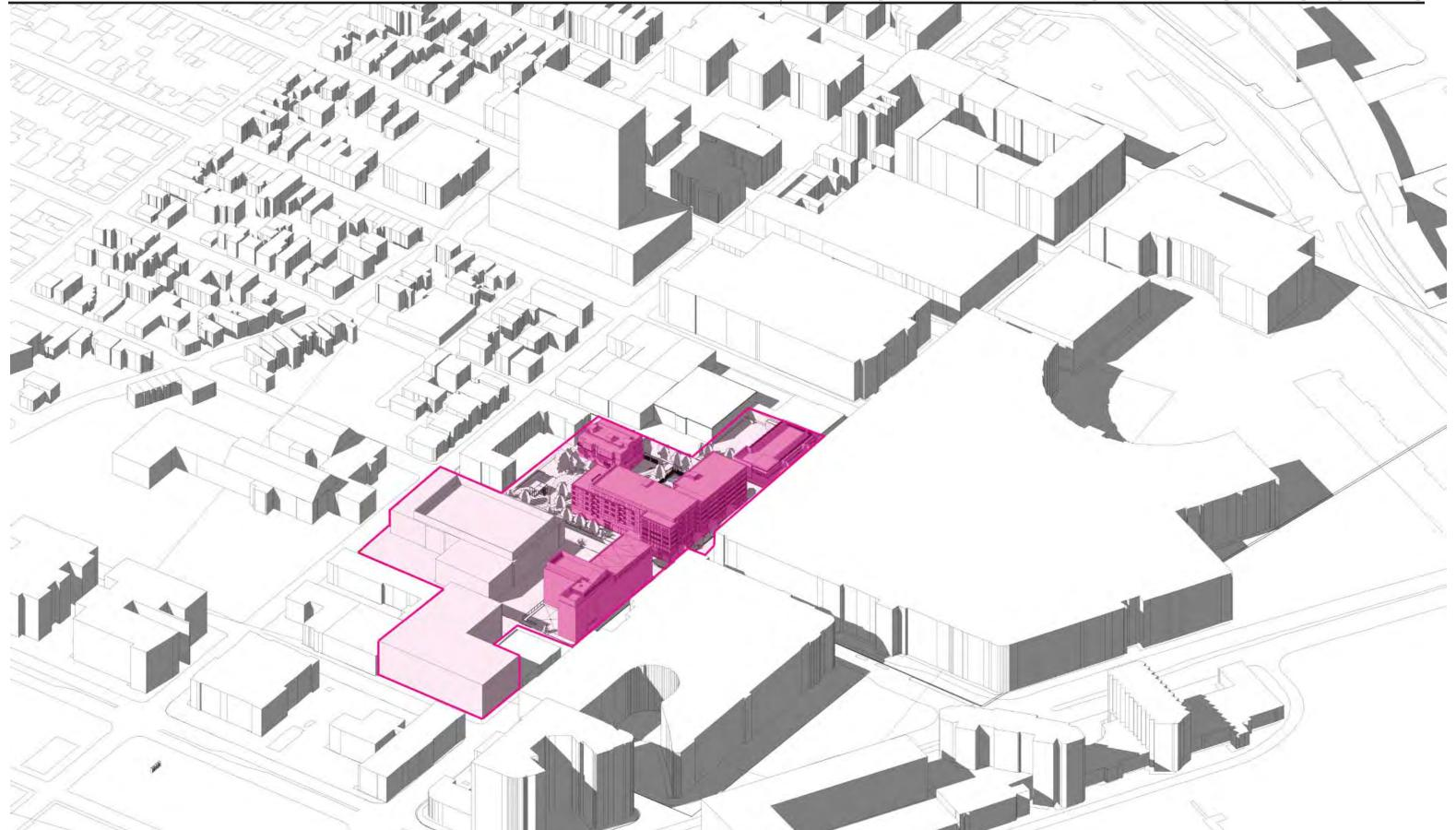


Figure 1

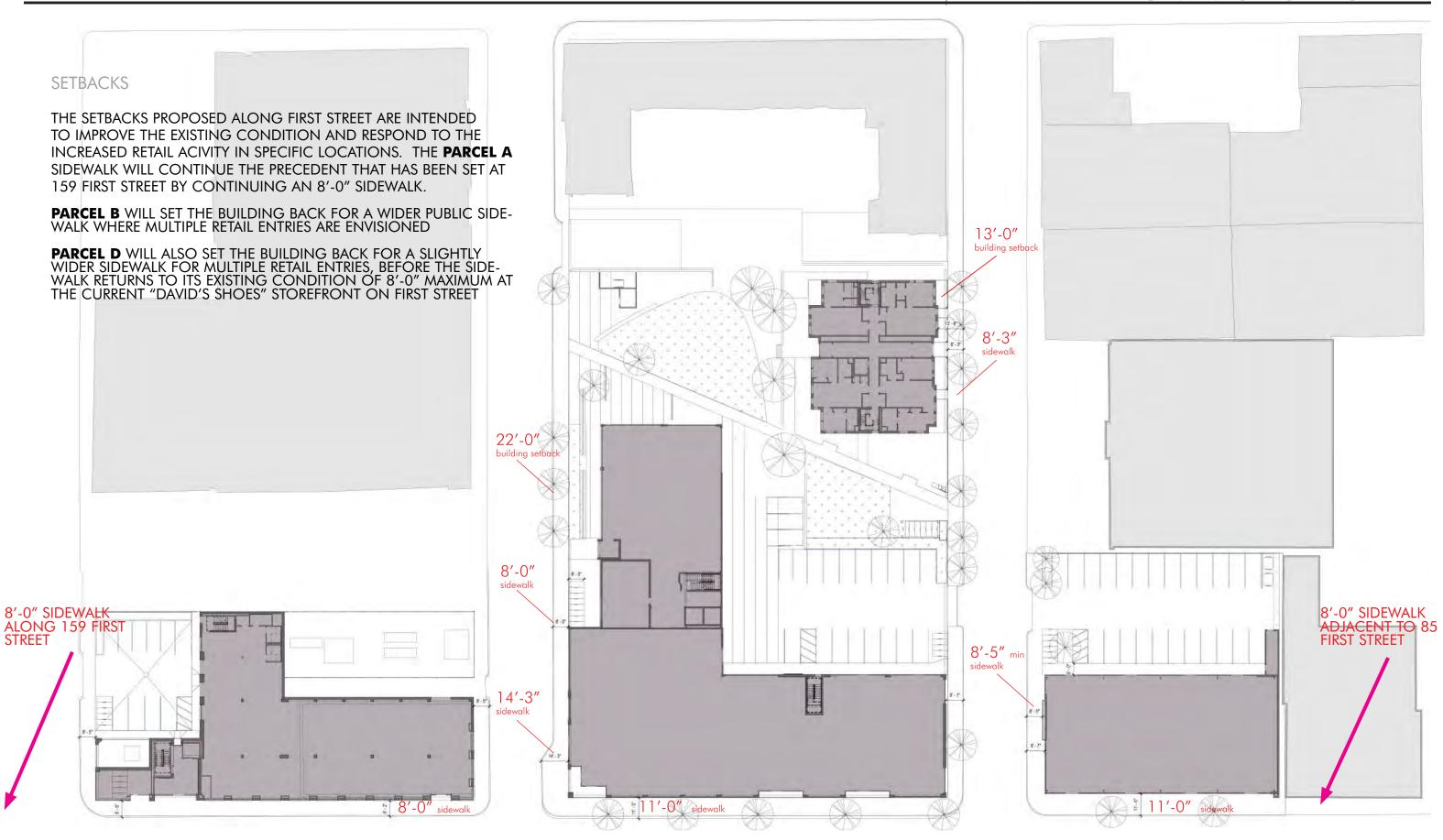


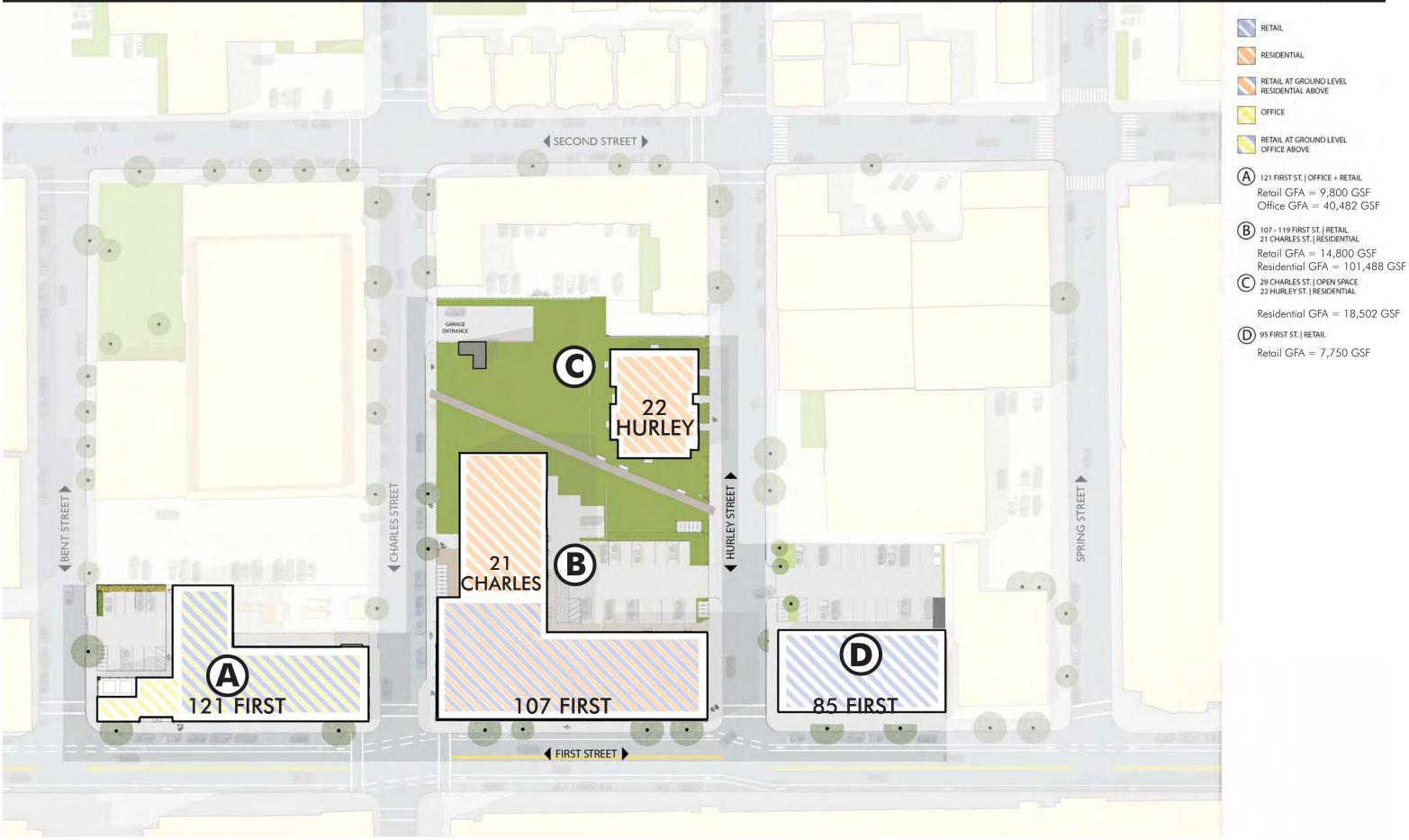
Perkins Eastman

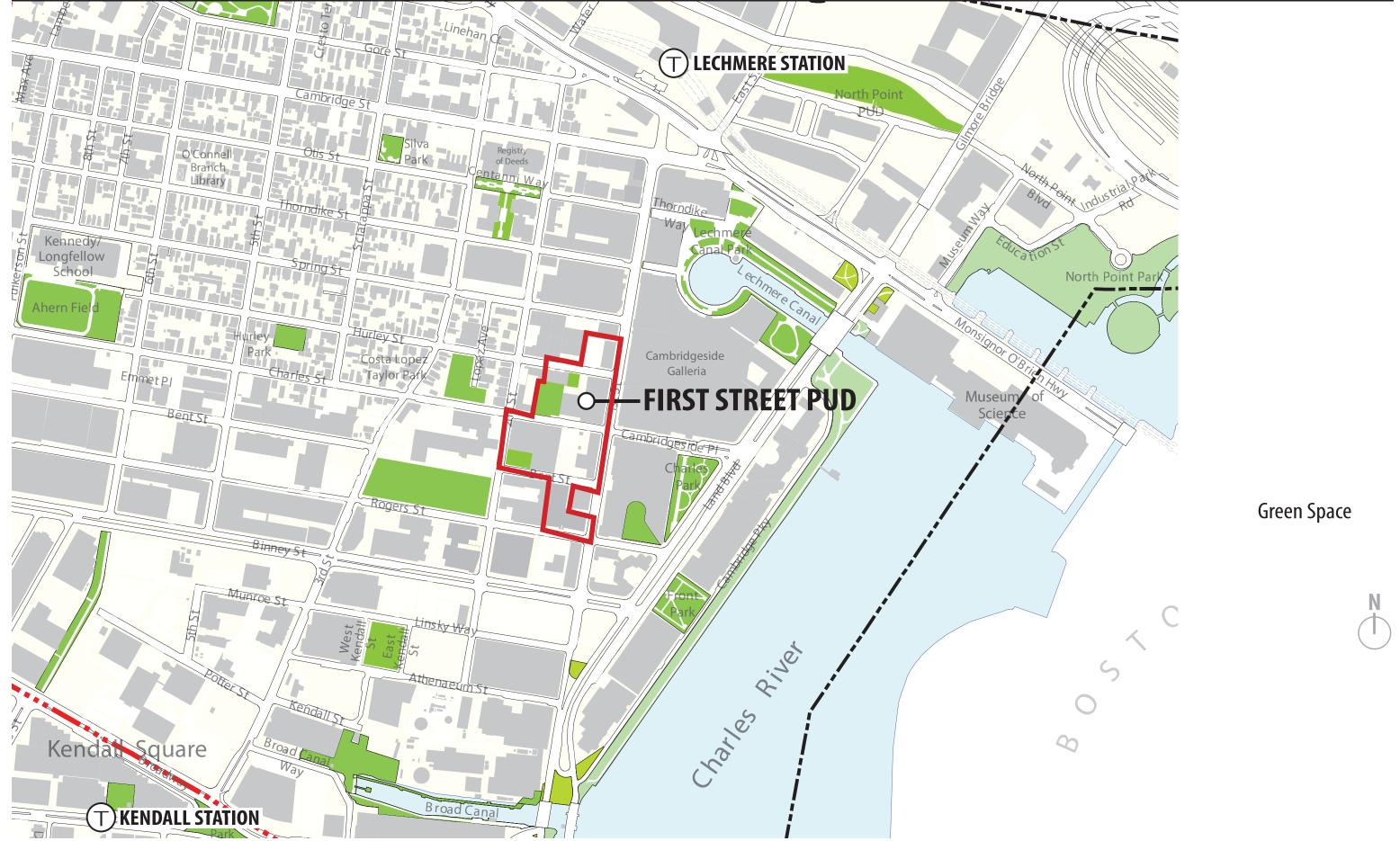
Figure 4

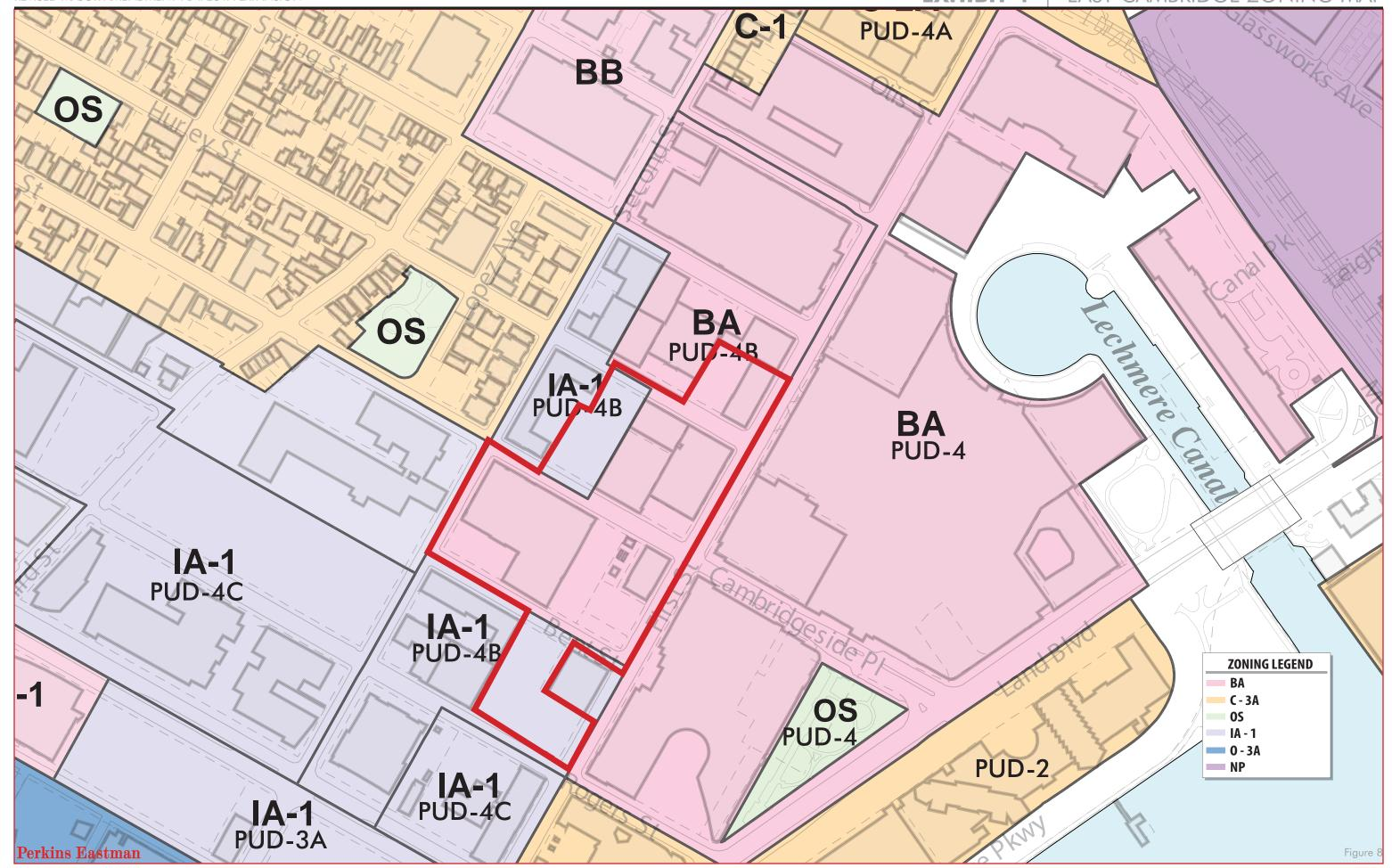


Perkins Eastman





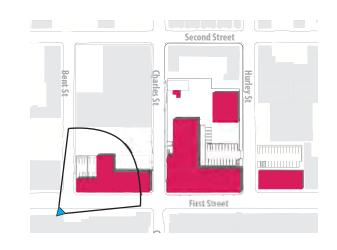














REVISED MAJOR AMENDMENT PB #231A EXPANSION EXHIBIT 6 | PARCEL A | EXISTING CONDITIONS AT CHARLES STREET CORNER


















EXHIBIT 6 | PARCEL B | EXISTING CONDITIONS CHARLES STREET TOWARDS FIRST STREET









