

The Residences at 130 Cambridge Park Drive

Volume 2: Special Permit Application

The McKinnon Company on behalf of BRE/CPD, LLC // Cambridge, MA // 21 February 2013





ARROWSTREET

Architecture
Urban Design
Planning
Graphics and Interiors

212 Elm Street Somerville MA 02144 617.623.5555 www.arrowstreet.com



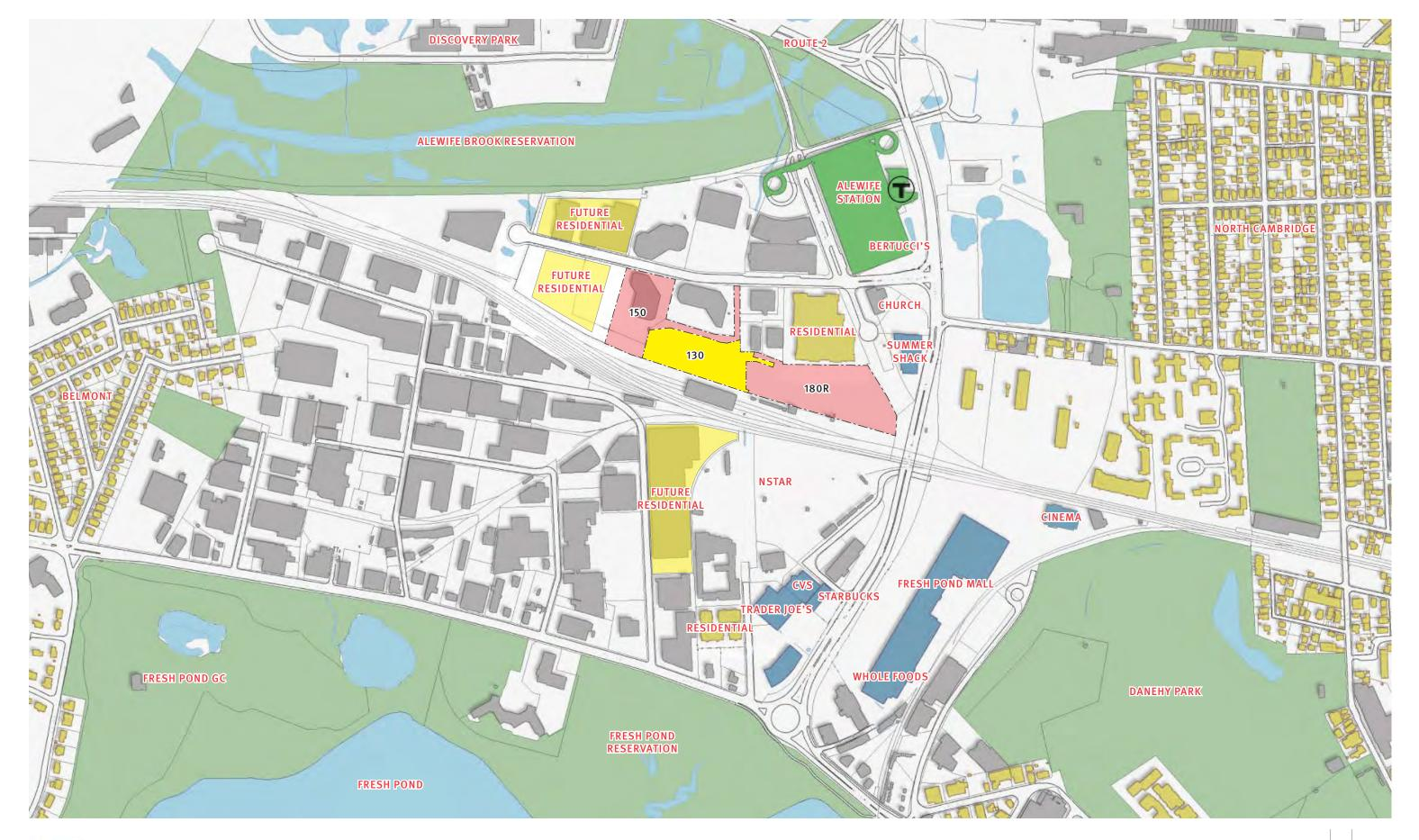




CBA Landscape Architects LLC

- SITE CONTEXT MAP 4
 - VICINITY MAP 5
- EXISTING CONDITIONS PHOTOGRAPHS 6
- EXISTING CONDITIONS PHOTOGRAPHS 7
- CURRENT VIEW FROM CAMBRIDGEPARK DRIVE 8
- PROPOSED VIEW FROM CAMBRIDGEPARK DRIVE 9
 - RENDERING FROM NORTHEAST 10
 - RENDERING FROM EAST 11
 - RENDERING FROM SOUTH 12
 - RENDERING FROM NORTH EAST 13
 - RENDERING FROM NORTH WEST 14
 - RENDERING FROM NORTH WEST 15
 - LANDSCAPE PLAN 16
 - LANDSCAPE TREE LIST 17
 - PARTIAL CONCEPT PLANT LIST 18
 - PARTIAL CONCEPT PLANT LIST 19
 - EXISTING CONDITIONS PLAN 20
 - OPEN SPACE PLAN 21
 - SITE PLAN 22
 - SUBDIVISION PLAN 23
 - SITE PLAN 24
 - GROUND FLOOR PLAN 25
 - FLOOR PLAN 02 26
 - FLOOR PLAN 03 & 04 27
 - FLOOR PLAN 05 & 06 28
 - ROOF PLAN 29
 - ELEVATIONS 30
 - ELEVATION & AERIAL VIEWS 31
 - ENLARGED ELEVATIONS WITH MATERIALS 32
 - ENLARGED ELEVATIONS WITH MATERIALS 33
 - GARAGE PLANS 34
 - GARAGE ELEVATIONS & AERIAL 35











































CURRENT VIEW FROM CAMBRIDGEPARK DRIVE

SPECIAL PERMIT APPLICATION // 21 February 2013





10 RENDERING FROM NORTH EAST









RENDERING FROM NORTH WEST

SPECIAL PERMIT APPLICATION // 21 February 2013

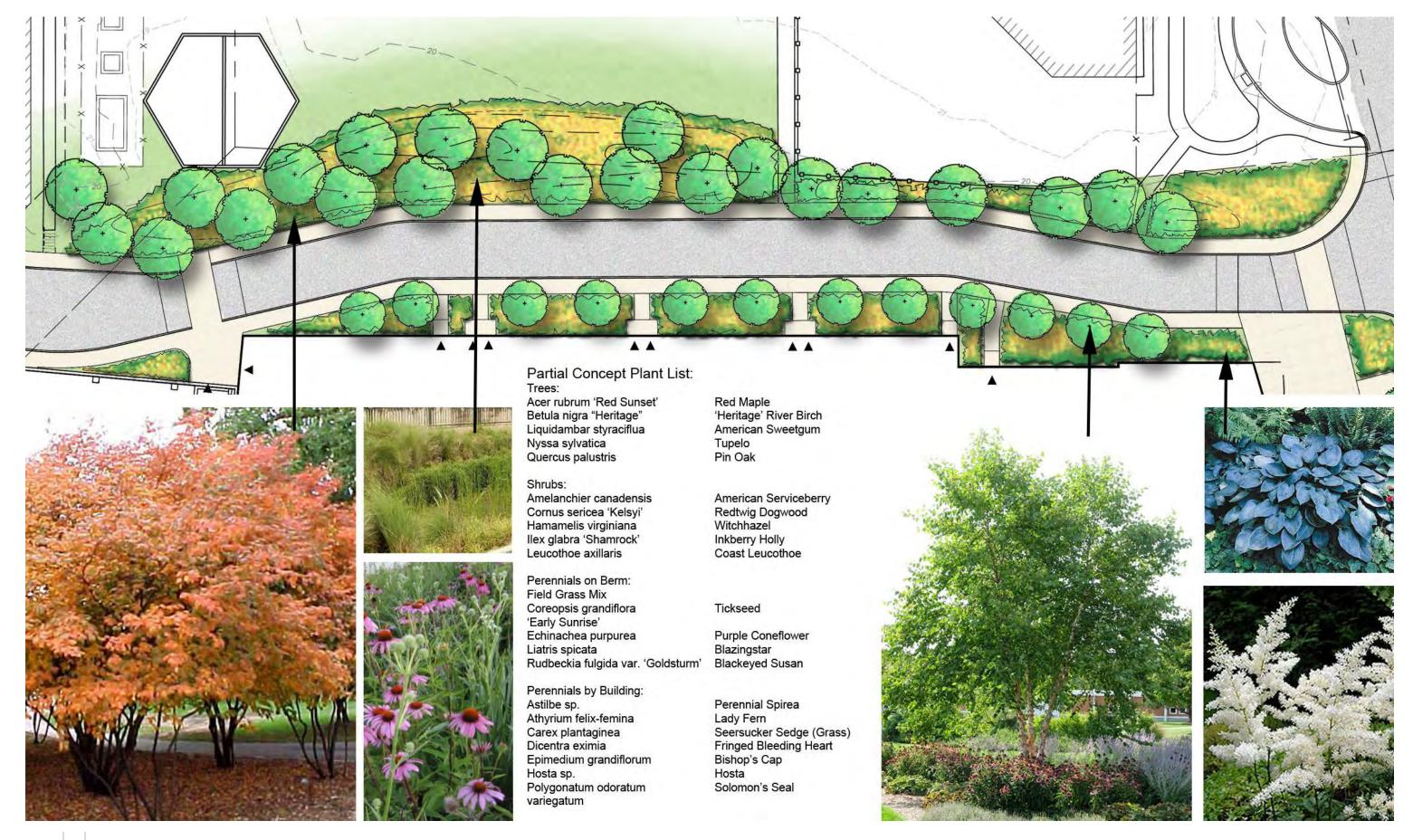












Partial Concept Plant List:

Acer rubrum 'Red Sunset' Betula nigra "Heritage"

Red Maple 'Heritage' River Birch

Shrubs:

Amelanchier canadensis Clethra alnifolia 'Hummingbird' Hydrangea quercifolia llex verticillata 'Sparkleberry'

Itea virginica Field Grass/Perennials Mix:

Field Grass Coreopsis grandiflora 'Early Sunrise' Echinacea purpurea Liatris spicata

Rudbeckia fulgida var. 'Goldsturm'

Grasses by Building/Island: Carex plantaginea Chasmanthium latifolia Deschampsia cespitosa Panicum virgatum 'Squaw'

American Serviceberry Summersweet

Oakleaf Hydrangea Winterberry Holly Sweetspire

Tickseed

Purple Coneflower Blazingstar Blackeyed Susan

Seersucker Sedge (Grass) Northern Sea Oats Tufted Hair Grass Switch Grass















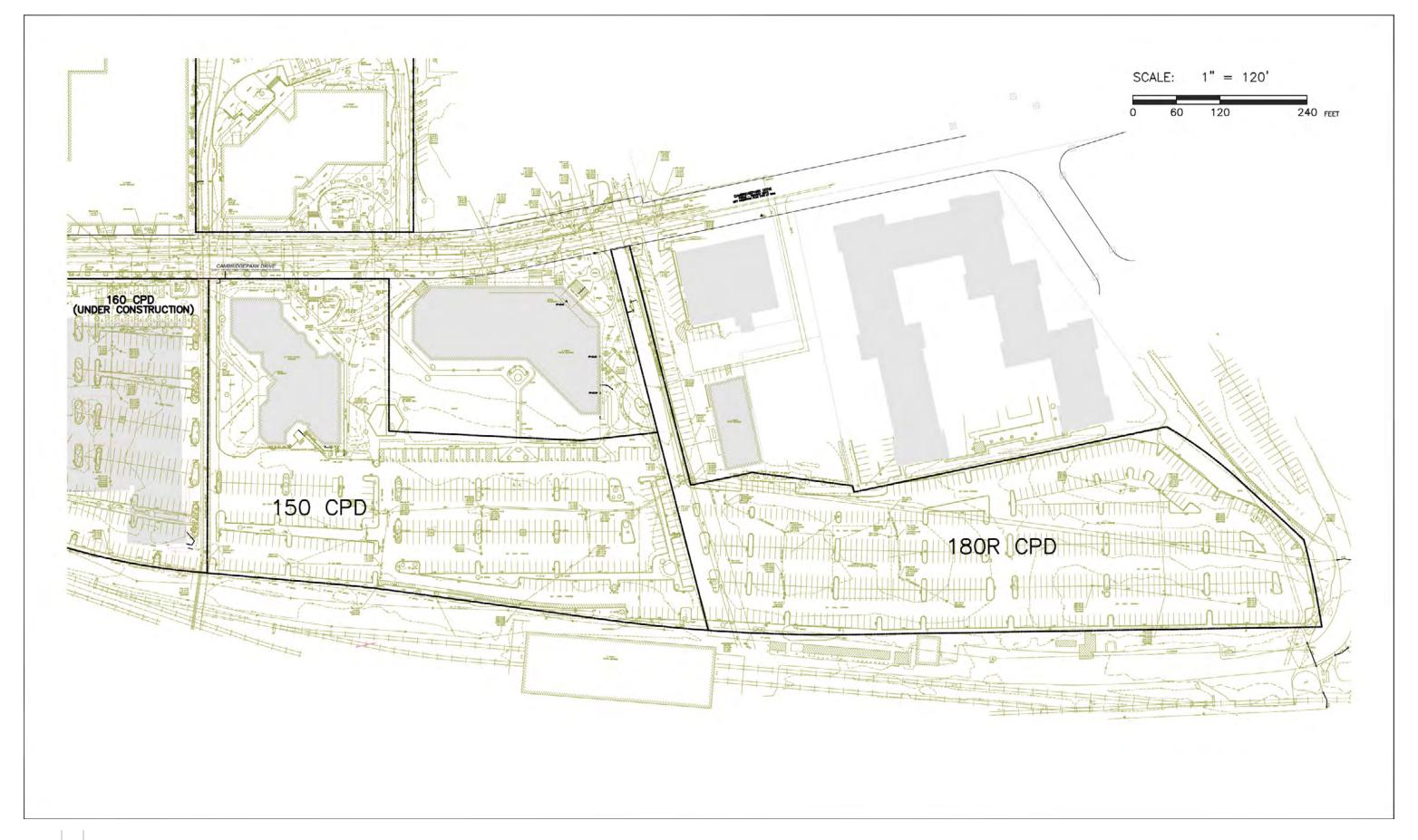


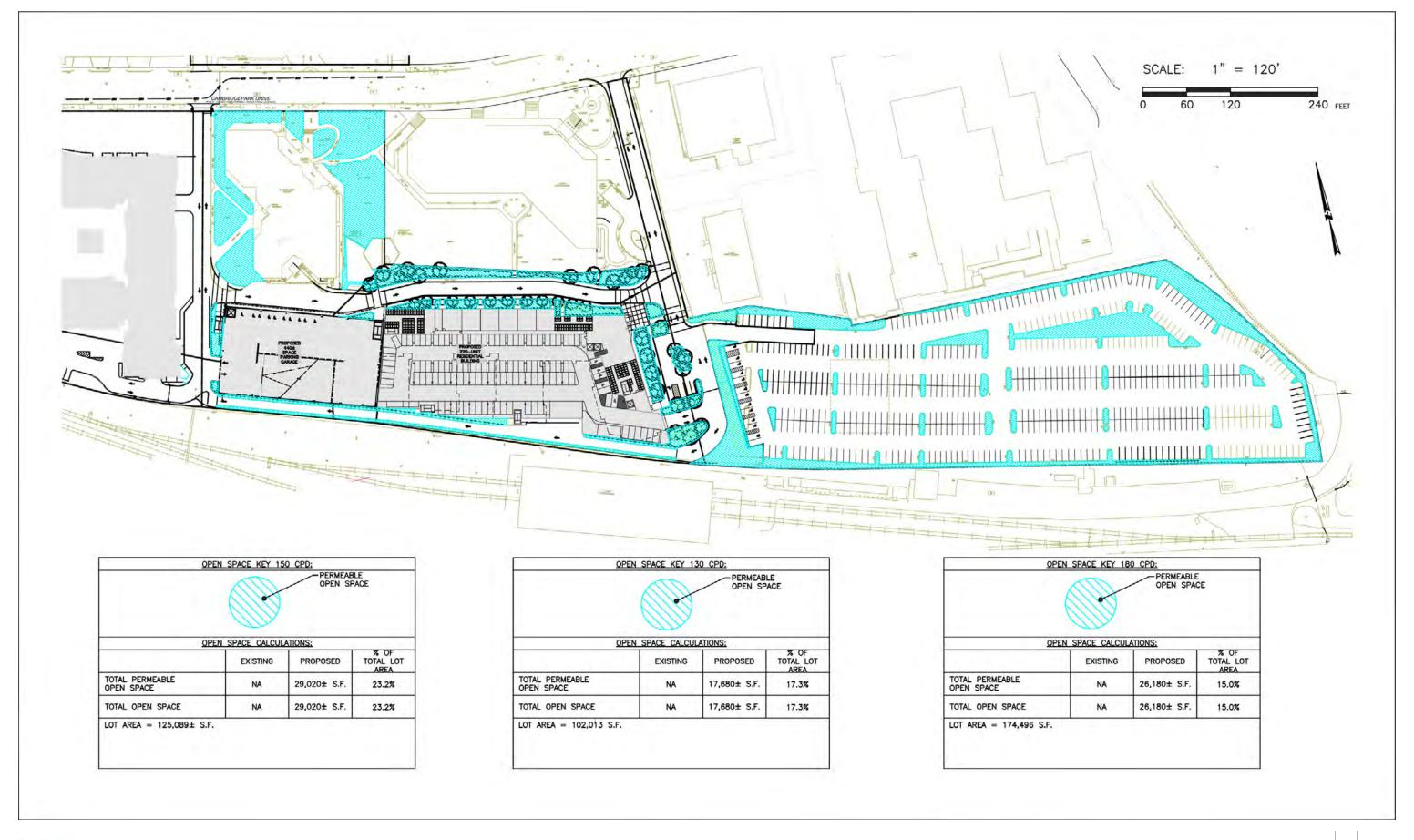






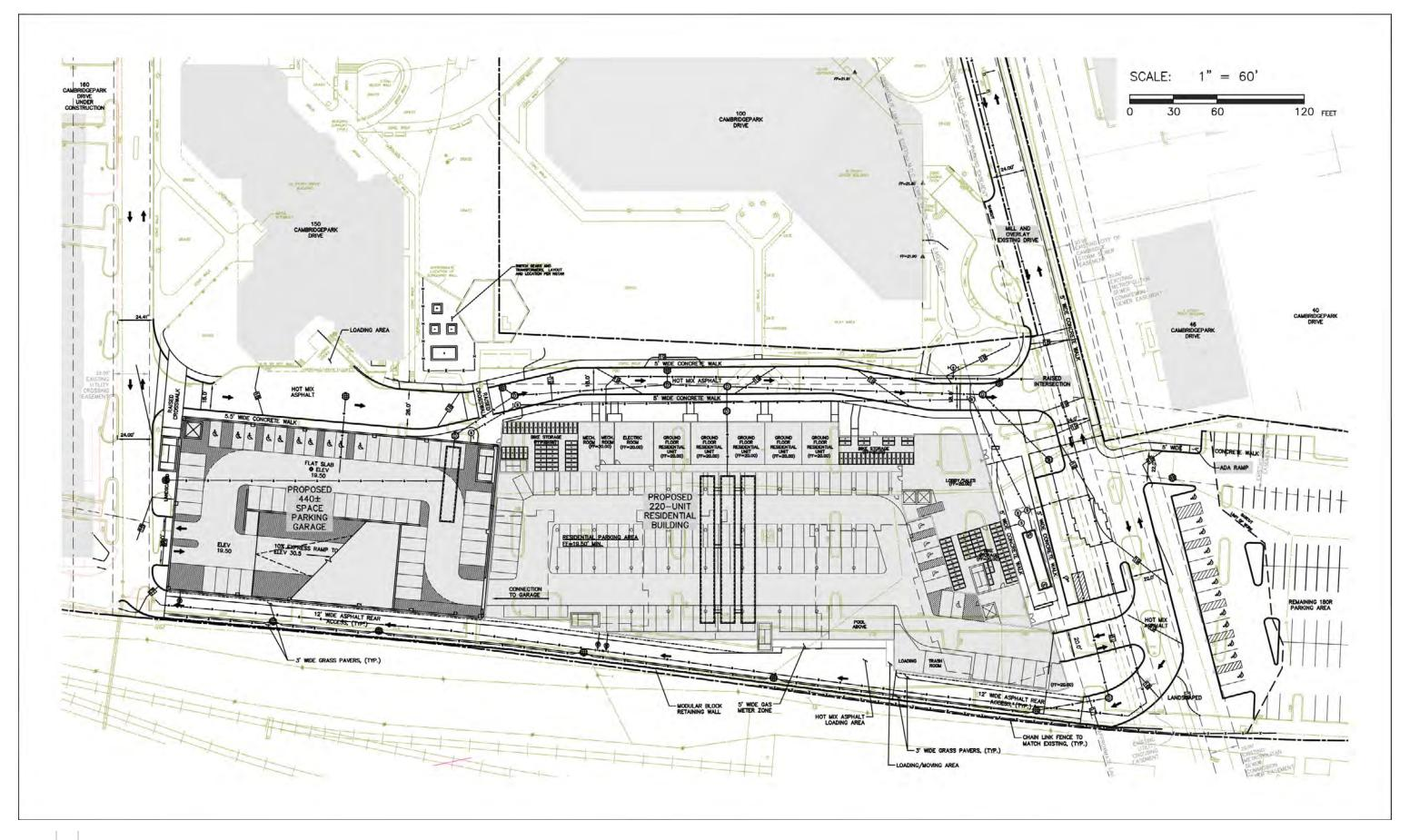


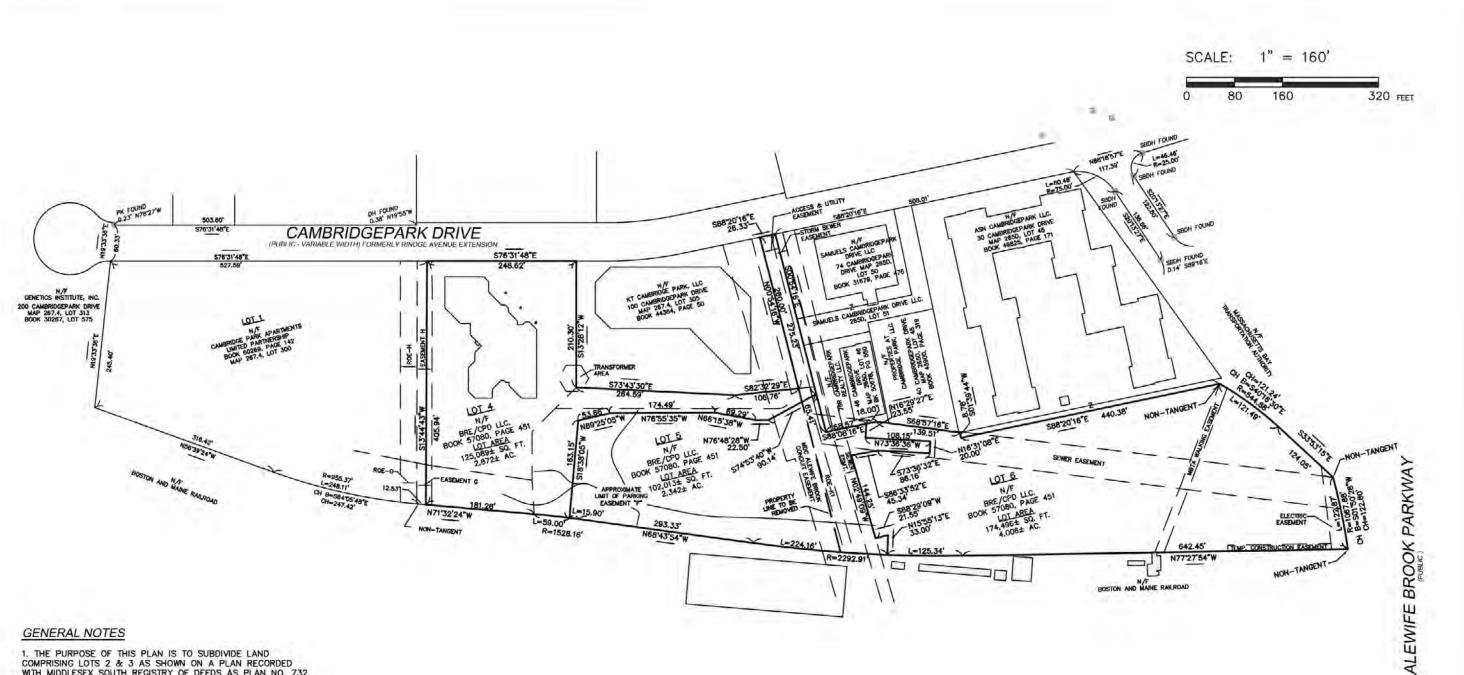












GENERAL NOTES

- 1. THE PURPOSE OF THIS PLAN IS TO SUBDIVIDE LAND COMPRISING LOTS 2 & 3 AS SHOWN ON A PLAN RECORDED WITH MIDDLESEX SOUTH REGISTRY OF DEEDS AS PLAN NO. 732
- 2. LOTS 2 & 3 ARE SHOWN AS LOTS 306, 300, AND 299 ON CITY OF CAMBRIDGE ASSESSOR'S MAP 267.4.
- 3. THIS PLAN IS THE RESULT OF ON THE GROUND SURVEYS PERFORMED BY BSC GROUP, INC. IN FEBRUARY, 2012.
- 4. EASEMENTS ARE APPROXIMATE AS SHOWN ON 2011 ALTA/ACSM LAND TITLE SURVEY.
- 5. EXISTING CONDITIONS SHOWN ARE BASED ON CAD FILE RECEIVED FROM CLIENT AND PARTIAL FIELD UPDATE BY BSC GROUP INC. IN FEBRUARY 2012.

RECORD OWNER















UNITT	YPE	QUANTITY
MICRO	(M)	3
STUDIO) (ST)	9
ONE BE	EDROOM (1BR)	14
ONE BE	EDROOM + DEN (1BR+D)	4
TWO B	EDROOM (2BR)	11
TOTAL	SECOND FLOOR	41

PLAN FLOOR 02

SPECIAL PERMIT APPLICATION // 21 February 2013

26

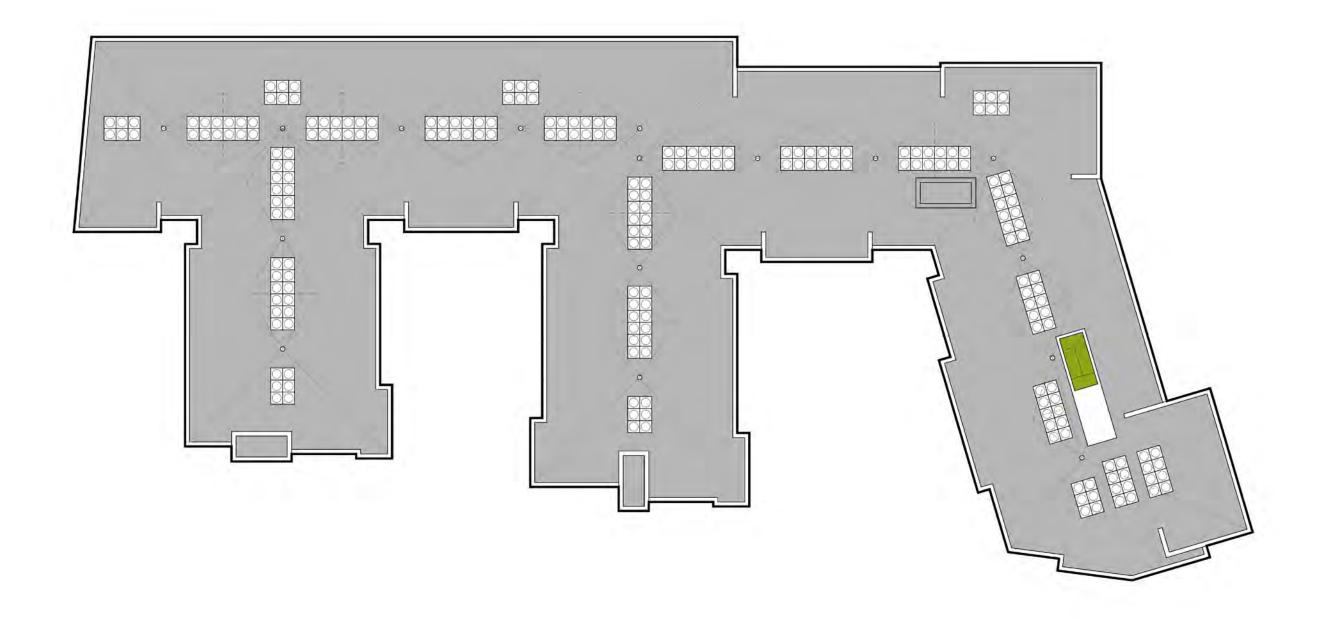


UNIT TYPE	QUANTITY
MICRO (M)	4
STUDIO (ST)	9
ONE BEDROOM (1BR)	16
ONE BEDROOM + DEN (1BR+D)	4
TWO BEDROOM (2BR)	11
TOTAL FLOOR 03 & 04	44





UNIT TYPE	QUANTITY
MICRO (M)	3
STUDIO (ST)	9
ONE BEDROOM (1BR)	15
ONE BEDROOM + DEN (1BR+D)	4
TWO BEDROOM (2BR)	12
TOTAL FLOOR 05 & 06	43







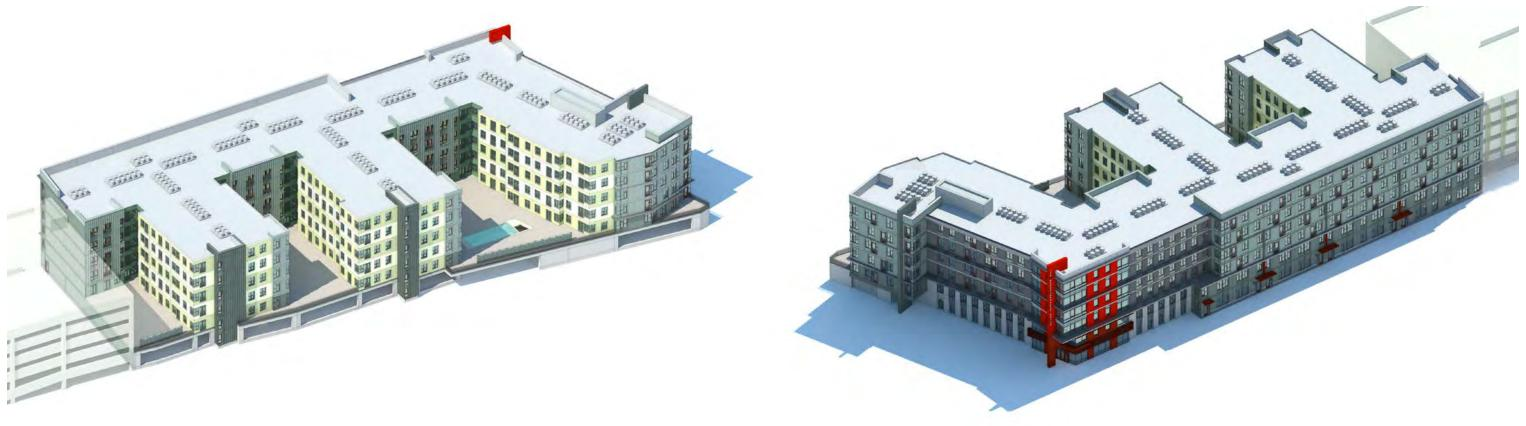
WEST ELEVATION EAST ELEVATION



NORTH ELEVATION



SOUTH ELEVATION

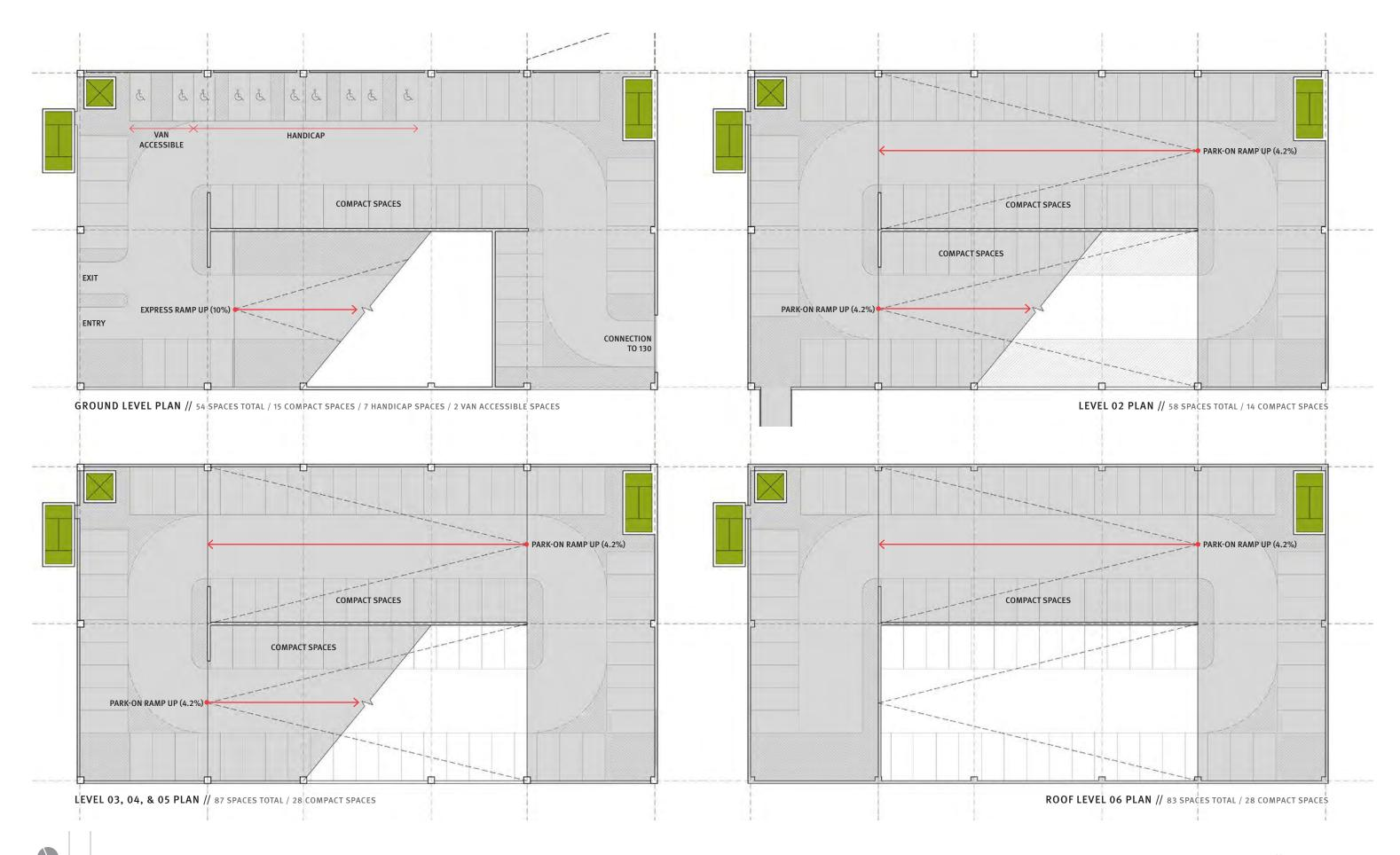


AERIAL FROM SOUTH WEST **AERIAL FROM NORTH EAST**



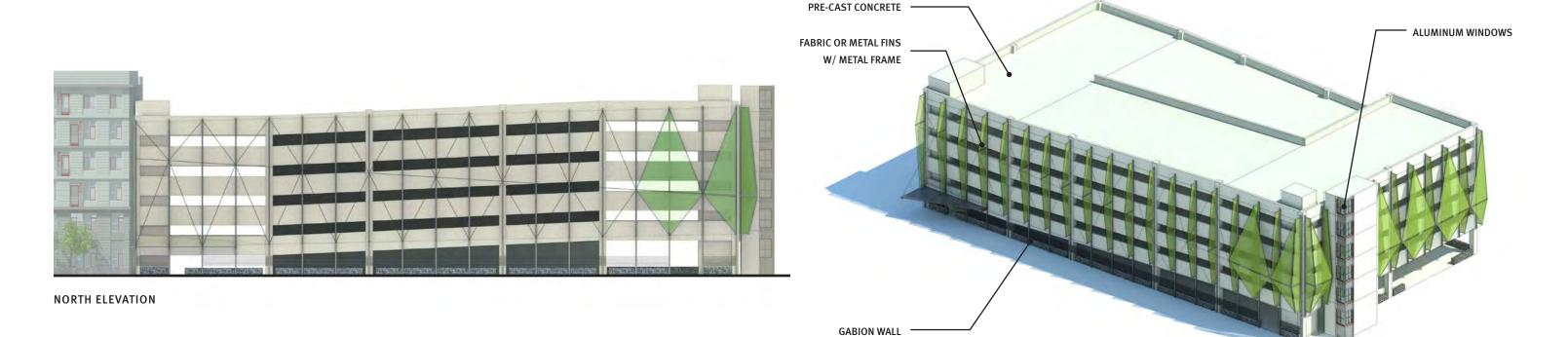








WEST ELEVATION SOUTH ELEVATION



AERIAL FROM NORTH WEST