



ACTIVE USE FRONTAGE

SERVICE FRONTAGE

78% Active Use Frontage at Major Public Streets: (Main Street, Third Street, Broad Canal Way)

51% Active Use Frontage at Secondary Street (Pedestrian passage)

Zoning does not require 75% Active Use Frontage on Third Street.

BROAD CANAL WAY (PRIVATE STREET) SERVICE FRONTAGE ON THIRD STREET DUE TO EXISTING CONDITION RETAIL RELOCATED GAS METERS FOR ONE BROADWAY AND GAS METERS FOR RESIDENTIAL TOWER WILL BE CONCEALED AND INTEGRATED INTO THE FACADE AND LANDSCAPE DESIGN DUE TO LACK OF SECONDARY STREET FRONTAGE, COMBINED PARKING AND LOADING ENTRY AND EXIT FOR RESIDENTIAL TOWER ARE OFF OF MAIN STREET OFFICE O LOBBY RETAIL

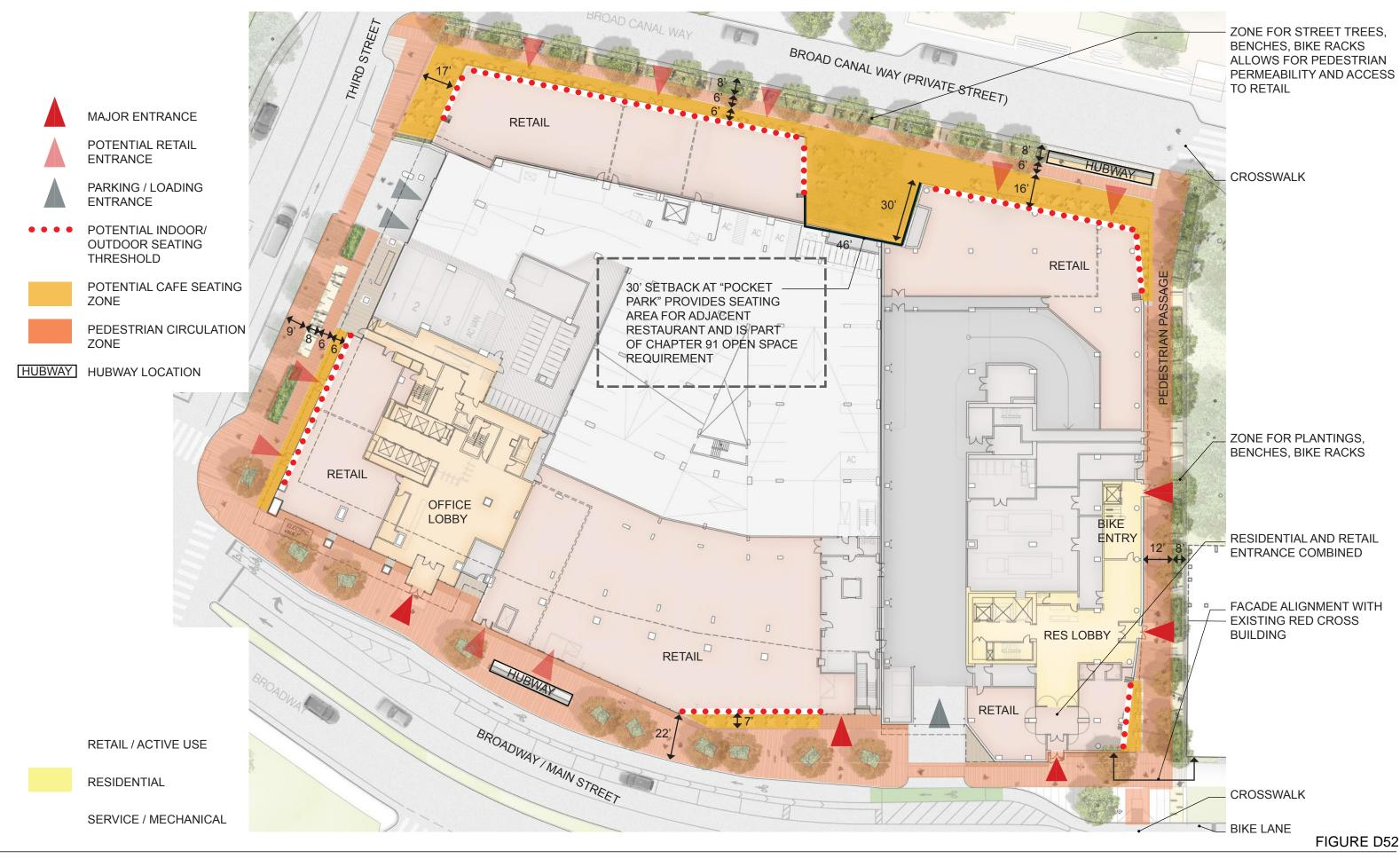
EMERGENCY EGRESS FIRE PUMP ROOM ACCESS WATER SERVICE ROOM

RETAIL / ACTIVE USE

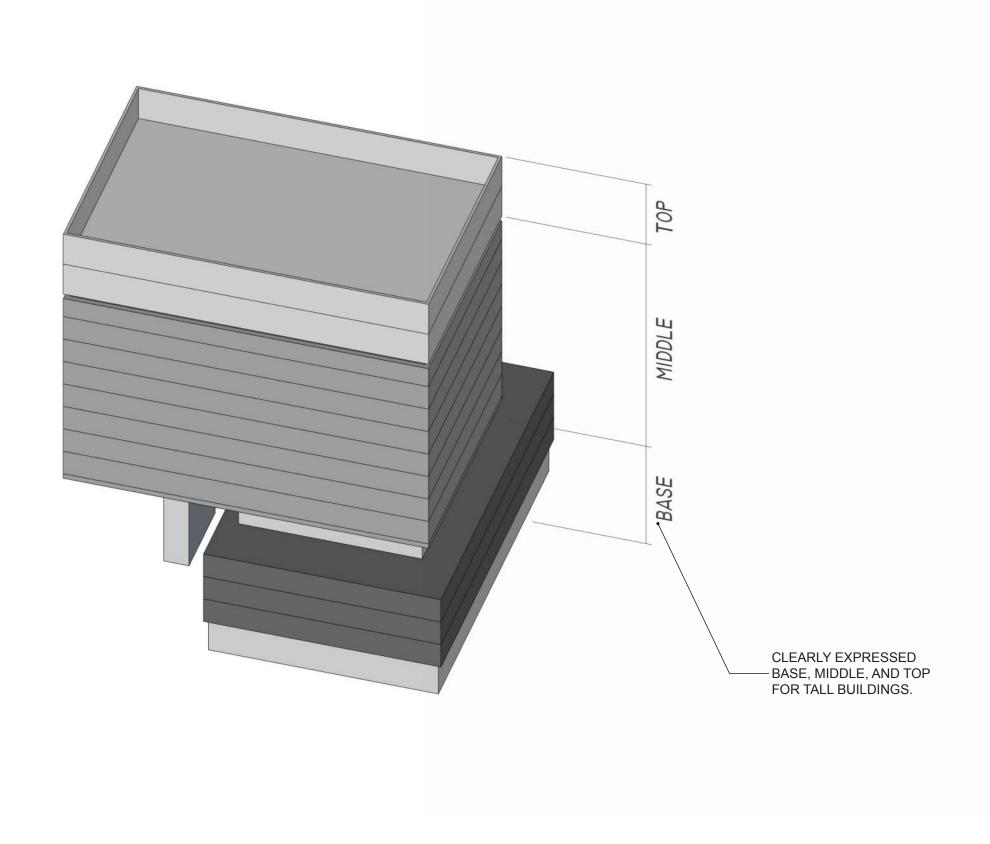


SERVICE / MECHANICAL

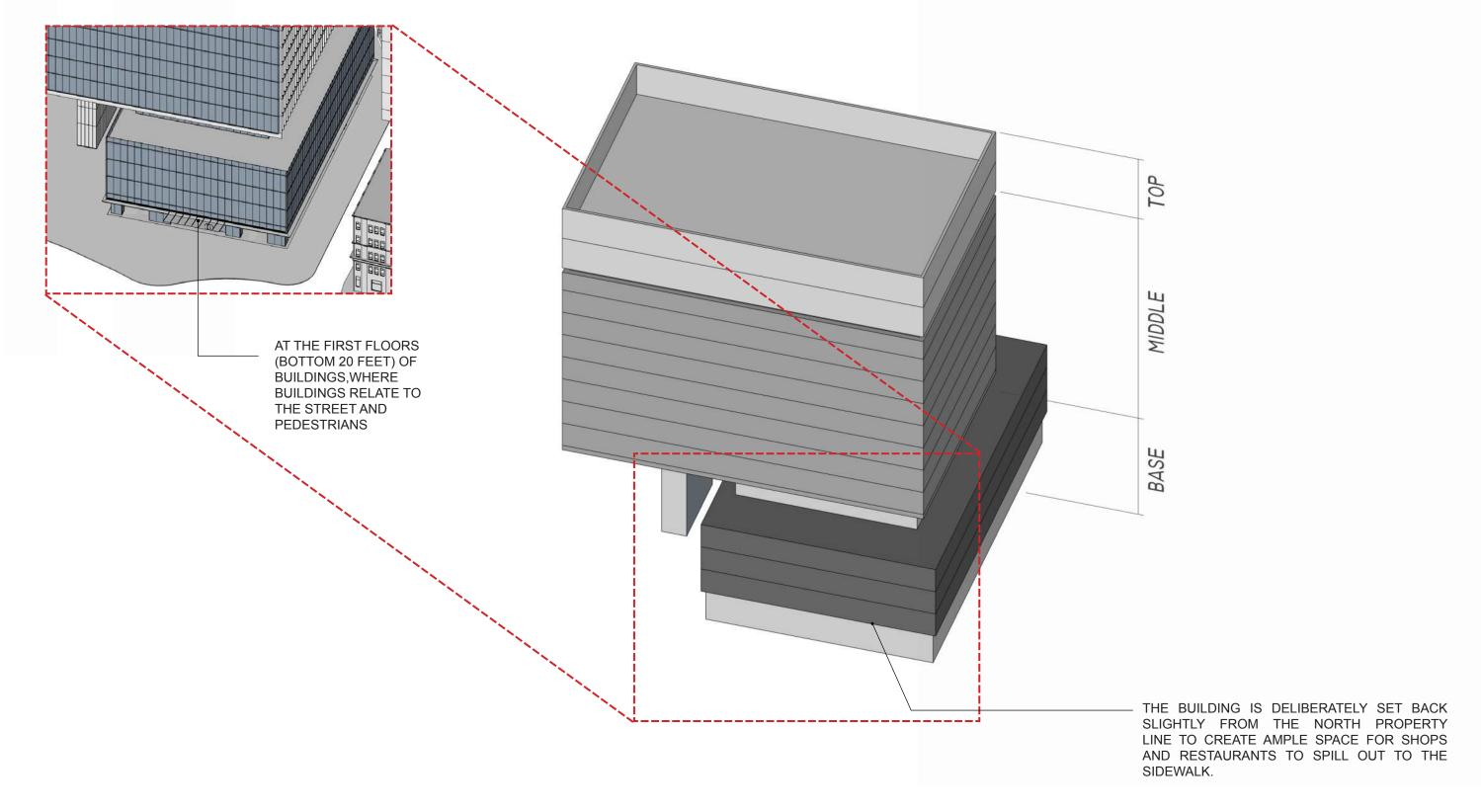




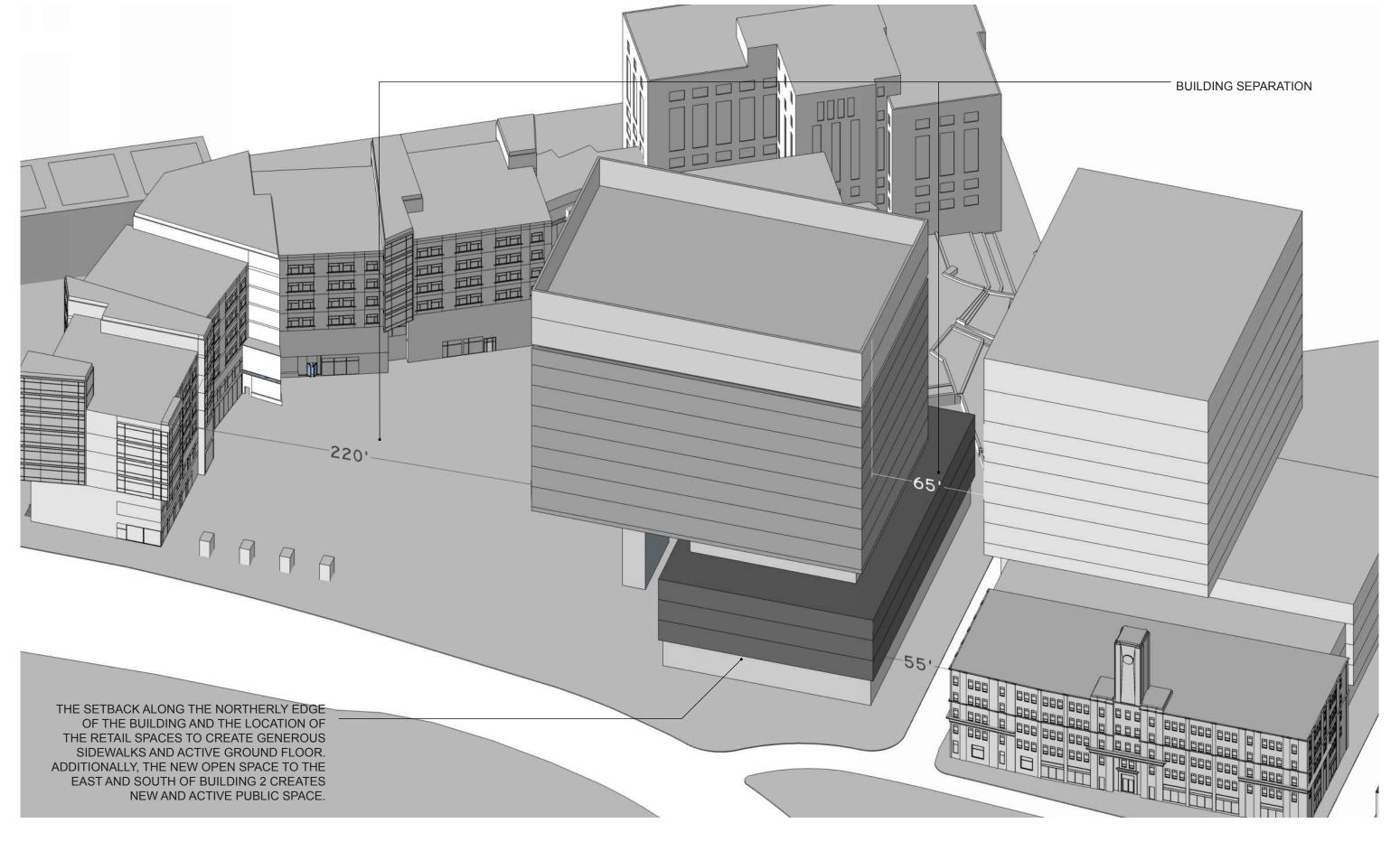




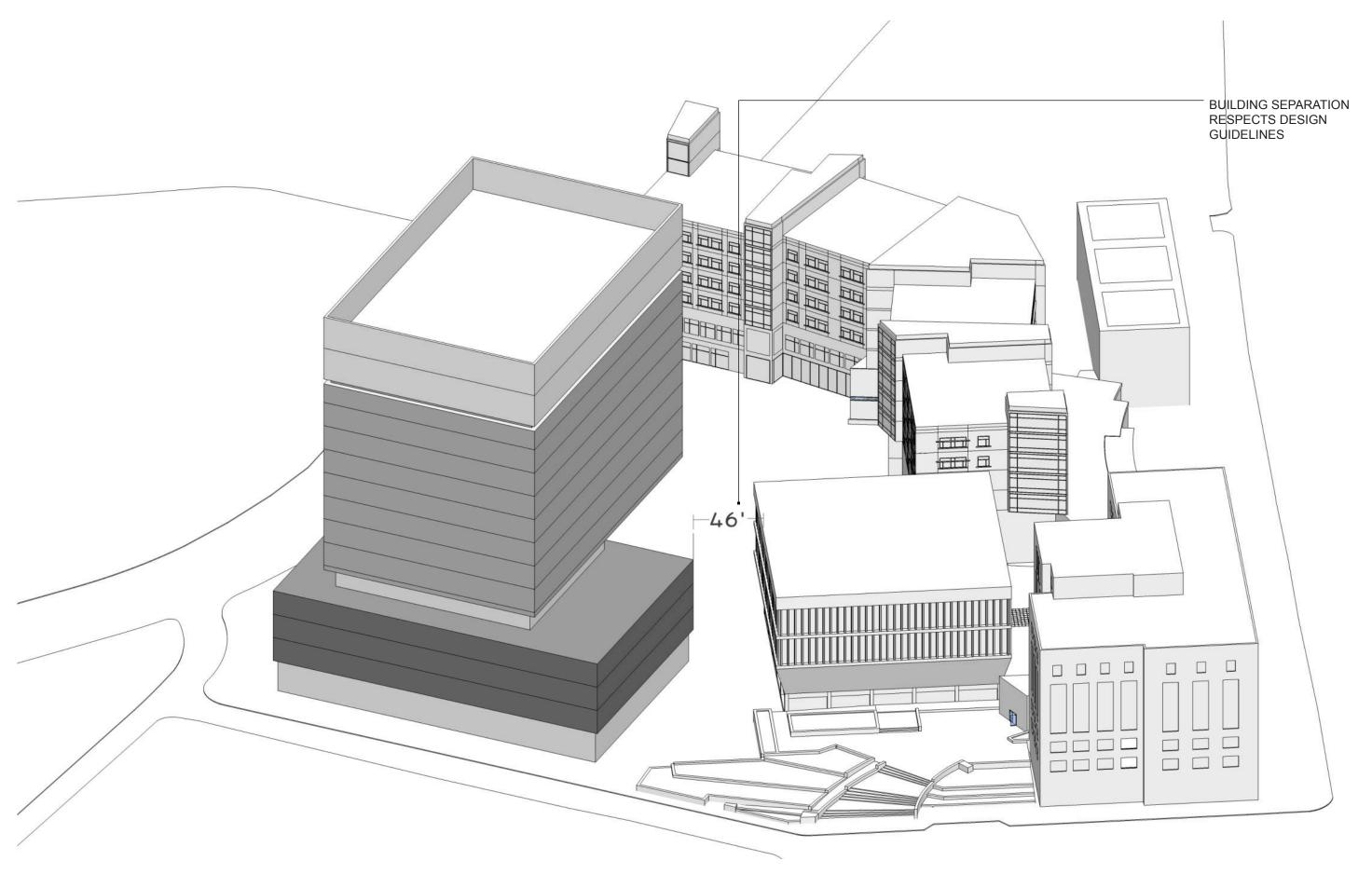






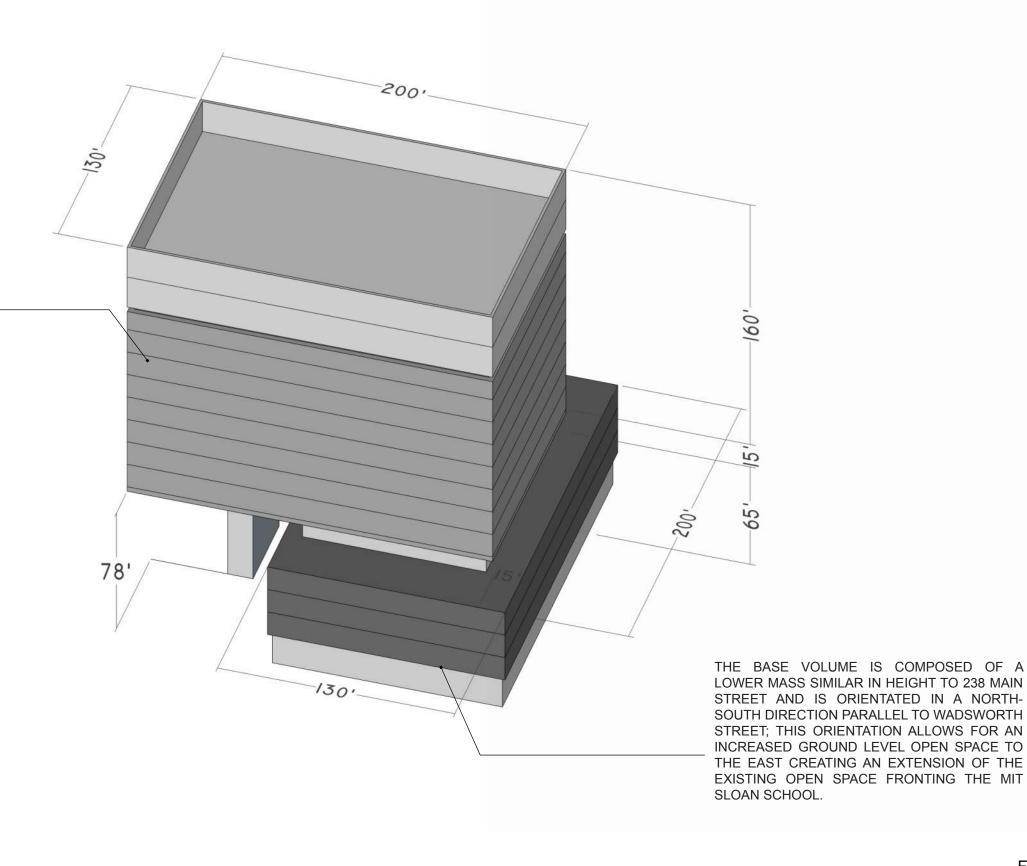








THE UPPER VOLUME IS ROTATED 90 DEGREES TO THE LOWER VOLUME ORIENTATING THE BUILDING MASS TO CONFORM TO THE PRIMARY MAIN STREET FRONTAGE. THE JUXTAPOSITION OF THE BUILDING MASSING CREATES A DYNAMIC CANTILEVER AND REDUCES THE OVERALL VISUAL IMPACT ON THE SURROUNDS. ADDITIONALLY, THE SHIFTING OF THE MASSES CREATES UNIQUE OUTDOOR SPACE ON THE ROOF OF THE LOWER MASS AND AT THE BUILDING CANTILEVER.





THE BUILDING'S BUILDING ENVELOPE WILL BE HIGH PERFORMANCE EACH OF THE BUILDINGS FACADES ADDRESS THEIR RESPECTIVE SOLAR EXPOSURES WITH THE ADDITION OF A CAREFULLY DETAILED BRISE-SOLEIL SYSTEM ON THE EAST, WEST AND SOUTH FACADES IN ORDER TO REDUCE BOTH THE HEAT GAIN AND GLARE CAUSED BY THE SUN, RESULTING IN HIGHER ENERGY EFFICIENCY AND SUPERIOR INTERNAL WORKING ENVIRONMENT.



ACTIVE USE FRONTAGE

SERVICE FRONTAGE

73% Active Use Frontage at Major Public Streets: (Main Street, Wadsworth Street)

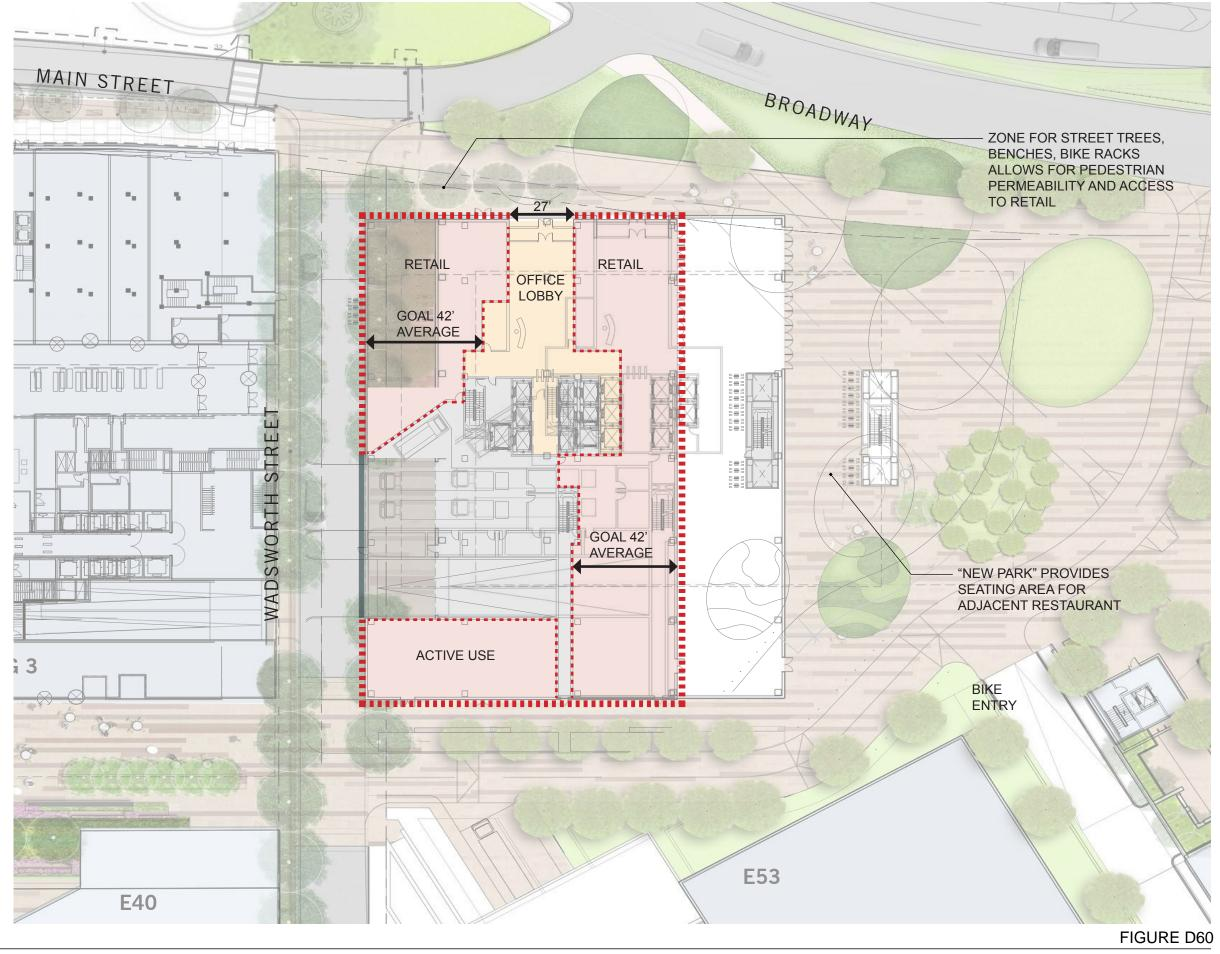
98% Active Use Frontage at Secondary Street (Pedestrian passage / vehicular connection to Sloan School)

 $\mathsf{RETAIL}\,/\,\mathsf{ACTIVE}\,\,\mathsf{USE}\,/\,\mathsf{MUSEUM}$ 

LAB / OFFICE COMMON SPACE

LAB / OFFICE SPACE

SERVICE / MECHANICAL





**BUILDING 2**GROUND FLOOR - USES & FACADES



MAJOR ENTRANCE



POTENTIAL RETAIL **ENTRANCE** 



PARKING / LOADING ENTRANCE



POTENTIAL INDOOR/ OUTDOOR SEATING THRESHOLD



POTENTIAL CAFE SEATING ZONE



PEDESTRIAN CIRCULATION ZONE

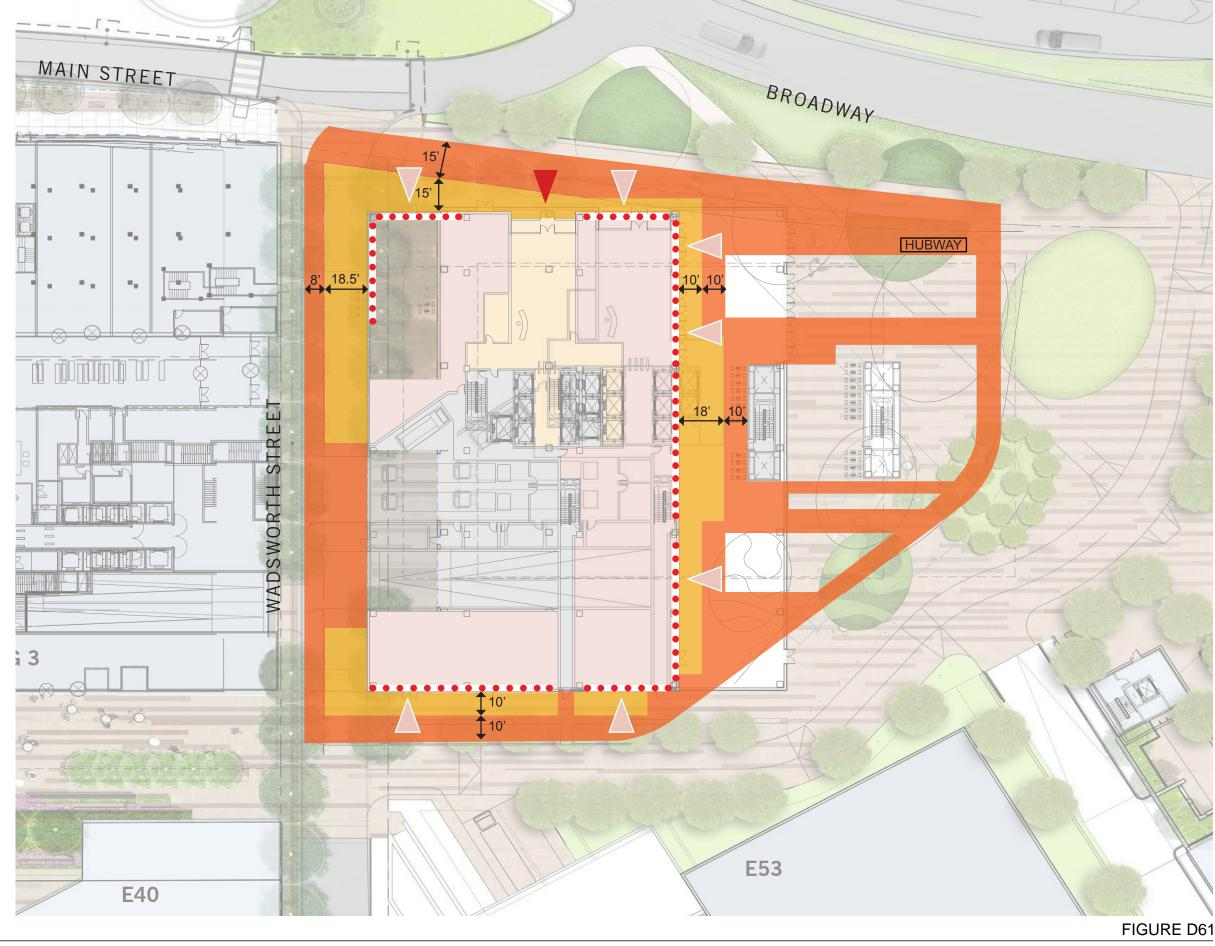
**HUBWAY** HUBWAY LOCATION



LAB / OFFICE COMMON SPACE

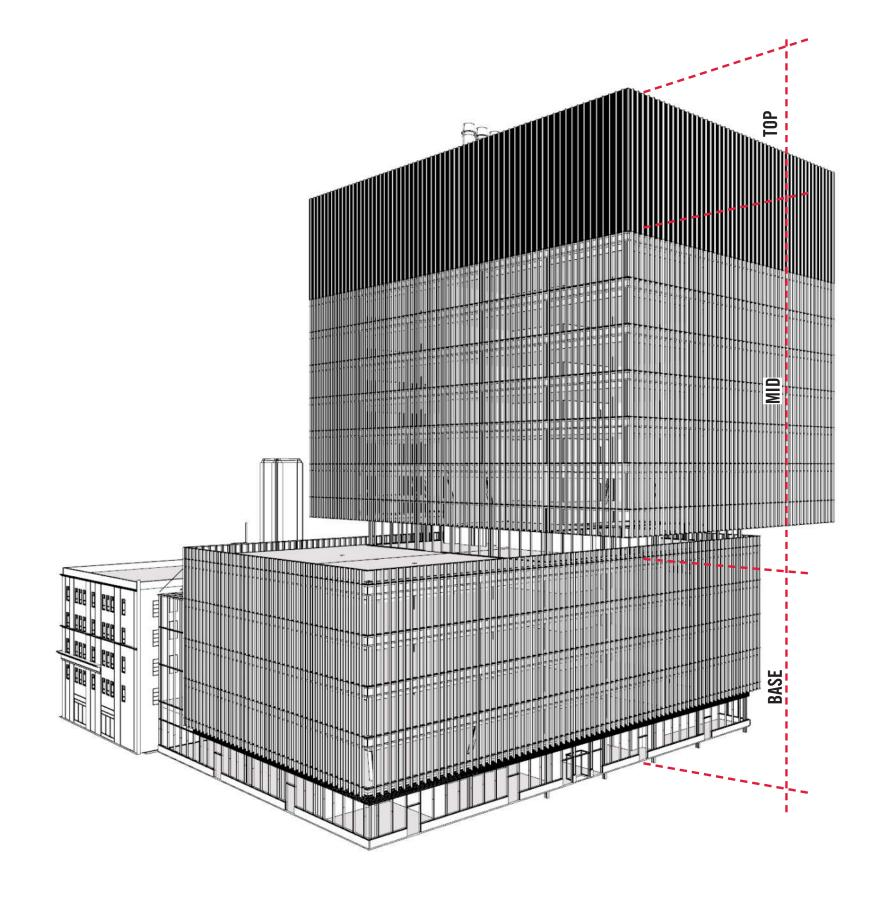
LAB / OFFICE SPACE

SERVICE / MECHANICAL



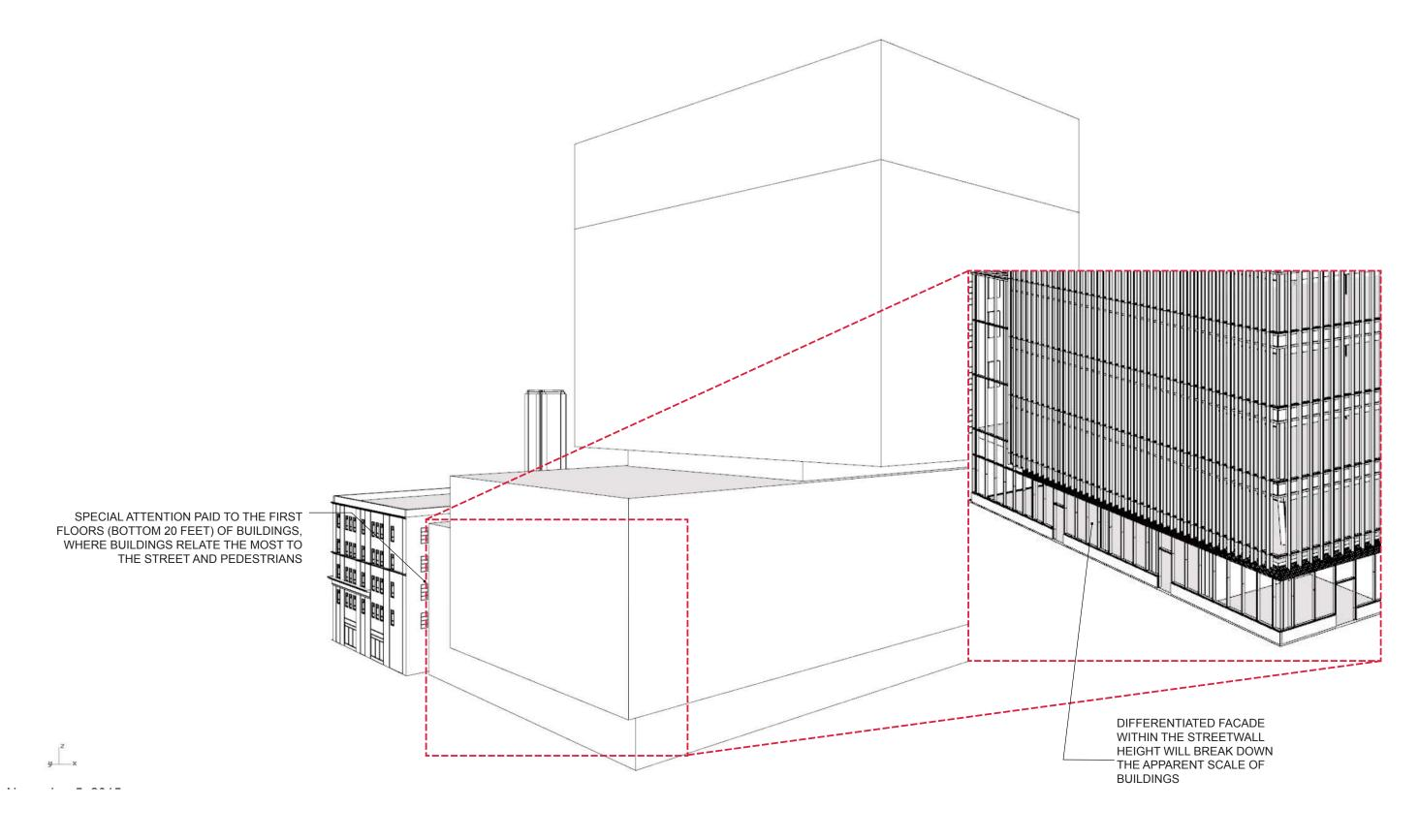







CLEARLY EXPRESSED BASE, MIDDLE, AND TOP FOR TALL BUILDINGS.

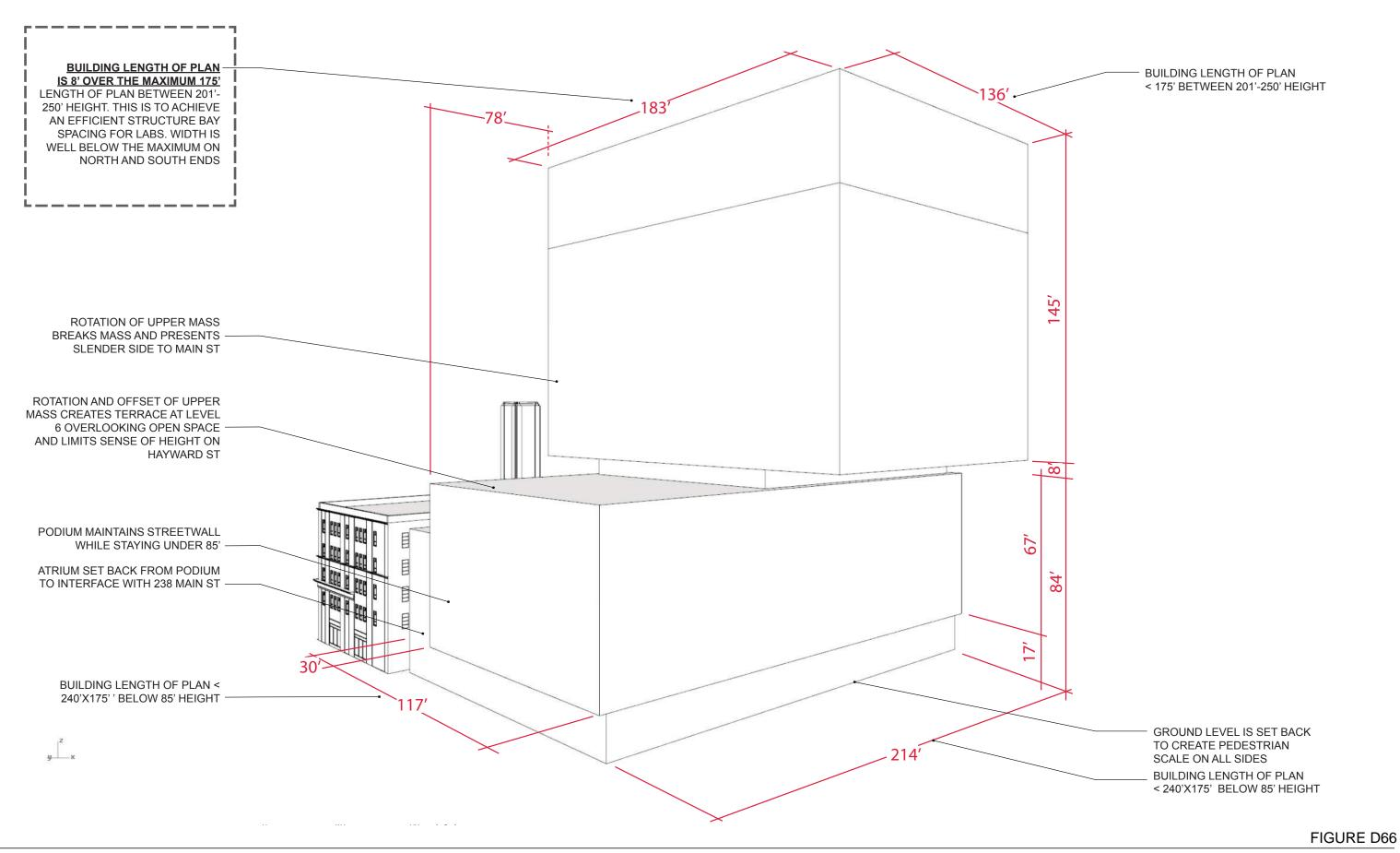
y\_\_\_x



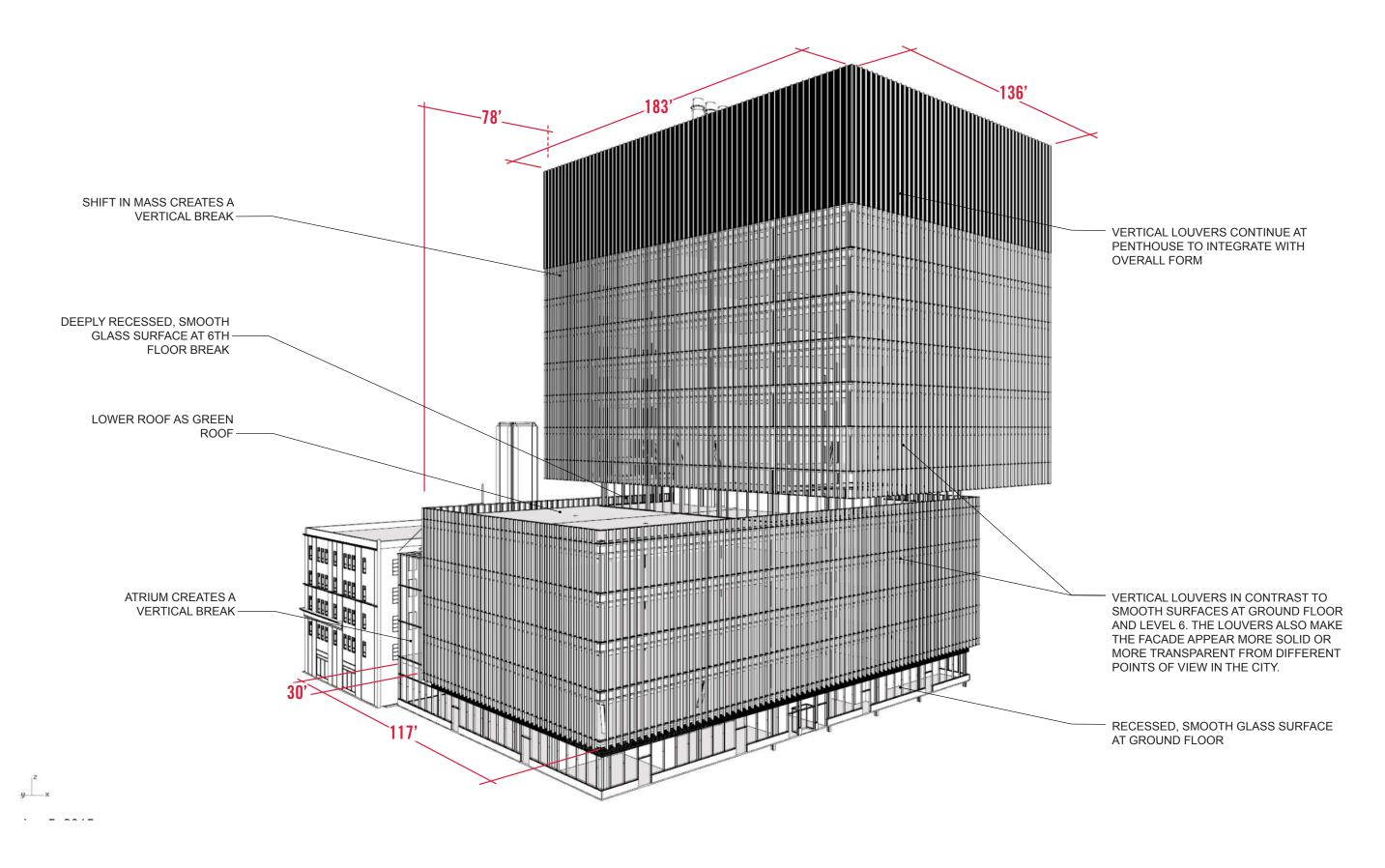
















77% Active Use Frontage at Major Public Street (Main St)

75% Active Use Frontage at Secondary Streets (Wadsworth, Hayward, and Pedestrian Passage)

MAIN STREET 77% ACTIVE USE FRONTAGE RETAIL / RETAIL / 40' **ACTIVE USES ACTIVE USES** 40' 40' WADSWORTH STREET 95% ACTIVE USE FRONTAGE 43% ACTIVE USE FRONTAGE HAYWARD STREET 40' RETAIL/ ACTIVE USES **RETAIL/ ACTIVE USES** 88% ACTIVE USE FRONTAGE PEDESTRIAN PASSAGE

RETAIL / ACTIVE USE / MUSEUM

LAB / OFFICE COMMON SPACE

LAB / OFFICE SPACE

SERVICE / MECHANICAL





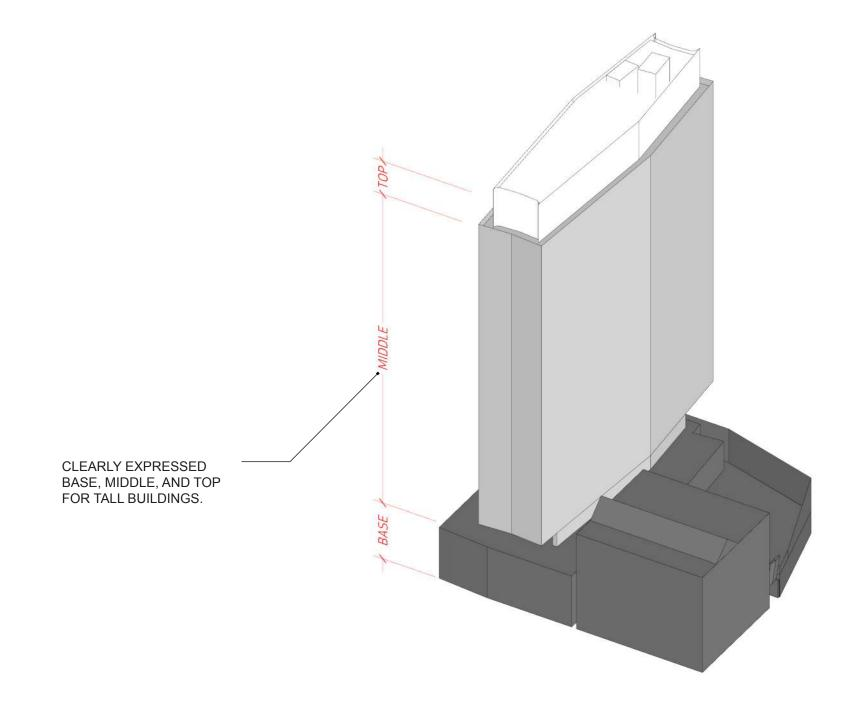
RETAIL / ACTIVE USE / MUSEUM

LAB / OFFICE COMMON SPACE

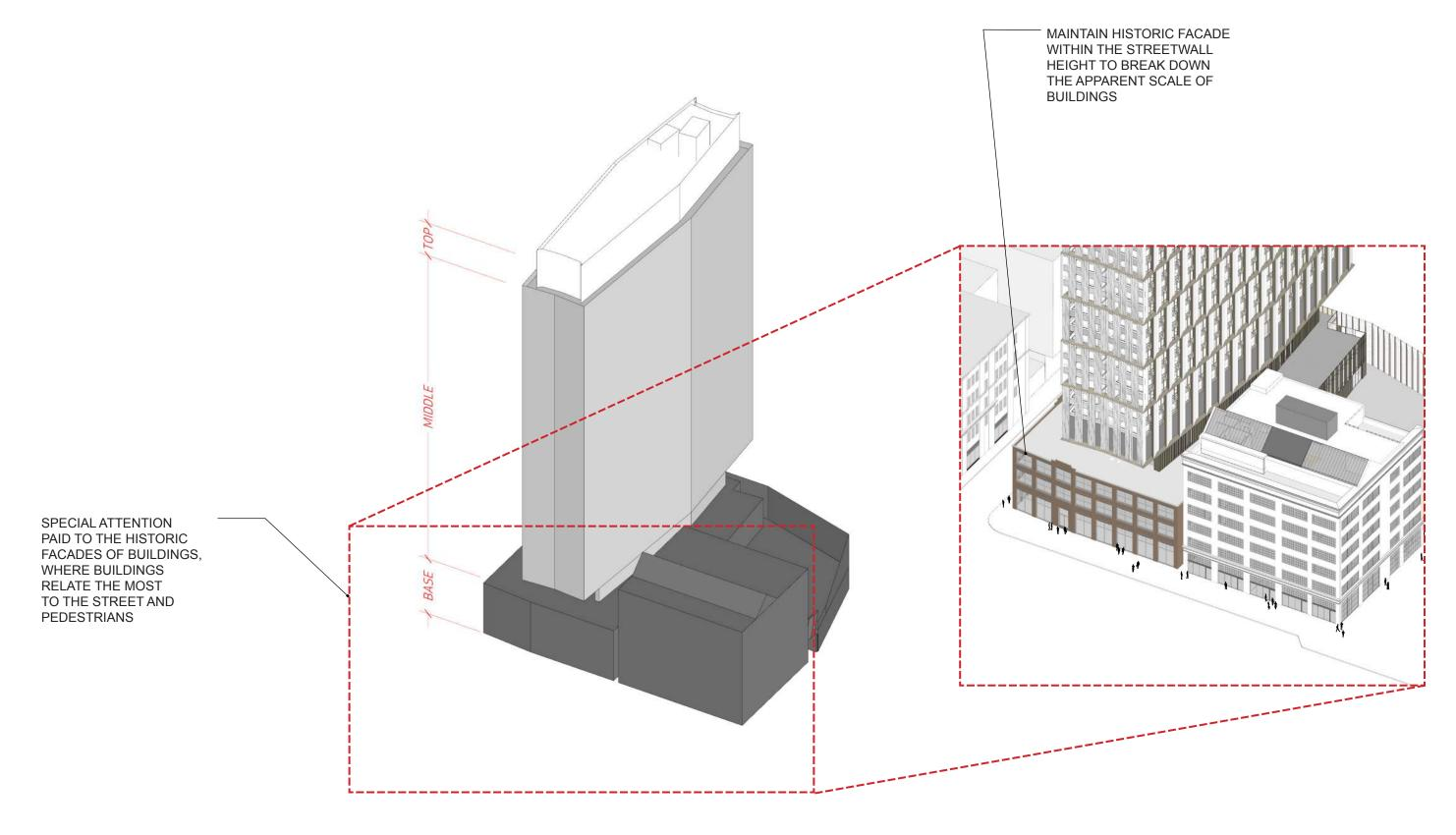
LAB / OFFICE SPACE

SERVICE / MECHANICAL

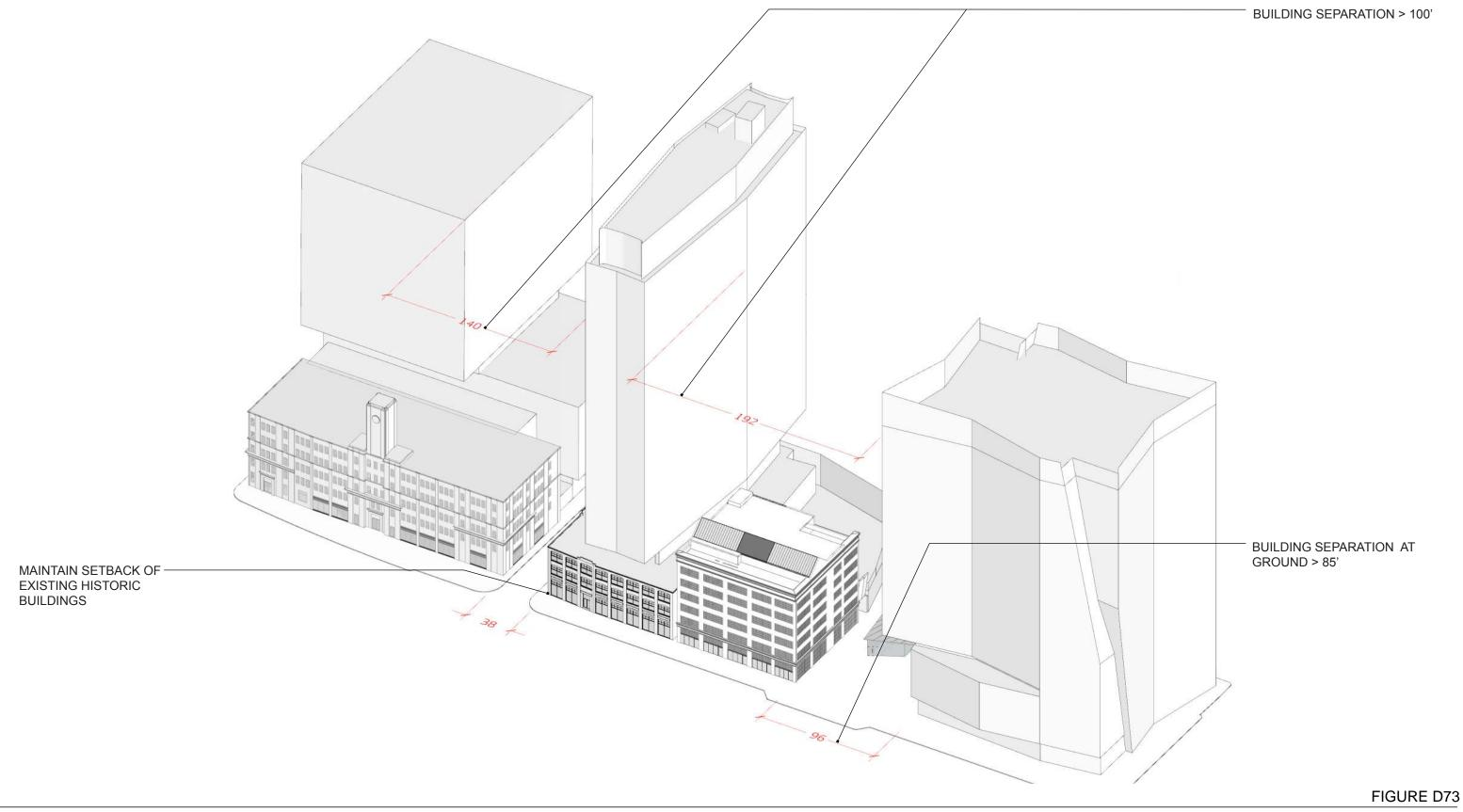




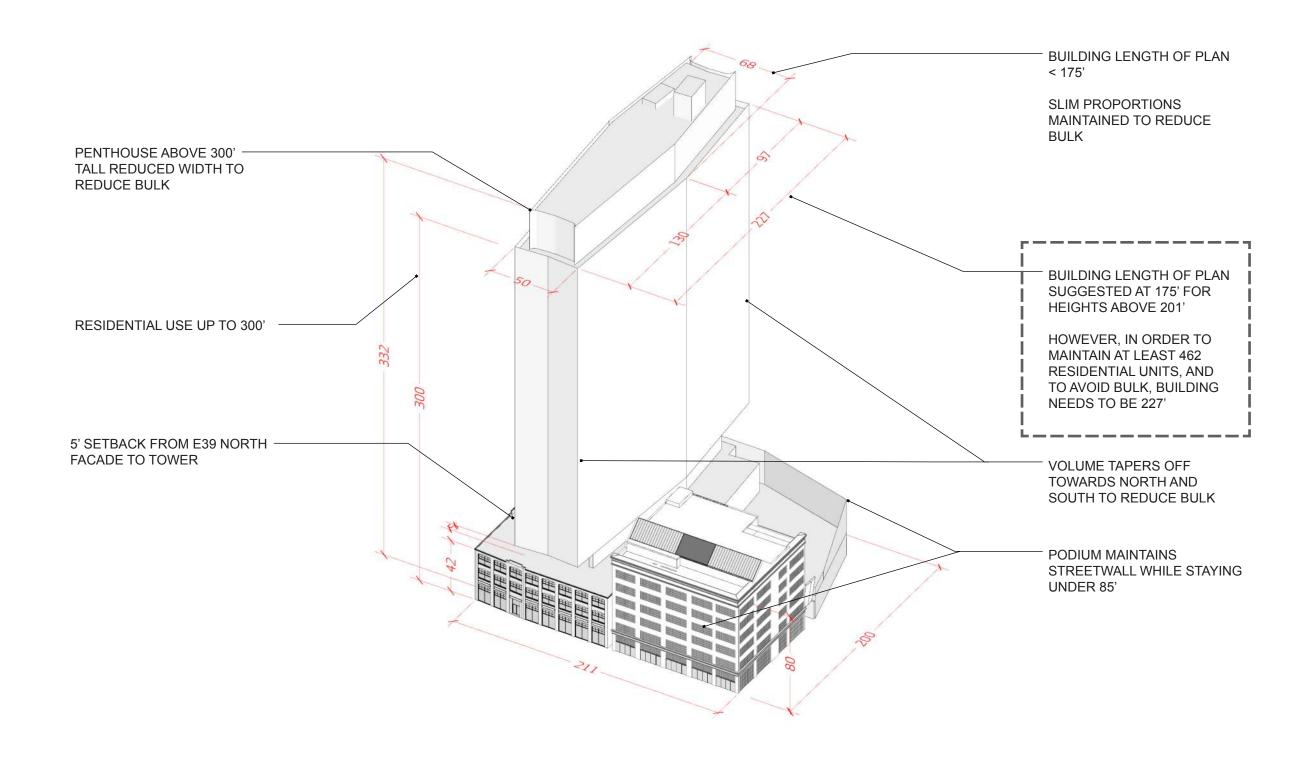




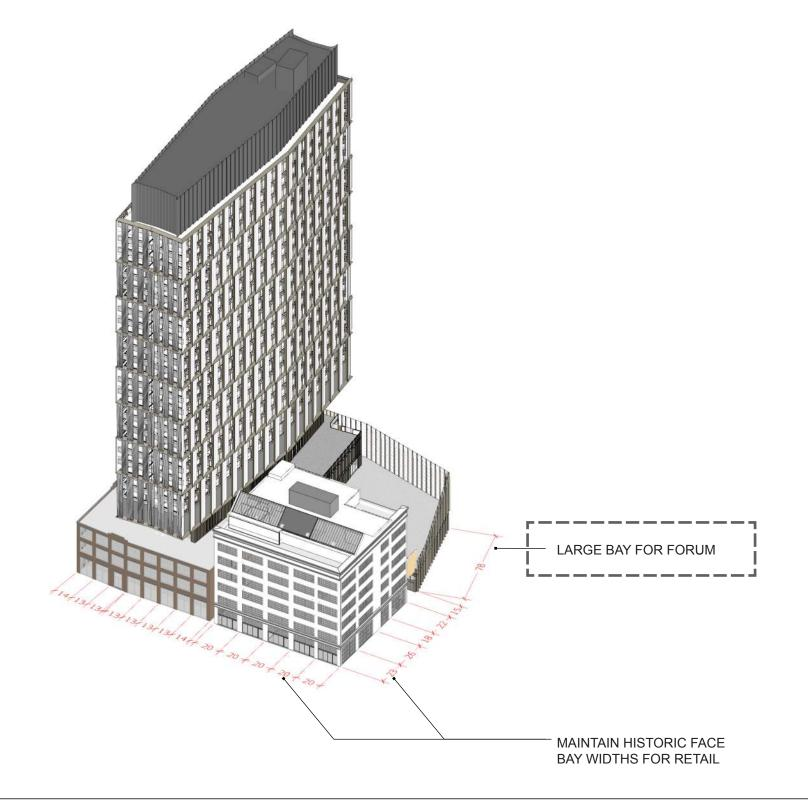




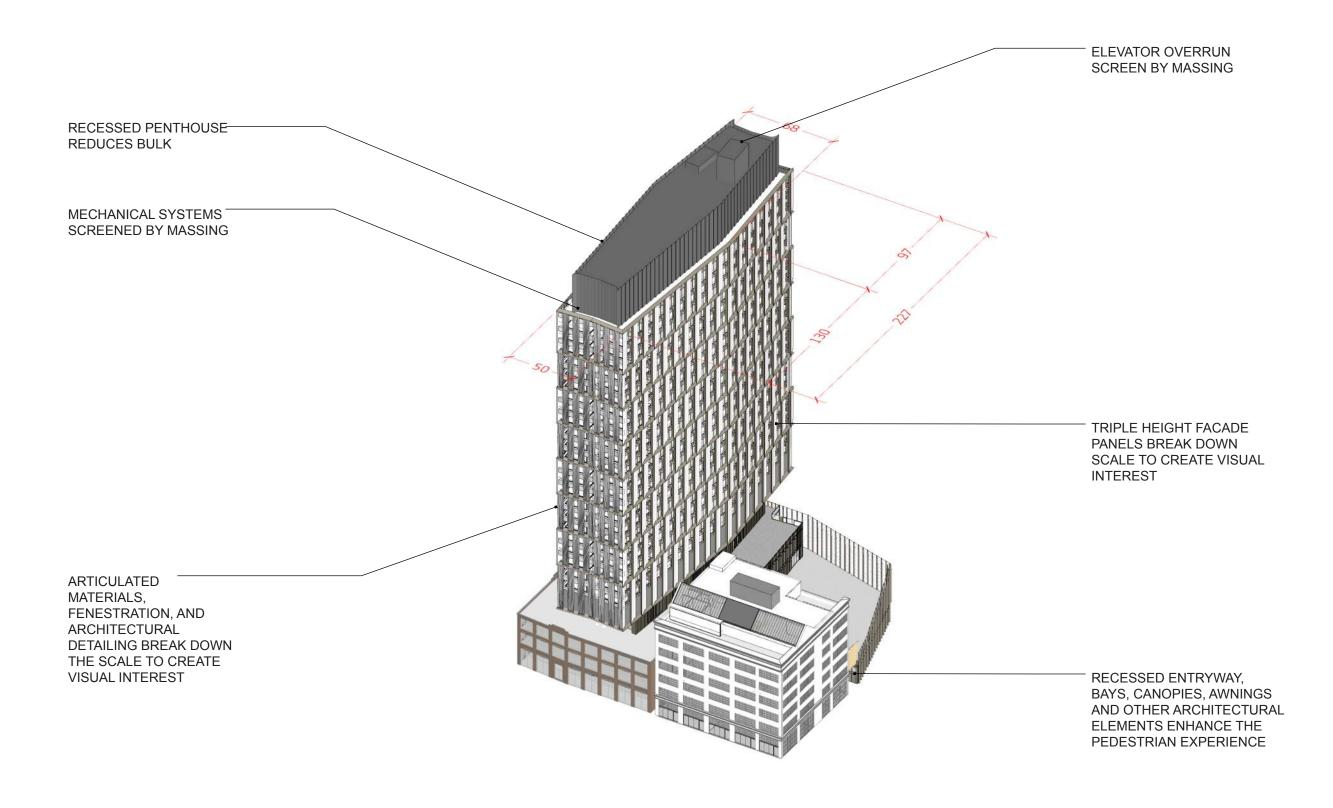




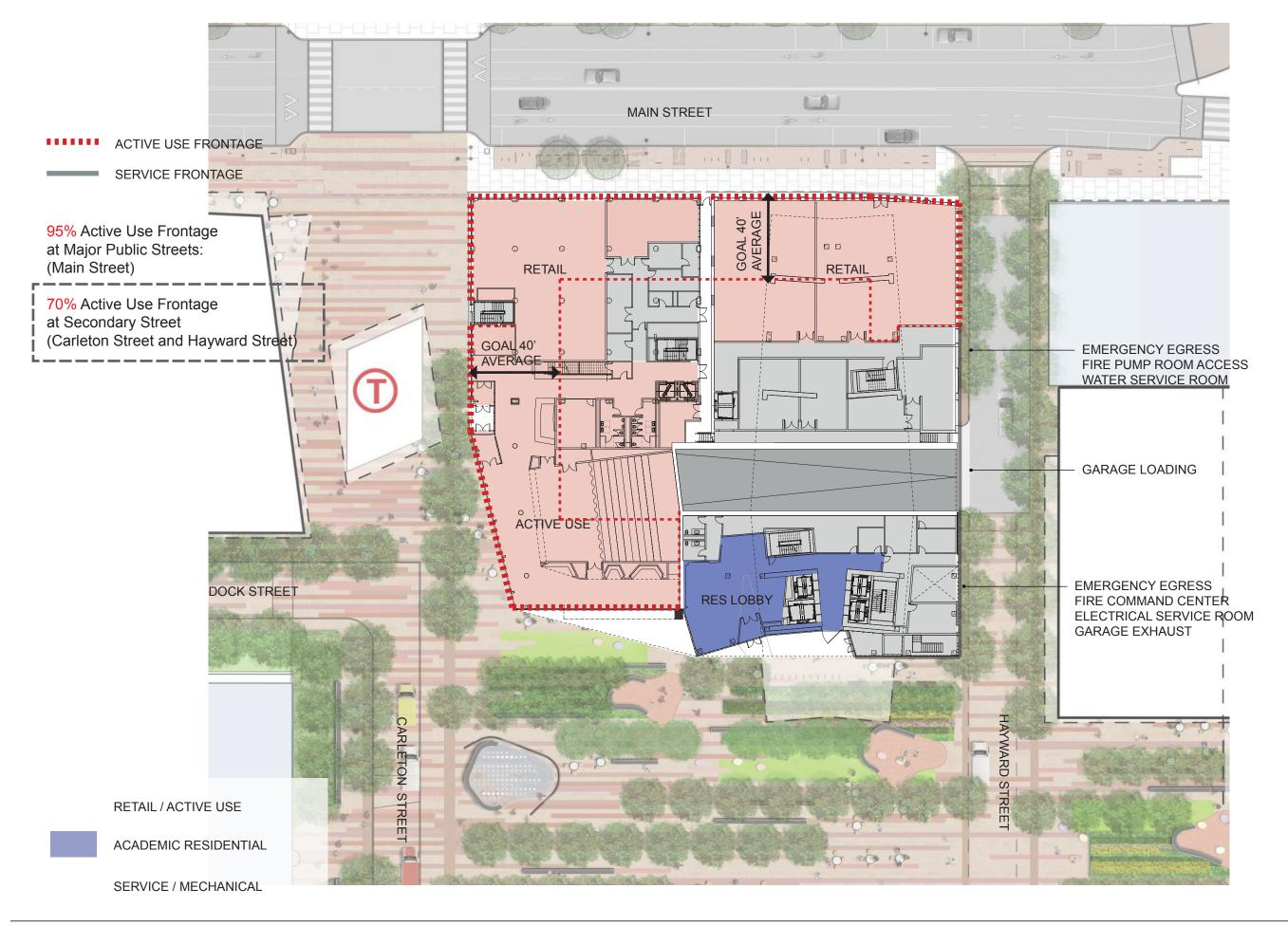




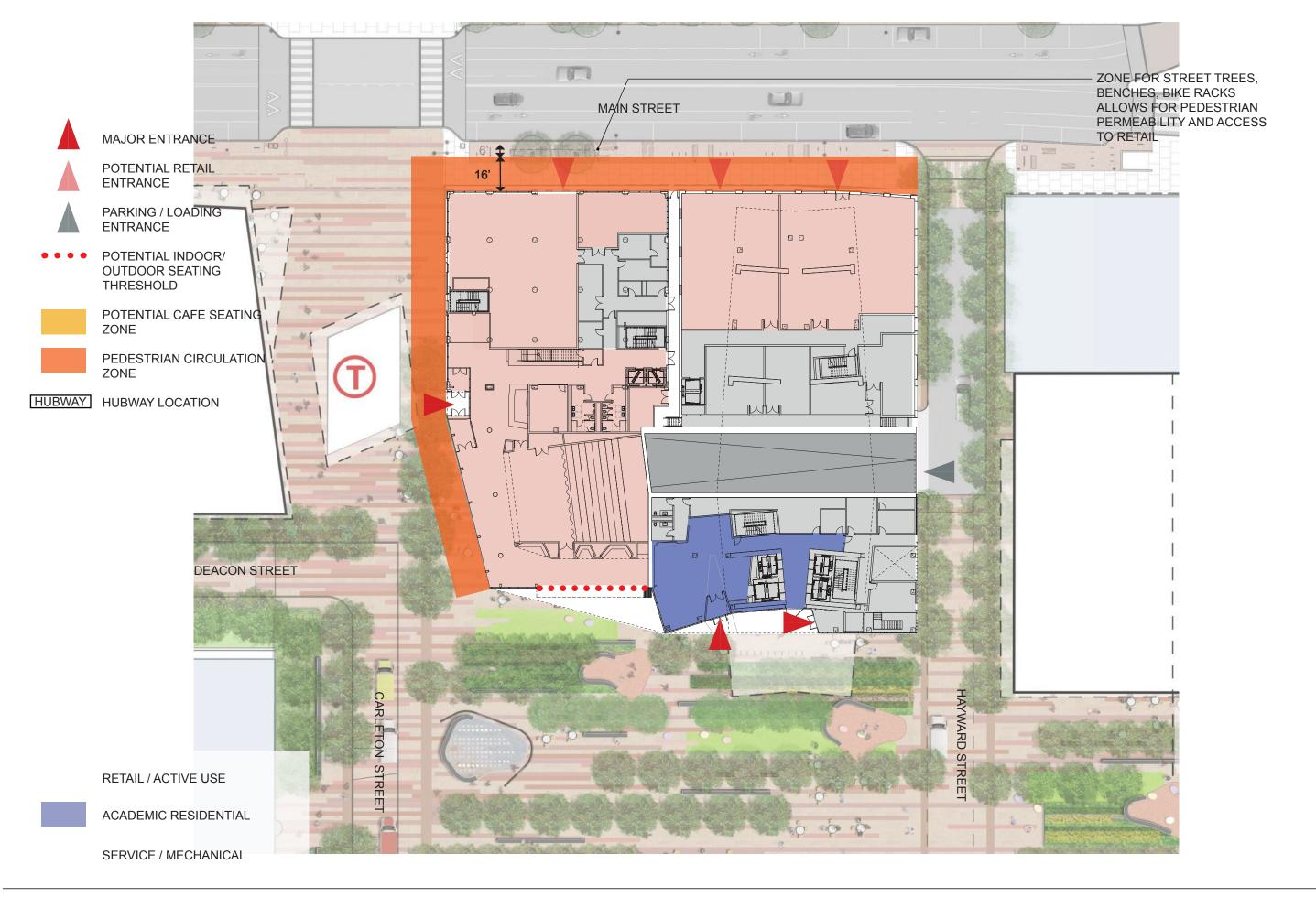




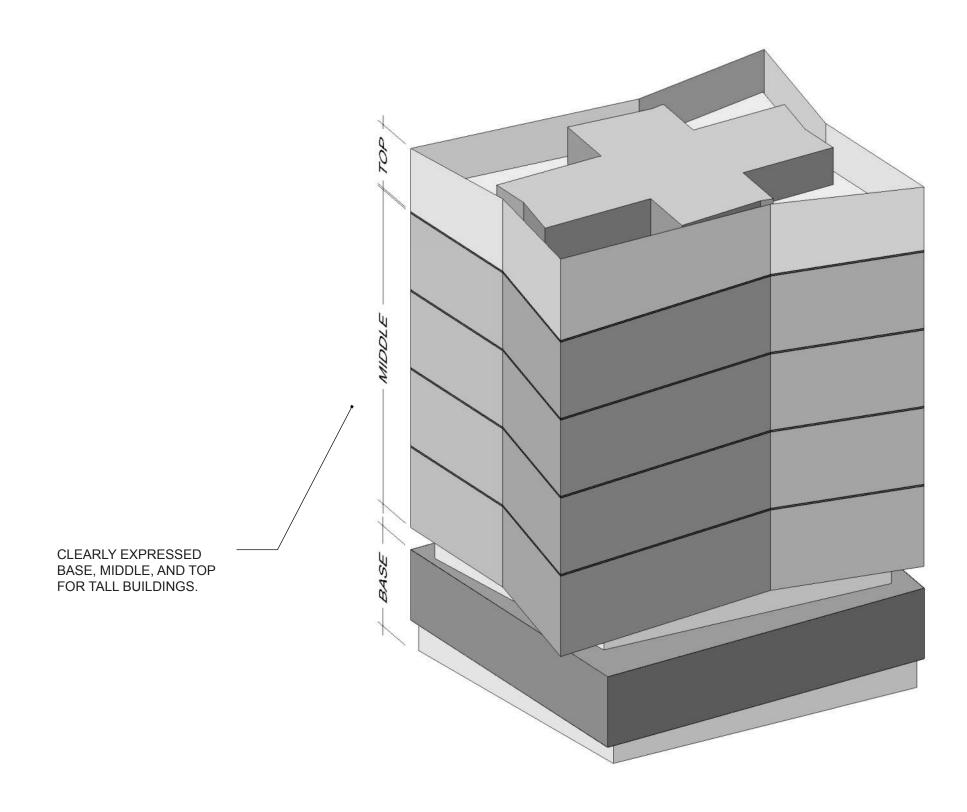




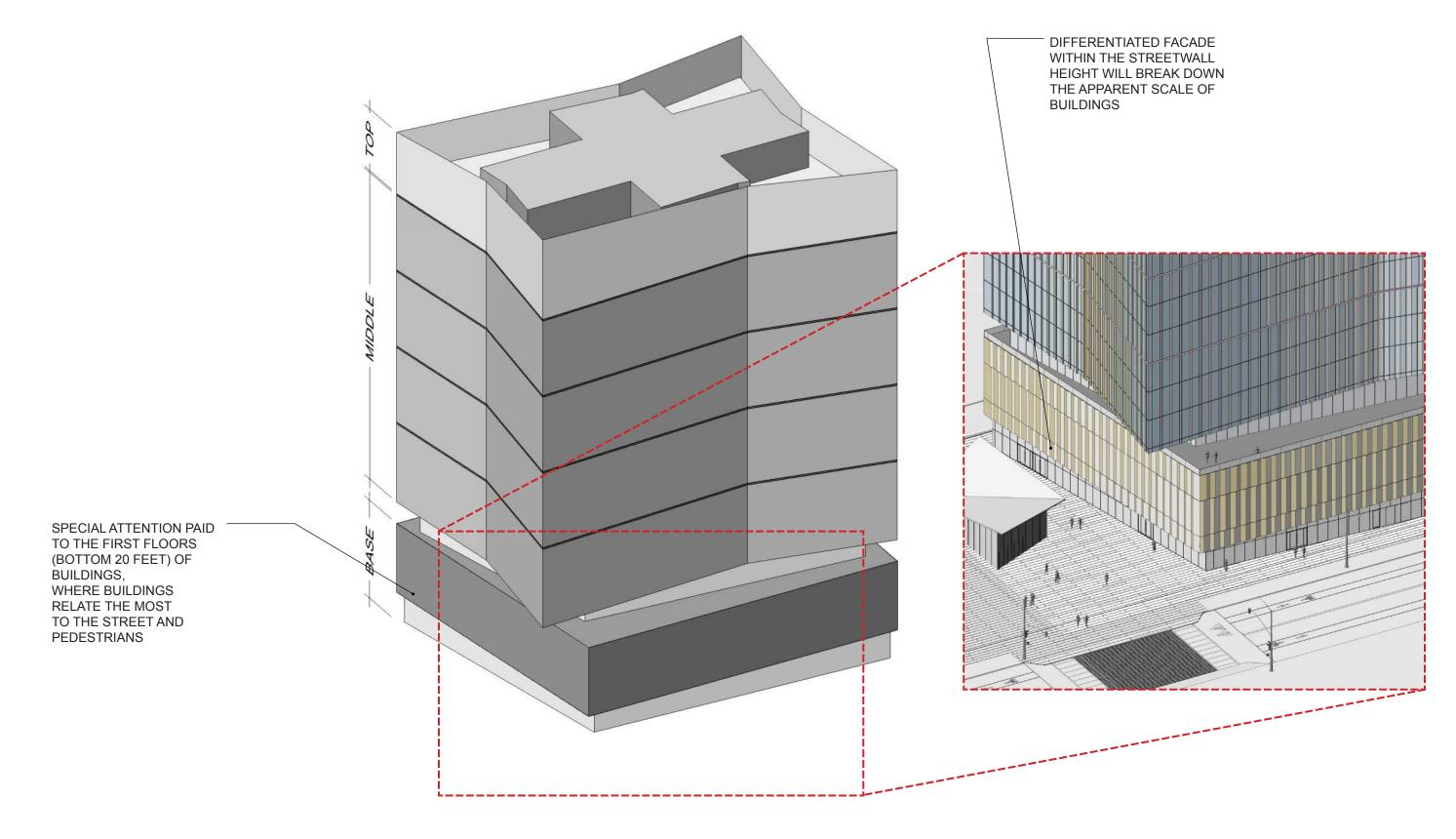




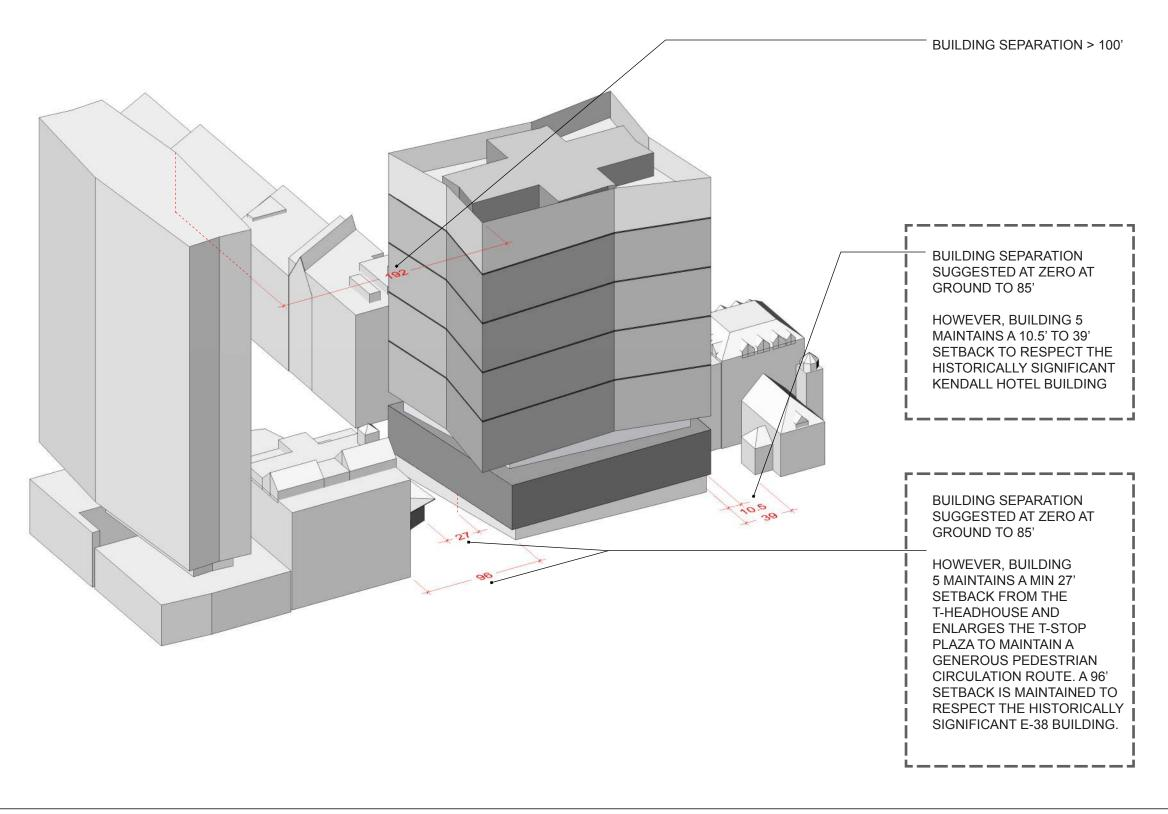




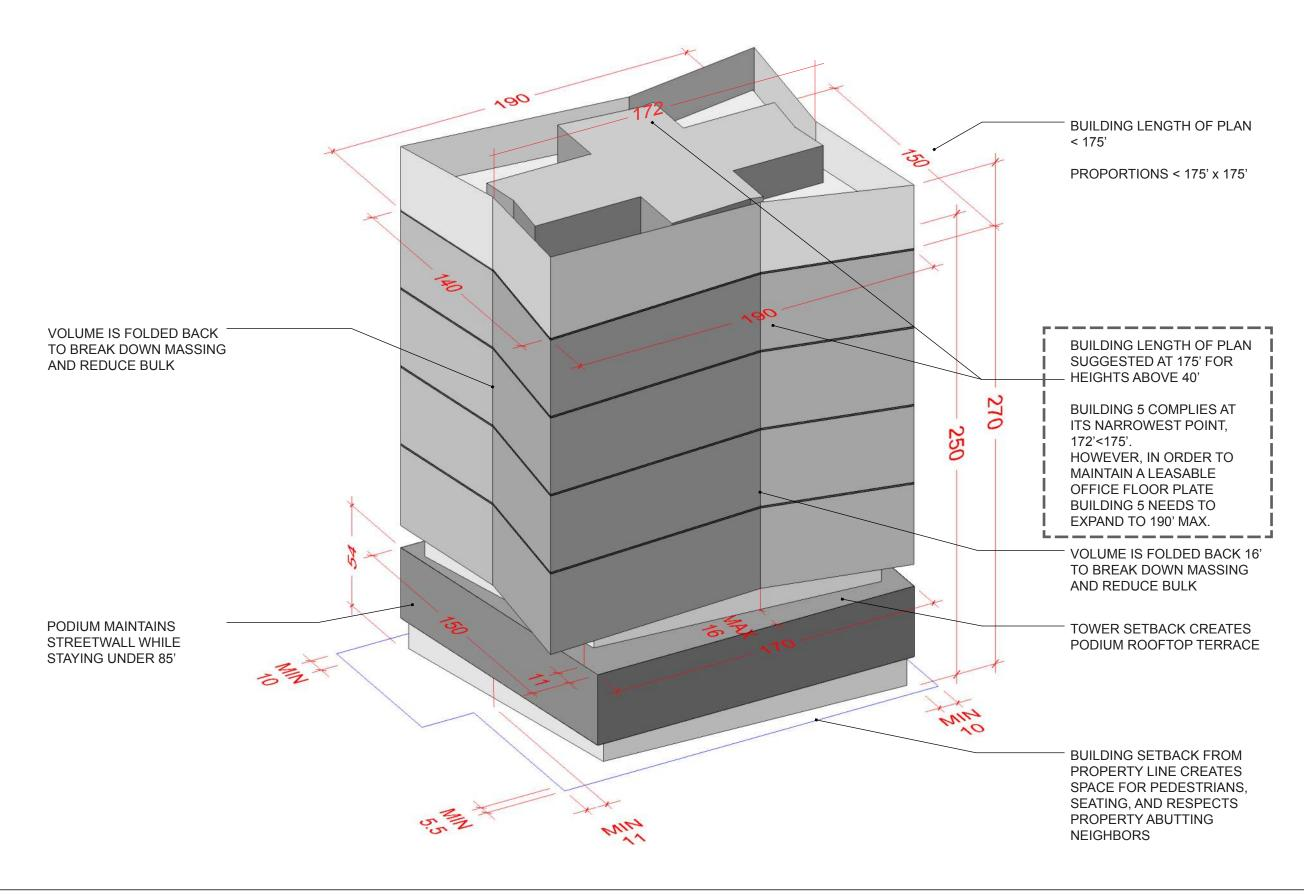









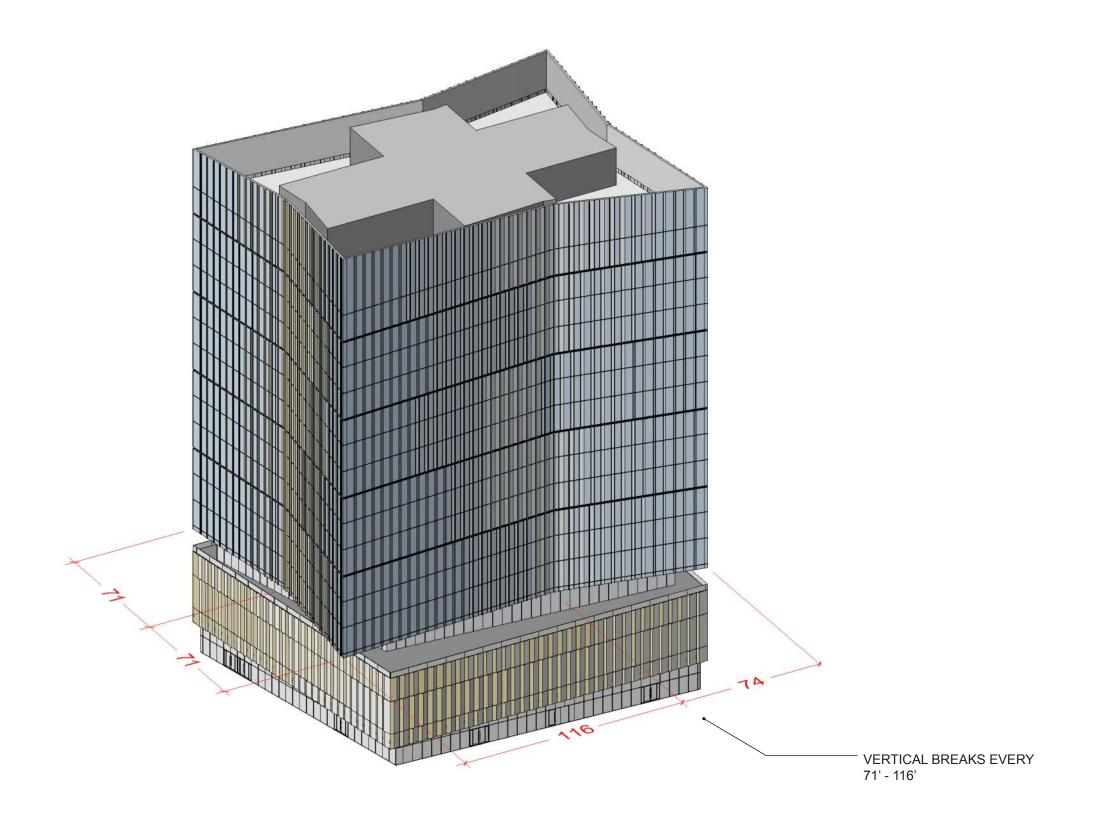




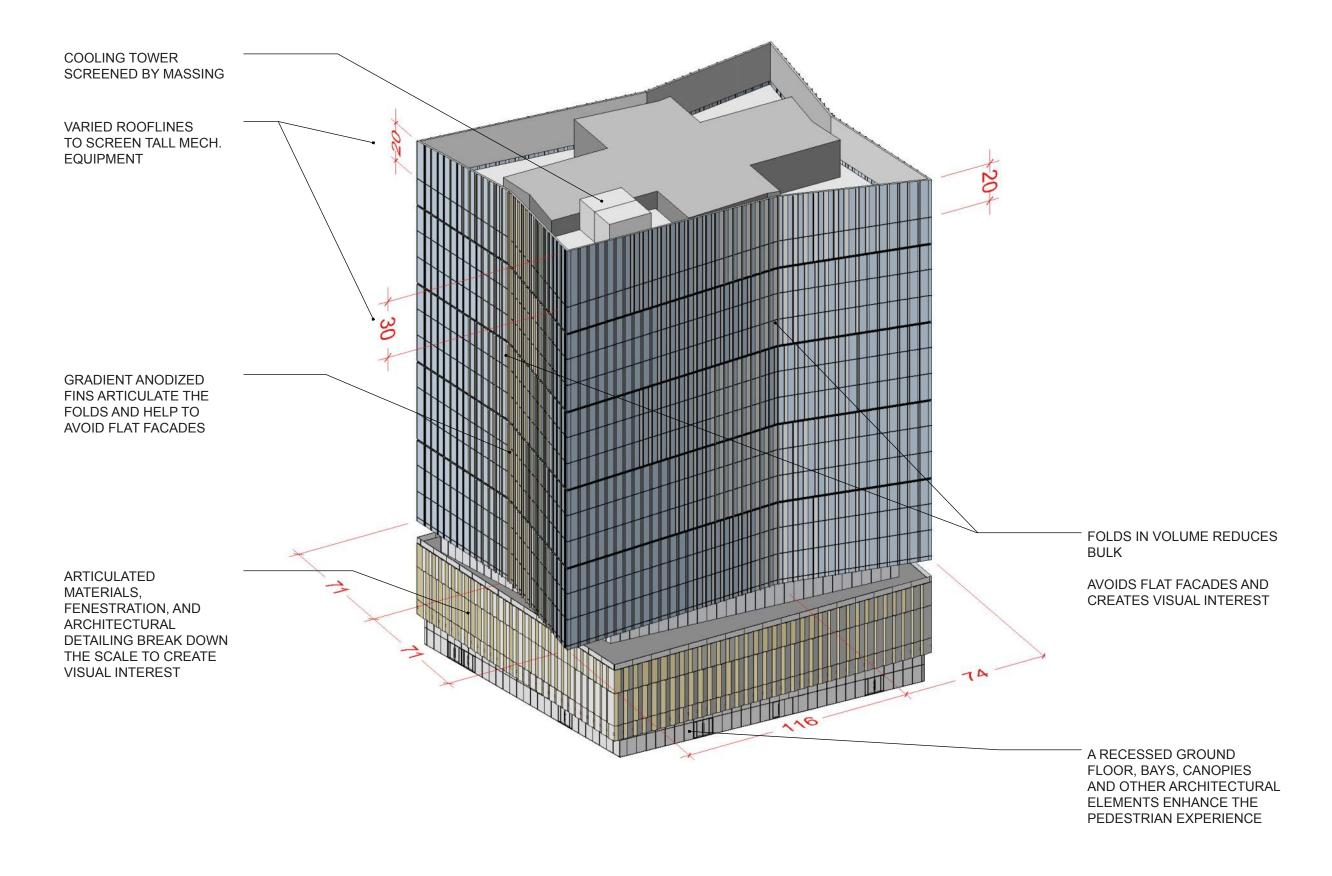














ACTIVE USE FRONTAGE

SERVICE FRONTAGE

77% Active Use Frontage at Major Public Streets: (Main Street)

100% Active Use Frontage at Campus Streets (Carleton Street)

47% Active Use Frontage at Secondary Streets (Dock and Deacon Street)

FIRE COMMAND CENTER MAIN STREET SEPARATE ENTRY REQUIRED BY CAMBRIDGE FIRE DEPARTMENT T-STOP PLAZA DOCK STREET (PRIVATE STREET) GOAL 40' AVERAGE GAS METERS WILL — BE CONCEALED AND 70' DEACON STREET (PRIVATE STREET) INTEGRATED INTO THE FACADE CARLETON STREET

 $\mathsf{RETAIL}\,/\,\mathsf{ACTIVE}\,\,\mathsf{USE}\,/\,\mathsf{MUSEUM}$ 

LAB / OFFICE COMMON SPACE

LAB / OFFICE SPACE

SERVICE / MECHANICAL





MAJOR ENTRANCE



POTENTIAL RETAIL ENTRANCE



PARKING / LOADING ENTRANCE

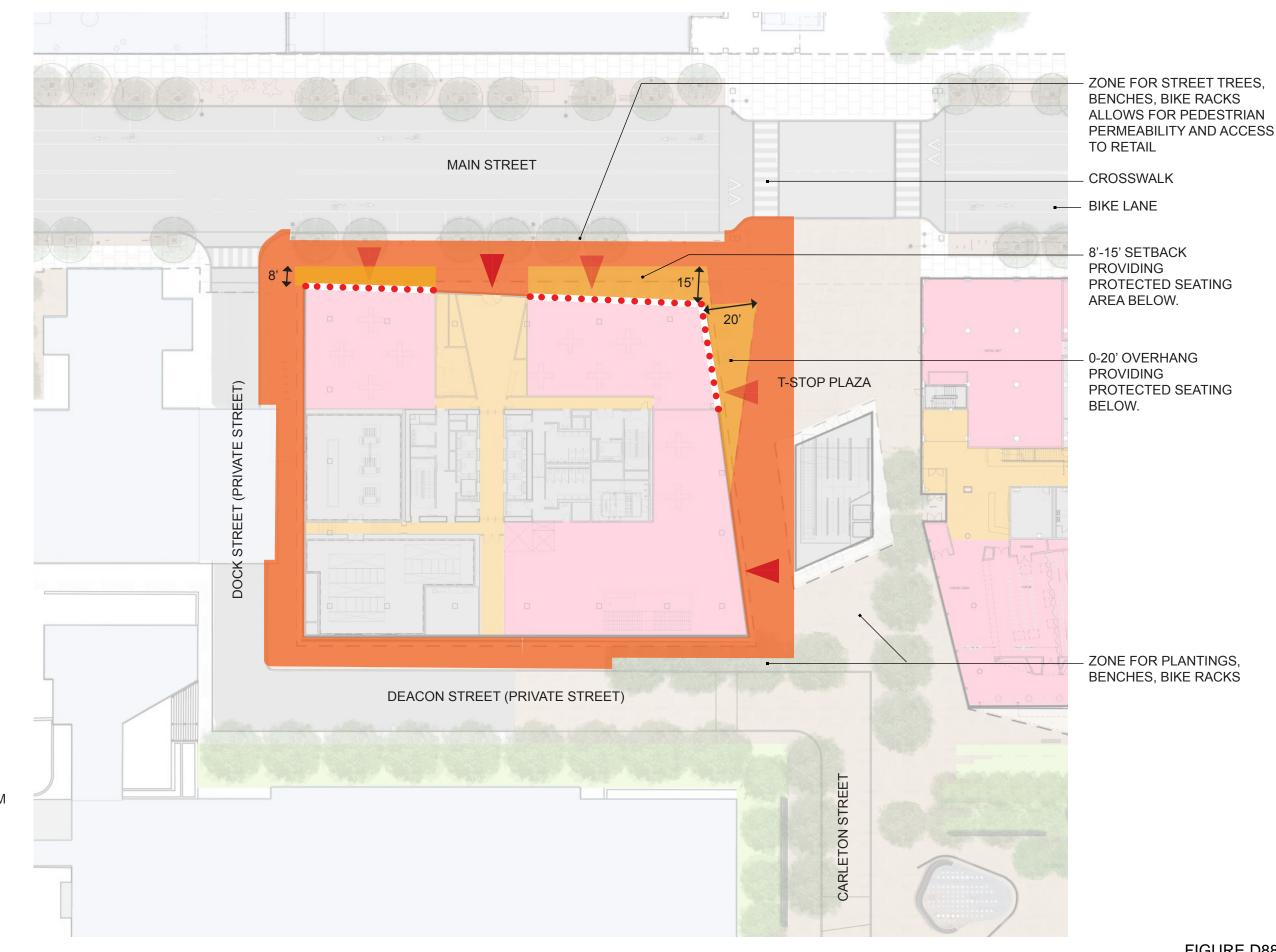




POTENTIAL CAFE SEATING ZONE



PEDESTRIAN CIRCULATION ZONE





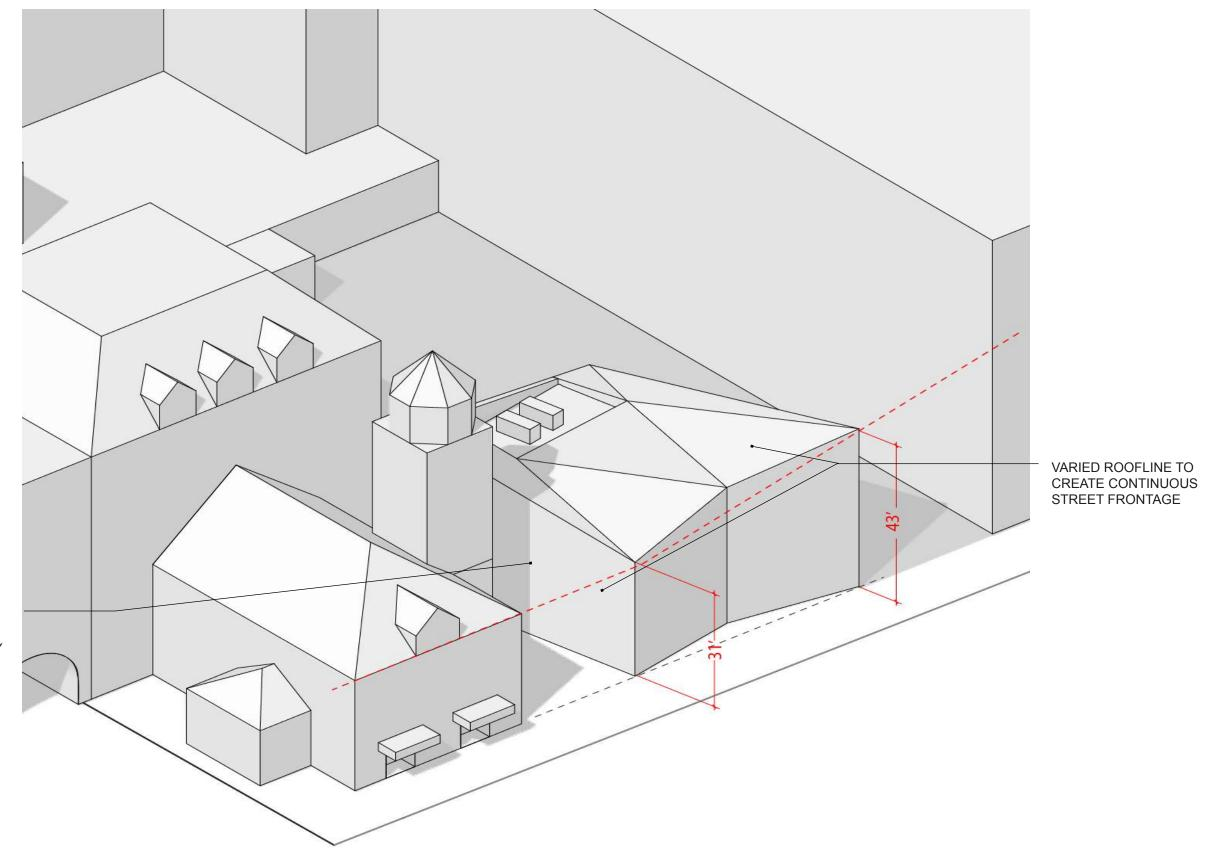
LAB / OFFICE COMMON SPACE

LAB / OFFICE SPACE

SERVICE / MECHANICAL

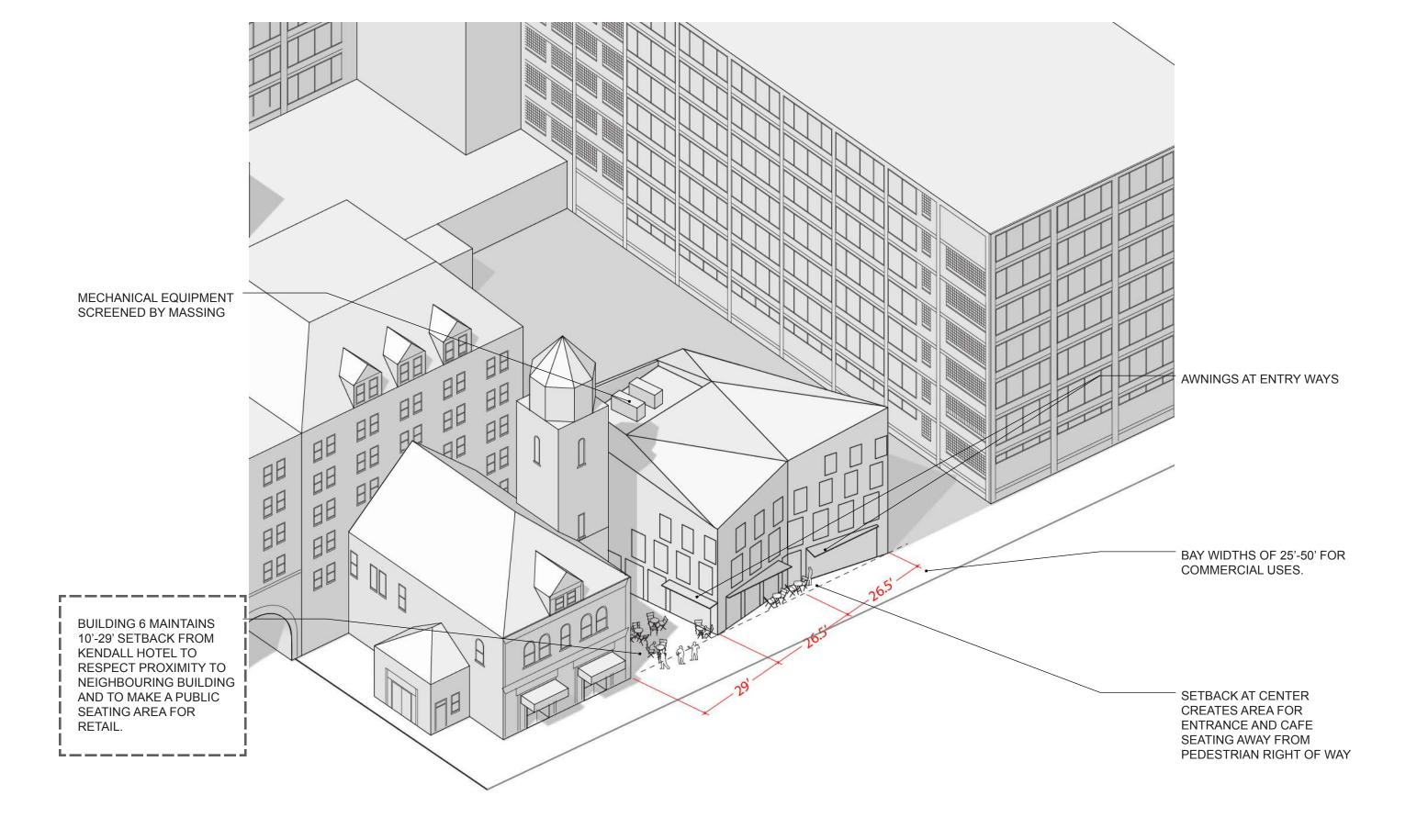






LOW ROOF CORNER TO CREATE STREET FRONTAGE CONTINUITY WITH KENDALL HOTEL.





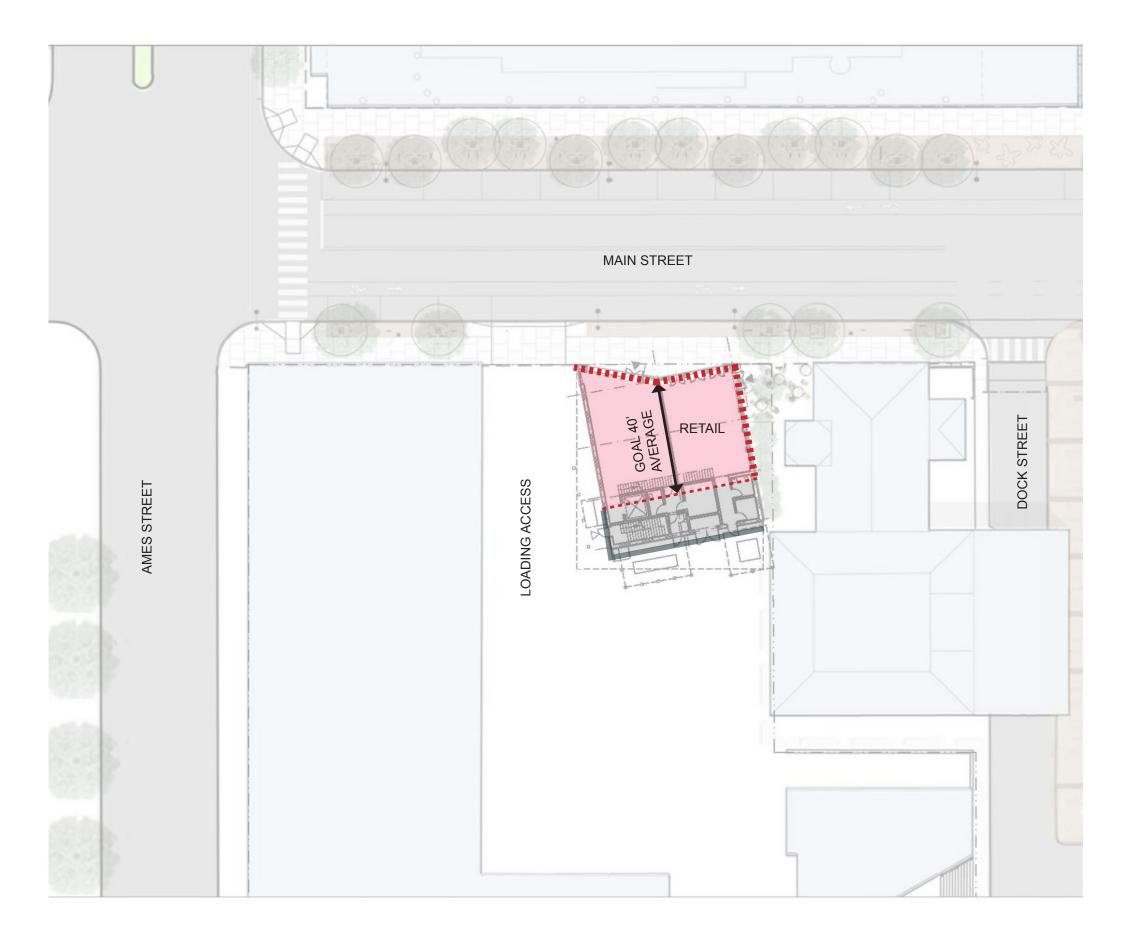


ACTIVE USE FRONTAGE

SERVICE FRONTAGE

100% Active Use Frontage at Major Public Streets: (Main Street)

No Secondary Street Frontage



RETAIL

SERVICE / MECHANICAL



MAJOR ENTRANCE



POTENTIAL RETAIL ENTRANCE



PARKING / LOADING ENTRANCE



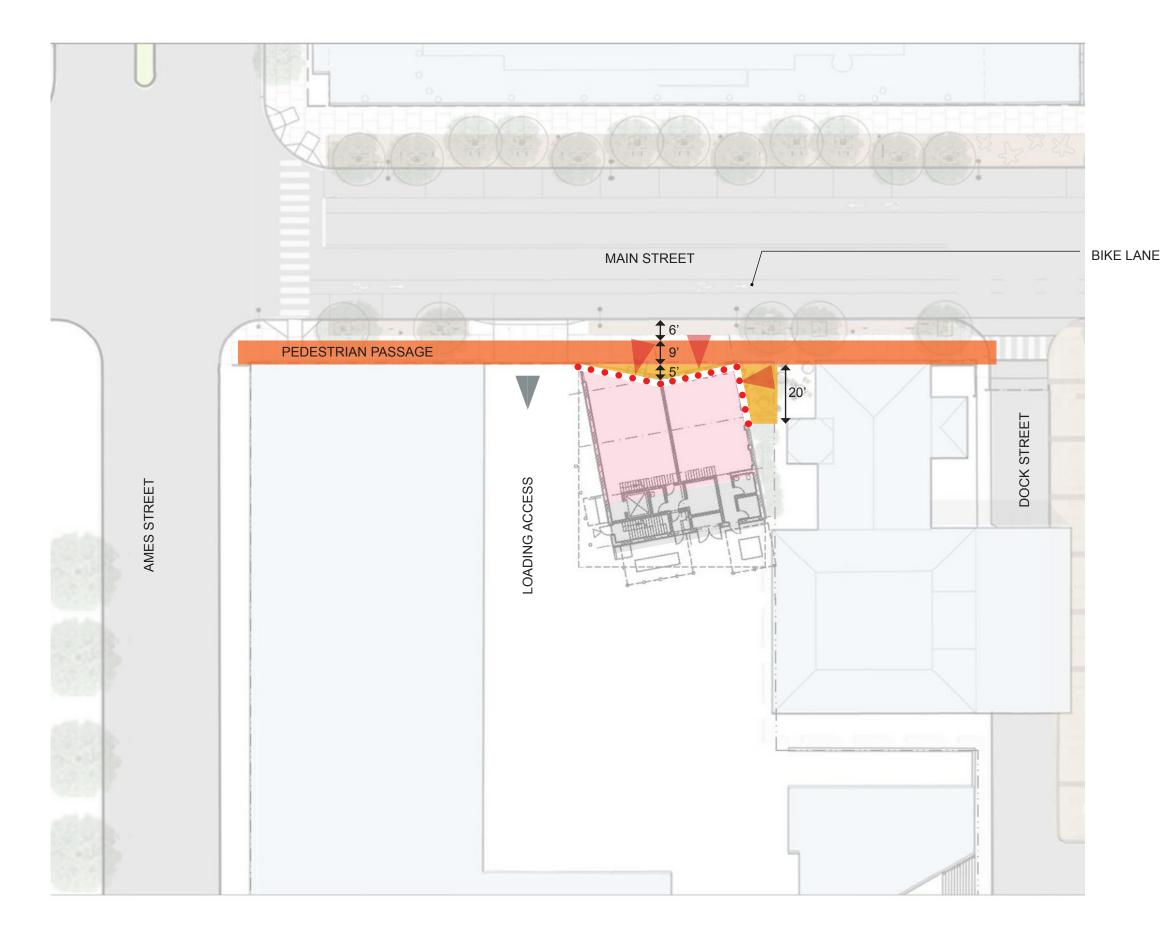
POTENTIAL INDOOR/ OUTDOOR SEATING THRESHOLD



POTENTIAL CAFE SEATING ZONE



PEDESTRIAN CIRCULATION ZONE



RETAIL

SERVICE / MECHANICAL

