# **57 JFK STREET PROJECT**

## **SPECIAL PERMIT APPLICATION: VOLUME 2**

57 JFK STREET, CAMBRIDGE, MA

BUSINESS B ZONING DISTRICT AND THE HARVARD SQUARE OVERLAY DISTRICT

MARCH 29, 2022

### **PROPOSED DESIGN**



## MARCH 29, 2022

## PROJECT DATA:

### **CLIENT:**

CRIMSON GALERIA LIMITED PARTNERSHIP 166 HARVARD STREET, BROOKLINE, MA 02446

### PREPARED BY:

NELSON WORLDWIDE 198 TREMONT STREET, SUITE 439, BOSTON, MA 02116

### STRUCTURAL CONSULTANT:

SILMAN

111 DEVONSHIRE STREET, BOSTON, MA 02109

#### MEP CONSULTANT

ZADE ENGINEERING LLC

1 BILLINGS RD, SUITE 306, QUINCY, MA 02171

## **LIST OF FIGURES:**

FIGURE 1 - EXISTING CONDITIONS SURVEY

FIGURE 2 - EXISTING CONDITIONS

FIGURE 3 - ZONING COMPLIANCE

FIGURE 4 - URBAN ANALYSIS DIAGRAMS

FIGURE 5 - SITE PLAN

FIGURE 6 - SITE PLAN

FIGURE 7 - FLOOR PLANS - BASEMENT PLAN

FIGURE 8 - FLOOR PLANS - GROUND FLOOR PLAN

FIGURE 9 - FLOOR PLANS - SECOND FLOOR PLAN

FIGURE 10 - FLOOR PLANS - THIRD FLOOR PLAN

FIGURE 11 - FLOOR PLANS - FOURTH FLOOR PLAN

FIGURE 12 - FLOOR PLANS - FIFTH FLOOR PLAN

FIGURE 13 - FLOOR PLANS - ROOF PLAN

FIGURE 14 - LONG TERM BICYCLE PARKING DIAGRAM (UP TO UNIT)

FIGURE 15 - LONG TERM BICYCLE PARKING DIAGRAM (DOWN TO BASEM.)

FIGURE 16 - BUILDING STEP BACK DIAGRAM

FIGURE 17 - UNIT AREA SCHEDULE & TYPICAL STUDIOS

FIGURE 18 - BUILDING ELEVATIONS - JFK STREET

FIGURE 19 - BUILDING ELEVATIONS - WINTHROP STREET

FIGURE 20 - BUILDING ELEVATIONS - ALLEY ELEVATION

FIGURE 21 - BUILDING ELEVATIONS - SOUTH ELEVATION

FIGURE 22 - BUILDING SECTION THROUGH WINTHROP PARK

FIGURE 23 - BUILDING SECTION THROUGH JFK STREET

FIGURE 24 - EXTERIOR PERSPECIVES

FIGURE 25 - EXTERIOR PERSPECTIVES

FIGURE 26 - EXTERIOR PERSPECTIVES

FIGURE 27 - EXTERIOR PERSPECTIVES

FIGURE 28 - MATERIAL SELECTION

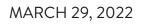
### **LOCUS MAP**



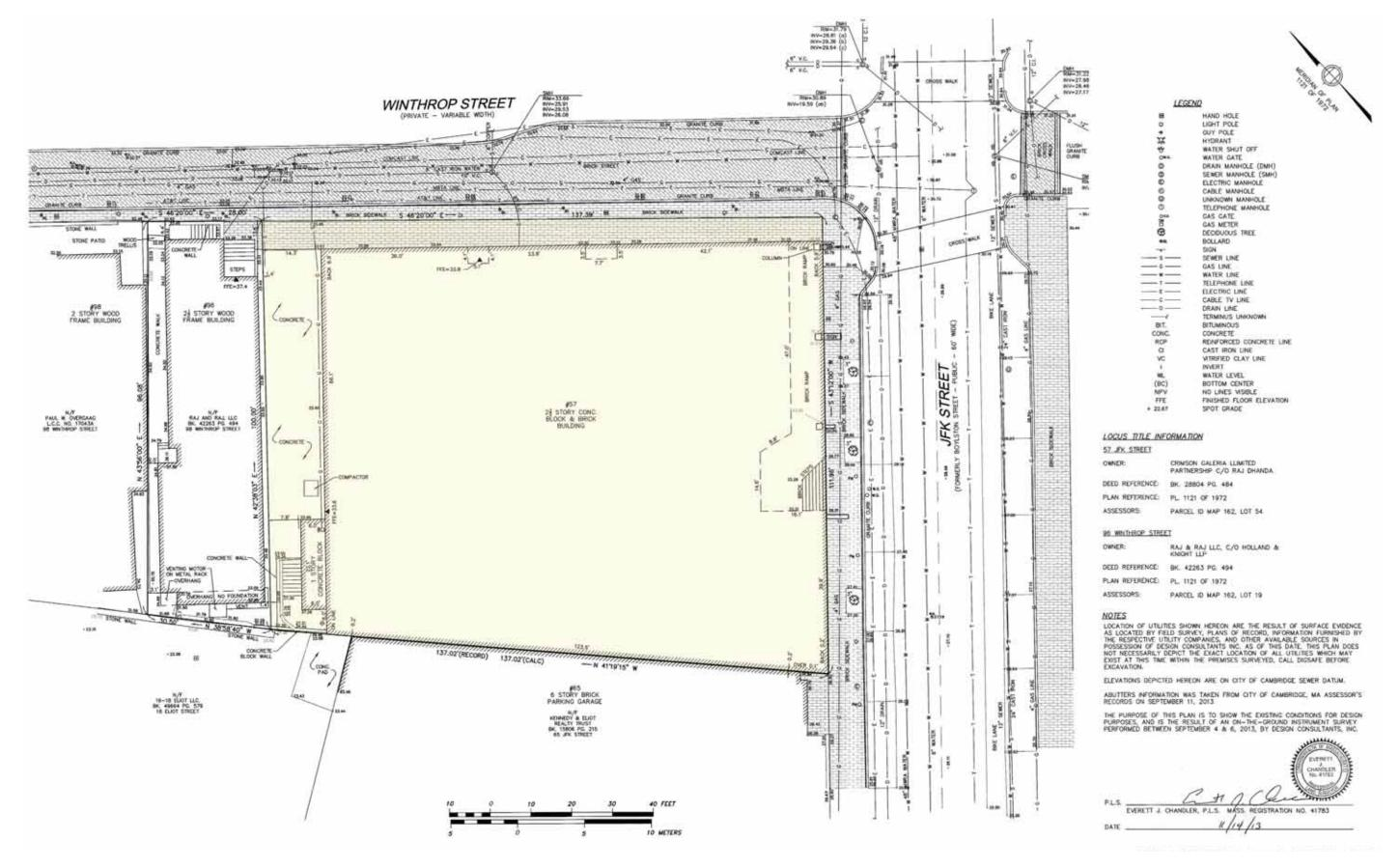


## **VOLUME 2 - Table of Contents**

| Cover Page                                   | 1     |
|--|-------|
| Table of Content                             | 2     |
| Existing Conditions Survey                   | 3     |
| Existing Conditions                          | 4     |
| Zoning Compliance                            | 5     |
| Urban Analysis Diagrams                      | 6     |
| Site Plan                                    | 7-8   |
| Floor Plans                                  | 9-15  |
| Floor Plans – Basement Plan                  | 9     |
| Floor Plans – Ground Floor Plan              | 10    |
| Floor Plans – Second Floor Plan              | 11    |
| Floor Plans – Third Floor Plan               | 12    |
| Floor Plans – Fourth Floor Plan              | 13    |
| Floor Plans – Fifth Floor Plan               | 14    |
| Floor Plans – Floor Plan                     | 15    |
| Long Term Bicycle Parking (Up to Unit)       | 16    |
| Long Term Bicycle Parking (Down to Basement) | 17    |
| Building Step Back Diagram                   | 18    |
| Unit Area Schedule & Typical Studios         | 19    |
| Building Elevations                          | 20-24 |
| Building Elevations – JFK Street             | 20    |
| Building Elevations – Winthrop Street        | 21    |
| Building Elevations – Alley Elevation        | 22    |
| Building Elevations – South Elevation        | 23    |
| Building Sections                            | 24-25 |
| Building Section through JFK Street          | 24    |
| Building Section through Winthrop Park       | 25    |
| Exterior Perspectives                        | 26-29 |
| Material Selection                           | 30    |







MARCH 29, 2022 FIGURE 1









JFK STREET COOKIES STREET FRONT (IN CONSTRUCTION)



**VIEW ON WINTHROP STREET** 



**CORNER OF JFK STREET & WINTHROP** 



**VIEW FROM WINTHROP PARK** 

## **EXISTING AREAS:**

BASEMENT PLAN = 12,680 SF 11,915 SF 1ST FLOOR PLAN = 11,975 SF 2ND FLOOR PLAN =

TOTAL EXISTING AREA = 36,570 SF

## **PROPOSED AREAS:**

**BASEMENT PLAN** 

12,680 SF EXISTING GSF = 0 SF PROPOSED GSF =

1ST FLOOR PLAN

11,915 SF EXISTING GSF = PROPOSED GSF = 500 SF

2ND FLOOR PLAN

11,975 SF EXISTING GSF = PROPOSED GSF = 0 SF

3RD FLOOR PLAN

0 SF EXISTING GSF = 11,373 SF PROPOSED GSF =

4TH FLOOR PLAN

0 SF EXISTING GSF = 9,910 SF PROPOSED GSF =

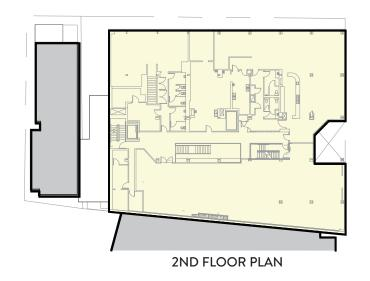
**5TH FLOOR PLAN** 

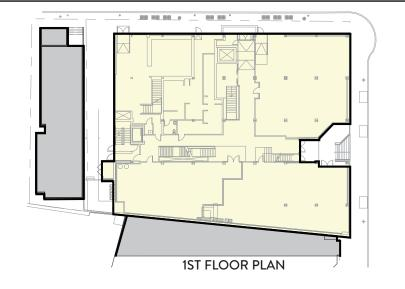
0 SF EXISTING GSF = 8,551 SF PROPOSED GSF =

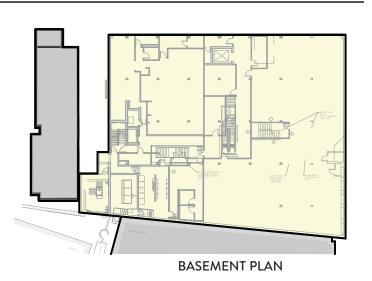
TOTAL EXISTING AREA = 36,570 SF TOTAL PROPOSED AREA = 30,334 SF

TOTAL AREA = 66,904 SF SITE AREA = 14,506 SF TOTAL FAR = 4.61 FAR

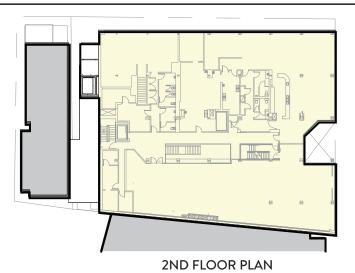
### **EXISTING FLOOR PLANS**



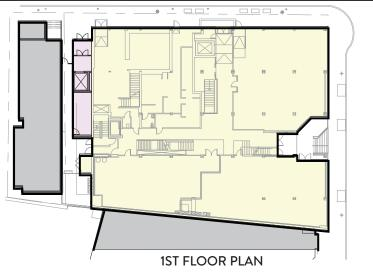


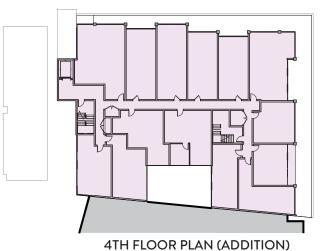


**EXISTING & PROPOSED FLOOR PLANS** 







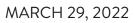





**BASEMENT PLAN** 




**3RD FLOOR PLAN (ADDITION)** 

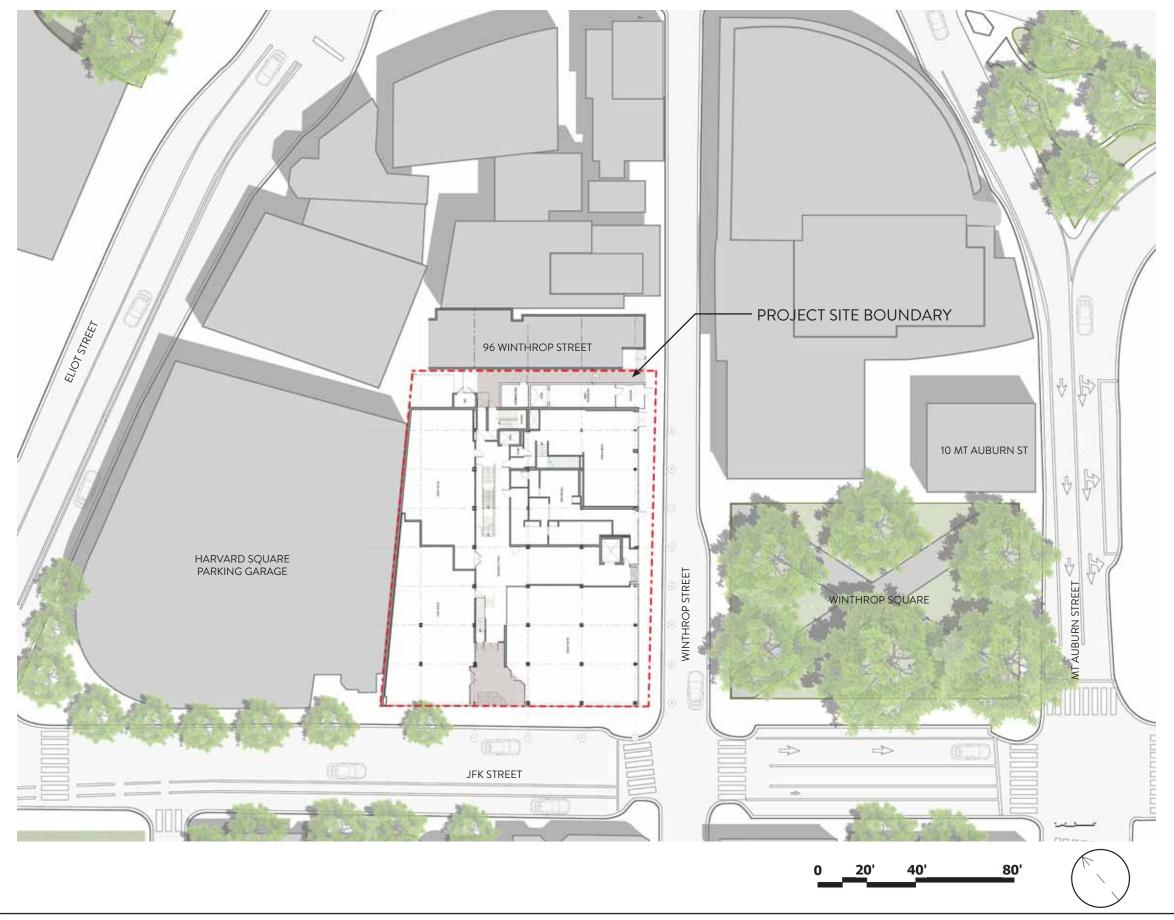


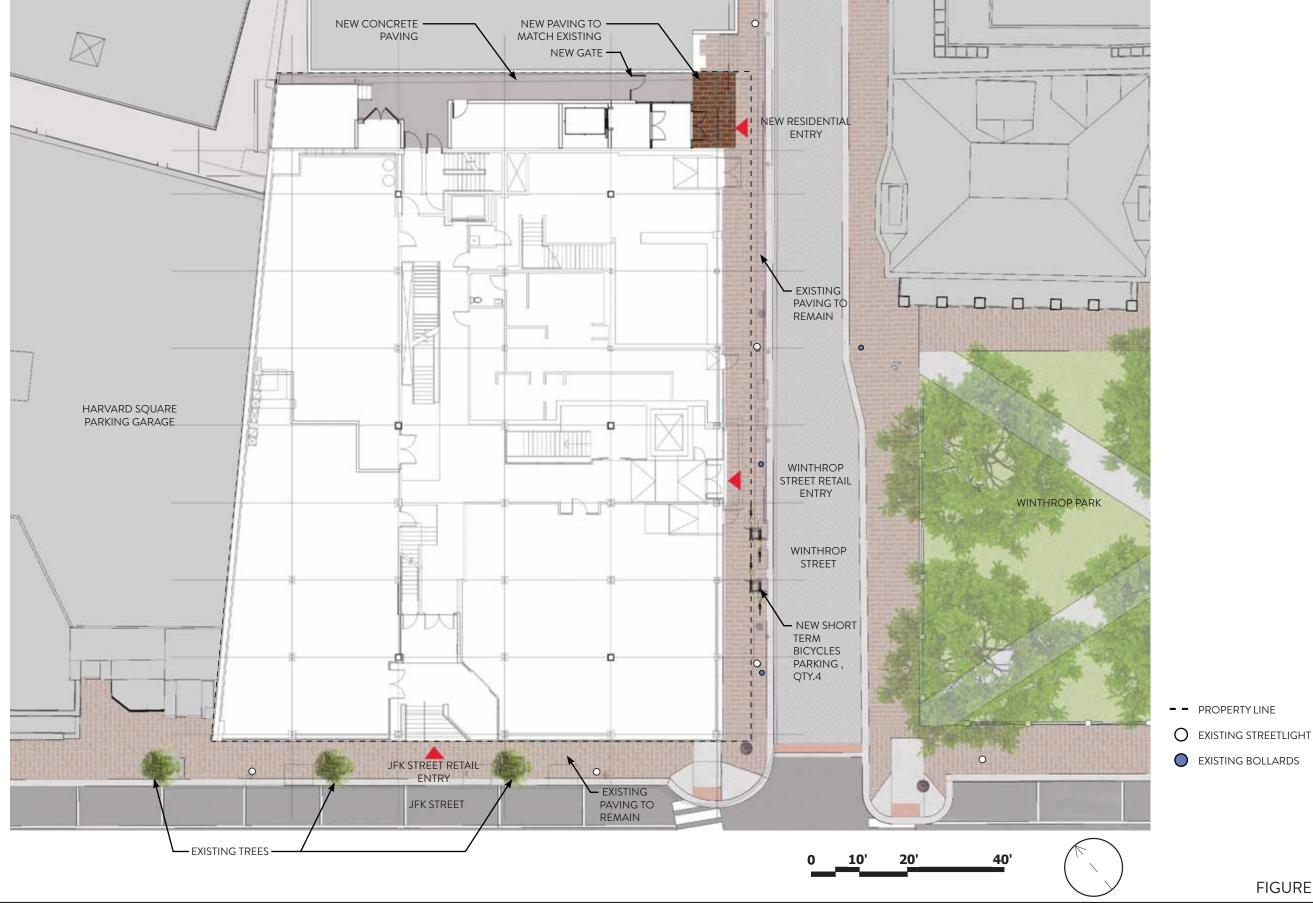




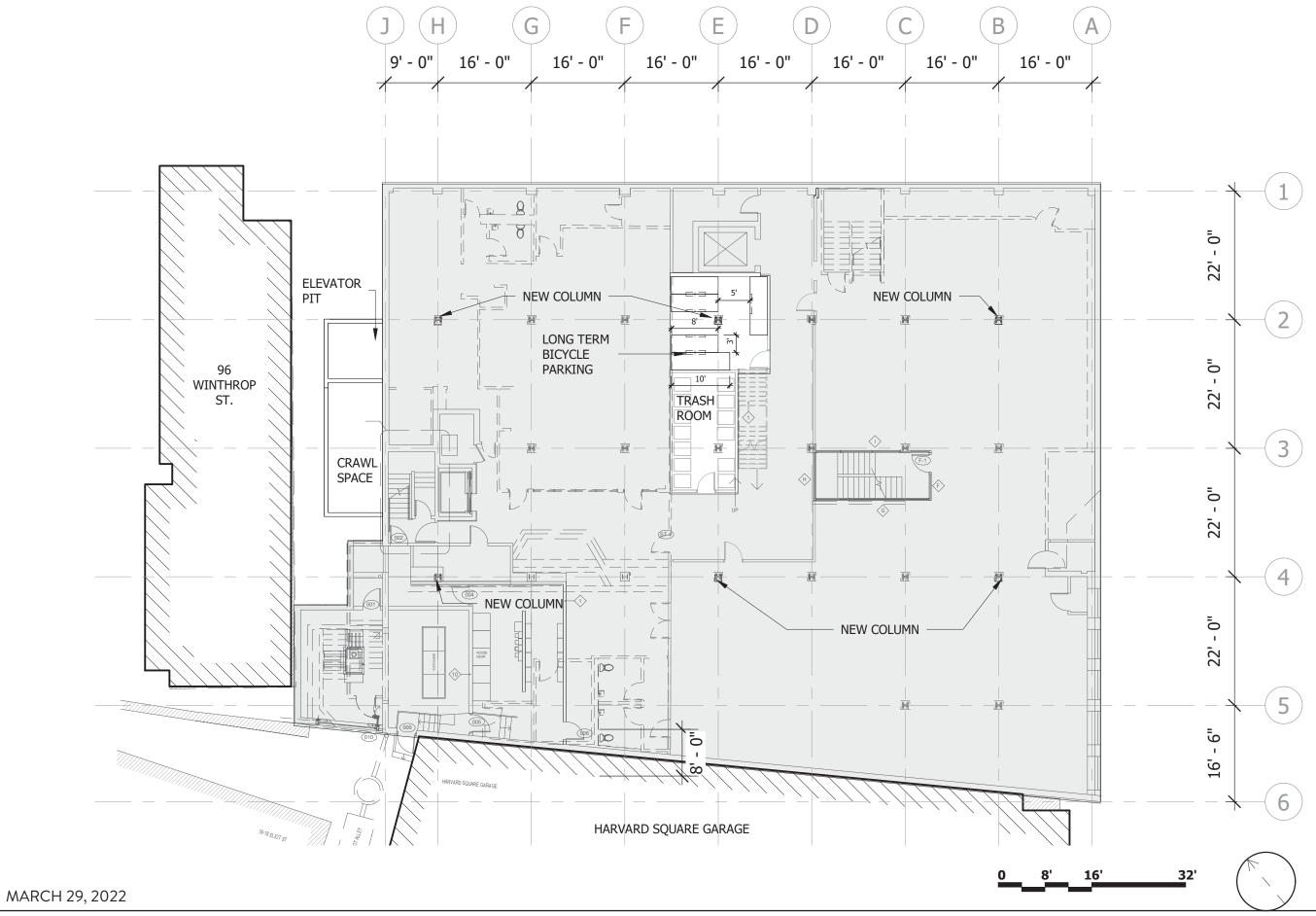




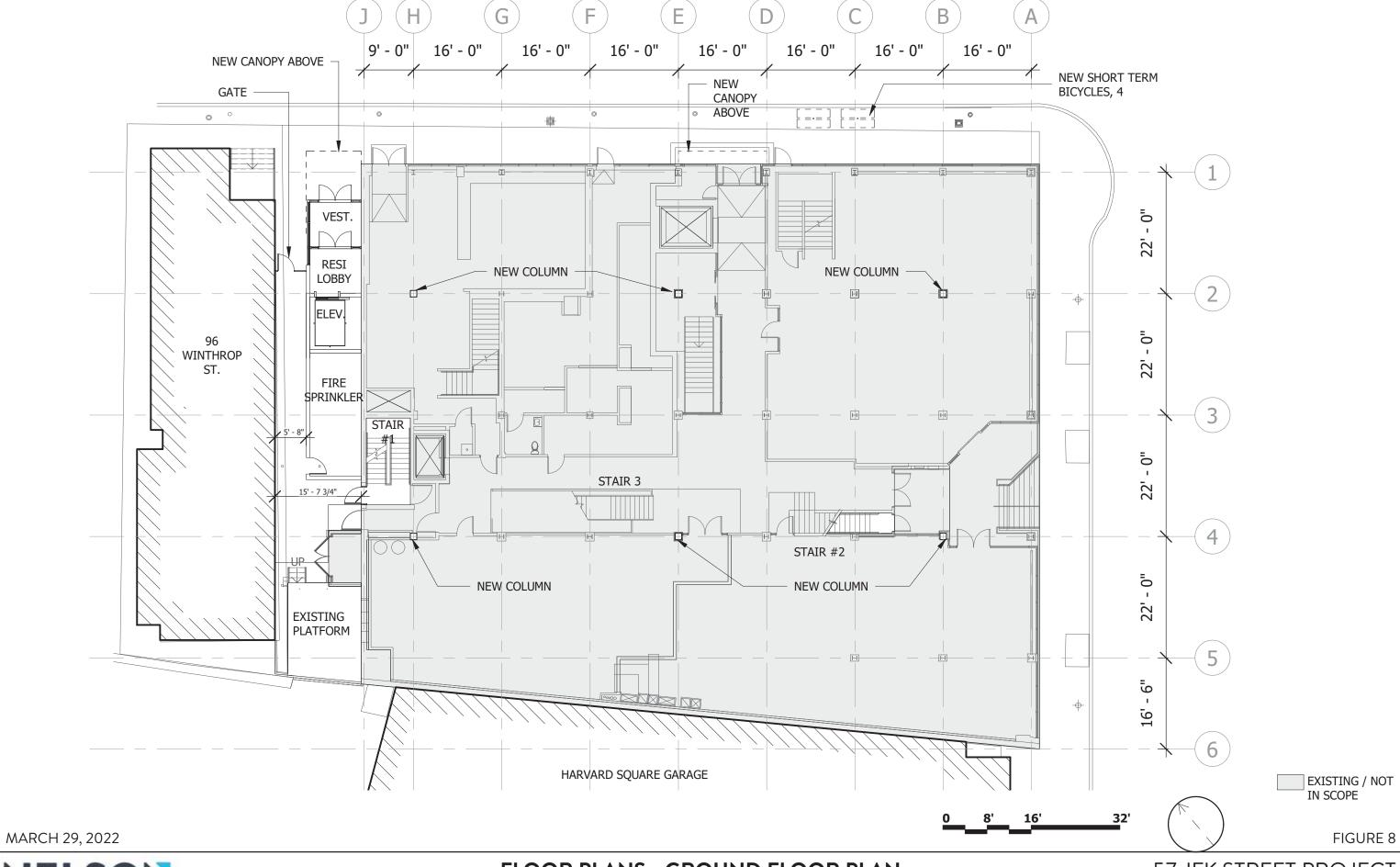




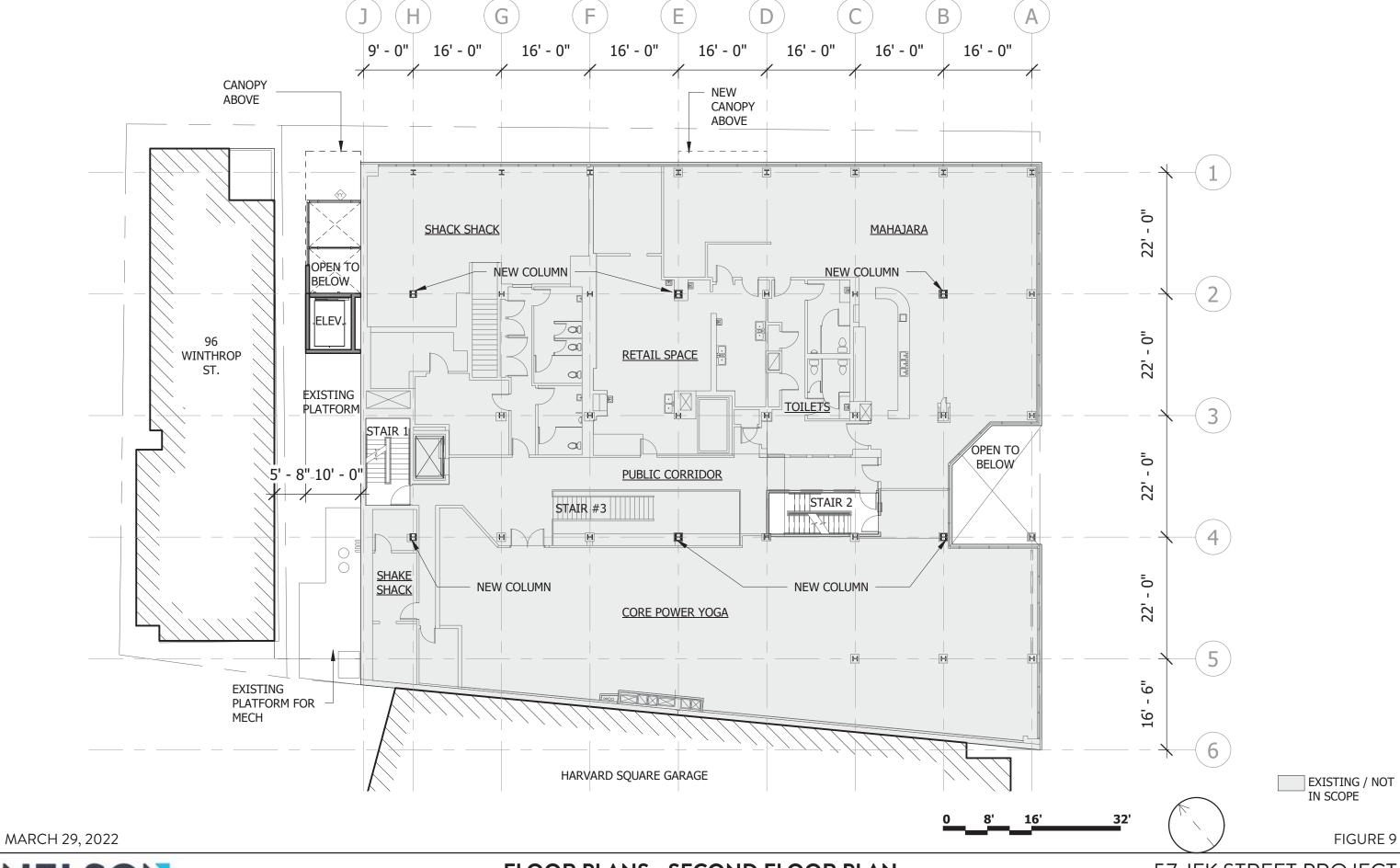
**NELSON** 



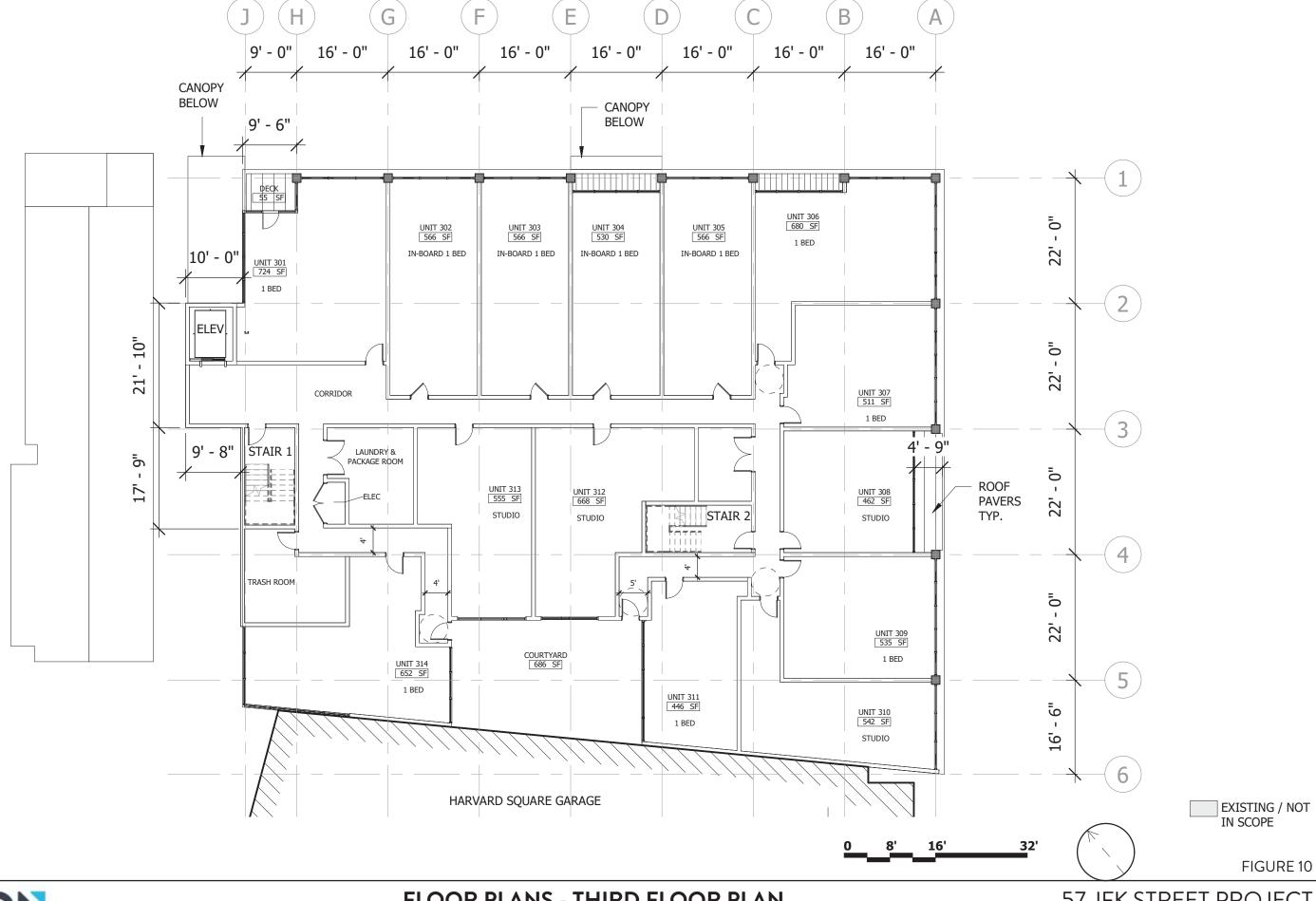




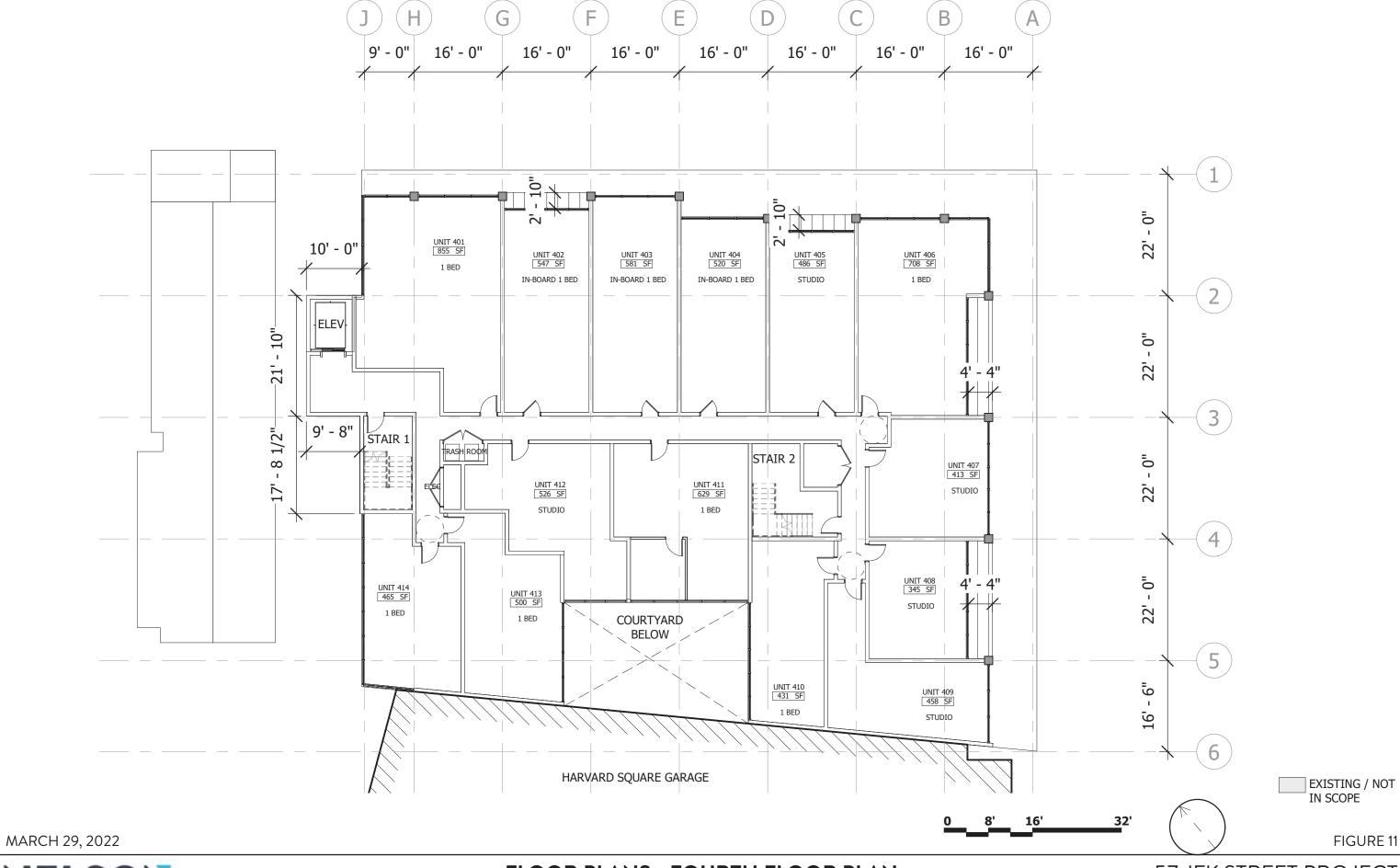




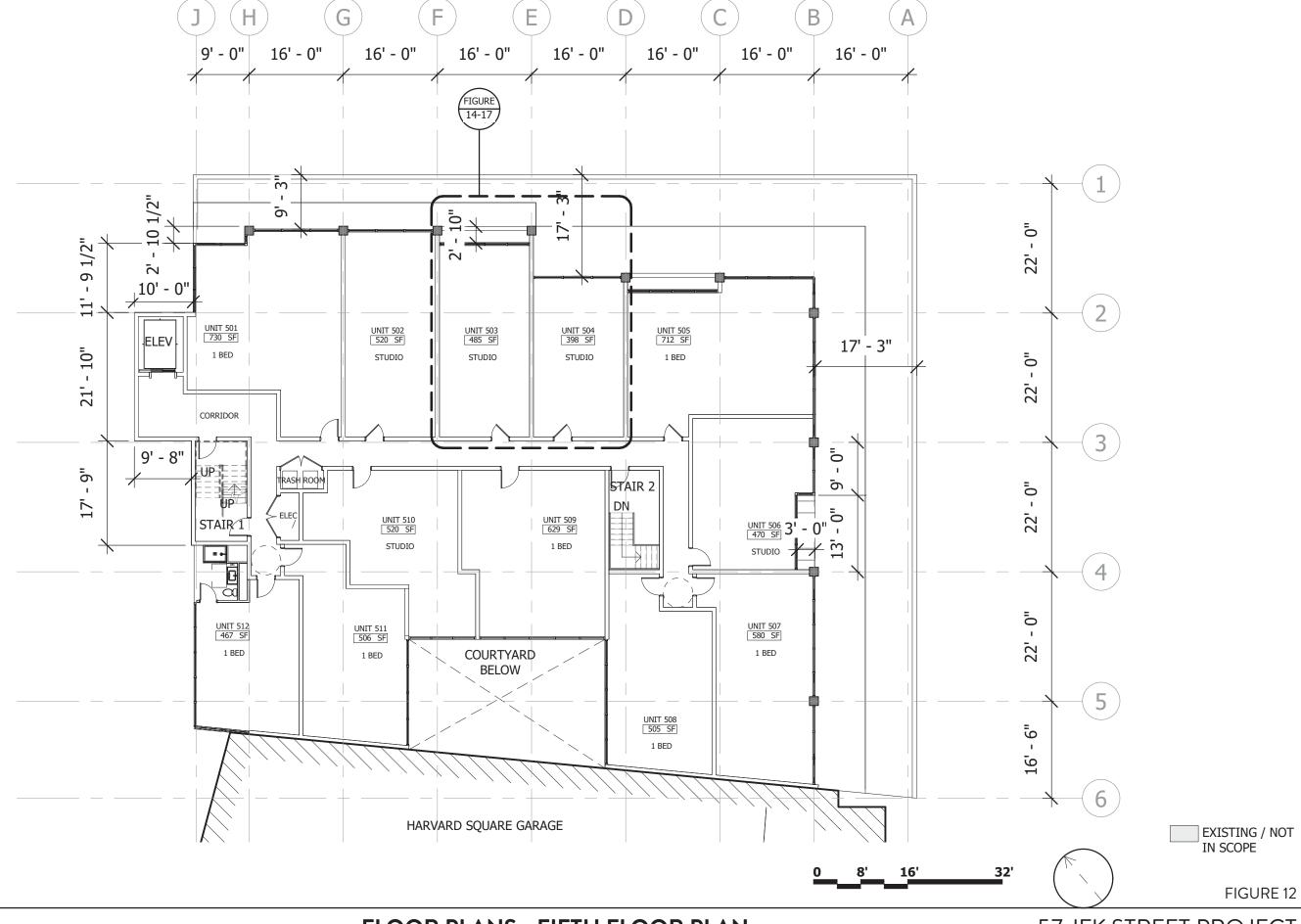




**NELSON** 





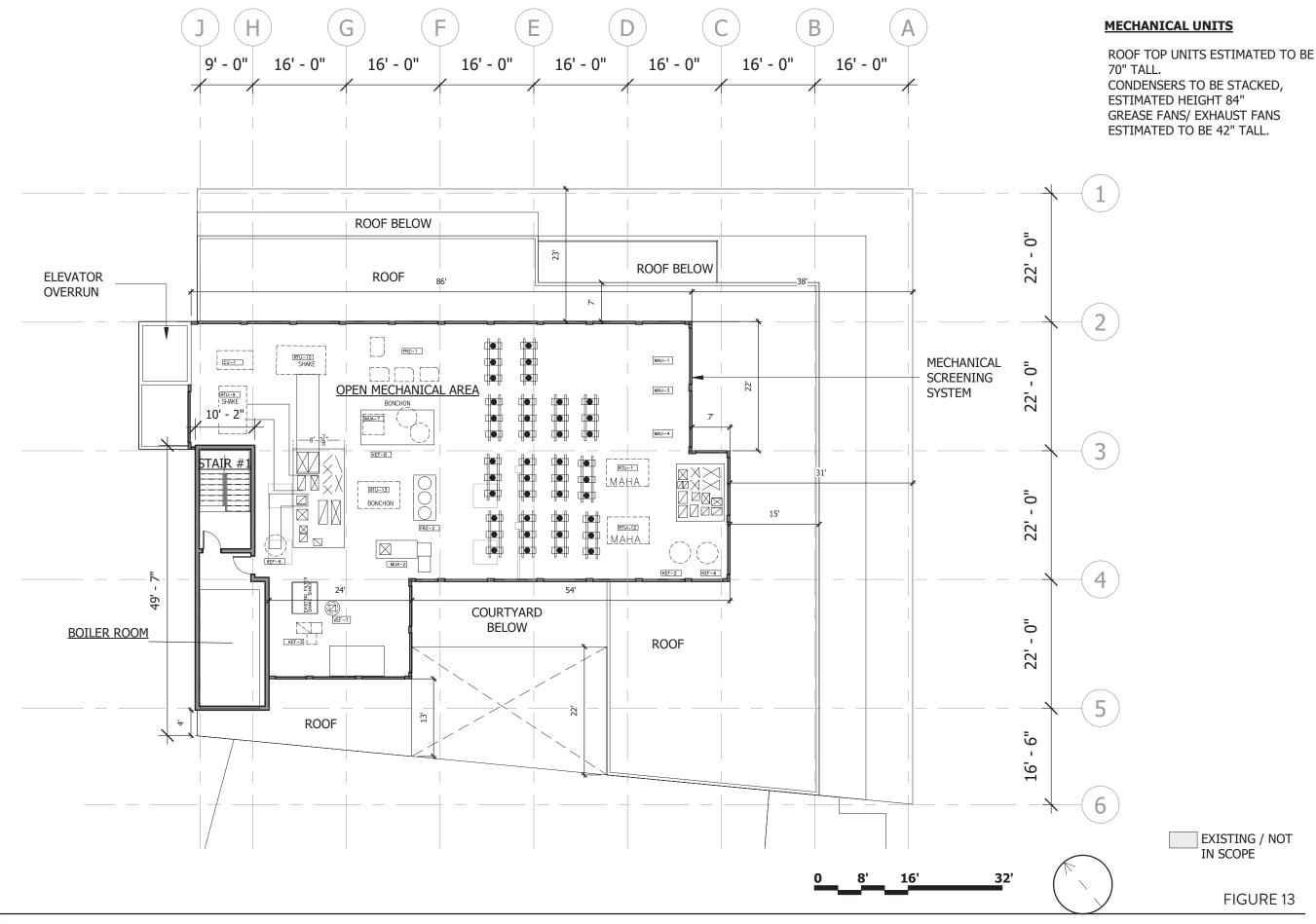


**NELSON** 

MARCH 29, 2022

FLOOR PLANS - FIFTH FLOOR PLAN

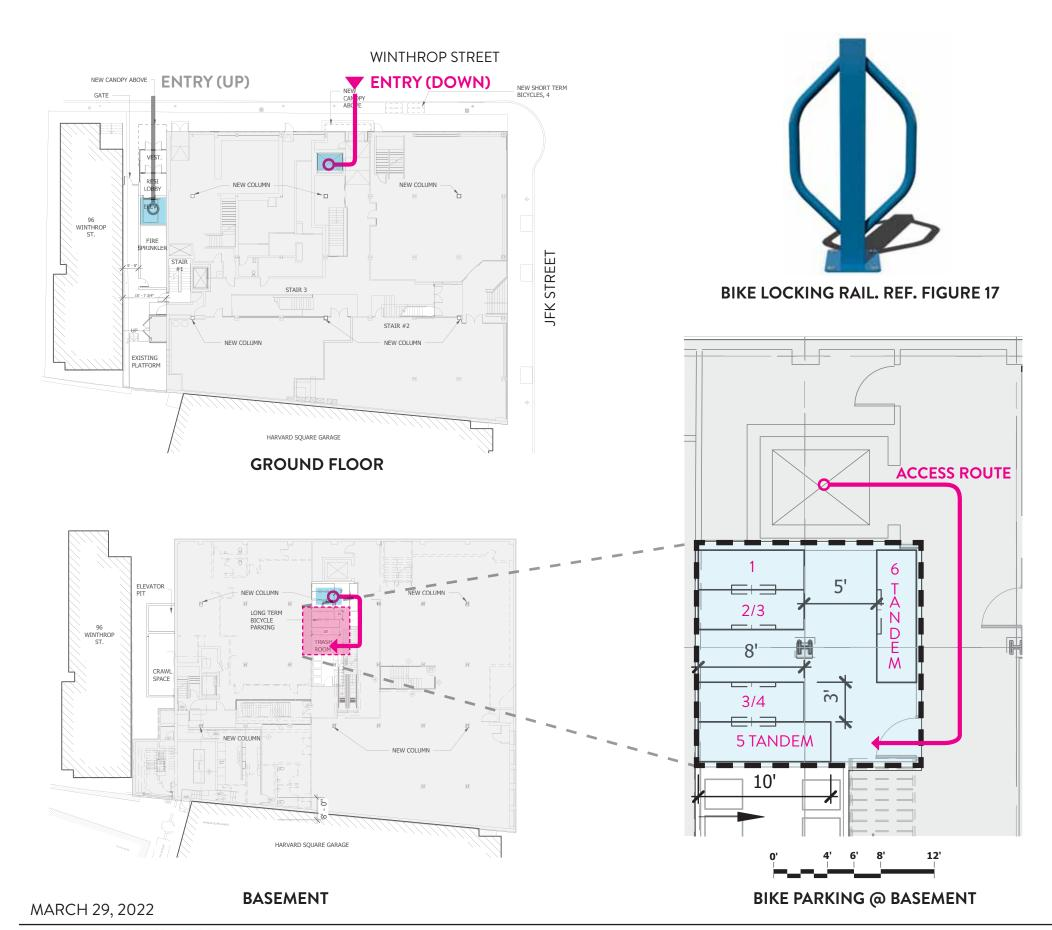
57 JFK STREET PROJECT CRIMSON GALERIA LIMITED PARTNERSHIP

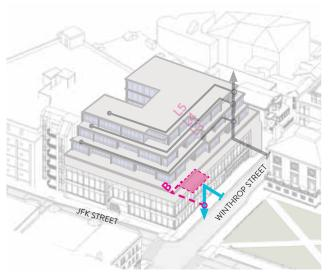






**NELSON** 





| LONG TERM BIKE PARKING |                |                    |  |  |
|------------------------|----------------|--------------------|--|--|
| LEVEL                  | APARTMENT UNIT | BIKE PARKING COUNT |  |  |
| 3-5                    | 40             | 40                 |  |  |
| BASEMENT               | -              | 6                  |  |  |
| TOTAL                  |                | 46                 |  |  |



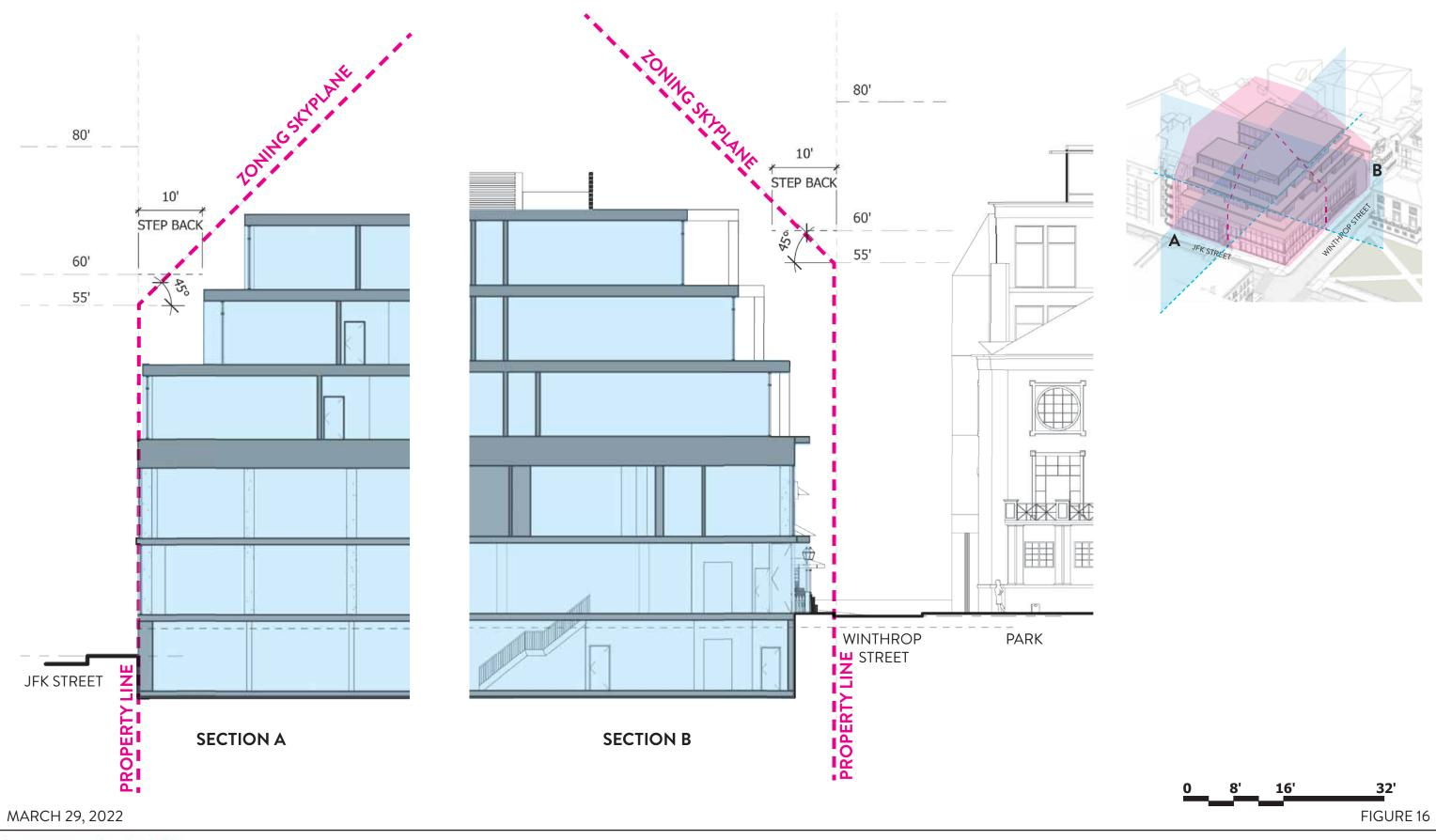
WINTHROP STREET, SHORT TERM BICYCLE PARKING. REF. FIGURE 6

FIGURE 15



LONG TERM BICYCLE PARKING DIAGRAM (DOWN TO BASEMENT)

57 JFK STREET PROJECT CRIMSON GALERIA LIMITED PARTNERSHIP





# **PROPOSED AREAS:**

| STUDIO   |  |      | IN-BOARD 1   | BED  |      |
|--|--|------|--|--|------|
| UNIT 308<br>UNIT 310<br>UNIT 312<br>UNIT 313<br>UNIT 405<br>UNIT 407<br>UNIT 408<br>UNIT 409 | 462 SF<br>542 SF<br>668 SF<br>555 SF<br>486 SF<br>413 SF<br>345 SF |      | UNIT 302<br>UNIT 303<br>UNIT 304<br>UNIT 305<br>UNIT 402<br>UNIT 403<br>UNIT 404 | 566 SF<br>566 SF<br>530 SF<br>566 SF<br>547 SF<br>581 SF<br>520 SF |      |
| UNIT 412   | 536 SF   |      | TOTAL UNIT   | AREA   | 3876 |
| <b>UNIT 502</b>  | 520 SF   |      | AVERAGE U  | NIT COUNT  | 554  |
| UNIT 503<br>UNIT 504<br>UNIT 506<br>UNIT 510   | 485 SF<br>398 SF<br>470 SF<br>520 SF                               |      |  |  |      |
| TOTAL UNIT   | AREA   | 6858 |  |  |      |

AVERAGE UNIT COUNT 490

| 1 BED                |                  |
|----------------------|------------------|
| UNIT 301<br>UNIT 306 | 724 SF<br>680 SF |
| UNIT 307             | 511 SF           |
| UNIT 309             | 535 SF           |
| UNIT 309             | 446 SF           |
| UNIT 314             | 652 SF           |
| UNIT 401             | 855 SF           |
| UNIT 406             | 708 SF           |
| UNIT 410             | 431 SF           |
| UNIT 411             | 629 SF           |
| UNIT 413             | 500 SF           |

**UNIT 414** 

UNIT 501 UNIT 505

**UNIT 507** 

**UNIT 508** 

**UNIT 509** 

UNIT 511 UNIT 512

TOTAL UNIT AREA 11265 AVERAGE UNIT COUNT 593

465 SF 730 SF

712 SF

580 SF

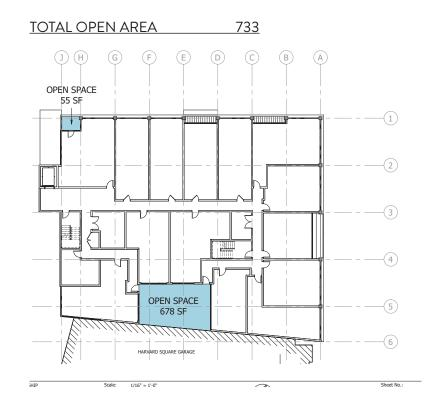
505 SF

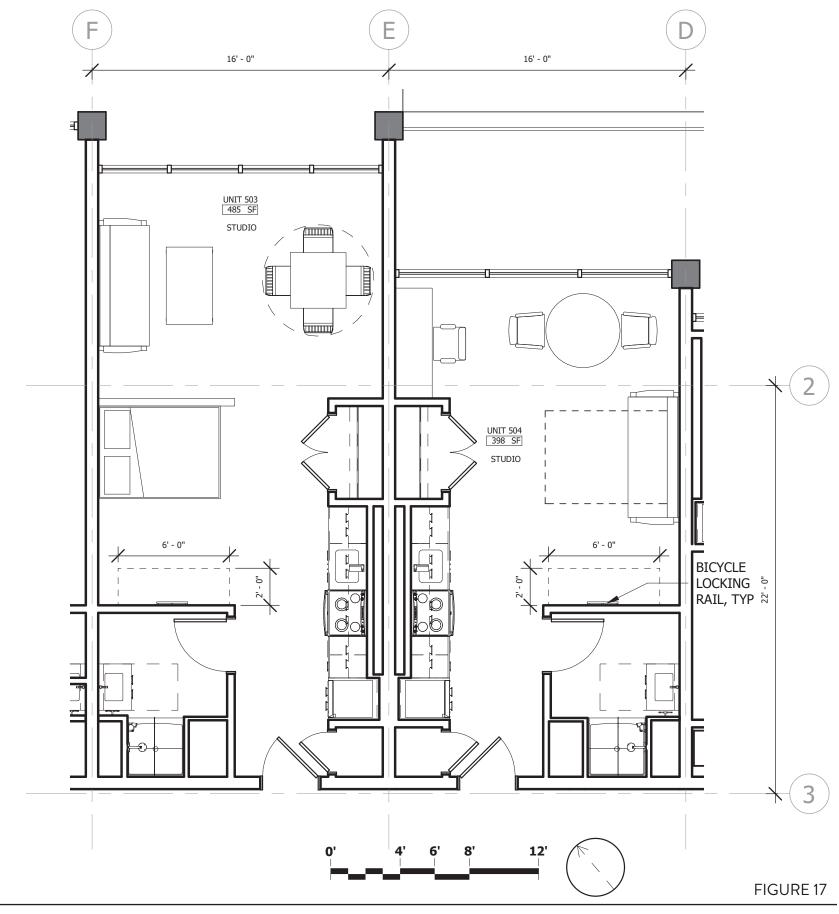
629 SF 506 SF

467 SF

OPEN SPACE

COURTYARD 678 SF TERRACE 55 SF





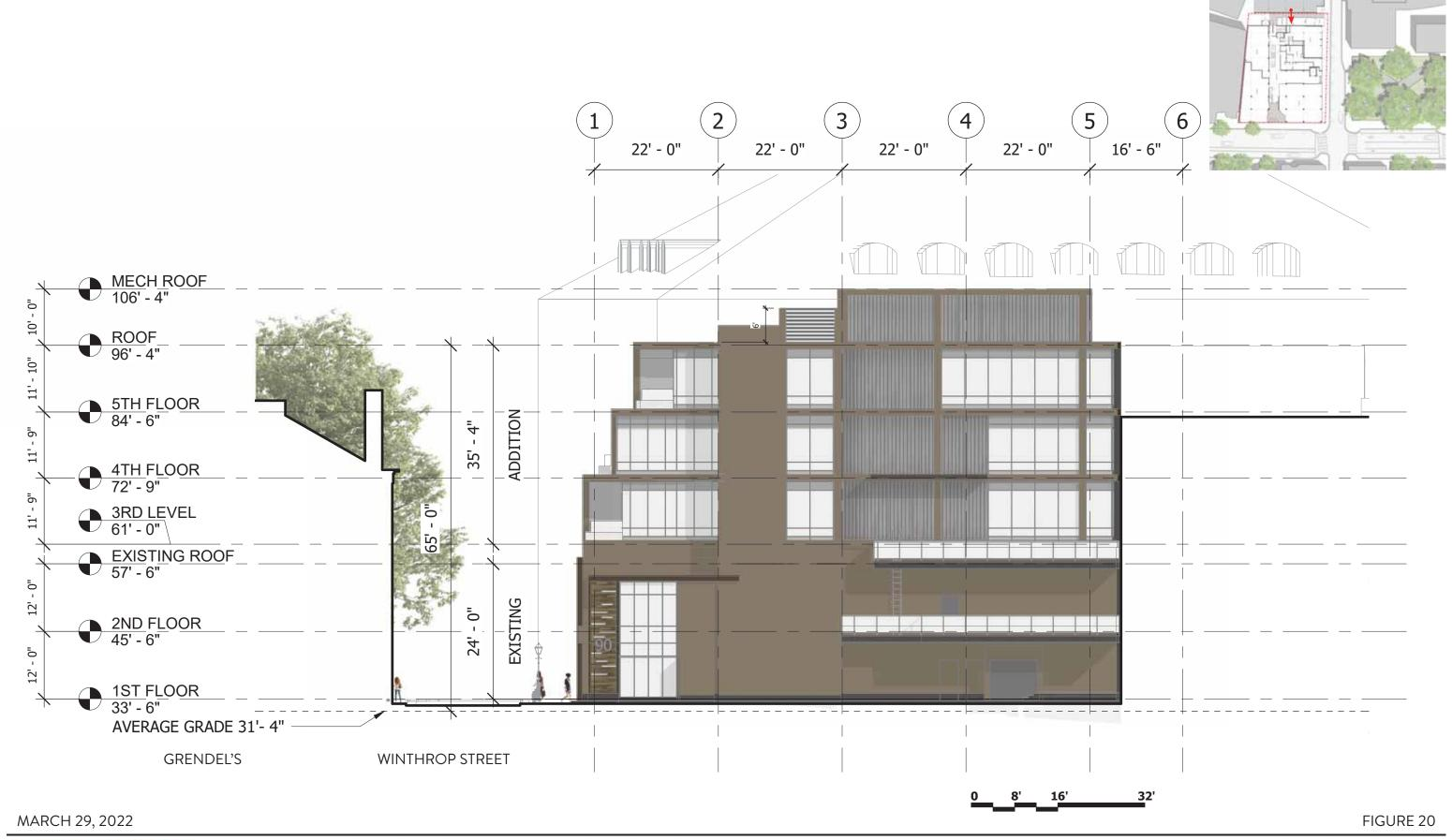




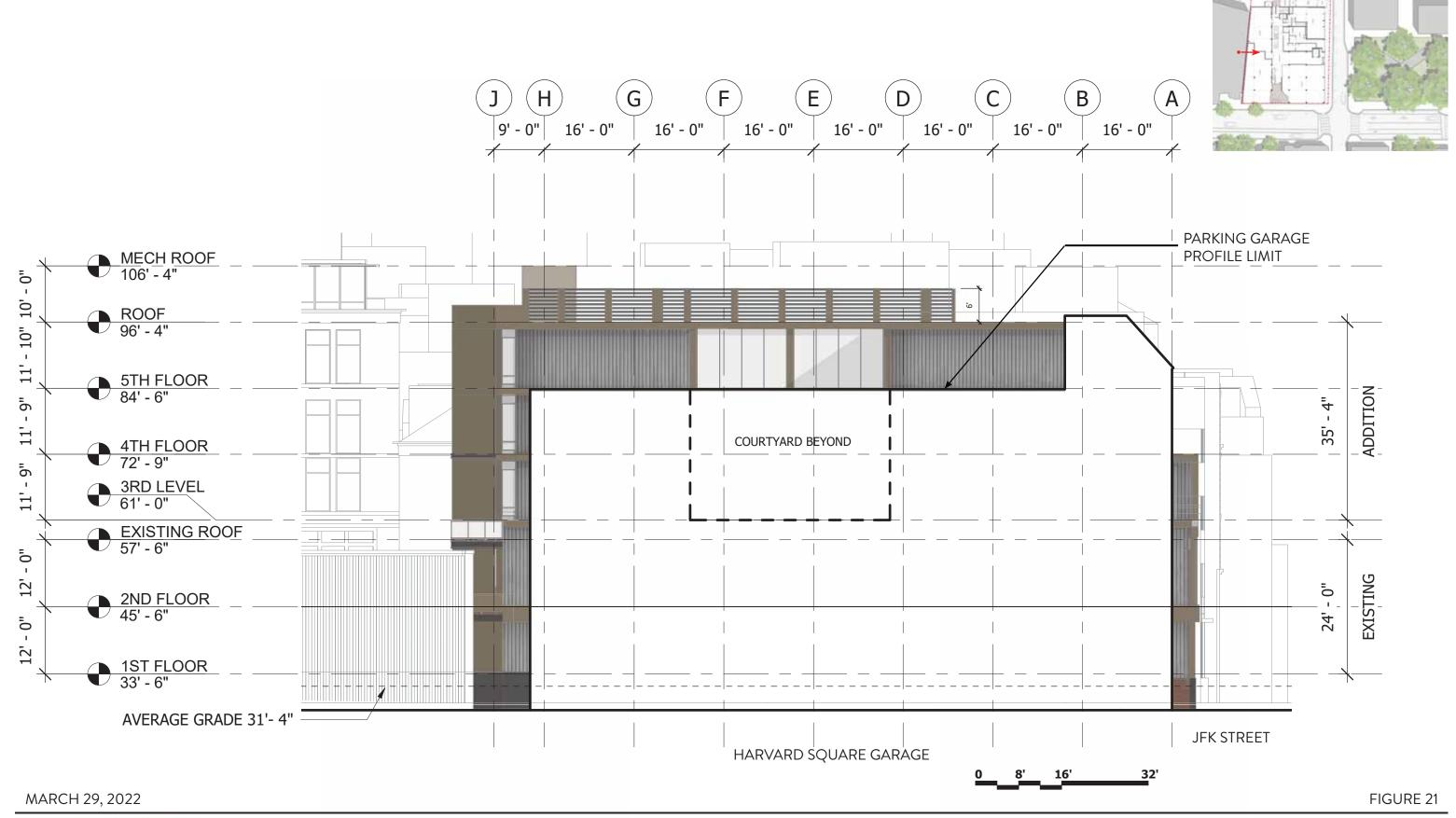




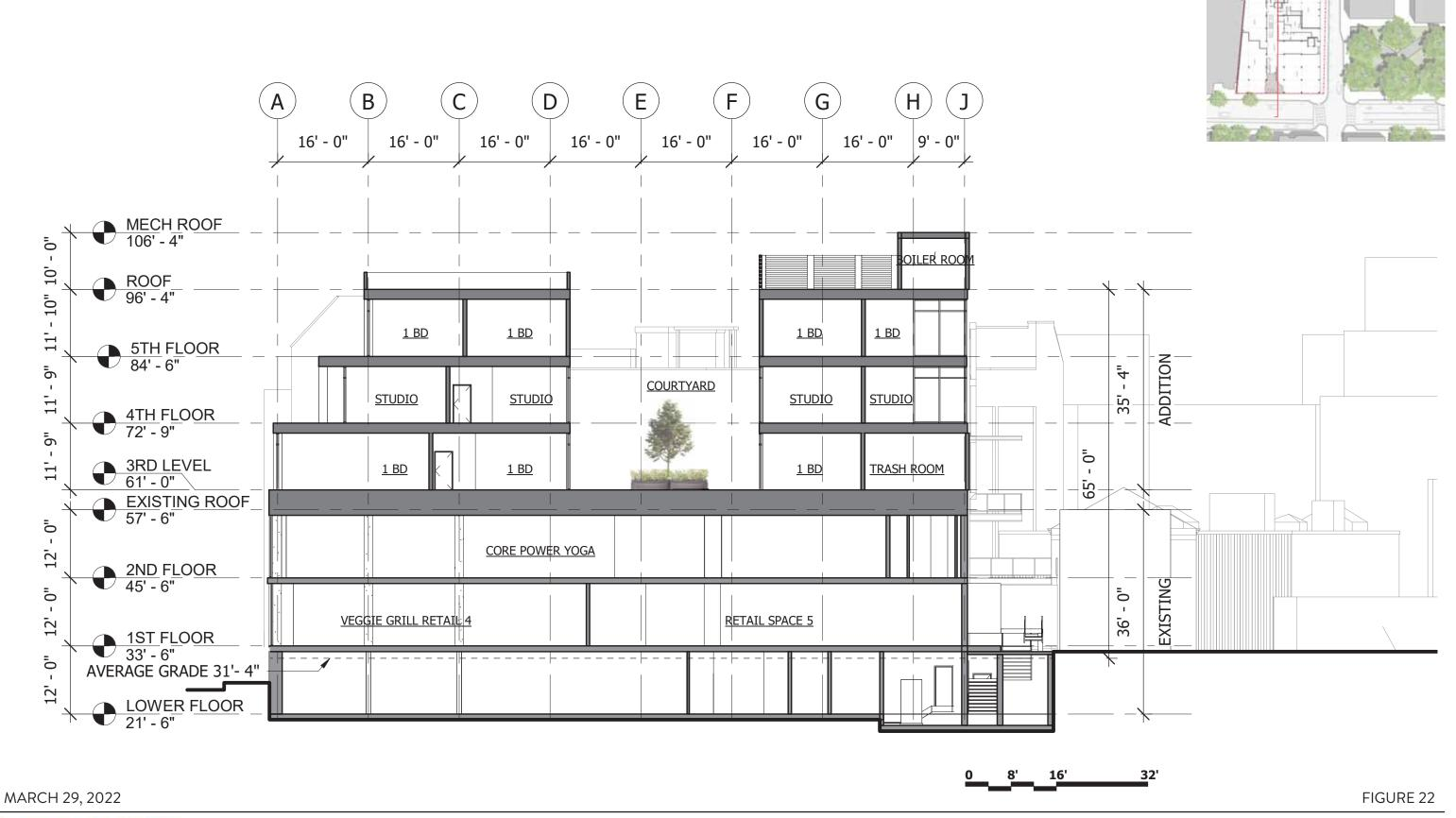




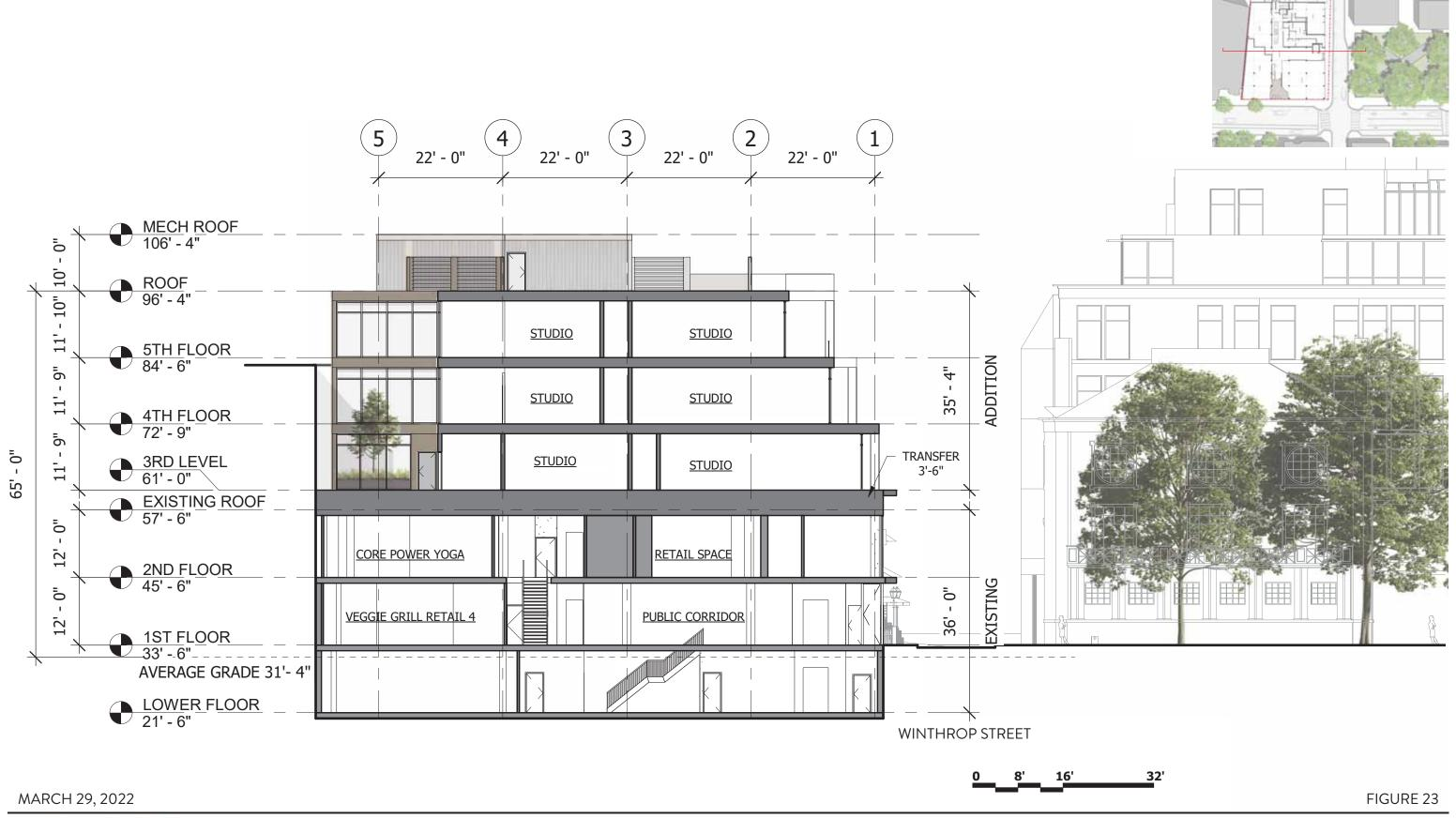













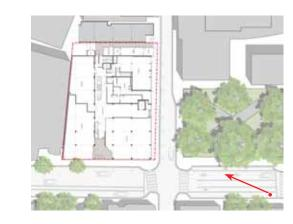




**RENDERING OF CORNER OF JFK STREET & WINTHROP STREET** 

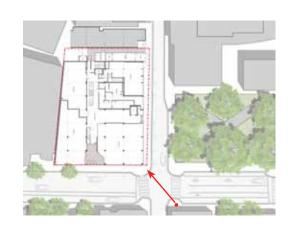






VIEW LOOKING SOUTH ON JFK STREET



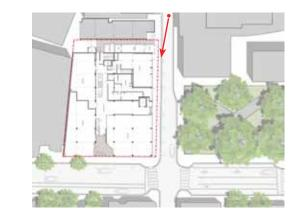


VIEW LOOKING WEST ON WINTHROP STREET

FIGURE 25

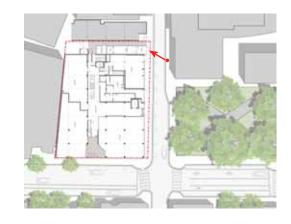






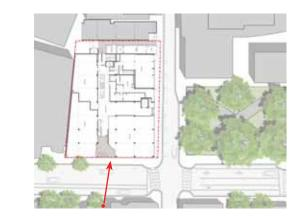
**VIEW LOOKING EAST ON WINTHROP STREET** 





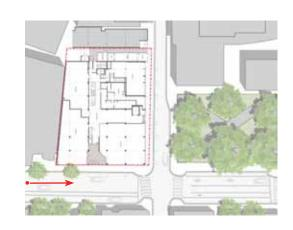
VIEW OF NEW RESIDENTIAL ENTRY ON WINTHROP STREET





BIRDSEYE VIEW FROM JFK STREET





VIEW LOOKING NORTH ON JFK STREET



**PLANTERS** 



METAL PANEL SYSTEM



MEDIUM WARM BRONZE COLOR





SPANDREL GLASS



**WOOD CEILING**